These documents have been scanned! Do not place un-scanned documents beneath this notice! Do not remove this notice from this file!

> GPO Jacket No. 560-102 Print Order 61540 Rise Business Services, LLC Job=AZ15 5/23/2019



Box Number = AZ15082



Claim Begin-End: AMC391277-AMC391542

1 Initial Receipt



United States Department of the Interior Bureau of Land Management

Receipt

BUSINESS & SUPPORT SVCS DIV ONE N CENTRAL AVE SUITE 800 PHOENIX, AZ 85004 -4427 Phone: (602) 417-9200

No:

1696790

Transaction #: 1752330
Date of Transaction: 04/28/2008

CUSTOMER: MILLROCK ALASKA LLC
111 WEST 16TH AVE
BRISTOL BAY BUILDING, 3RD FL.
ANCHORAGE, AK 99501

| LINE # | QTY | DESCRIPTION | REMARKS | UNIT PRICE | TOTAL |
|-----------|-----|--|---------|---------------|-------|
| | | LOCATABLE MINERALS / MINING | | | |
| | | CLAIMS-NEW,UNADJUD, ONE OR MORE | | | |
| | | AUTH NOS / NEW MINING CLAIM | | | |
| | | LOCATION FEE \$30 (1993) | | | |
| | | CASES: AMC391277/\$30.00, AMC391278/ | | | |
| | | \$30.00, AMC391279/\$30.00, AMC391280/ | | | |
| | | \$30.00, AMC391281/\$30.00, AMC391282/ | | | |
| | | \$30.00, AMC391283/\$30.00, AMC391284/ | | | 1 |
| | | \$30.00, AMC391285/\$30.00, AMC391286/ | | | |
| | | \$30.00, AMC391287/\$30.00, AMC391288/ | | | |
| | | \$30.00, AMC391289/\$30.00, AMC391290/ | | | |
| | | \$30.00, AMC391291/\$30.00, AMC391292/ | | | |
| | | \$30.00, AMC391293/\$30.00, AMC391294/ | | | |
| | | \$30.00, AMC391295/\$30.00, AMC391296/ | | | |
| | | \$30.00, AMC391297/\$30.00, AMC391298/ | | | |
| | | \$30.00, AMC391299/\$30.00, AMC391300/ | | | |
| | | \$30.00, AMC391301/\$30.00, AMC391302/ | | | |
| | | \$30.00, AMC391303/\$30.00, AMC391304/ | | | |
| | | \$30.00, AMC391305/\$30.00, AMC391306/ | | | |
| | | \$30.00, AMC391307/\$30.00, AMC391308/ | | | |
| | | \$30.00, AMC391309/\$30.00, AMC391310/ | | | 1 |
| | | \$30.00, AMC391311/\$30.00, AMC391312/ | | | |
| | | \$30.00, AMC391313/\$30.00, AMC391314/ | | | |
| | | \$30.00, AMC391315/\$30.00, AMC391316/ | | | |
| | | \$30.00, AMC391317/\$30.00, AMC391318/ | | | |
| | | \$30.00, AMC391319/\$30.00, AMC391320/ | | | |
| | | \$30.00, AMC391321/\$30.00, AMC391322/ | | | |

| 1 | 115.00 | \$30.00, AMC391323/\$30.00, AMC391324/ \$30.00, AMC391325/\$30.00, AMC391328/ \$30.00, AMC391329/\$30.00, AMC391330/ \$30.00, AMC391331/\$30.00, AMC391332/ \$30.00, AMC391333/\$30.00, AMC391334/ \$30.00, AMC391335/\$30.00, AMC391338/ \$30.00, AMC391337/\$30.00, AMC391338/ \$30.00, AMC391339/\$30.00, AMC391340/ \$30.00, AMC391341/\$30.00, AMC391342/ \$30.00, AMC391341/\$30.00, AMC391344/ \$30.00, AMC391345/\$30.00, AMC391346/ \$30.00, AMC391347/\$30.00, AMC391348/ \$30.00, AMC391349/\$30.00, AMC391350/ \$30.00, AMC391351/\$30.00, AMC391352/ \$30.00, AMC391355/\$30.00, AMC391354/ \$30.00, AMC391355/\$30.00, AMC391356/ \$30.00, AMC391355/\$30.00, AMC391356/ \$30.00, AMC391359/\$30.00, AMC391366/ \$30.00, AMC391361/\$30.00, AMC391366/ \$30.00, AMC391365/\$30.00, AMC391366/ \$30.00, AMC391365/\$30.00, AMC391366/ \$30.00, AMC391365/\$30.00, AMC391370/ \$30.00, AMC391367/\$30.00, AMC391370/ \$30.00, AMC391371/\$30.00, AMC391370/ \$30.00, AMC391371/\$30.00, AMC391370/ \$30.00, AMC391377/\$30.00, AMC391376/ \$30.00, AMC391377/\$30.00, AMC391378/ \$30.00, AMC391377/\$30.00, AMC391378/ \$30.00, AMC391377/\$30.00, AMC391380/ \$30.00, AMC391377/\$30.00, AMC391380/ \$30.00, AMC391381/\$30.00, AMC391380/ \$30.00, AMC391381/\$30.00, AMC391388/ \$30.00, AMC391388/\$30.00, AMC391388/ \$30.00, AMC391388/\$30.00, AMC391388/ \$30.00, AMC391388/\$30.00, AMC391388/ \$30.00, AMC391389/\$30.00, AMC391388/ \$30.00, AMC391389/\$30.00, AMC391388/ \$30.00, AMC391389/\$30.00, AMC391388/ \$30.00, AMC391389/\$30.00, AMC391388/ \$30.00, AMC391389/\$30.00, AMC391388/ \$30.00, AMC391389/\$30.00, AMC391380/ | - n/a - | 3450.00 |
|---|--------|--|---------|---------|
| | | LOCATABLE MINERALS / MINING CLAIMS-NEW, UNADJUD, ONE OR MORE AUTH NOS / NEW MINING CLAIM PROCESSING FEE \$15 (1930) CASES: AMC391277/\$15.00, AMC391278/\$15.00, AMC391279/\$15.00, AMC391280/\$15.00, AMC391281/\$15.00, AMC391282/\$15.00, AMC391283/\$15.00, AMC391284/\$15.00, AMC391285/\$15.00, AMC391286/\$15.00, AMC391287/\$15.00, AMC391288/ | | |

| 2 | \$15.00, AMC391289/\$15.00, AMC391290/ \$15.00, AMC391291/\$15.00, AMC391292/ \$15.00, AMC391293/\$15.00, AMC391298/ \$15.00, AMC391297/\$15.00, AMC391298/ \$15.00, AMC391299/\$15.00, AMC391300/ \$15.00, AMC391301/\$15.00, AMC391302/ \$15.00, AMC391303/\$15.00, AMC391304/ \$15.00, AMC391305/\$15.00, AMC391308/ \$15.00, AMC391307/\$15.00, AMC391310/ \$15.00, AMC391309/\$15.00, AMC391310/ \$15.00, AMC391311/\$15.00, AMC391312/ \$15.00, AMC391311/\$15.00, AMC391314/ \$15.00, AMC391315/\$15.00, AMC391318/ \$15.00, AMC391317/\$15.00, AMC391318/ \$15.00, AMC391319/\$15.00, AMC391320/ \$15.00, AMC391321/\$15.00, AMC391322/ \$15.00, AMC391321/\$15.00, AMC391324/ \$15.00, AMC391323/\$15.00, AMC391324/ \$15.00, AMC391327/\$15.00, AMC391328/ \$15.00, AMC391327/\$15.00, AMC391332/ \$15.00, AMC391331/\$15.00, AMC391332/ \$15.00, AMC391331/\$15.00, AMC391332/ \$15.00, AMC391331/\$15.00, AMC391332/ \$15.00, AMC391337/\$15.00, AMC391334/ \$15.00, AMC391337/\$15.00, AMC391334/ \$15.00, AMC391337/\$15.00, AMC391334/ \$15.00, AMC391337/\$15.00, AMC391334/ \$15.00, AMC391337/\$15.00, AMC391334/ | - n/a - | 1725.00 |
|---|--|---------|---------|
| 2 | \$15.00, AMC391309/\$15.00, AMC391310/ \$15.00, AMC391311/\$15.00, AMC391312/ \$15.00, AMC391313/\$15.00, AMC391314/ \$15.00, AMC391315/\$15.00, AMC391318/ \$15.00, AMC391319/\$15.00, AMC391320/ \$15.00, AMC391321/\$15.00, AMC391322/ \$15.00, AMC391323/\$15.00, AMC391324/ \$15.00, AMC391325/\$15.00, AMC391326/ \$15.00, AMC391327/\$15.00, AMC391328/ \$15.00, AMC391329/\$15.00, AMC391330/ \$15.00, AMC391331/\$15.00, AMC391332/ \$15.00, AMC391333/\$15.00, AMC391334/ \$15.00, AMC391333/\$15.00, AMC391334/ \$15.00, AMC391335/\$15.00, AMC391338/ | - n/a - | 1725.00 |

| | \$15.00, AMC391379/\$15.00, AMC391380/ \$15.00, AMC391381/\$15.00, AMC391382/ \$15.00, AMC391383/\$15.00, AMC391384/ \$15.00, AMC391385/\$15.00, AMC391386/ \$15.00, AMC391387/\$15.00, AMC391388/ \$15.00, AMC391389/\$15.00, AMC391390/ \$15.00, AMC391391/\$15.00 | | | |
|----------|--|---------------|---------|----------|
| 3 115.00 | LOCATABLE MINERALS / MINING CLAIMS-NEW, UNADJUD, ONE OR MORE AUTH NOS / NEW MINING CLM MAINT FEE \$125 (1993 CASES: AMC391277/\$125.00, AMC391280/\$125.00, AMC391281/\$125.00, AMC391282/\$125.00, AMC391283/\$125.00, AMC3912884/\$125.00, AMC391285/\$125.00, AMC391285/\$125.00, AMC3912887/\$125.00, AMC3912887/\$125.00, AMC391287/\$125.00, AMC3912888/\$125.00, AMC391289/\$125.00, AMC391290/\$125.00, AMC391291/\$125.00, AMC391292/\$125.00, AMC391291/\$125.00, AMC391299/\$125.00, AMC391297/\$125.00, AMC391299/\$125.00, AMC391297/\$125.00, AMC391298/\$125.00, AMC391297/\$125.00, AMC391300/\$125.00, AMC391301/\$125.00, AMC391300/\$125.00, AMC391301/\$125.00, AMC391301/\$125.00, AMC391301/\$125.00, AMC391301/\$125.00, AMC391301/\$125.00, AMC391310/\$125.00, AMC391311/\$125.00, AMC391310/\$125.00, AMC391311/\$125.00, AMC391311/\$125.00, AMC391311/\$125.00, AMC391311/\$125.00, AMC391311/\$125.00, AMC391311/\$125.00, AMC391311/\$125.00, AMC391311/\$125.00, AMC391311/\$125.00, AMC391312/\$125.00, AMC391311/\$125.00, AMC391312/\$125.00, AMC391311/\$125.00, AMC391312/\$125.00, AMC391311/\$125.00, AMC391312/\$125.00, AMC391311/\$125.00, AMC391321/\$125.00, AMC391321/\$125.00, AMC391321/\$125.00, AMC391321/\$125.00, AMC391322/\$125.00, AMC391321/\$125.00, AMC391323/\$125.00, AMC391323/\$125.00, AMC391329/\$125.00, AMC391329/\$125.00, AMC391331/\$125.00, AMC391334/\$125.00, AMC391331/\$125.00, AMC391334/\$125.00, AMC391334/\$125.00, AMC391344/\$125.00, AMC391344/\$125.00, AMC391344/\$125.00, AMC3913 | MAINT 2008 | - n/a - | 14375.00 |

| i n | II. | | .1 |
|-----|--|--|----|
| | \$125.00, AMC391345/\$125.00, AMC391346/ | | |
| | \$125.00, AMC391347/\$125.00, AMC391348/ | | |
| | \$125.00, AMC391349/\$125.00, AMC391350/ | | |
| | \$125.00, AMC391351/\$125.00, AMC391352/ | | |
| | \$125.00, AMC391353/\$125.00, AMC391354/ | | |
| | \$125.00, AMC391355/\$125.00, AMC391356/ | | |
| | \$125.00, AMC391357/\$125.00, AMC391358/ | | |
| | \$125.00, AMC391359/\$125.00, AMC391360/ | | |
| | \$125.00, AMC391361/\$125.00, AMC391362/ | | |
| | \$125.00, AMC391363/\$125.00, AMC391364/ | | |
| | \$125.00, AMC391365/\$125.00, AMC391366/ | | |
| | \$125.00, AMC391367/\$125.00, AMC391368/ | | |
| | \$125.00, AMC391369/\$125.00, AMC391370/ | | |
| | \$125.00, AMC391371/\$125.00, AMC391372/ | | |
| | \$125.00, AMC391373/\$125.00, AMC391374/ | | |
| | \$125.00, AMC391375/\$125.00, AMC391376/ | | |
| | \$125.00, AMC391377/\$125.00, AMC391378/ | | |
| | \$125.00, AMC391379/\$125.00, AMC391380/ | | |
| | \$125.00, AMC391381/\$125.00, AMC391382/ | | |
| | \$125.00, AMC391383/\$125.00, AMC391384/ | | |
| | \$125.00, AMC391385/\$125.00, AMC391386/ | | |
| | \$125.00, AMC391387/\$125.00, AMC391388/ | | |
| | \$125.00, AMC391389/\$125.00, AMC391390/ | | |
| | \$125.00, AMC391391/\$125.00 | | |
| | | | |

Transaction #: 1752356

Date of Transaction: 04/28/2008

CUSTOMER: MILLROCK ALASKA LLC

111 WEST 16TH AVE

BRISTOL BAY BUILDING, 3RD FL.

ANCHORAGE, AK 99501

| LINE # | QTY | DESCRIPTION | REMARKS | UNIT PRICE | TOTAL |
|-----------|-----|--|---------|---------------|-------|
| | | LOCATABLE MINERALS / MINING CLAIMS-NEW,UNADJUD, ONE OR MORE AUTH NOS / NEW MINING CLM MAINT FEE \$125 (1993 CASES: AMC391392/\$125.00, AMC391393/ | | | |
| | | \$125.00, AMC391394/\$125.00, AMC391395/ \$125.00, AMC391396/\$125.00, AMC391397/ \$125.00, AMC391398/\$125.00, AMC391399/ \$125.00, AMC391400/\$125.00, AMC391401/ | | | |

| \$125.00, AMC391406/\$125.00, AMC391407/ \$125.00, AMC391406/\$125.00, AMC391407/ \$125.00, AMC391408/\$125.00, AMC391411/ \$125.00, AMC391410/\$125.00, AMC391411/ \$125.00, AMC391414/\$125.00, AMC3914117/ \$125.00, AMC391414/\$125.00, AMC391417/ \$125.00, AMC391416/\$125.00, AMC391417/ \$125.00, AMC391420/\$125.00, AMC391421/ \$125.00, AMC391420/\$125.00, AMC391421/ \$125.00, AMC391422/\$125.00, AMC391422/ \$125.00, AMC391422/\$125.00, AMC391423/ \$125.00, AMC391426/\$125.00, AMC391423/ \$125.00, AMC391426/\$125.00, AMC391429/ \$125.00, AMC391436/\$125.00, AMC391429/ \$125.00, AMC391430/\$125.00, AMC391431/ \$125.00, AMC391430/\$125.00, AMC391433/ \$125.00, AMC391431/ \$125.00, AMC391436/\$125.00, AMC391437/ \$125.00, AMC391434/\$125.00, AMC391437/ \$125.00, AMC391448/\$125.00, AMC391443/ \$125.00, AMC391444/\$125.00, AMC391443/ \$125.00, AMC391444/\$125.00, AMC391444/ \$125.00, AMC391444/\$125.00, AMC391441/ \$125.00, AMC391444/\$125.00, AMC391441/ \$125.00, AMC391446/\$125.00, AMC391441/ \$125.00, AMC391446/\$125.00, AMC391445/ \$125.00, AMC391446/\$125.00, AMC391447/ \$125.00, AMC391452/\$125.00, AMC391447/ \$125.00, AMC391452/\$125.00, AMC391447/ \$125.00, AMC391452/\$125.00, AMC391447/ \$125.00, AMC391452/\$125.00, AMC391447/ \$125.00, AMC391450/\$125.00, AMC391457/ \$125.00, AMC391450/\$125.00, AMC391457/ \$125.00, AMC391466/\$125.00, AMC391467/ \$125.00, AMC391466/\$125.00, AMC391467/ \$125.00, AMC391466/\$125.00, AMC391467/ \$125.00, AMC391466/\$125.00, AMC391467/ \$125.00, AMC391476/\$125.00, AMC391467/ \$125.00, AMC391476/\$125.00, AMC391477/ \$125.00, AMC391476/\$125.00, AMC391477/ \$125.00, AMC391478/\$125.00, AMC391477/ \$125.00, AMC391478/\$125.00, AMC391487/ \$125.00, AMC391486/\$125.00, AMC391487/ \$125.00, AMC391488/\$125.00, AMC391487/ \$125.00, AMC391488/\$125.00, AMC391487/ \$125.00, AMC391488/\$125.00, AMC391488/ \$125.00, AMC391488/\$125.00, AMC391488/ \$125.00, AMC391488/\$125.00, AMC391489/ \$125.00, AMC391488/\$125.00, AMC391489/ \$125.00, AMC391488/\$125.00, AMC391489/ \$125.00, AMC391488/\$125.00, AMC391489/ | - n/a - | 18875.00 |
|---|---------|----------|
|---|---------|----------|

| | \$125.00, AMC391492/\$125.00, AMC391493/ \$125.00, AMC391494/\$125.00, AMC391495/ | | | |
|----|--|----|--|--|
| | \$125.00, AMC391496/\$125.00, AMC391497/ \$125.00, AMC391498/\$125.00, AMC391499/ | | | |
| | \$125.00, AMC391500/\$125.00, AMC391501/ \$125.00, AMC391502/\$125.00, AMC391503/ | | | |
| | \$125.00, AMC391504/\$125.00, AMC391505/ \$125.00, AMC391506/\$125.00, AMC391507/ \$125.00, AMC391508/\$125.00, AMC391509/ | | | |
| | \$125.00, AMC391510/\$125.00, AMC391511/ \$125.00, AMC391512/\$125.00, AMC391513/ | | | |
| | \$125.00, AMC391514/\$125.00, AMC391515/ \$125.00, AMC391516/\$125.00, AMC391517/ | | | |
| | \$125.00, AMC391518/\$125.00, AMC391519/ \$125.00, AMC391520/\$125.00, AMC391521/ | | | |
| | \$125.00, AMC391522/\$125.00, AMC391523/ \$125.00, AMC391524/\$125.00, AMC391525/ \$125.00, AMC391526/\$125.00, AMC391527/ | | | |
| | \$125.00, AMC391526/\$125.00, AMC391529/ \$125.00, AMC391530/\$125.00, AMC391531/ | | | |
| | \$125.00, AMC391532/\$125.00, AMC391533/ \$125.00, AMC391534/\$125.00, AMC391535/ | | | |
| | \$125.00, AMC391536/\$125.00, AMC391537/ \$125.00, AMC391538/\$125.00, AMC391539/ | | | |
| | \$125.00, AMC391540/\$125.00, AMC391541/ \$125.00, AMC391542/\$125.00 | | | |
| | LOCATABLE MINERALS / MINING CLAIMS-NEW, UNADJUD, ONE OR MORE | | | |
| | AUTH NOS / NEW MINING CLAIM PROCESSING FEE \$15 (1930) CASES: AMC391392/\$15.00, AMC391393/ | | | |
| | \$15.00, AMC391394/\$15.00, AMC391395/ \$15.00, AMC391396/\$15.00, AMC391397/ | | | |
| | \$15.00, AMC391398/\$15.00, AMC391399/ \$15.00, AMC391400/\$15.00, AMC391401/ | | | |
| | \$15.00, AMC391402/\$15.00, AMC391403/ \$15.00, AMC391404/\$15.00, AMC391405/ \$15.00, AMC391406/\$15.00, AMC391407/ | | | |
| | \$15.00, AMC391400/\$15.00, AMC391407/ \$15.00, AMC391408/\$15.00, AMC391409/ \$15.00, AMC391410/\$15.00, AMC391411/ | | | |
| | \$15.00, AMC391412/\$15.00, AMC391413/ \$15.00, AMC391414/\$15.00, AMC391415/ | | | |
| | \$15.00, AMC391416/\$15.00, AMC391417/ \$15.00, AMC391418/\$15.00, AMC391419/ \$15.00, AMC391420/\$15.00, AMC391421/ | | | |
| [[| $\parallel \varphi 15.00, 1111C591420/\varphi 15.00, A111C591421/$ | II | | |

| 151.00 | \$15.00, AMC391422/\$15.00, AMC391423/\$15.00, AMC391424/\$15.00, AMC391425/\$15.00, AMC391426/\$15.00, AMC391427/\$15.00, AMC391428/\$15.00, AMC391431/\$15.00, AMC391430/\$15.00, AMC391433/\$15.00, AMC391436/\$15.00, AMC391435/\$15.00, AMC391436/\$15.00, AMC391437/\$15.00, AMC391436/\$15.00, AMC391437/\$15.00, AMC391436/\$15.00, AMC391441/\$15.00, AMC391440/\$15.00, AMC391444/\$15.00, AMC391444/\$15.00, AMC391444/\$15.00, AMC391444/\$15.00, AMC391444/\$15.00, AMC391444/\$15.00, AMC391444/\$15.00, AMC391444/\$15.00, AMC391445/\$15.00, AMC391446/\$15.00, AMC391447/\$15.00, AMC391448/\$15.00, AMC391449/\$15.00, AMC391450/\$15.00, AMC391451/\$15.00, AMC391456/\$15.00, AMC391457/\$15.00, AMC391456/\$15.00, AMC391457/\$15.00, AMC391466/\$15.00, AMC391461/\$15.00, AMC391466/\$15.00, AMC391466/\$15.00, AMC391466/\$15.00, AMC391467/\$15.00, AMC391466/\$15.00, AMC391467/\$15.00, AMC391466/\$15.00, AMC391477/\$15.00, AMC391470/\$15.00, AMC391477/\$15.00, AMC391478/\$15.00, AMC391479/\$15.00, AMC391479/\$15.00, AMC391478/\$15.00, AMC391479/\$15.00, AMC391480/\$15.00, AMC391477/\$15.00, AMC391478/\$15.00, AMC391479/\$15.00, AMC391481/\$15.00, AMC391489/\$15.00, AMC391499/\$15.00, AMC391499/\$15.00, AMC391499/\$15.00, AMC391499/\$15.00, AMC391499/\$15.00, AMC391499/\$15.00, AMC391501/\$15.00, AMC391501/\$15.00, AMC391501/\$15.00, AMC391501/\$15.00, AMC391501/\$15.00, AMC391501/\$15.00, AMC391500/\$15.00, AMC391501/\$15.00, AMC391500/\$15.00, AMC391500/\$15.00, AMC391500/\$15.00, AMC391500/\$15.00, AMC391500/\$15.00, AMC391500/\$15.00, AMC3 | | - n/a - | 2265.00 |
|--------|--|--|---------|---------|
|--------|--|--|---------|---------|

| \$15.00, AMC391512/\$15.00, AMC391513/ | |
|--|--|
| \$15.00, AMC391514/\$15.00, AMC391515/ | |
| \$15.00, AMC391516/\$15.00, AMC391517/ | |
| \$15.00, AMC391518/\$15.00, AMC391519/ | |
| | |
| \$15.00, AMC391520/\$15.00, AMC391521/ | |
| \$15.00, AMC391522/\$15.00, AMC391523/ | |
| \$15.00, AMC391524/\$15.00, AMC391525/ | |
| \$15.00, AMC391526/\$15.00, AMC391527/ | |
| \$15.00, AMC391528/\$15.00, AMC391529/ | |
| \$15.00, AMC391530/\$15.00, AMC391531/ | |
| \$15.00, AMC391532/\$15.00, AMC391533/ | |
| \$15.00, AMC391534/\$15.00, AMC391535/ | |
| \$15.00, AMC391536/\$15.00, AMC391537/ | |
| \$15.00, AMC391538/\$15.00, AMC391539/ | |
| \$15.00, AMC391540/\$15.00, AMC391541/ | |
| \$15.00, AMC391542/\$15.00 | |
| | |
| LOCATABLE MINERALS / MINING | |
| CLAIMS-NEW, UNADJUD, ONE OR MORE | |
| AUTH NOS / NEW MINING CLAIM | |
| LOCATION FEE \$30 (1993) | |
| CASES: AMC391392/\$30.00, AMC391393/ | |
| \$30.00, AMC391394/\$30.00, AMC391395/ | |
| \$30.00, AMC391396/\$30.00, AMC391397/ | |
| \$30.00, AMC391398/\$30.00, AMC391399/ | |
| \$30.00, AMC391400/\$30.00, AMC391401/ | |
| \$30.00, AMC391402/\$30.00, AMC391403/ | |
| \$30.00, AMC391404/\$30.00, AMC391405/ | |
| \$30.00, AMC391406/\$30.00, AMC391407/ | |
| \$30.00, AMC391408/\$30.00, AMC391409/ | |
| \$30.00, AMC391410/\$30.00, AMC391411/ | |
| \$30.00, AMC391412/\$30.00, AMC391413/ | |
| \$30.00, AMC391414/\$30.00, AMC391415/ | |
| \$30.00, AMC391416/\$30.00, AMC391417/ | |
| \$30.00, AMC391418/\$30.00, AMC391419/ | |
| \$30.00, AMC391420/\$30.00, AMC391421/ | |
| \$30.00, AMC391422/\$30.00, AMC391423/ | |
| \$30.00, AMC391424/\$30.00, AMC391425/ | |
| \$30.00, AMC391426/\$30.00, AMC391427/ | |
| \$30.00, AMC391428/\$30.00, AMC391429/ | |
| \$30.00, AMC391430/\$30.00, AMC391431/ | |
| \$30.00, AMC391432/\$30.00, AMC391433/ | |
| \$30.00, AMC391434/\$30.00, AMC391435/ | |
| \$30.00, AMC391436/\$30.00, AMC391437/ | |
| \$30.00, AMC391438/\$30.00, AMC391439/ | |
| \$30.00, AMC391440/\$30.00, AMC391441/ | |

| 3 151.00 \$30.00, AMC391486/\$30.00, AMC391487/ \$30.00, AMC391488/\$30.00, AMC391489/ \$30.00, AMC391490/\$30.00, AMC391491/ \$30.00, AMC391494/\$30.00, AMC391495/ \$30.00, AMC391496/\$30.00, AMC391497/ \$30.00, AMC391500/\$30.00, AMC391501/ \$30.00, AMC391500/\$30.00, AMC391501/ \$30.00, AMC391500/\$30.00, AMC391505/ \$30.00, AMC391506/\$30.00, AMC391507/ \$30.00, AMC391510/\$30.00, AMC391511/ \$30.00, AMC391510/\$30.00, AMC391511/ \$30.00, AMC391512/\$30.00, AMC391511/ \$30.00, AMC391514/\$30.00, AMC391515/ \$30.00, AMC391516/\$30.00, AMC391517/ \$30.00, AMC391518/\$30.00, AMC391517/ \$30.00, AMC391520/\$30.00, AMC391519/ \$30.00, AMC391520/\$30.00, AMC391521/ \$30.00, AMC391522/\$30.00, AMC391522/ \$30.00, AMC391522/\$30.00, AMC391522/ \$30.00, AMC391526/\$30.00, AMC391527/ \$30.00, AMC391528/\$30.00, AMC391529/ | | \$30.00, AMC391442/\$30.00, AMC391443/\$30.00, AMC391444/\$30.00, AMC391445/\$30.00, AMC391446/\$30.00, AMC391447/\$30.00, AMC391448/\$30.00, AMC391449/\$30.00, AMC391450/\$30.00, AMC391451/\$30.00, AMC391452/\$30.00, AMC391453/\$30.00, AMC391454/\$30.00, AMC391455/\$30.00, AMC391456/\$30.00, AMC391457/\$30.00, AMC391458/\$30.00, AMC391461/\$30.00, AMC391460/\$30.00, AMC391461/\$30.00, AMC391462/\$30.00, AMC391463/\$30.00, AMC391464/\$30.00, AMC391465/\$30.00, AMC391466/\$30.00, AMC391466/\$30.00, AMC391467/\$30.00, AMC391468/\$30.00, AMC391471/\$30.00, AMC391470/\$30.00, AMC391471/\$30.00, AMC391474/\$30.00, AMC391471/\$30.00, AMC391476/\$30.00, AMC391477/\$30.00, AMC391476/\$30.00, AMC391477/\$30.00, AMC391478/\$30.00, AMC391479/\$30.00, AMC391478/\$30.00, AMC391479/\$30.00, AMC391481/\$30.00, AMC391482/\$30.00, AMC391483/\$30.00, AMC3 | | |
|---|---|--|---------|---------|
| \$30.00, AMC391492/\$30.00, AMC391493/ \$30.00, AMC391494/\$30.00, AMC391497/ \$30.00, AMC391498/\$30.00, AMC391499/ \$30.00, AMC391500/\$30.00, AMC391501/ \$30.00, AMC391502/\$30.00, AMC391503/ \$30.00, AMC391504/\$30.00, AMC391505/ \$30.00, AMC391508/\$30.00, AMC391507/ \$30.00, AMC391508/\$30.00, AMC391509/ \$30.00, AMC391510/\$30.00, AMC391511/ \$30.00, AMC391512/\$30.00, AMC391513/ \$30.00, AMC391514/\$30.00, AMC391515/ \$30.00, AMC391516/\$30.00, AMC391517/ \$30.00, AMC391518/\$30.00, AMC391519/ \$30.00, AMC391520/\$30.00, AMC391521/ \$30.00, AMC391522/\$30.00, AMC391522/ \$30.00, AMC391524/\$30.00, AMC391522/ \$30.00, AMC391526/\$30.00, AMC391527/ \$30.00, AMC391528/\$30.00, AMC391527/ \$30.00, AMC391528/\$30.00, AMC391529/ | 3 | \$30.00, AMC391488/\$30.00, AMC391489/ | - n/a - | 4530.00 |
| \$30.00, AMC391496/\$30.00, AMC391497/ \$30.00, AMC391498/\$30.00, AMC391501/ \$30.00, AMC391500/\$30.00, AMC391503/ \$30.00, AMC391502/\$30.00, AMC391505/ \$30.00, AMC391506/\$30.00, AMC391507/ \$30.00, AMC391508/\$30.00, AMC391509/ \$30.00, AMC391510/\$30.00, AMC391511/ \$30.00, AMC391512/\$30.00, AMC391513/ \$30.00, AMC391514/\$30.00, AMC391515/ \$30.00, AMC391516/\$30.00, AMC391517/ \$30.00, AMC391518/\$30.00, AMC391519/ \$30.00, AMC391520/\$30.00, AMC391521/ \$30.00, AMC391522/\$30.00, AMC391522/ \$30.00, AMC391524/\$30.00, AMC391522/ \$30.00, AMC391526/\$30.00, AMC391527/ \$30.00, AMC391528/\$30.00, AMC391529/ | | \$30.00, AMC391492/\$30.00, AMC391493/ | | |
| \$30.00, AMC391502/\$30.00, AMC391503/ \$30.00, AMC391504/\$30.00, AMC391507/ \$30.00, AMC391508/\$30.00, AMC391509/ \$30.00, AMC391510/\$30.00, AMC391511/ \$30.00, AMC391512/\$30.00, AMC391513/ \$30.00, AMC391514/\$30.00, AMC391515/ \$30.00, AMC391516/\$30.00, AMC391517/ \$30.00, AMC391518/\$30.00, AMC391519/ \$30.00, AMC391520/\$30.00, AMC391521/ \$30.00, AMC391522/\$30.00, AMC391523/ \$30.00, AMC391524/\$30.00, AMC391525/ \$30.00, AMC391526/\$30.00, AMC391527/ \$30.00, AMC391528/\$30.00, AMC391529/ | | \$30.00, AMC391496/\$30.00, AMC391497/ \$30.00, AMC391498/\$30.00, AMC391499/ | | |
| \$30.00, AMC391506/\$30.00, AMC391507/ \$30.00, AMC391508/\$30.00, AMC391511/ \$30.00, AMC391512/\$30.00, AMC391513/ \$30.00, AMC391514/\$30.00, AMC391515/ \$30.00, AMC391516/\$30.00, AMC391517/ \$30.00, AMC391518/\$30.00, AMC391519/ \$30.00, AMC391520/\$30.00, AMC391521/ \$30.00, AMC391522/\$30.00, AMC391523/ \$30.00, AMC391524/\$30.00, AMC391525/ \$30.00, AMC391526/\$30.00, AMC391527/ \$30.00, AMC391528/\$30.00, AMC391529/ | | \$30.00, AMC391502/\$30.00, AMC391503/ | | |
| \$30.00, AMC391508/\$30.00, AMC391509/ \$30.00, AMC391510/\$30.00, AMC391511/ \$30.00, AMC391512/\$30.00, AMC391513/ \$30.00, AMC391514/\$30.00, AMC391515/ \$30.00, AMC391516/\$30.00, AMC391517/ \$30.00, AMC391518/\$30.00, AMC391519/ \$30.00, AMC391520/\$30.00, AMC391521/ \$30.00, AMC391522/\$30.00, AMC391523/ \$30.00, AMC391524/\$30.00, AMC391525/ \$30.00, AMC391526/\$30.00, AMC391527/ \$30.00, AMC391528/\$30.00, AMC391529/ | | | | |
| \$30.00, AMC391512/\$30.00, AMC391513/ \$30.00, AMC391514/\$30.00, AMC391515/ \$30.00, AMC391516/\$30.00, AMC391519/ \$30.00, AMC391520/\$30.00, AMC391521/ \$30.00, AMC391522/\$30.00, AMC391523/ \$30.00, AMC391524/\$30.00, AMC391525/ \$30.00, AMC391526/\$30.00, AMC391527/ \$30.00, AMC391528/\$30.00, AMC391529/ | | \$30.00, AMC391508/\$30.00, AMC391509/ | | |
| \$30.00, AMC391514/\$30.00, AMC391515/ \$30.00, AMC391516/\$30.00, AMC391517/ \$30.00, AMC391520/\$30.00, AMC391521/ \$30.00, AMC391522/\$30.00, AMC391523/ \$30.00, AMC391524/\$30.00, AMC391525/ \$30.00, AMC391526/\$30.00, AMC391527/ \$30.00, AMC391528/\$30.00, AMC391529/ | | | | |
| \$30.00, AMC391518/\$30.00, AMC391519/ \$30.00, AMC391520/\$30.00, AMC391521/ \$30.00, AMC391522/\$30.00, AMC391523/ \$30.00, AMC391524/\$30.00, AMC391525/ \$30.00, AMC391526/\$30.00, AMC391527/ \$30.00, AMC391528/\$30.00, AMC391529/ | | \$30.00, AMC391514/\$30.00, AMC391515/ | | |
| \$30.00, AMC391520/\$30.00, AMC391521/ \$30.00, AMC391522/\$30.00, AMC391523/ \$30.00, AMC391524/\$30.00, AMC391525/ \$30.00, AMC391526/\$30.00, AMC391527/ \$30.00, AMC391528/\$30.00, AMC391529/ | | | | |
| \$30.00, AMC391524/\$30.00, AMC391525/ \$30.00, AMC391526/\$30.00, AMC391527/ \$30.00, AMC391528/\$30.00, AMC391529/ | | | | |
| \$30.00, AMC391526/\$30.00, AMC391527/ \$30.00, AMC391528/\$30.00, AMC391529/ | | \$30.00, AMC391522/\$30.00, AMC391523/ | | |
| \$30.00, AMC391528/\$30.00, AMC391529/ | | | | |
| | | | | |
| | | \$30.00, AMC391530/\$30.00, AMC391531/ | | |

| \$30.00, AMC391532/\$30.00, AMC391533/ \$30.00, AMC391534/\$30.00, AMC391535/ \$30.00, AMC391536/\$30.00, AMC391537/ \$30.00, AMC391538/\$30.00, AMC391539/ \$30.00, AMC391540/\$30.00, AMC391541/ \$30.00, AMC391542/\$30.00 | | | | | |
|--|--|--|--|--|--|
| Transaction #: 1752363 Date of Transaction: 04/28/2008 | | | | | |
| CUSTOMER: MILLROCK ALASKA LLC 111 WEST 16TH AVE BRISTOL BAY BUILDING, 3RD FL. ANCHORAGE,AK 99501 | | | | | |

| LINE # | QTY | DESCRIPTION | REMARKS | UNIT PRICE | TOTAL |
|-----------|-----|--|---------|---------------|-------|
| | | LOCATABLE MINERALS / MINING | | | |
| | | CLAIMS-NEW, UNADJUD, ONE OR MORE | | | |
| | | AUTH NOS / NEW MINING CLAIM | | | |
| | | PROCESSING FEE \$15 (1930) | | | |
| | | CASES: AMC391543/\$15.00, AMC391544/ | | | |
| | | \$15.00, AMC391545/\$15.00, AMC391546/ | | | |
| | | \$15.00, AMC391547/\$15.00, AMC391548/ | | | |
| | | \$15.00, AMC391549/\$15.00, AMC391550/ | | | |
| | | \$15.00, AMC391551/\$15.00, AMC391552/ | | | |
| | | \$15.00, AMC391553/\$15.00, AMC391554/ | | | |
| | | \$15.00, AMC391555/\$15.00, AMC391556/ | | | |
| | | \$15.00, AMC391557/\$15.00, AMC391558/ | | | |
| | | \$15.00, AMC391559/\$15.00, AMC391560/ | | | |
| | | \$15.00, AMC391561/\$15.00, AMC391562/ | | | |
| | | \$15.00, AMC391563/\$15.00, AMC391564/ | | | |
| | | \$15.00, AMC391565/\$15.00, AMC391566/ | | | |
| | | \$15.00, AMC391567/\$15.00, AMC391568/ | | | |
| | | \$15.00, AMC391569/\$15.00, AMC391570/ | | | |
| | | \$15.00, AMC391571/\$15.00, AMC391572/ | | | |
| | | \$15.00, AMC391573/\$15.00, AMC391574/ | | | |
| | | \$15.00, AMC391575/\$15.00, AMC391576/ | | | |
| | | \$15.00, AMC391577/\$15.00, AMC391578/ | | | |
| | | \$15.00, AMC391579/\$15.00, AMC391580/ | | | |
| | | \$15.00, AMC391581/\$15.00, AMC391582/ | | | |
| | | \$15.00, AMC391583/\$15.00, AMC391584/ | | | |
| | | \$15.00, AMC391585/\$15.00, AMC391586/ | | | |
| | | \$15.00, AMC391587/\$15.00, AMC391588/ | | | |

| | - II | II. | II | il. |
|---|---|---|---|--|
| , AMC391591/\$15.00, AMC391593/\$15.00, AMC391595/\$15.00, AMC391597/\$15.00, AMC391597/\$15.00, AMC391601/\$15.00, AMC391605/\$15.00, AMC391607/\$15.00, AMC391611/\$15.00, AMC391617/\$15.00, AMC391617/\$15.00, AMC391617/\$15.00, AMC391623/\$15.00, AMC391623/\$15.00, AMC391631/\$15.00, AMC391631/\$15.00, AMC391637/\$15.00, AMC391637/\$15.00, AMC391637/\$15.00, AMC391643/\$15.00, AMC391665/\$15.00, AMC391665/\$15.00, AMC391665/\$15.00, AMC391667/\$15.00, AMC391677/\$15.00, AMC391677/ | AMC391592/ AMC391594/ AMC391596/ AMC391600/ AMC391602/ AMC391604/ AMC391608/ AMC391610/ AMC391612/ AMC391614/ AMC391616/ AMC391618/ AMC391620/ AMC391620/ AMC391624/ AMC391628/ AMC391630/ AMC391630/ AMC391630/ AMC391634/ AMC391638/ AMC391638/ AMC391644/ AMC391640/ AMC391640/ AMC391640/ AMC391650/ AMC391650/ AMC391650/ AMC391650/ AMC391650/ AMC391650/ AMC391650/ AMC391666/ AMC391660/ AMC391666/ | | - n/a - | 2250.00 |
| | 0, AMC391591/\$15.00, AMC391595/\$15.00, AMC391597/\$15.00, AMC391597/\$15.00, AMC391601/\$15.00, AMC391603/\$15.00, AMC391605/\$15.00, AMC391607/\$15.00, AMC391611/\$15.00, AMC391613/\$15.00, AMC391615/\$15.00, AMC391617/\$15.00, AMC391621/\$15.00, AMC391621/\$15.00, AMC391623/\$15.00, AMC391631/\$15.00, AMC391631/\$15.00, AMC391637/\$15.00, AMC391637/\$15.00, AMC391637/\$15.00, AMC391637/\$15.00, AMC391643/\$15.00, AMC391665/\$15.00, AMC391665/\$15.00, AMC391665/\$15.00, AMC391667/\$15.00, AMC391673/\$15.00, AMC391673/\$15.00, AMC391673/\$15.00, AMC391675/\$15.00, AMC391675 | 0, AMC391589/\$15.00, AMC391590/ 0, AMC391591/\$15.00, AMC391592/ 0, AMC391593/\$15.00, AMC391594/ 0, AMC391595/\$15.00, AMC391596/ 0, AMC391599/\$15.00, AMC391600/ 0, AMC391601/\$15.00, AMC391602/ 0, AMC391603/\$15.00, AMC391604/ 0, AMC391605/\$15.00, AMC391606/ 0, AMC391607/\$15.00, AMC391608/ 0, AMC391609/\$15.00, AMC391610/ 0, AMC391611/\$15.00, AMC391611/ 0, AMC391611/\$15.00, AMC391614/ 0, AMC391611/\$15.00, AMC391611/ 0, AMC391617/\$15.00, AMC391618/ 0, AMC391619/\$15.00, AMC391618/ 0, AMC391619/\$15.00, AMC391620/ 0, AMC391621/\$15.00, AMC391620/ 0, AMC391621/\$15.00, AMC391624/ 0, AMC391625/\$15.00, AMC391628/ 0, AMC391631/\$15.00, AMC391630/ 0, AMC391631/\$15.00, AMC391634/ 0, AMC391637/\$15.00, AMC391638/ 0, AMC391637/\$15.00, AMC391644/ 0, AMC391641/\$15.00, AMC391646/ 0, AMC391641/\$15.00, AMC391644/ 0, AMC391641/\$15.00, AMC391644/ 0, AMC391641/\$15.00, AMC391644/ 0, AMC391647/\$15.00, AMC391646/ 0, AMC391657/\$15.00, AMC391650/ 0, AMC391657/\$15.00, AMC391656/ 0, AMC391657/\$15.00, AMC391666/ 0, AMC391665/\$15.00, AMC391666/ 0, AMC391667/\$15.00, AMC391666/ 0, AMC39167/\$15.00, AMC391666/ 0, AMC39167/\$15.00, AMC391666/ 0, AMC39167/\$15.00, AMC391666/ 0, AMC39167/\$15.00, AMC391666/ 0, AMC391667/\$15.00, AMC391666/ | 0, AMC391591/\$15.00, AMC391592/ 0, AMC391593/\$15.00, AMC391594/ 0, AMC391597/\$15.00, AMC391598/ 0, AMC391597/\$15.00, AMC391602/ 0, AMC391601/\$15.00, AMC391602/ 0, AMC391603/\$15.00, AMC391606/ 0, AMC391607/\$15.00, AMC391608/ 0, AMC391607/\$15.00, AMC391610/ 0, AMC391609/\$15.00, AMC391610/ 0, AMC391611/\$15.00, AMC391614/ 0, AMC391613/\$15.00, AMC391614/ 0, AMC391615/\$15.00, AMC391618/ 0, AMC391617/\$15.00, AMC391618/ 0, AMC391619/\$15.00, AMC391620/ 0, AMC391621/\$15.00, AMC391620/ 0, AMC391621/\$15.00, AMC391624/ 0, AMC391625/\$15.00, AMC391624/ 0, AMC391625/\$15.00, AMC391636/ 0, AMC391633/\$15.00, AMC391634/ 0, AMC391637/\$15.00, AMC391634/ 0, AMC391637/\$15.00, AMC391638/ 0, AMC391637/\$15.00, AMC391640/ 0, AMC391641/\$15.00, AMC391640/ 0, AMC391644/\$15.00, AMC391640/ 0, AMC391647/\$15.00, AMC391644/ 0, AMC391647/\$15.00, AMC391646/ 0, AMC391655/\$15.00, AMC391654/ 0, AMC391657/\$15.00, AMC391654/ 0, AMC391657/\$15.00, AMC391666/ 0, AMC391667/\$15.00, AMC391668/ 0, AMC391667/\$15.00, AMC391666/ 0, AMC391667/\$15.00, AMC391668/ 0, AMC391667/\$15.00, AMC391666/ 0, AMC391667/\$15.00, AMC391668/ 0, AMC391667/\$15.00, AMC391666/ 0, AMC391667/\$15.00, AMC391670/ | 0, AMC391591/\$15.00, AMC391592/ 0, AMC391593/\$15.00, AMC391596/ 0, AMC391595/\$15.00, AMC391598/ 0, AMC391599/\$15.00, AMC391600/ 0, AMC391601/\$15.00, AMC391600/ 0, AMC391603/\$15.00, AMC391606/ 0, AMC391605/\$15.00, AMC391606/ 0, AMC391605/\$15.00, AMC391608/ 0, AMC391609/\$15.00, AMC391610/ 0, AMC391611/\$15.00, AMC391610/ 0, AMC391611/\$15.00, AMC391611/ 0, AMC391611/\$15.00, AMC391616/ 0, AMC391615/\$15.00, AMC391618/ 0, AMC391619/\$15.00, AMC391618/ 0, AMC391621/\$15.00, AMC391622/ 0, AMC391623/\$15.00, AMC391624/ 0, AMC391625/\$15.00, AMC391624/ 0, AMC391625/\$15.00, AMC391636/ 0, AMC391633/\$15.00, AMC391636/ 0, AMC391631/\$15.00, AMC391636/ 0, AMC391637/\$15.00, AMC391636/ 0, AMC391637/\$15.00, AMC391644/ 0, AMC391641/\$15.00, AMC391644/ 0, AMC391641/\$15.00, AMC391644/ 0, AMC391641/\$15.00, AMC391646/ 0, AMC391647/\$15.00, AMC391656/ 0, AMC391657/\$15.00, AMC391656/ 0, AMC391657/\$15.00, AMC391656/ 0, AMC391665/\$15.00, AMC391666/ 0, AMC391667/\$15.00, AMC391666/ |

| \$15.00, AMC391679/\$15.00, AMC391680/ \$15.00, AMC391681/\$15.00, AMC391682/ \$15.00, AMC391683/\$15.00, AMC391684/ \$15.00, AMC391685/\$15.00, AMC391686/ \$15.00, AMC391687/\$15.00, AMC391688/ \$15.00, AMC391689/\$15.00, AMC391690/ \$15.00, AMC391691/\$15.00, AMC391692/ \$15.00 | | |
|---|--|--|
| LOCATABLE MINERALS / MINING CLAIMS-NEW, UNADJUD, ONE OR MORE AUTH NOS / NEW MINING CLAIM LOCATION FEE \$30 (1993) CASES: AMC391543/\$30.00, AMC391544/ \$30.00, AMC391545/\$30.00, AMC391546/ \$30.00, AMC391547/\$30.00, AMC391550/ \$30.00, AMC391551/\$30.00, AMC391552/ \$30.00, AMC391551/\$30.00, AMC391552/ \$30.00, AMC391555/\$30.00, AMC391556/ \$30.00, AMC391555/\$30.00, AMC391556/ \$30.00, AMC391557/\$30.00, AMC391556/ \$30.00, AMC391559/\$30.00, AMC391560/ \$30.00, AMC391561/\$30.00, AMC391562/ \$30.00, AMC391563/\$30.00, AMC391566/ \$30.00, AMC391565/\$30.00, AMC391566/ \$30.00, AMC391567/\$30.00, AMC391566/ \$30.00, AMC391569/\$30.00, AMC391570/ \$30.00, AMC391571/\$30.00, AMC391570/ \$30.00, AMC391573/\$30.00, AMC391576/ \$30.00, AMC391577/\$30.00, AMC391576/ \$30.00, AMC391579/\$30.00, AMC391578/ \$30.00, AMC391579/\$30.00, AMC391580/ \$30.00, AMC391581/\$30.00, AMC391586/ \$30.00, AMC391587/\$30.00, AMC391586/ \$30.00, AMC391587/\$30.00, AMC391586/ \$30.00, AMC391589/\$30.00, AMC391586/ \$30.00, AMC391589/\$30.00, AMC391590/ \$30.00, AMC391591/\$30.00, AMC391590/ \$30.00, AMC391591/\$30.00, AMC391594/ \$30.00, AMC391597/\$30.00, AMC391596/ \$30.00, AMC391597/\$30.00, AMC391596/ \$30.00, AMC391597/\$30.00, AMC391596/ \$30.00, AMC391597/\$30.00, AMC391596/ \$30.00, AMC391597/\$30.00, AMC391598/ \$30.00, AMC391597/\$30.00, AMC391598/ \$30.00, AMC391597/\$30.00, AMC391596/ \$30.00, AMC391597/\$30.00, AMC391600/ \$30.00, AMC391601/\$30.00, AMC391606/ \$30.00, AMC391605/\$30.00, AMC391606/ \$30.00, AMC391607/\$30.00, AMC391606/ \$30.00, AMC391607/\$30.00, AMC391606/ | | |

| 2 150 | \$30.00, AMC391613/\$30.00, AMC391614/\$30.00, AMC391615/\$30.00, AMC391616/\$30.00, AMC391617/\$30.00, AMC391620/\$30.00, AMC391621/\$30.00, AMC391622/\$30.00, AMC391622/\$30.00, AMC391622/\$30.00, AMC391626/\$30.00, AMC391626/\$30.00, AMC391626/\$30.00, AMC391626/\$30.00, AMC391629/\$30.00, AMC391630/\$30.00, AMC391631/\$30.00, AMC391632/\$30.00, AMC391631/\$30.00, AMC391632/\$30.00, AMC391633/\$30.00, AMC391636/\$30.00, AMC391635/\$30.00, AMC391636/\$30.00, AMC391637/\$30.00, AMC391638/\$30.00, AMC391637/\$30.00, AMC391640/\$30.00, AMC391641/\$30.00, AMC391640/\$30.00, AMC391641/\$30.00, AMC391644/\$30.00, AMC391646/\$30.00, AMC391647/\$30.00, AMC391648/\$30.00, AMC391649/\$30.00, AMC391664/\$30.00, AMC391656/\$30.00, AMC391656/\$30.00, AMC391656/\$30.00, AMC391656/\$30.00, AMC391656/\$30.00, AMC391656/\$30.00, AMC391656/\$30.00, AMC391666/\$30.00, AMC391661/\$30.00, AMC391666/\$30.00, AMC391667/\$30.00, AMC391666/\$30.00, AMC391667/\$30.00, AMC391667/\$30.00, AMC391667/\$30.00, AMC391672/\$30.00, AMC391677/\$30.00, AMC391670/\$30.00, AMC391677/\$30.00, AMC391670/\$30.00, AMC391677/\$30.00, AMC391670/\$30.00, AMC391677/\$30.00, AMC391670/\$30.00, AMC391677/\$30.00, AMC391678/\$30.00, AMC391677/\$30.00, AMC391678/\$30.00, AMC391678/\$30.00, AMC391688/\$30.00, AMC391687/\$30.00, AMC391678/\$30.00, AMC391688/\$30.00, AMC391687/\$30.00, AMC391678/\$30.00, AMC391688/\$30.00, AMC3 | | - n/a - | 4500.00 |
|-------|--|--|---------|---------|
|-------|--|--|---------|---------|

| 3 | AUTH NOS / NEW MINING CLM MAINT FEE \$125 (1993) CASES: AMC391543/\$125.00, AMC391544/\$125.00, AMC391545/\$125.00, AMC391546/\$125.00, AMC391546/\$125.00, AMC391546/\$125.00, AMC391551/\$125.00, AMC391555/\$125.00, AMC391555/\$125.00, AMC391555/\$125.00, AMC391556/\$125.00, AMC391555/\$125.00, AMC391556/\$125.00, AMC391555/\$125.00, AMC391556/\$125.00, AMC391556/\$125.00, AMC391566/\$125.00, AMC391576/\$125.00, AMC391570/\$125.00, AMC391570/\$125.00, AMC391571/\$125.00, AMC391570/\$125.00, AMC391577/\$125.00, AMC391576/\$125.00, AMC391577/\$125.00, AMC391576/\$125.00, AMC391577/\$125.00, AMC391576/\$125.00, AMC391576/\$125.00, AMC391576/\$125.00, AMC391576/\$125.00, AMC391576/\$125.00, AMC391578/\$125.00, AMC391578/\$125.00, AMC391578/\$125.00, AMC391589/\$125.00, AMC391580/\$125.00, AMC391581/\$125.00, AMC391586/\$125.00, AMC391589/\$125.00, AMC391586/\$125.00, AMC391589/\$125.00, AMC391586/\$125.00, AMC391589/\$125.00, AMC391586/\$125.00, AMC391589/\$125.00, AMC391586/\$125.00, AMC391589/\$125.00, AMC391590/\$125.00, AMC391597/\$125.00, AMC391590/\$125.00, AMC391597/\$125.00, AMC391596/\$125.00, AMC391590/\$125.00, AMC391591/\$125.00, AMC391596/\$125.00, AMC391590/\$125.00, AMC391601/\$125.00, AMC391611/\$125.00, AMC391610/\$125.00, AMC391611/\$125.00, AMC391611/\$125.00, AMC391611/\$125.00, AMC391611/\$125.00, AMC391611/\$125.00, AMC391621/\$125.00, AMC391621/\$125.00, AMC391621/\$125.00, AMC391620/\$125.00, AMC391621/\$125.00, AMC391621/\$125.00, AMC391621/\$125. | MAINT 2008 | - n/a - | 18750.00 |
|---|--|---------------|---------|----------|
|---|--|---------------|---------|----------|

| II | #125 00 AMG201(20/#125 00 AMG201(20/ | I II | II |
|------------|--|------|----|
| | \$125.00, AMC391629/\$125.00, AMC391630/ | | |
| | \$125.00, AMC391631/\$125.00, AMC391632/ | | |
| | \$125.00, AMC391633/\$125.00, AMC391634/ | | |
| | \$125.00, AMC391635/\$125.00, AMC391636/ | | |
| | \$125.00, AMC391637/\$125.00, AMC391638/ | | |
| | \$125.00, AMC391639/\$125.00, AMC391640/ | | |
| | \$125.00, AMC391641/\$125.00, AMC391642/ | | |
| | \$125.00, AMC391643/\$125.00, AMC391644/ | | |
| | \$125.00, AMC391645/\$125.00, AMC391646/ | | |
| | \$125.00, AMC391647/\$125.00, AMC391648/ | | |
| | \$125.00, AMC391649/\$125.00, AMC391650/ | | |
| | \$125.00, AMC391651/\$125.00, AMC391652/ | | |
| | \$125.00, AMC391653/\$125.00, AMC391654/ | | |
| | \$125.00, AMC391655/\$125.00, AMC391656/ | | |
| | \$125.00, AMC391657/\$125.00, AMC391658/ | | |
| | \$125.00, AMC391659/\$125.00, AMC391660/ | | |
| | \$125.00, AMC391661/\$125.00, AMC391662/ | | |
| | \$125.00, AMC391663/\$125.00, AMC391664/ | | |
| | \$125.00, AMC391665/\$125.00, AMC391666/ | | |
| | \$125.00, AMC391667/\$125.00, AMC391668/ | | |
| | \$125.00, AMC391669/\$125.00, AMC391670/ | | |
| | \$125.00, AMC391671/\$125.00, AMC391672/ | | |
| 7 | \$125.00, AMC391673/\$125.00, AMC391674/ | | |
| | \$125.00, AMC391675/\$125.00, AMC391676/ | | |
| | \$125.00, AMC391677/\$125.00, AMC391678/ | | |
| | \$125.00, AMC391679/\$125.00, AMC391680/ | | |
| | \$125.00, AMC391681/\$125.00, AMC391682/ | | |
| | \$125.00, AMC391683/\$125.00, AMC391684/ | | |
| | \$125.00, AMC391685/\$125.00, AMC391686/ | | |
| | \$125.00, AMC391687/\$125.00, AMC391688/ | | |
| | \$125.00, AMC391689/\$125.00, AMC391690/ | | |
| | \$125.00, AMC391691/\$125.00, AMC391692/ | | |
| | \$125.00 | | |
| Transactio | n #· 1752400 | | |
| ansactio | n #: 1752400 | | |

Date of Transaction: 04/28/2008

CUSTOMER: MILLROCK ALASKA LLC
111 WEST 16TH AVE

BRISTOL BAY BUILDING, 3RD FL.

ANCHORAGE,AK 99501

| LINE # | QTY | DESCRIPTION | REMARKS | UNIT PRICE | TOTAL |
|-----------|-----|-------------|---------|---------------|-------|
| | | | | | |

| 149.00 | LOCATABLE MINERALS / MINING CLAIMS-NEW,UNADJUD, ONE OR MORE AUTH NOS / NEW MINING CLAIM PROCESSING FEE \$15 (1930) CASES: AMC391693/\$15.00, AMC391694/ \$15.00, AMC391695/\$15.00, AMC391696/ \$15.00, AMC391699/\$15.00, AMC391700/ \$15.00, AMC391701/\$15.00, AMC391702/ \$15.00, AMC391703/\$15.00, AMC391702/ \$15.00, AMC391705/\$15.00, AMC391706/ \$15.00, AMC391705/\$15.00, AMC391708/ \$15.00, AMC391707/\$15.00, AMC391708/ \$15.00, AMC391709/\$15.00, AMC391710/ \$15.00, AMC391711/\$15.00, AMC391710/ \$15.00, AMC391711/\$15.00, AMC391716/ \$15.00, AMC391715/\$15.00, AMC391716/ \$15.00, AMC391715/\$15.00, AMC391716/ \$15.00, AMC391715/\$15.00, AMC391716/ \$15.00, AMC391719/\$15.00, AMC391720/ \$15.00, AMC391721/\$15.00, AMC391722/ \$15.00, AMC391725/\$15.00, AMC391722/ \$15.00, AMC391725/\$15.00, AMC391728/ \$15.00, AMC391729/\$15.00, AMC391728/ \$15.00, AMC391731/\$15.00, AMC391730/ \$15.00, AMC391731/\$15.00, AMC391730/ \$15.00, AMC391737/\$15.00, AMC391736/ \$15.00, AMC391737/\$15.00, AMC391736/ \$15.00, AMC391737/\$15.00, AMC391746/ \$15.00, AMC391741/\$15.00, AMC391746/ \$15.00, AMC391745/\$15.00, AMC391746/ \$15.00, AMC391745/\$15.00, AMC391746/ \$15.00, AMC391745/\$15.00, AMC391750/ \$15.00, AMC391751/\$15.00, AMC391756/ \$15.00, AMC391755/\$15.00, AMC391756/ \$15.00, AMC391755/\$15.00, AMC391756/ \$15.00, AMC391757/\$15.00, AMC391756/ \$15.00, AMC391755/\$15.00, AMC391756/ \$15.00, AMC391755/\$15.00, AMC391756/ \$15.00, AMC391755/\$15.00, AMC391756/ \$15.00, AMC391755/\$15.00, AMC391756/ \$15.00, AMC391757/\$15.00, AMC391760/ \$15.00, AMC391756/\$15.00, AMC391766/ \$15.00, AMC391769/\$15.00, AMC391766/ \$15.00, AMC391769/\$15.00, AMC391766/ \$15.00, AMC391769/\$15.00, AMC391766/ \$15.00, AMC391769/\$15.00, AMC391770/ \$15.00, AMC391769/\$15.00, AMC391770/ \$15.00, AMC391769/\$15.00, AMC391770/ \$15.00, AMC391773/\$15.00, AMC391770/ \$15.00, AMC391773/\$15.00, AMC391770/ \$15.00, AMC391773/\$15.00, AMC391770/ \$15.00, AMC391773/\$15.00, AMC391770/ | | - n/a - | 2235.00 |
|--------|---|--|---------|---------|
|--------|---|--|---------|---------|

| • | | | |
|----|--|------|-----|
| 11 | | 1 11 | и и |
| | \$15.00, AMC391775/\$15.00, AMC391776/ | | |
| | \$15.00, AMC391777/\$15.00, AMC391778/ | | |
| | \$15.00, AMC391779/\$15.00, AMC391780/ | | |
| | \$15.00, AMC391781/\$15.00, AMC391782/ | | |
| | \$15.00, AMC391783/\$15.00, AMC391784/ | | |
| | \$15.00, AMC391785/\$15.00, AMC391786/ | | |
| | \$15.00, AMC391787/\$15.00, AMC391788/ | | |
| | \$15.00, AMC391789/\$15.00, AMC391790/ | | |
| | \$15.00, AMC391791/\$15.00, AMC391792/ | | |
| | \$15.00, AMC391793/\$15.00, AMC391794/ | | |
| | \$15.00, AMC391795/\$15.00, AMC391796/ | | |
| | \$15.00, AMC391797/\$15.00, AMC391798/ | | |
| | \$15.00, AMC391799/\$15.00, AMC391800/ | | |
| | \$15.00, AMC391801/\$15.00, AMC391802/ | | |
| | \$15.00, AMC391803/\$15.00, AMC391804/ | | |
| | \$15.00, AMC391805/\$15.00, AMC391806/ | | |
| | \$15.00, AMC391807/\$15.00, AMC391808/ | | |
| | \$15.00, AMC391809/\$15.00, AMC391810/ | | |
| | \$15.00, AMC391811/\$15.00, AMC391812/ | | |
| | \$15.00, AMC391813/\$15.00, AMC391814/ \$15.00, AMC391815/\$15.00, AMC391816/ | | |
| | \$15.00, AMC391817/\$15.00, AMC391818/ | | |
| | \$15.00, AMC391819/\$15.00, AMC391820/ | | |
| | \$15.00, AMC391821/\$15.00, AMC391822/ | | |
| | \$15.00, AMC391823/\$15.00, AMC391824/ | | |
| | \$15.00, AMC391825/\$15.00, AMC391826/ | | |
| | \$15.00, AMC391827/\$15.00, AMC391828/ | | |
| | \$15.00, AMC391829/\$15.00, AMC391830/ | | |
| | \$15.00, AMC391831/\$15.00, AMC391832/ | | |
| | \$15.00, AMC391833/\$15.00, AMC391834/ | | |
| | \$15.00, AMC391835/\$15.00, AMC391836/ | | |
| | \$15.00, AMC391837/\$15.00, AMC391838/ | | |
| | \$15.00, AMC391839/\$15.00, AMC391840/ | | |
| | \$15.00, AMC391841/\$15.00 | | |
| | | | |
| | LOCATABLE MINERALS / MINING | | |
| | CLAIMS-NEW, UNADJUD, ONE OR MORE | | |
| | AUTH NOS / NEW MINING CLAIM | | |
| | LOCATION FEE \$30 (1993) | | |
| | CASES: AMC391693/\$30.00, AMC391694/ | | |
| | \$30.00, AMC391695/\$30.00, AMC391696/ | | |
| | \$30.00, AMC391697/\$30.00, AMC391698/ | | |
| | \$30.00, AMC391699/\$30.00, AMC391700/ | | |
| | \$30.00, AMC391701/\$30.00, AMC391702/ | | |
| | \$30.00, AMC391703/\$30.00, AMC391704/ | | |
| | \$30.00, AMC391705/\$30.00, AMC391706/ | | |

\$30.00, AMC391707/\$30.00, AMC391708/ \$30.00, AMC391709/\$30.00, AMC391710/ |\$30.00, AMC391711/\$30.00, AMC391712/ \$30.00, AMC391713/\$30.00, AMC391714/ |\$30.00, AMC391715/\$30.00, AMC391716/ |\$30.00, AMC391717/\$30.00, AMC391718/ \$30.00, AMC391719/\$30.00, AMC391720/ \$30.00, AMC391721/\$30.00, AMC391722/ \$30.00, AMC391723/\$30.00, AMC391724/ \$30.00, AMC391725/\$30.00, AMC391726/ \$30.00, AMC391727/\$30.00, AMC391728/ \$30.00, AMC391729/\$30.00, AMC391730/ \$30.00, AMC391731/\$30.00, AMC391732/ |\$30.00, AMC391733/\$30.00, AMC391734/ \$30.00, AMC391735/\$30.00, AMC391736/ \$30.00, AMC391737/\$30.00, AMC391738/ \$30.00, AMC391739/\$30.00, AMC391740/ \$30.00, AMC391741/\$30.00, AMC391742/ \$30.00, AMC391743/\$30.00, AMC391744/ \$30.00, AMC391745/\$30.00, AMC391746/ \$30.00, AMC391747/\$30.00, AMC391748/ |\$30.00, AMC391749/\$30.00, AMC391750/ 149.00||\$30.00, AMC391751/\$30.00, AMC391752/ 4470.00 - n/a -|\$30.00, AMC391753/\$30.00, AMC391754/ |\$30.00, AMC391755/\$30.00, AMC391756/ \$30.00, AMC391757/\$30.00, AMC391758/ \$30.00, AMC391759/\$30.00, AMC391760/ \$30.00, AMC391761/\$30.00, AMC391762/ \$30.00, AMC391763/\$30.00, AMC391764/ \$30.00, AMC391765/\$30.00, AMC391766/ \$30.00, AMC391767/\$30.00, AMC391768/ \$30.00, AMC391769/\$30.00, AMC391770/ \$30.00, AMC391771/\$30.00, AMC391772/ \$30.00, AMC391773/\$30.00, AMC391774/ \$30.00, AMC391775/\$30.00, AMC391776/ \$30.00, AMC391777/\$30.00, AMC391778/ \$30.00, AMC391779/\$30.00, AMC391780/ \$30.00, AMC391781/\$30.00, AMC391782/ \$30.00, AMC391783/\$30.00, AMC391784/ \$30.00, AMC391785/\$30.00, AMC391786/ \$30.00, AMC391787/\$30.00, AMC391788/ \$30.00, AMC391789/\$30.00, AMC391790/ \$30.00, AMC391791/\$30.00, AMC391792/ \$30.00, AMC391793/\$30.00, AMC391794/ \$30.00, AMC391795/\$30.00, AMC391796/

2

| \$30.00, AMC391797/\$30.00, AMC391798/ \$30.00, AMC391799/\$30.00, AMC391800/ \$30.00, AMC391801/\$30.00, AMC391802/ \$30.00, AMC391803/\$30.00, AMC391804/ \$30.00, AMC391805/\$30.00, AMC391806/ \$30.00, AMC391809/\$30.00, AMC391810/ \$30.00, AMC391811/\$30.00, AMC391812/ \$30.00, AMC391813/\$30.00, AMC391812/ \$30.00, AMC391815/\$30.00, AMC391816/ \$30.00, AMC391817/\$30.00, AMC391816/ \$30.00, AMC391817/\$30.00, AMC391818/ \$30.00, AMC391819/\$30.00, AMC391820/ \$30.00, AMC391821/\$30.00, AMC391822/ \$30.00, AMC391823/\$30.00, AMC391824/ \$30.00, AMC391825/\$30.00, AMC391826/ \$30.00, AMC391827/\$30.00, AMC391828/ \$30.00, AMC391829/\$30.00, AMC391830/ \$30.00, AMC391831/\$30.00, AMC391830/ \$30.00, AMC391831/\$30.00, AMC391834/ \$30.00, AMC391833/\$30.00, AMC391834/ \$30.00, AMC391835/\$30.00, AMC391836/ \$30.00, AMC391837/\$30.00, AMC391838/ \$30.00, AMC391837/\$30.00, AMC391838/ \$30.00, AMC391839/\$30.00, AMC391840/ \$30.00, AMC391841/\$30.00 | | |
|---|--|--|
| LOCATABLE MINERALS / MINING CLAIMS-NEW, UNADJUD, ONE OR MORE AUTH NOS / NEW MINING CLM MAINT FEE \$125 (1993 CASES: AMC391693/\$125.00, AMC391694/\$125.00, AMC391695/\$125.00, AMC391696/\$125.00, AMC391699/\$125.00, AMC391698/\$125.00, AMC391699/\$125.00, AMC391700/\$125.00, AMC391701/\$125.00, AMC391702/\$125.00, AMC391703/\$125.00, AMC391704/\$125.00, AMC391705/\$125.00, AMC391706/\$125.00, AMC391705/\$125.00, AMC391706/\$125.00, AMC391709/\$125.00, AMC391710/\$125.00, AMC391711/\$125.00, AMC391721/\$125.00, AMC391721/\$125.00, AMC391722/\$125.00, AMC391722/\$125.00, AMC391725/\$125.00, AMC391728/\$125.00, AMC391725/\$125.00, AMC391728/\$125.00, AMC391727/\$125.00, AMC391728/\$125.00, AMC391727/\$125.00, AMC391728/\$125.00, AMC391728/\$125.00, AMC391727/\$125.00, AMC391728/\$125.00, AMC391728/\$ | | |

| 3 | | \$125.00, \$12 | AMC391 | 729/\$125.00 731/\$125.00 733/\$125.00 735/\$125.00 737/\$125.00 739/\$125.00 741/\$125.00 745/\$125.00 745/\$125.00 749/\$125.00 753/\$125.00 753/\$125.00 753/\$125.00 755/\$125.00 757/\$125.00 761/\$125.00 765/\$125.00 765/\$125.00 765/\$125.00 777/\$125.00 779/\$125.00 | , AMC3917 , AMC3 | 732/ 734/ 736/ 736/ 740/ 742/ 744/ 748/ 750/ 752/ 756/ 758/ 760/ 768/ 770/ 772/ 774/ 778/ 778/ 778/ 788/ 790/ 792/ 794/ 798/ 806/ 808/ 806/ 808/ 810/ 816/ 816/ 816/ 816/ 816/ 816/ 816/ 816 | MAINT 2008 | - n/a - | 18625.00 |
|---|--|---|---|---|--|---|---------------|---------|----------|
|---|--|---|---|---|--|---|---------------|---------|----------|

| | 7 | ГОТА | 1. 9 | |
|--|---|------|------|----|
| \$125.00, AMC391841/\$125.00 | | | | |
| \$125.00, AMC391839/\$125.00, AMC391840/ | | | | |
| \$125.00, AMC391837/\$125.00, AMC391838/ | | | | |
| \$125.00, AMC391835/\$125.00, AMC391836/ | | | | |
| \$125.00, AMC391833/\$125.00, AMC391834/ | | | | |
| \$125.00, AMC391829/\$125.00, AMC391830/ \$125.00, AMC391831/\$125.00, AMC391832/ | | | | |
| \$125.00, AMC391827/\$125.00, AMC391828/ \$125.00, AMC391829/\$125.00, AMC391830/ | | | | |
| \$125.00, AMC391823/\$125.00, AMC391828/ | | | | |
| \$125.00, AMC391825/\$125.00, AMC391824/ | | | | |
| \$125.00, AMC391821/\$125.00, AMC391822/ | | | | |
| \$125.00, AMC391821/\$125.00, AMC391822/ | | | | |
| \$125.00, AMC391819/\$125.00, AMC391820/ | | 11 | | II |

| | PAYMENT INFORMATION | | | | | | |
|---|---------------------|--------------------------------|----------------------|--|--|--|--|
| 1 | AMOUNT: | \$92,310.00 | POSTMARKED: N/A | | | | |
| | TYPE: | CHECK | RECEIVED: 04/29/2008 | | | | |
| | CHECK NO: | 10151 | | | | | |
| | NAME: | EXPLORE, LLC | | | | | |
| | | 16515 CENTERFIELD DRIVE, STE 2 | | | | | |
| | | EAGLE RIVER AK 99577 | | | | | |
| 2 | AMOUNT: | \$3,740.00 | POSTMARKED: N/A | | | | |
| | TYPE: | CHECK | RECEIVED: 04/29/2008 | | | | |
| | CHECK NO: | 10159 | | | | | |
| | NAME: | EXPLORE, LLC | | | | | |
| | | 16515 CENTERFIELD DRIVE, ST | E 2 | | | | |
| | | EAGLE RIVER AK 99577 | | | | | |

| REMARKS | |
|---------|--|
| | |
| | |

This receipt was generated by the automated BLM Collections and Billing System and is a paper representation of a portion of the official electronic record contained therein.

These documents have been scanned! Do not place un-scanned documents beneath this notice! Do not remove this notice from this file!

> GPO Jacket No. 560-102 Print Order 61540 Rise Business Services, LLC Job=AZ15 5/23/2019



Box Number = AZ15082



Claim Begin-End: AMC391277-AMC391542

2 Correspondence



NO DOCUMENTS FOUND

NO DOCUMENTS FOUND NO DOCUMENTS FOUND

These documents have been scanned! Do not place un-scanned documents beneath this notice! Do not remove this notice from this file!

> GPO Jacket No. 560-102 Print Order 61540 Rise Business Services, LLC Job=AZ15 5/23/2019



Box Number = AZ15082



Claim Begin-End: AMC391277-AMC391542

3 Transfers



NO DOCUMENTS FOUND

NO DOCUMENTS FOUND NO DOCUMENTS FOUND

These documents have been scanned! Do not place un-scanned documents beneath this notice! Do not remove this notice from this file!

> GPO Jacket No. 560-102 Print Order 61540 Rise Business Services, LLC Job=AZ15 5/23/2019



Box Number = AZ15082



Claim Begin-End: AMC391277-AMC391542

4 Annual Filings



DEPARTMENT OF THE INTERIOR BUREAU OF LAND MANAGEMENT MINING CLAIMS

Run Date/Time: 8/27/2019

MC Maintenance Fees Paid Through the BLM Pay Portal (by Date Paid)

Page 162 Of 216

CBS Receipt: 4540455

Printed For Lead File # AMC391277

Agency Tracking ID: 1566521803

Assessment Year: 2020

1000000ment rear. 2020

Paid On: 8/23/2019

Number of BLM Serial Nr: 10

Total Amount Paid: \$1,650.00

| Claim Name | BLM Serial No | Lead File No | Amount Paid |
|------------|---------------|--------------|-------------|
| JOSE 11 | AMC391587 | AMC391277 | \$165.00 |
| JOSE 51 | AMC391625 | AMC391277 | \$165.00 |
| JOSE 56 | AMC391630 | AMC391277 | \$165.00 |
| JOSE 109 | AMC391683 | AMC391277 | \$165.00 |
| JOSE 130 | AMC391704 | AMC391277 | \$165.00 |
| JOSE 150 | AMC391724 | AMC391277 | \$165.00 |
| JOSE 208 | AMC391782 | AMC391277 | \$165.00 |
| JOSE 282 | AMC395627 | AMC395613 | \$165.00 |
| JOSE 664 | AMC409704 | AMC409663 | \$165.00 |
| JOSE 788 | AMC409828 | AMC409663 | \$165.00 |

United States Department of the Interior Bureau of Land Management

BUSINESS & SUPPORT SVCS DIV ONE N CENTRAL AVE SUITE 800 PHOENIX, AZ 85004 -4427

Phone: 602-417-9200

Receipt

No:

4540455

Transaction #: 4661406

Date of Transaction: 08/22/2019

CUSTOMER:

MICHAEL J SCHAEFER 5070 N STONEHOUSE PL TUCSON,AZ 85750 US

| LINE # | QTY | DESCRIPTION | REMARKS | UNIT PRICE | TOTAL |
|-----------|-----|---|---------|---------------|----------|
| 1 1.00 | | LOCATABLE MINERALS / MINING CLAIMS- NOT NEW-UNADJUD,ONE AUTH NO. ONLY / MINING CLAIM MONEY RECEIVED CASES: AMC391587/\$1650.00 | | - n/a - | 1650.00 |
| | | | TOTA | AL: \$ | 1,650.00 |

| | | PAYMENT INFORMATION | ON |
|-----------|-------------------|--|----------------------|
| NOTE: Ite | ms will appear on | credit card statement as "BLM O | Mining Claim". |
| 1 | AMOUNT: | 1650.00 | POSTMARKED: N/A |
| | TYPE: | CREDIT CARD | RECEIVED: 08/22/2019 |
| | NAME: | MICHAEL J SCHAEFER 5070 N STONEHOUSE PL TUCSON AZ 85750 US | |
| | CARD NO: | XXXXXXXXXXX3928 | AUTH CODE: 07876C |
| | NAME ON CARD: | MICHAEL J SCHAEFER | |
| | SIGNATURE: | INTERNET | |

| REMARKS | |
|---------|--|
| | |

This receipt was generated by the automated BLM Collections and Billing System and is a paper representation of a portion of the official electronic record contained therein.

After recording return to: M. L. Gerrow 4211 East Aquarius Drive Tucson, AZ 85718

AMC 392937 391277

Bureau of Land Management Department of the Interior 1 North Central Avenue Phoenix, Arizona 85004

NOTICE OF INTENT TO HOLD MINING CLAIMS AND PAYMENT OF BLM MAINTENANCE FEES

RE: Payment of Annual Claim Maintenance Fee

Dear Sir or Madam:

Grand total 13.

This will serve as notice that Millrock Alaska LLC whose address for purposes of this filing is 111 West 16th Avenue, Bristol Bay Building, 3rd Floor, Anchorage, Alaska 99501, intends to hold the mining claims and/or mill sites described on Exhibit A attached hereto for the assessment year ending at 12 o'clock, noon, on September 1, 2009 by payment of the annual maintenance fee of \$125 per claim or site. Payment of such amount is made herewith for such assessment year for each of the claims and sites, the name, and BLM serial number with the book and page or index number of recording of the location notice in the official records of Pinal and Graham Counties, Arizona, of which is set forth on Exhibit A attached hereto and by this reference incorporated herein.

Its: Vice President

STATE OF ALASKA 3rd JUDICIAL DISTRICT)

THIS IS TO CERTIFY that on the 25 day of Quant, 2008 at Anchorage, Alaska, the foregoing instrument acknowledged before me by Philip St. George, the Vice President of Millrock Alaska LLC, an Alaska Limited Liability Company, on behalf of said Limited Liability Company.

IN WITNESS WHEREOF, I have hereunto set my hand and official seal.

Notary Public in and for the State of Alaska

My Commission Expires: November Index)

ENTERED INTO COMPUTER

SEP 13 2008

RECEIVED BLM AZ STATE OFFICE

2008 AUG 28 A 10º 37

| | | *25. | | <u>Last</u> | | OHOETHA A FARENCE |
|------------------------|------------------------------|-------------------------|---------------------------|------------------------------------|--------------------------------------|---------------------------------|
| Serial No AMC391378 | Claim Name/Number GAL 123 | <u>County</u> GRAHAM | D Claim Type A LODE CLAIM | A Yr Mc Loc Dt 2008 .02/21/2008 | Mr Twn Rng Sec 14 0080S 0190E 004 | <u>shoena</u> RIZONA nw |
| | GAL 123 | GRAHAM | A LODE CLAIM | 2008 02/21/2008 | 14 0080S 0190E 005 | NE |
| AMC391379 | GAL 124 | GRAHAM | A LODE CLAIM | 2008 02/21/2008 | 14 0080S 0190E 005 | NE NW SW SE |
| AMC391380 | GAL 125 | GRAHAM | A LODE CLAIM | 2008 02/21/2008 | 14 0080S 0190E 004 | NW SW |
| | GAL 125 | GRAHAM | A LODE CLAIM | 2008 02/21/2008 | 14 0080S 0190E 005 | NE SE |
| AMC391381 | GAL 127 | GRAHAM | A LODE CLAIM | 2008 02/21/2008 | 14 0080S 0190E 004 | SW |
| | GAL 127 | GRAHAM | A LODE CLAIM | 2008 02/21/2008 | 14 0080S 0190E 005 | SE |
| AMC391382 | GAL 128 | GRAHAM | A LODE CLAIM | 2008 02/21/2008 | 14 0080S 0190E 005 | SW SE |
| AMC391383 | GAL 129 | GRAHAM | A LODE CLAIM | 2008 02/21/2008 | 14 0080S 0190E 004 | SW . |
| | GAL 129 | GRAHAM | A LODE CLAIM | 2008 02/21/2008 | 14 0080S 0190E 005 | SE |
| AMC391384 | GAL 130 | GRAHAM | A LODE CLAIM | 2008 02/21/2008 | 14 0080S 0190E 005 | SW SE |
| AMC391385 | GAL 131 | GRAHAM | A LODE CLAIM | 2008 02/21/2008 | 14 0080S 0190E 004 | SW |
| | GAL 131 | GRAHAM | A LODE CLAIM | 2008 02/21/2008 | 14 0080S 0190E 005 | SE |
| AMC391386 | GAL 132 | GRAHAM | A LODE CLAIM | 2008 02/21/2008 | 14 0080S 0190E 005 | SW SE . |
| AMC391387 | GAL 133 | GRAHAM | A LODE CLAIM | 2008 02/21/2008 | 14 0080S 0190E 004 | SW |
| | GAL 133 | GRAHAM | A LODE CLAIM | 2008 02/21/2008 | 14 0080S 0190E 005 | SE . |
| AMC391388 | GAL 134 | GRAHAM | A LODE CLAIM | 2008 02/21/2008 | 14 0080S 0190E 008 | NE NW |
| AMC391389 | GAL 135 | GRAHAM | A LODE CLAIM | 2008 02/21/2008 | 14 0080S 0190E 008 | NE NW |
| AMC391390 | GAL 136 | GRAHAM | A LODE CLAIM | 2008 02/21/2008 | 14 0080S 0190E 008 | NE NW |
| AMC391391 | GAL 137 | GRAHAM | A LODE CLAIM | 2008 02/21/2008 | 14 0080S 0190E 008 | $_{NE\;NW}\qquad (\mathscr{A})$ |

| * *** | | | | | • | | BLMAZSIAIEUFFI |
|------------------------|------------------------------|-------------------------|---------------------------|------------------------------------|-------------------------|--------------------------------------|------------------------------|
| Serial No AMC391364 | Claim Name/Number GAL 110 | <u>County</u> GRAHAM | D Claim Type A LODE CLAIM | <u>Last</u> <u>A Yr</u> 2008 | Mc Loc Dt 02/21/2008 | Mr Twn Rng Sec 14 0080S 0190E 007 | <u>sus: 11 162</u> 8 A 10:] |
| | GAL 110 | GRAHAM | A LODE CLAIM | 2008 | 02/21/2008 | 14 0080S 0190E 008 | SW PHOENIX, ARIZON. |
| AMC391365 | GAL 111 | GRAHAM | A LODE CLAIM | 2008 | 02/21/2008 | 14 0080S 0190E 008 | SW |
| AMC391366 | GAL 112 | GRAHAM | A LODE CLAIM | 2008 | 02/21/2008 | 14 0080S 0190E 007 | SE |
| | GAL 112 | GRAHAM | A LODE CLAIM | 2008 | 02/21/2008 | 14 0080s 0190E 008 | SW |
| AMC391367 | GAL 113 | GRAHAM | A LODE CLAIM | 2008 | 02/21/2008 | 14 0080S 0190E 008 | SW |
| AMC391368 | GAL 114 | GRAHAM | A LODE CLAIM | 2008 | 02/21/2008 | 14 0070S 0190E 032 | SE |
| | GAL 114 | GRAHAM | A LODE CLAIM | 2008 | 02/21/2008 | 14 0080S 0190E 005 | NE NW . |
| AMC391369 | GAL 115 | GRAHAM | A LODE CLAIM | 2008 | 02/21/2008 | 14 0070s 0190E 032 | SE |
| | GAL 115 | GRAHAM | A LODE CLAIM | 2008 | 02/21/2008 | 14 0070s 0190E 033 | SW . |
| · · | GAL 115 | GRAHAM | A LODE CLAIM | 2008 | 02/21/2008 | 14 0080S 0190E 004 | NW |
| | GAL 115 | GRAHAM | A LODE CLAIM | 2008 | 02/21/2008 | 14 0080s 0190E 005 | NE |
| AMC391370 | GAL 116 | GRAHAM | A LODE CLAIM | 2008 | 02/21/2008 | 14 0080s 0190E 005 | NE NW |
| AMC391371 | GAL 117 | GRAHAM | A LODE CLAIM | 2008 | 02/21/2008 | 14 0080S 0190E 004 | NW |
| , | GAL 117 | GRAHAM | A LODE CLAIM | 2008 | 02/21/2008 | 14 0080s 0190E 005 | NE |
| AMC391372 | GAL 118 | GRAHAM | A LODE CLAIM | 2008 | 02/21/2008 | 14 0080S 0190E 005 | NE NW |
| AMC391373 | GAL 119 | GRAHAM | A LODE CLAIM | 2008 | 02/21/2008 | 14 0080S 0190E 004 | NW |
| | GAL 119 | GRAHAM | A LODE CLAIM | 2008 | 02/21/2008 | 14 0080s 0190E 005 | NE |
| AMC391374 | GAL 126 | GRAHAM | A LODE CLAIM | 2008 | 02/21/2008 | 14 0080s 0190E 005 | SW SE |
| AMC391375 | GAL 120 | GRAHAM | A LODE CLAIM | 2008 | 02/21/2008 | 14 0080S 0190E 005 | NE NW |
| AMC391376 | GAL 121 | GRAHAM | A LODE CLAIM | 2008 | 02/21/2008 | 14 0080S 0190E 004 | NW ~ |
| | GAL 121 | GRAHAM | A LODE CLAIM | 2008 | 02/21/2008 | 14 0080S 0190E 005 | NE (14) |
| AMC391377 | GAL 122 | GRAHAM | A LODE CLAIM | 2008 | 02/21/2008 | 14 0080S 0190E 005 | NE NW |
| | | | | | | | |

RECEIVED BLM AZ STATE OFFICE

| | | | | <u>Last</u> | i e. ėv- | | |
|-----------|-----------------------------|-------------------------|---------------------------|-----------------------------------|--------------------------------------|-----------------------|---|
| Serial No | Claim Name/Number GAL 94 | <u>County</u> GRAHAM | D Claim Type A LODE CLAIM | A Yr Mc Loc Dt 2008 02/21/2008 | Mr Twn Rng Sec 14 0080S 0190E 006 | 2008 Augusta A 10: 37 | |
| AMC391349 | GAL 95 | GRAHAM | A LODE CLAIM | 2008 02/21/2008 | 14 0080s 0190E 005 | PHOEN ARIZONA | |
| AMC391350 | GAL 96 | GRAHAM | A LODE CLAIM | 2008 02/21/2008 | 14 0080S 0190E 005 | SW | |
| | GAL 96 | GRAHAM | A LODE CLAIM | 2008 02/21/2008 | 14 0080S 0190E 006 | SE | |
| AMC391351 | GAL 97 | GRAHAM | A LODE CLAIM | 2008 02/21/2008 | 14 0080S 0190E 005 | SW | |
| AMC391352 | GAL 98 | GRAHAM | A LODE CLAIM | 2008 02/21/2008 | 14 0080S 0190E 005 | SW | |
| | GAL 98 | GRAHAM | A LODE CLAIM | 2008 02/21/2008 | 14 0080S 0190E 006 | SE | _ |
| AMC391353 | GAL 99 | GRAHAM | A LODE CLAIM | 2008 02/21/2008 | 14 0080S 0190E 005 | SW | |
| AMC391354 | GAL 100 | GRAHAM | A LODE CLAIM | 2008 02/21/2008 | 14 0080S 0190E 007 | NE | - |
| | GAL 100 | GRAHAM | A LODE CLAIM | 2008 02/21/2008 | 14 0080S 0190E 008 | NW | |
| AMC391355 | GAL 101 | GRAHAM | A LODE CLAIM | 2008 02/21/2008 | 14 0080S 0190E 008 | NW | |
| AMC391356 | GAL 102 | GRAHAM | A LODE CLAIM | 2008 02/21/2008 | 14 0080S 0190E 007 | NE | |
| | GAL 102 | GRAHAM | A LODE CLAIM | 2008 02/21/2008 | 14 0080S 0190E 008 | NW | |
| AMC391357 | GAL 103 | GRAHAM | A LODE CLAIM | 2008 02/21/2008 | 14 0080S 0190E 008 | MM | |
| AMC391358 | GAL 104 | GRAHAM | A LODE CLAIM | 2008 02/21/2008 | 14 0080S 0190E 007 | NE | |
| | GAL 104 | GRAHAM | A LODE CLAIM | 2008 02/21/2008 | 14 0080S 0190E 008 | NW | - |
| AMC391359 | GAL 105 | GRAHAM | A LODE CLAIM | 2008 02/21/2008 | 14 0080S 0190E 008 | NW | |
| AMC391360 | GAL 106 | GRAHAM | A LODE CLAIM | 2008 02/21/2008 | 14 0080S 0190E 007 | NE | - |
| | GAL 106 | GRAHAM | A LODE CLAIM | 2008 02/21/2008 | 14 0080S 0190E 008 | NW | |
| AMC391361 | GAL 107 | GRAHAM | A LODE CLAIM | 2008 02/21/2008 | 14 0080S 0190E 008 | NW | , |
| AMC391362 | GAL 108 | GRAHAM | A LODE CLAIM | 2008 02/21/2008 | 14 0080s 0190E 007 | NE SE | |
| | GAL 108 | GRAHAM | A LODE CLAIM | 2008 02/21/2008 | 14 0080S 0190E 008 | NW SW (15 |) |
| AMC391363 | GAL 109 | GRAHAM | A LODE CLAIM | 2008 02/21/2008 | 14 0080s 0190E 008 | NW SW | / |

| • | |
|--------|---------------|
| Di | ECCUVED |
| D M | ECEIVED |
| ∃# MAZ | STATE OF |
| | V-124 F 115 : |

| | | | | Last | | | "FUAZ STATE OF |
|-----------|-----------------------------|-------------------------|---------------------------|--------------|-------------------------|--------------------------------------|-------------------------|
| Serial No | Claim Name/Number GAL 80 | <u>County</u> GRAHAM | D Claim Type A LODE CLAIM | A Yr 2008 | Mc Loc Dt 02/21/2008 | Mr Twn Rng Sec 14 0080S 0190E 005 | Subdiffication 28 A IC: |
| | GAL 80 | GRAHAM | A LODE CLAIM | 2008 | 02/21/2008 | | NE PHOENIX. ARIZON |
| AMC391335 | GAL 81 | GRAHAM | A LODE CLAIM | 2008 | 02/21/2008 | 14 0080S 0190E 006 | |
| | GAL 81 | GRAHAM | A LODE CLAIM | | | 14 0070S 0190E 032 | SW SE |
| AMC391336 | GAL 82 | GRAHAM | A LODE CLAIM | 2008 | 02/21/2008 | 14 0080S 0190E 005 | NW |
| | GAL 82 | GRAHAM | | 2008 | 02/21/2008 | 14 0080S 0190E 005 | NW |
| AMC391337 | GAL 83 | GRAHAM | A LODE CLAIM | 2008 | 02/21/2008 | 14 0080S 0190E 006 | NE |
| AMC391338 | GAL 84 | | A LODE CLAIM | 2008 | 02/21/2008 | 14 0080S 0190E 005 | NW |
| AMC391336 | | GRAHAM | A LODE CLAIM | 2008 | 02/21/2008 | 14 0080S 0190E 005 | NW . |
| 1WG201220 | GAL 84 | GRAHAM | A LODE CLAIM | 2008 | 02/21/2008 | 14 0080S 0190E 006 | NE |
| AMC391339 | GAL 85 | GRAHAM | A LODE CLAIM | 2008 | 02/21/2008 | 14 0080s 0190E 005 | NW · |
| AMC391340 | GAL 86 | GRAHAM | A LODE CLAIM | 2008 | 02/21/2008 | 14 0080S 0190E 005 | NW |
| | GAL 86 | GRAHAM | A LODE CLAIM | 2008 | 02/21/2008 | 14 0080S 0190E 006 | NE |
| AMC391341 | GAL 87 | GRAHAM | A LODE CLAIM | 2008 | 02/21/2008 | 14 0080S 0190E 005 | NW |
| AMC391342 | GAL 88 | GRAHAM | A LODE CLAIM | 2008 | 02/21/2008 | 14 0080S 0190E 005 | NW |
| | GAL 88 | GRAHAM | A LODE CLAIM | 2008 | 02/21/2008 | 14 0080S 0190E 006 | NE |
| AMC391343 | GAL 89 | GRAHAM | A LODE CLAIM | 2008 | 02/21/2008 | 14 0080S 0190E 005 | NW |
| AMC391344 | GAL 90 | GRAHAM | A LODE CLAIM | 2008 | 02/21/2008 | 14 0080S 0190E 005 | NW SW |
| | GAL 90 | GRAHAM | A LODE CLAIM | 2008 | 02/21/2008 | 14 0080S 0190E 006 | NE SE |
| AMC391345 | GAL 91 | GRAHAM | A LODE CLAIM | 2008 | 02/21/2008 | 14 0080S 0190E 005 | NW SW |
| AMC391346 | GAL 92 | GRAHAM | A LODE CLAIM | 2008 | 02/21/2008 | 14 0080S 0190E 005 | SW |
| | GAL 92 | GRAHAM | A LODE CLAIM | 2008 | 02/21/2008 | 14 0080S 0190E 006 | SE |
| AMC391347 | GAL 93 | GRAHAM | A LODE CLAIM | 2008 | 02/21/2008 | 14 0080S 0190E 005 | SW |
| AMC391348 | GAL 94 - | GRAHAM | A LODE CLAIM | 2008 | 02/21/2008 | 14 0080S 0190E 005 | sw (14) |
| | | | | | | | |

RECEIVED BLM AZ STATE OFFICE

2008 AUG 28 A 10: 37

| | | | | <u>Last</u> | | LUUU AUU ZU A IO S I |
|-----------|-----------------------------|-------------------------|---------------------------|-----------------------------------|--------------------------------------|----------------------|
| Serial No | Claim Name/Number GAL 61 | <u>County</u> GRAHAM | D Claim Type A LODE CLAIM | A Yr Mc Loc Dt 2008 02/21/2008 | Mr Twn Rng Sec 14 0070S 0190E 032 | PHOEN W. ARIZUNA |
| AMC391316 | GAL 62 | GRAHAM | A LODE CLAIM | 2008 02/21/2008 | 14 0070S 0190E 031 | SE |
| | GAL 62 ·· | GRAHAM | A LODE CLAIM . | 2008 02/21/2008 | 14 0070s 0190E 032 | SW |
| AMC391317 | GAL 63 | GRAHAM | A LODE CLAIM | 2008 02/21/2008 | 14 0070S 0190E 031 | SE |
| | GAL 63 | GRAHAM | A LODE CLAIM | 2008 02/21/2008 | 14 0070S 0190E 032 | SW , |
| | GAL 63 | GRAHAM | A LODE CLAIM | 2008 02/21/2008 | 14 0080S 0190E 006 | NE |
| AMC391318 | GAL 64 | GRAHAM | A LODE CLAIM | 2008 02/21/2008 | 14 0080S 0190E 006 | NE |
| AMC391319 | GAL 65 | GRAHAM | A LODE CLAIM | 2008 02/21/2008 | 14 0080S 0190E 006 | NE |
| AMC391320 | GAL 66 | GRAHAM | A LODE CLAIM | 2008 02/21/2008 | 14 0080S 0190E 006 | NE |
| AMC391321 | GAL 67 | GRAHAM | A LODE CLAIM | 2008 02/21/2008 | 14 0080S 0190E 006 | NE |
| AMC391322 | GAL 68 | GRAHAM | A LODE CLAIM | 2008 02/21/2008 | 14 0080S 0190E 006 | NE SE |
| AMC391323 | GAL 69 | GRAHAM | A LODE CLAIM | 2008 02/21/2008 | 14 0080S 0190E 006 | SE |
| AMC391324 | GAL 70 | GRAHAM | A LODE CLAIM | 2008 02/21/2008 | 14 0080s 0190E 006 | SE |
| AMC391325 | GAL 71 | GRAHAM | A LODE CLAIM | 2008 02/21/2008 | 14 0080S 0190E 006 | SE . |
| AMC391326 | GAL 72 | GRAHAM | A LODE CLAIM | 2008 02/21/2008 | 14 0080S 0190E 006 | SE |
| AMC391327 | GAL 73 | GRAHAM | A LODE CLAIM | 2008 02/21/2008 | 14 0080S 0190E 007 | NE |
| AMC391328 | GAL 74 | GRAHAM | A LODE CLAIM | 2008 02/21/2008 | 14 0080S 0190E 007 | NE |
| AMC391329 | GAL 75 | GRAHAM | A LODE CLAIM | 2008 02/21/2008 | 14 0080S 0190E 007 | NE |
| AMC391330 | GAL 76 | GRAHAM | A LODE CLAIM | 2008 02/21/2008 | 14 0080S 0190E 007 | NE |
| AMC391331 | GAL 77 | GRAHAM | A LODE CLAIM | 2008 02/21/2008 | 14 0080S 0190E 007 | NE SE |
| AMC391332 | GAL 78 | GRAHAM | A LODE CLAIM | 2008 02/21/2008 | 14 0080S 0190E 007 | SE |
| AMC391333 | GAL 79 | GRAHAM | A LODE CLAIM | 2008 02/21/2008 | 14 0080S 0190E 007 | se (19 |
| | | | | | | |

RECEIVED BLM AZ STATE OFFICE

| | | | , | 1 4 | | |
|-----------|-------------------|--------|--------------|-------------------------------|---------------------------|---------------|
| Serial No | Claim Name/Number | County | D Claim Type | <u> A Yr</u> <u>Mc Loc Dt</u> | Mr Twn Rng Sec AUG 28 | Asulta Vision |
| AMC391294 | GAL 40 | GRAHAM | A LODE CLAIM | 2008 02/21/2008 | 14 00805 0190EPHOEEKIX. A | RIZIONA |
| AMC391295 | GAL 41 | GRAHAM | A LODE CLAIM | 2008 02/21/2008 | 14 0080S 0190E 006 | SW |
| AMC391296 | GAL 42 | GRAHAM | A LODE CLAIM | 2008 02/21/2008 | 14 0080S 0190E 006 | SW SE |
| AMC391297 | GAL 43 | GRAHAM | A LODE CLAIM | 2008 02/21/2008 | 14 0080S 0190E 006 | Sw |
| AMC391298 | GAL 44 | GRAHAM | A LODE CLAIM | 2008 02/21/2008 | 14 0080S 0190E 006 | SW SE |
| AMC391299 | GAL 45 | GRAHAM | A LODE CLAIM | 2008 02/21/2008 | 14 0080S 0190E 006 | SW |
| AMC391300 | GAL 46 | GRAHAM | A LODE CLAIM | 2008 02/21/2008 | 14 0080S 0190E 006 | SW SE |
| AMC391301 | GAL 47 | GRAHAM | A LODE CLAIM | 2008 02/21/2008 | 14 0080s 0190E 007 | NW |
| AMC391302 | GAL 48 | GRAHAM | A LODE CLAIM | 2008 02/21/2008 | 14 0080S 0190E 007 | NE NW |
| AMC391303 | GAL 49 | GRAHAM | A LODE CLAIM | 2008 02/21/2008 | 14 0080S 0190E 007 | NW |
| AMC391304 | GAL 50 | GRAHAM | A LODE CLAIM | 2008 02/21/2008 | 14 0080S 0190E 007 | NE NW |
| AMC391305 | GAL 51 | GRAHAM | A LODE CLAIM | 2008 02/21/2008 | 14 0080S 0190E 007 | NW |
| AMC391306 | GAL 52 | GRAHAM | A LODE CLAIM | 2008 02/21/2008 | 14 0080S 0190E 007 | NE NW |
| AMC391307 | GAL 53 | GRAHAM | A LODE CLAIM | 2008 02/21/2008 | 14 0080S 0190E 007 | NW |
| AMC391308 | GAL 54 | GRAHAM | A LODE CLAIM | 2008 02/21/2008 | 14 0080s 0190E 007 | NE NW |
| AMC391309 | GAL 55 | GRAHAM | A LODE CLAIM | 2008 02/21/2008 | 14 0080S 0190E 007 | NW SW |
| AMC391310 | GAL 56 | GRAHAM | A LODE CLAIM | 2008 02/21/2008 | 14 0080S 0190E 007 | NE NW SW SE |
| AMC391311 | GAL 57 | GRAHAM | A LODE CLAIM | 2008 02/21/2008 | 14 0080S 0190E 007 | SW |
| AMC391312 | GAL 58 | GRAHAM | A LODE CLAIM | 2008 02/21/2008 | 14 0080S 0190E 007 | SW SE |
| AMC391313 | GAL 59 | GRAHAM | A LODE CLAIM | 2008 02/21/2008 | 14 0080S 0190E 007 | SW |
| AMC391314 | GAL 60 | GRAHAM | A LODE CLAIM | 2008 02/21/2008 | 14 0080S 0190E 007 | SW SE |
| AMC391315 | GAL 61 | GRAHAM | A LODE CLAIM | 2008 02/21/2008 | 14 0070s 0190E 031 | SE ZZ |

| | | | | Last | RECE BLM AZ ST/ | IVED ATE OFFICE * |
|------------------------|-----------------------------|--|---------------------------------------|-----------------------------------|--------------------------------------|--------------------------|
| Serial No | Claim Name/Number | <u>Count</u> y | D Claim Type | A Yr Mc Loc Dt | Mr Twn Rng Sec AUG 28 | Subdivision |
| AMC392957 | GAL 21 | PINAL | A LODE CLAIM | 2008 04/30/2008 | 14 0080S 0180E 012 | NE NW |
| AMC392958 | GAL 22 | PINAL | A LODE CLAIM | 2008 04/30/2008 | 14 0080S 0180E PHOENIX. | AR ZONA |
| Serial No AMC391277 | Claim Name/Number GAL 23 | <u>County</u> GRAHAM | D Claim Type A LODE CLAIM | A Yr Mc Loc Dt 2008 02/21/2008 | Mr Twn Rng Sec 14 0070S 0190E 031 | <u>Subdivision</u> SW |
| AMC391278 | GAL 24 | GRAHAM | A LODE CLAIM | 2008 02/21/2008 | 14 0070S 0190E 031 | SW SE |
| AMC391279 | GAL 25 | GRAHAM | A LODE CLAIM | 2008 02/21/2008 | 14 0070S 0190E 031 | SW |
| AMC391280 | GAL 26 | GRAHAM | A LODE CLAIM | 2008 02/21/2008 | 14 0070S 0190E 031 | SW SE |
| AMC391281 | GAL 27 | GRAHAM | A LODE CLAIM | 2008 02/21/2008 | 14 0070S 0190E 031 | SW |
| | GAL 27 | GRAHAM | A LODE CLAIM | 2008 02/21/2008 | 14 0080S 0190E 006 | NW |
| AMC391282 | GAL 28 | GRAHAM | A LODE CLAIM | 2008 02/21/2008 | 14 0070S 0190E 031 | SW SE |
| | GAL 28 | GRAHAM | A LODE CLAIM | 2008 02/21/2008 | 14 0080S 0190E 006 | NE NW |
| AMC391283 | GAL 29 | GRAHAM | A LODE CLAIM | 2008 02/21/2008 | 14 0080S 0190E 006 | N₩ |
| AMC391284 | GAL 30 | GRAHAM | A LODE CLAIM | 2008 02/21/2008 | 14 0080S 0190E 006 | NE NW |
| AMC391285 | GAL 31 | GRAHAM | A LODE CLAIM | 2008 02/21/2008 | 14 0080S 0190E 006 | NW |
| AMC391286 | GAL 32 | GRAHAM | A LODE CLAIM | 2008 02/21/2008 | 14 0080S 0190B 006 | NE NW |
| AMC391287 | GAL 33 | GRAHAM | A LODE CLAIM | 2008 02/21/2008 | 14 0080S 0190E 006 | N₩ |
| AMC391288 | GAL 34 | GRAHAM | A LODE CLAIM | 2008 02/21/2008 | 14 0080S 0190E 006 | NE NW |
| AMC391289 | GAL 35 | GRAHAM | A LODE CLAIM | 2008 02/21/2008 | 14 0080S 0190E 006 | NW |
| AMC391290 | GAL 36 | GRAHAM | A LODE CLAIM | 2008 02/21/2008 | 14 0080S 0190E 006 | NE NW |
| AMC391291 | GAL 37 | GRAHAM | A LODE CLAIM | 2008 02/21/2008 | 14 0080S 0190E 006 | NW SW |
| AMC391292 | GAL 38 | GRAHAM | A LODE CLAIM | 2008 02/21/2008 | 14 0080S 0190E 006 | NE NW SW SE |
| - | | and the first section of the section | · · · · · · · · · · · · · · · · · · · | Last | | • |
| Serial No AMC391293 | Claim Name/Number GAL 39 | County GRAHAM | D Claim Type A LODE CLAIM | A Yr Mc Loc Dt 2008 02/21/2008 | Mr Twn Rng Sec 14 0080S 0190E 006 | Sw 19 |

RECEIVED

MILLROCK ALASKA LLC 111 W 16 AVE BRISTOL BAY BLDG ANCHORAGE, AK 99501

| Caudal Na | 01 - 2 M /N I | | | | <u>Last</u> | | BLMA | Z STATE OFFICE |
|------------------------|--------------------------|--------|------------|------------|-------------|------------|-------------------------|--------------------------|
| Serial No | Claim Name/Number | County | D | Claim Type | A Yr | Mc Loc Dt | Mer Twn Rng Sec | Subdiv. UG 28 A 10 37 |
| AMC392937 | GAL 1 | PINAL | A | LODE CLAIM | 2008 | 04/30/2008 | 14 0070S 0180E 036 | SW SE |
| | GAL 1 | PINAL | A | LODE CLAIM | 2008 | 04/30/2008 | 14 0080S 0180E 001 PHOE | NIX, ARIZONA |
| AMC392938 | GAL 2 | PINAL | A | LODE CLAIM | 2008 | 04/30/2008 | 14 0070S 0180E 036 | SE |
| | GAL 2 | PINAL | A | LODE CLAIM | 2008 | 04/30/2008 | 14 0080S 0180E 001 | NE |
| AMC392939 | GAL 3 | PINAL | A | LODE CLAIM | 2008 | 04/30/2008 | 14 0080S 0180E 001 | NE NW |
| AMC392940 | GAL 4 | PINAL | A | LODE CLAIM | 2008 | 04/30/2008 | 14 0080S 0180E 001 | NE |
| AMC392941 | GAL 5 | PINAL | A | LODE CLAIM | 2008 | 04/30/2008 | 14 0080S 0180E 001 | NE NW |
| AMC392942 | GAL 6 | PINAL | A | LODE CLAIM | 2008 | 04/30/2008 | 14 0080S 0180E 001 | NE |
| AMC392943 | GAL 7 | PINAL | A : | LODE CLAIM | 2008 | 04/30/2008 | 14 0080S 0180E 001 | NE NW |
| AMC392944 | GAL 8 | PINAL | A : | LODE CLAIM | 2008 | 04/30/2008 | 14 0080S 0180E 001 | NE |
| AMC392945 | GAL 9 | PINAL | A I | LODE CLAIM | 2008 | 04/30/2008 | 14 0080S 0180E 001 | NE NW SW SE |
| AMC392946 | GAL 10 | PINAL | A 1 | LODE CLAIM | 2008 | 04/30/2008 | 14 0080S 0180E 001 | NE SE |
| AMC392947 | GAL 11 | PINAL | A 1 | LODE CLAIM | 2008 | 04/30/2008 | 14 0080S 0180E 001 | SW SE |
| AMC392948 | GAL 12 | PINAL | A I | LODE CLAIM | 2008 | 04/30/2008 | 14 0080S 0180E 001 | SE |
| AMC392949 | GAL 13 | PINAL | A I | LODE CLAIM | 2008 | 04/29/2008 | 14 0080S 0180E 001 | SW SE |
| AMC392950 | GAL 14 | PINAL | A I | LODE CLAIM | 2008 | 04/29/2008 | 14 0080s 0180E 001 | SE |
| AMC392951 | GAL 15 | PINAL | A I | LODE CLAIM | 2008 | 04/29/2008 | 14 0080s 0180E 001 | SW SE |
| AMC392952 | GAL 16 | PINAL | A I | LODE CLAIM | 2008 | 04/29/2008 | 14 0080S 0180E 001 | SE |
| - | • | | | | <u>Last</u> | | x* | |
| Serial No AMC392953 | Claim Name/Number GAL 17 | County | | Claim Type | A Yr | Mc Loc Dt | Mr Twn Rng Sec | Subdivision |
| | | PINAL | | LODE CLAIM | 2008 | 04/29/2008 | 14 0080S 0180E 001 | SW SE |
| AMC392954 | GAL 18 | PINAL | | LODE CLAIM | 2008 | 04/29/2008 | 14 0080S 0180E 001 | SE |
| AMC392955 | GAL 19 | PINAL | A L | LODE CLAIM | 2008 | 04/29/2008 | 14 0080S 0180E 012 | NE NW (ZO |
| AMC392956 | GAL 20 | PINAL | A L | LODE CLAIM | 2008 | 04/29/2008 | 14 0080S 0180E 012 | NE |

After recording return to: M. L. Gerrow 4211 East Aquarius Drive Tucson, AZ 85718

Bureau of Land Management Department of the Interior 1 North Central Avenue Phoenix, Arizona 85004

NOTICE OF INTENT TO HOLD MINING CLAIMS AND PAYMENT OF BLM MAINTENANCE FEES

RE: Payment of Annual Claim Maintenance Fee


Dear Sir or Madam:

Grandtotal 265 This will serve as notice that Millrock Alaska LLC whose address for purposes of this filing is 111 West 16th Avenue, Bristol Bay Building, 3rd Floor, Anchorage, Alaska 99501, intends to hold the mining claims and/or mill sites described on Exhibit A attached hereto for the assessment year ending at 12 o'clock, noon, on September 1, 2009 by payment of the annual maintenance fee of \$125 per claim or site. Payment of such amount is made herewith for such assessment year for each of the claims and sites, the name, and BLM serial number with the book and page or index number of recording of the location notice in the official records of Graham County, Arizona, of which is set forth on Exhibit A attached hereto and by this reference incorporated herein.

STATE OF ALASKA 3rd JUDICIAL DISTRICT)

THIS IS TO CERTIFY that on the 25" day of Quoust, 2008 at Anchorage, Alaska, the foregoing instrument acknowledged before me by Philip St. George, the Vice President of Millrock Alaska LLC, an Alaska Limited Liability Company, on behalf of said Limited Liability Company.

IN WITNESS WHEREOF, I have hereunto set my hand and official seal.



ANOSIAA ublic in and for the State of Alaska

:seriqxA noissimmed and IVIE OFFICE BECEINED

ENTERED INTO COMPUTER

SEP 13 2008 PB

EXHIBIT A

MILLROCK ALASKA LLC 111 W 16 AVE BRISTOL BAY BLDG ANCHORAGE, AK 99501 RECEIVED BLM AZ STATE OFFICE

2009 AUG 28 A 10: 34

| ,, | | | | | | |
|------------------------|-------------------|--------|--------------|------------------------|--------------------|--------------|
| Serial No | Claim Name/Number | County | D Claim Type | Last A Yr Mc Loc Dt | Mr Twn Rng Sec | XSubdivision |
| .AMC391577 | JOSE 1 | GRAHAM | A LODE CLAIM | 2008 02/04/2008 | 14 0070s 0270E 012 | NW |
| AMC391578 | JOSE 2 | GRAHAM | A LODE CLAIM | 2008 02/04/2008 | 14 0070S 0270E 012 | NW |
| AMC391579 | JOSE 3 | GRAHAM | A LODE CLAIM | 2008 02/04/2008 | 14 0070S 0270E 001 | SE |
| AMC391580 | JOSE 4 | GRAHAM | A LODE CLAIM | 2008 02/04/2008 | 14 0070S 0270E 001 | SE |
| AMC391581 | JOSE 5 | GRAHAM | A LODE CLAIM | 2008 02/04/2008 | 14 0070S 0270E 001 | SW SE |
| AMC391582 | JOSE 6 | GRAHAM | A LODE CLAIM | 2008 02/04/2008 | 14 0070S 0270E 001 | SE |
| AMC391583 | JOSE 7 | GRAHAM | A LODE CLAIM | 2008 02/04/2008 | 14 0070S 0270E 001 | SW SE |
| 0 | | | *** | Last | | |
| Serial No AMC391584 | Claim Name/Number | County | D Claim Type | A Yr Mc Loc Dt | Mr Twn Rng Sec | Subdivision |
| AMC391304 | JOSE 8 | GRAHAM | A LODE CLAIM | 2008 02/04/2008 | 14 0070S 0270E 001 | SE |
| AMC391585 | JOSE 9 | GRAHAM | A LODE CLAIM | 2008 02/04/2008 | 14 0070S 0270E 012 | NE NW |
| AMC391586 | JOSE 10 | GRAHAM | A LODE CLAIM | 2008 02/04/2008 | 14 0070S 0270E 012 | NE |
| AMC391587 | JOSE 11 | GRAHAM | A LODE CLAIM | 2008 02/04/2008 | 14 0070S 0270E 012 | NE NW |
| AMC391588 | JOSE 12 | GRAHAM | A LODE CLAIM | 2008 02/04/2008 | 14 0070s 0270E Q12 | NE |
| AMC391589 | JOSE 13 | GRAHAM | A LODE CLAIM | 2008 02/16/2008 | 14 0060S 0280E 031 | SW SE |
| | JOSE 13 | GRAHAM | A LODE CLAIM | 2008 02/16/2008 | 14 0070S 0280E 006 | NE NW |
| AMC391590 | JOSE 14 | GRAHAM | A LODE CLAIM | 2008 02/04/2008 | 14 0070s 0280E 006 | NE NW |
| AMC391591 | JOSE 15 | GRAHAM | A LODE CLAIM | 2008 02/04/2008 | 14 0070s 0280E 006 | NW |
| AMC391592 | JOSE 16 | GRAHAM | A LODE CLAIM | 2008 02/04/2008 | 14 0070S 0280E 006 | NE NW |
| AMC391593 | JOSE 17 | GRAHAM | A LODE CLAIM | 2008 02/04/2008 | 14 0070S 0280E 006 | NW |
| AMC391594 . | JOSE 18 | GRAHAM | A LODE CLAIM | 2008 02/04/2008 | 14 0070S 0280E 006 | NE NW |
| AMC391595 | JOSE 19 | GRAHAM | A LODE CLAIM | 2008 02/04/2008 | 14 0070S 0280E 006 | NW SW (19 |
| | | | × | | | |

BLM AZ STATE OFFICE 2008 AUG 28 A 10: 34 PLICENIX, ARIZONA

| Serial No | Claim Name/Number | County | D Claim Type | Last A Yr Mc Loc Dt | Mr Twn Rng Sec | Subdivision |
|-----------|-------------------|--------|--------------|------------------------|--------------------|-------------|
| AMC391596 | JOSE 20 | GRAHAM | A LODE CLAIM | 2008 02/04/2008 | 14 0070S 0280E 006 | NE NW SW SE |
| AMC391597 | JOSE 21 | GRAHAM | A LODE CLAIM | 2008 02/04/2008 | 14 0070S 0280E 006 | SW |
| AMC391598 | JOSE 22 | GRAHAM | A LODE CLAIM | 2008 02/04/2008 | 14 0070S 0280E 006 | SW SE |
| AMC391599 | JOSE 23 | GRAHAM | A LODE CLAIM | 2008 02/04/2008 | 14 0070S 0280E 006 | SW |
| AMC391600 | JOSE 24 | GRAHAM | A LODE CLAIM | 2008 02/04/2008 | 14 0070S 0280E 006 | SW SE |
| AMC391601 | JOSE 25 | GRAHAM | A LODE CLAIM | 2008 02/04/2008 | 14 0070S 0280E 006 | SW |
| AMC391602 | JOSE 26 | GRAHAM | A LODE CLAIM | 2008 02/04/2008 | 14 0070s 0280E 006 | SW SE |
| AMC391603 | JOSE 27 | GRAHAM | A LODE CLAIM | 2008 02/04/2008 | 14 0070s 0280E 006 | SW |
| | JOSE 27 | GRAHAM | A LODE CLAIM | 2008 02/04/2008 | 14 0070s 0280E 007 | NW |
| AMC391604 | JOSE 28 | GRAHAM | A LODE CLAIM | 2008 02/04/2008 | 14 0070S 0280E 006 | SW SE |
| | | | - | | | |

RECEIVED BLM AZ STATE OFFICE

| Serial No | Claim Name/Number JOSE 28 | <u>County</u> GRAHAM | D Claim Type A LODE CLAIM | Last A Yr | Mc Loc Dt | Mr Twn Rng Sec | 10: 34 Subdivision |
|------------|---------------------------|-------------------------|---------------------------|--------------|------------|--------------------------|-----------------------|
| AMC391605 | JOSE 29 | GRAHAM | A LODE CLAIM | 2008 | 02/04/2008 | 14 0070S 0280F 007X. ARI | ZONE NM |
| AMC391606 | JOSE 30 | GRAHAM | A LODE CLAIM | 2008 | 02/04/2008 | 14 0070S 0280E 007 | NW |
| -AMC391607 | JOSE 31 | GRAHAM ·· | A LODE CLAIM | 2008 | 02/04/2008 | 14 0070s 0280E 007 | NE NW |
| AMC391608 | JOSE 32 | GRAHAM | A LODE CLAIM | 2008 | 02/04/2008 | 14 0070S 0280E 007 | NW |
| AMC391609 | JOSE 33 | GRAHAM | | 2008 | 02/04/2008 | 14 0070S 0280E 007 | NE NW |
| AMC391610 | JOSE 34 | GRAHAM | A LODE CLAIM | 2008 | 02/06/2008 | 14 0070S 0280E 007 | NE NW |
| AMC391611 | JOSE 35 | GRAHAM | A LODE CLAIM | 2008 | 02/06/2008 | 14 0070S 0280E 007 | NE NW |
| AMC391612 | JOSE 36 | GRAHAM | A LODE CLAIM | 2008 | 02/06/2008 | 14 0070s 0280E 007 | NE NW SW SE |
| AMC391613 | JOSE 37 | GRAHAM | A LODE CLAIM | 2008 | 02/06/2008 | 14 0070S 0280E 007 | SW SE |
| | JOSE 37 | GRAHAM | A LODE CLAIM | 2008 | 02/16/2008 | 14 0060S 0280E 031 | NE |
| AMC391614 | JOSE 38 | GRAHAM | A LODE CLAIM | 2008 | 02/16/2008 | 14 0060s 0280E 032 | NW |
| | JOSE 38 | GRAHAM | A LODE CLAIM | 2008 | 02/16/2008 | 14 0060S 0280E 031 | SE |
| AMC391615 | JOSE 39 | | A LODE CLAIM | 2008 | 02/16/2008 | 14 0060S 0280E 032 | SW |
| | JOSE 39 | GRAHAM | A LODE CLAIM | 2008 | 02/16/2008 | 14 0060S 0280E 031 | SE |
| AMC391616 | JOSE 41 | GRAHAM | A LODE CLAIM | 2008 | 02/16/2008 | 14 0060S 0280E 032 | SW |
| , | JOSE 41 | GRAHAM | A LODE CLAIM | 2008 | 02/16/2008 | 14 0060S 0280E 031 | SE |
| AMC391617 | JOSE 43 | GRAHAM | A LODE CLAIM | 2008 | 02/16/2008 | 14 0060s 0280E 032 | SW |
| - | JOSE 43 | GRAHAM | A LODE CLAIM | 2008 | 02/05/2008 | 14 0060s 0280E 031 | SE |
| AMC391618 | JOSE 44 | GRAHAM | A LODE CLAIM | 2008 (| 02/05/2008 | 14 0060S 0280E 032 | SW |
| • | JOSE 44 | GRAHAM | A LODE CLAIM | 2008 (| 02/05/2008 | 14 0060S 0280E 031 | SE |
| AMC391619 | JOSE 45 | GRAHAM | A LODE CLAIM | 2008 0 | 2/05/2008 | 14 0070S 0280E 006 | NE . |
| , | | GRAHAM | A LODE CLAIM | 2008 0 | 2/05/2008 | 14 0060S 0280E 031 | SE |
| - | JOSE 45 | GRAH <u>AM</u> | A LODE CLAIM | 2008 Ó | 2/05/2008 | 14 0060s 0280E 032 | SW (/: |

| | | 1 14 14 14 W (Assistance) | | ·· •· | Last | | | RECEIVED |
|-----|-----------|---------------------------|--------|------------------|------|--------------|----------------------|----------------------|
| | Serial No | Claim Name/Number | County | D Claim Type | A Yr | Mc Loc Dt | Mr Twn Rng Sec | BLMAZ STATE OFFICE |
| ža. | | JOSE 45 | GRAHAM | A LODE CLAIM | 2008 | 02/05/2008 | 14 0070S 0280E 005 | 2008 AUG 28 A 10: 35 |
| | | JOSE 45 | GRAHAM | A LODE CLAIM | 2008 | 02/05/2008 | 14 0070s 0280E 006 | NE |
| | AMC391620 | JOSE 46 | GRAHAM | A LODE CLAIM | 2008 | 02/05/2008 | 14 0070S 0280E 006 | PHOENIX. ARIZONA |
| | AMC391621 | JOSE 47 | GRAHAM | A LODE CLAIM | 2008 | 02/05/2008 • | 14 0070S 0280E 005 - | NW |
| | | JOSE 47 | GRAHAM | A LODE CLAIM | 2008 | 02/05/2008 | 14 0070S 0280E 006 | NE |
| | AMC391622 | JOSE 48 | GRAHAM | A LODE CLAIM | 2008 | 02/05/2008 | 14 0070S 0280E 006 | NE |
| | AMC391623 | JOSE 49 | GRAHAM | A LODE CLAIM | 2008 | 02/05/2008 | 14 0070S 0280E 005 | N₩ |
| | | JOSE 49 | GRAHAM | A LODE CLAIM | 2008 | 02/05/2008 | 14 0070S 0280E 006 | NE . |
| | AMC391624 | JOSE 50 | GRAHAM | A LODE CLAIM | 2008 | 02/05/2008 | 14 0070S 0280E 006 | SE |
| | AMC391625 | JOSE 51 | GRAHAM | A LODE CLAIM | 2008 | 02/05/2008 | 14 0070s 0280E 005 | : SW |
| | · | JOSE 51 | GRAHAM | A LODE CLAIM | 2008 | 02/05/2008 | 14 0070S 0280E 006 | SE |
| | AMC391626 | JOSE 52 | GRAHAM | A LODE CLAIM | 2008 | 02/05/2008 | 14 0070S 0280E 006 | SE |
| | | JOSE 52 | GRAHAM | A LODE CLAIM | 2008 | 02/05/2008 | 14 0070S 0280E 007 | NE |
| | AMC391627 | JOSE 53 | GRAHAM | A LODE CLAIM | 2008 | 02/05/2008 | 14 0070S 0280E 005 | SW |
| | | JOSE 53 | GRAHAM | A LODE CLAIM | 2008 | 02/05/2008 | 14 0070S 0280E 006 | SE |
| | | JOSE 53 | GRAHAM | A LODE CLAIM | 2008 | 02/05/2008 | | |
| | | JOSE 53 | GRAHAM | A LODE CLAIM | 2008 | | 14 0070S 0280E 007 | NE . |
| | AMC391628 | JOSE 54 | GRAHAM | | | 02/05/2008 | 14 0070S 0280E 008 | NW |
| | AMC391629 | JOSE 55 | | A LODE CLAIM | 2008 | 02/05/2008 | 14 0070S 0280E 007 | NE . |
| | | 9 | GRAHAM | A LODE CLAIM | 2008 | 02/05/2008 | 14 0070S 0280E 007 | NE |
| | | JOSE 55 | GRAHAM | A LODE CLAIM | 2008 | 02/05/2008 | 14 0070S 0280E 008 | NW : |
| 1 | AMC391630 | JOSE 56 | GRAHAM | A LODE CLAIM | 2008 | 02/05/2008 | 14 0070S 0280E 007 | NE |
| 1 | MC391631 | JOSE 57 | GRAHAM | A LODE CLAIM | 2008 | 02/05/2008 | 14 0070S 0280E 007 | NE |
| | | JOSE 57 | GRAHAM | A LODE CLAIM | 2008 | 02/05/2008 | 14 0070S 0280E 008 | NW (1Z) |
| | • | • | | | | | | |

| | | | | Last | RECEIVED |
|-------------|-------------------|--------|--------------|-----------------|---|
| Serial No | Claim Name/Number | County | D Claim Type | A Yr Mc Loc Dt | BLMAZ STATE OFFICE Mr. Twn Rng Sec Subdivision |
| AMC391632 | JOSE 58 | GRAHAM | A LODE CLAIM | 2008 02/05/2008 | |
| AMC391633 | JOSE 59 | GRAHAM | A LODE CLAIM | 2008 02/05/2008 | |
| | JOSE 59 | GRAHAM | A LODE CLAIM | 2008 02/05/2008 | DUCENIA DIZONA |
| - AMC391634 | JOSE 60 | GRAHAM | A LODE CLAIM | 2008 02/05/2008 | |
| AMC391635 | JOSE 61 | GRAHAM | A LODE CLAIM | 2008 02/05/2008 | 14 00000 0000 |
| | JOSE 61 | GRAHAM | A LODE CLAIM | 2008 02/05/2008 | 11 ACCOUNTS |
| AMC391636 | JOSE 62 | GRAHAM | A LODE CLAIM | 2008 02/05/2008 | (M |
| AMC391637 | JOSE 63 | GRAHAM | A LODE CLAIM | 2008 02/05/2008 | NE SE |
| AMC391638 | JOSE 64 | GRAHAM | A LODE CLAIM | 2008 02/07/2008 | 3E |
| AMC391639 | JOSE 65 | GRAHAM | A LODE CLAIM | 2008 02/07/2008 | 14 00'00 0000 0000 |
| AMC391640 | JOSE 66 | GRAHAM | A LODE CLAIM | 2008 02/07/2008 | 14 00000 0000- 000 |
| AMC391641 | JOSE 67 | GRAHAM | A LODE CLAIM | 2008 02/07/2008 | 44 4444 |
| AMC391642 | JOSE 68 | GRAHAM | A LODE CLAIM | 2008 02/07/2008 | 14 00000 00000 |
| AMC391643 | JOSE 69 | GRAHAM | A LODE CLAIM | 2008 02/07/2008 | |
| AMC391644 | JOSE 70 | GRAHAM | A LODE CLAIM | 2008 02/07/2008 | 44.4444 |
| AMC391645 | JOSE 71 | GRAHAM | A LODE CLAIM | 2008 02/07/2008 | ** *** |
| AMC391646 | JOSE 72 | GRAHAM | A LODE CLAIM | 2008 02/07/2008 | 14 00000 00000 000 |
| AMC391647 . | JOSE 73 | GRAHAM | A LODE CLAIM | 2008 02/07/2008 | 14 00000 00000 000 |
| AMC391648 | JOSE 74 | GRAHAM | A LODE CLAIM | 2008 02/07/2008 | 44 4444 |
| AMC391649 | JOSE 75 | GRAHAM | A LODE CLAIM | 2008 02/07/2008 | ***** |
| AMC391650 | JOSE 76 | GRAHAM | A LODE CLAIM | 2008 02/07/2008 | 44.0000 |
| AMC391651 | JOSE 77 | GRAHAM | A LODE CLAIM | 2008 02/07/2008 | 14 0060S 0280E 032 SW SE |
| | JOSE 77 | GRAHAM | A LODE CLAIM | | 14 0060S 0280E 032 SW |
| • | | | Door Class | 2008 02/07/2008 | 14 0070S 0280E 005 NW (2 |

(20

| | | | | <u>Last</u> | | |
|------------------------|-------------------|--------|--------------|-----------------|--------------------|--------------------------|
| Serial No AMC391652 | Claim Name/Number | County | D Claim Type | A Yr Mc Loc Dt | Mr Twn Rnq Sec | Subdivision |
| AMC391652 | JOSE 87 | GRAHAM | A LODE CLAIM | 2008 02/07/2008 | 14 0070S 0280E 008 | NW BIMARECEIVED |
| AMC391653 | JOSE 78 | GRAHAM | A LODE CLAIM | 2008 02/07/2008 | 14 0060S 0280E 032 | SW SE BLMAZ STATE |
| | JOSE 78 | GRAHAM | A LODE CLAIM | 2008 02/07/2008 | 14 0070S 0280E 005 | ne 200 0 AUG 28 🗚 |
| AMC391654 | JOSE 79 | GRAHAM | A LODE CLAIM | 2008 02/07/2008 | 14 0070S 0280E 005 | |
| AMC391655 | JOSE 80 | GRAHAM | A LODE CLAIM | 2008 02/07/2008 | 14 0070S 0280E 005 | PHOENIX. ARIZ |
| AMC391656 | JOSE 81 | GRAHAM | A LODE CLAIM | 2008 02/07/2008 | 14 0070S 0280E 005 | NW |
| AMC391657 | JOSE 82 | GRAHAM | A LODE CLAIM | 2008 02/07/2008 | 14 0070S 0280E 005 | NE |
| AMC391658 | JOSE 83 | GRAHAM | A LODE CLAIM | 2008 02/07/2008 | 14 0070S 0280E 005 | S₩ |
| AMC391659 | JOSE 84 | GRAHAM | A LODE CLAIM | 2008 02/07/2008 | 14 0070S 0280E 005 | SE . |
| AMC391660 | JOSE 85 | GRAHAM | A LODE CLAIM | 2008 02/07/2008 | 14 0070S 0280E 005 | SW . |
| | JOSE 85 | GRAHAM | A LODE CLAIM | 2008 02/07/2008 | 14 0070S 0280E 008 | NW |
| AMC391661 | JOSE 86 | GRAHAM | A LODE CLAIM | 2008 02/07/2008 | 14 0070S 0280E 005 | SE |
| ¥ \$1 | JOSE 86 | GRAHAM | A LODE CLAIM | 2008 02/07/2008 | 14 0070S 0280E 008 | NE |
| AMC391662 | Jose 88 | GRAHAM | A LODE CLAIM | 2008 02/07/2008 | 14 0070S 0280E 008 | NE |
| AMC391663 | JOSE 89 | GRAHAM | A LODE CLAIM | 2008 02/07/2008 | 14 0070S 0280E 008 | NW |
| AMC391664 | JOSE 90 | GRAHAM | A LODE CLAIM | 2008 02/07/2008 | 14 0070S 0280E 008 | NW |
| AMC391665 | JOSE 91 | GRAHAM | A LODE CLAIM | 2008 02/07/2008 | 14 0070S 0280E 008 | NW . |
| AMC391666 | JOSE 92 | GRAHAM | A LODE CLAIM | 2008 02/09/2008 | 14 0060S 0280E 028 | SW |
| | JOSE 92 | GRAHAM | A LODE CLAIM | 2008 02/09/2008 | 14 0060S 0280E 033 | · NW |
| AMC391667 | JOSE 93 | GRAHAM | A LODE CLAIM | 2008 02/09/2008 | 14 0060S 0280E 032 | NE |
| AMC391668 | JOSE 94 | GRAHAM | A LODE CLAIM | 2008 02/09/2008 | 14 0060S 0280E 033 | NW |
| AMC391669 | JOSE 95 | GRAHAM | A LODE CLAIM | 2008 02/09/2008 | 14 0060S 0280E 032 | NE . |
| AMC391670 | JOSE 96 | GRAHAM | A LODE CLAIM | 2008 02/09/2008 | 14 0060S 0280E 033 | nw (19) |
| • | | | | | |) |

| | | | ~ | Last | | |
|------------------------|----------------------|--------|--------------|------------------|--|----------|
| Serial No | Claim Name/Number | County | D Claim Type | A Yr Mc Loc Dt | More Than the same | |
| AMC391671 | JOSE 97 | GRAHAM | A LODE CLAIM | 2008 02/09/2008 | Mr Twn Rng Sec 14 0060S 0280E PRA A 7 CTATE D | <u>n</u> |
| AMC391672 | JOSE 98 | GRAHAM | A LODE CLAIM | 2008 02/09/2008 | BELLAZ STATE UFFICE | |
| AMC391673 | JOSE 99 | GRAHAM | A LODE CLAIM | 2008 02/09/2008 | 14 0060S 0280E 033 NW 14 0060S 0280E 033 AUG 28 A 10: 35 | |
| AMC391674 | JOSE 100 | GRAHAM | A LODE CLAIM | 2008. 02/09/2008 | 14 0060S 0280E PHOENIX. ARYZONA | |
| AMC391675 | JOSE 101 | GRAHAM | A LODE CLAIM | 2008 02/09/2008 | 14 0060S 0280E 032 SE | |
| AMC391676 | JOSE 102 | GRAHAM | A LODE CLAIM | 2008 02/09/2008 | 14 0060S 0280E 033 SW | |
| AMC391677 | JOSE 103 | GRAHAM | A LODE CLAIM | 2008 02/09/2008 | 14 0060S 0280E 032 SE | |
| AMC391678 AMC391679 | JOSE 104 JOSE 105 | GRAHAM | A LODE CLAIM | 2008 02/09/2008 | 14 0060S 0280E 033 SW | |
| | | GRAHAM | A LODE CLAIM | 2008 02/09/2008 | 14 0060S 0280E 032 SE | |
| AMC391680 AMC391681 | JOSE 106 | GRAHAM | A LODE CLAIM | 2008 02/09/2008 | 14 0060S 0280E 033 SW | |
| AMC391681 | JOSE 107 | GRAHAM | A LODE CLAIM | 2008 02/09/2008 | 14 0060S 0280E 032 SE | |
| | JOSE 108 | GRAHAM | A LODE CLAIM | 2008 02/09/2008 | 14 0060S 0280E 033 SW | |
| AMC391683 | JOSE 109 | GRAHAM | A LODE CLAIM | 2008 02/09/2008 | 14 0060S 0280E 032 SE | |
| | JOSE 109 | GRAHAM | A LODE CLAIM | 2008 02/09/2008 | 14 0070S 0280E 004 NW | |
| AMC391684 | JOSE 109 | GRAHAM | A LODE CLAIM | 2008 02/09/2008 | 14 0070S 0280E 005 NE | |
| APIC 3 9 1 0 0 4 | JOSE 110 | GRAHAM | A LODE CLAIM | 2008 02/09/2008 | 14 0060s 0280E 033 SW | |
| AMC391685 | JOSE 110 | GRAHAM | A LODE CLAIM | 2008 02/09/2008 | 14 0070S 0280E 004 NW | |
| AMC331663 | JOSE 111 | GRAHAM | A LODE CLAIM | 2008 02/09/2008 | 14 0070s 0280E 004 NW | |
| 3WG201606 | JOSE 111 | GRAHAM | A LODE CLAIM | 2008 02/09/2008 | 14 0070S 0280E 005 NE | |
| AMC391686 | JOSE 112 | GRAHAM | A LODE CLAIM | 2008 02/09/2008 | 14 0070s 0280E 004 NW | |
| AMC391687 | JOSE 113 | GRAHAM | A LODE CLAIM | 2008 02/09/2008 | 14 0070S 0280E 004 NW | |
| 21/2201 622 | JOSE 113 | GRAHAM | A LODE CLAIM | 2008 02/09/2008 | 14 0070S 0280E 005 NE | |
| AMC391688 | JOSE 114 | GRAHAM | A LODE CLAIM | 2008 02/09/2008 | 14 0070S 0280E 004 NW | (18 |

| | | | | | | PECELLE |
|-----------|-------------------|-------------------------|--------------|---------------|----------------------------|----------------------|
| Serial No | Claim Name/Number | On the second | | Last | | BLM AZ STATE OFF |
| AMC391689 | JOSE 115 | <u>County</u> GRAHAM | D Claim Type | A Yr Mc Lo | | SUDDIVISION |
| · | | | A LODE CLAIM | 2008 02/09 | /2008 14 0070S 0280E 004 | NW 2008 AUG 28 A 10: |
| | JOSE 115 | GRAHAM | A LODE CLAIM | 2008 02/09 | /2008 14 0070S 0280E 005 | NEDHOTALL |
| AMC391690 | JOSE 116 | GRAHAM | A LODE CLAIM | 2008 02/09 | /2008 14 0070s 0280E 004 | NEPHOEMIX. ARIZONA |
| AMC391691 | JOSE 117 | GRAHAM | A LODE CLAIM | - 2008 02/09/ | /2008 . 14 0070S 0280£ 004 | NW SW |
| | JOSE 117 | GRAHAM | A LODE CLAIM | 2008 02/09/ | /2008 14 0070S 0280E 005 | |
| AMC391692 | JOSE 118 | GRAHAM | A LODE CLAIM | | | NE SE |
| AMC391693 | JOSE 119 | GRAHAM | | | /2008 14 0070S 0280E 004 | NW SW |
| | er." | | A LODE CLAIM | 2008 02/09/ | /2008 14 0070S 0280E 004 | SW |
| | JOSE 119 | GRAHAM | A LODE CLAIM | 2008 02/09/ | /2008 14 0070S 0280E 005 | SE . |
| AMC391694 | JOSE 120 | GRAHAM | A LODE CLAIM | 2008 02/09/ | /2008 14 0070s 0280E 004 | SW |
| AMC391695 | JOSE 121 | GRAHAM | A LODE CLAIM | 2008 02/09/ | /2008 14 0070S 0280E 004 | SW . |
| | JOSE 121 | GRAHAM | A LODE CLAIM | 2008 02/09/ | /2008 14 0070S 0280E 005 | SE |
| AMC391696 | JOSE 122 | GRAHAM | A LODE CLAIM | 2008 02/09/ | | SW |
| AMC391697 | JOSE 123 | GRAHAM | A LODE CLAIM | 2008 02/09/ | | |
| | JOSE 123 | GRAHAM | | | | SW |
| AMC391698 | JOSE 124 | | A LODE CLAIM | 2008 02/09/ | 2008 14 0070S 0280E 005 | SE |
| | | GRAHAM | A LODE CLAIM | 2008 02/09/ | 2008 14 0070S 0280E 004 | SW |
| AMC391699 | JOSE 125 | GRAHAM | A LODE CLAIM | 2008 02/09/ | 2008 14 0070S 0280E 004 | SW |
| | JOSE 125 | GRAHAM | A LODE CLAIM | 2008 02/09/2 | 2008 14 0070S 0280E 005 | SE . |
| | JOSE 125 | GRAHAM | A LODE CLAIM | 2008 02/09/2 | 2008 14 0070S 0280E 008 | NE |
| | JOSE 125 | GRAHAM | A LODE CLAIM | 2008 02/09/2 | 2008 14 0070S 0280E 009 | .∙ N₩ |
| AMC391700 | JOSE 126 | GRAHAM | A LODE CLAIM | | | |
| | JOSE 126 | GRAHAM | | | | SW . |
| AMC391701 | | | A LODE CLAIM | 2008 02/09/2 | 2008 14 0070S 0280E 009 | NW , |
| AMCJ31/UI | JOSE 127 | GRAHAM | A LODE CLAIM | 2008 02/09/2 | 2008 14 0070S 0280E 008 | NE . |
| , | JOSE 127 | GRAHAM | A LODE CLAIM | 2008 02/09/2 | 2008 14 0070S 0280E 009 | NW (13) |
| • | | | | | | (5) |

| Serial No | Claim Name/Number | _ | • | Last | BLM AZ STATE OFFICE |
|-----------|-------------------|-------------------------|----------------|---------------|--|
| AMC391702 | JOSE 128 | <u>County</u> GRAHAM | D Claim Type | A Yr Mc Loc | Dt Mr Twn Rng Sec Subdivision |
| AMC391703 | TOCE 120 | | A LODE CLAIM | 2008 02/09/ | 2008 14 0070S 02 HIM AHR 20 A 10NW |
| | JOSE 129 | GRAHAM | A LODE CLAIM | 2008 02/16/2 | 2008 14 0060S 0280E 028 NE NW SW SE |
| AMC391704 | JOSE 130 | GRAHAM | A LODE CLAIM | 2008 02/16/2 | MULNIX, ARIZONA |
| AMC391705 | JOSE 131 | GRAHAM | A LODE CLAIM . | 2008 02/10/2 | |
| AMC391706 | JOSE 132 | GRAHAM | A LODE CLAIM | 2008 02/10/2 | 2000 |
| AMC391707 | JOSE 133 | GRAHAM | A LODE CLAIM | 2008 02/10/2 | 2008 14 0000 0000 000 |
| AMC391708 | JOSE 134 | GRAHAM | A LODE CLAIM | 2008 02/10/2 | 2009 14 0000 0000 000 |
| AMC391709 | JOSE 135 | GRAHAM | A LODE CLAIM | | 3E |
| | JOSE 135 | GRAHAM | A LODE CLAIM | | 24 25 25 25 26 26 26 26 26 26 26 26 26 26 26 26 26 |
| AMC391710 | JOSE 136 | GRAHAM | A LODE CLAIM | 2008 02/10/2 | ME MA |
| | JOSE 136 | GRAHAM | A LODE CLAÌM | 2008 02/10/2 | 35 |
| AMC391711 | JOSE 137 | GRAHAM | | 2008 02/10/2 | 008 14 0060S 0280E 033 NE |
| AMC391712 | JOSE 138 | | A LODE CLAIM | 2008 02/10/2 | 008 14 0060S 0280E 033 NE NW |
| AMC391713 | | GRAHAM | A LODE CLAIM | 2008 02/10/20 | 008 14 0060S 0280E 033 NE |
| , | JOSE 139 | GRAHAM | A LODE CLAIM | 2008 02/10/20 | 008 14 0060S 0280E 033 NE NW |
| AMC391714 | JOSE 140 | GRAHAM | A LODE CLAIM | 2008 02/10/20 | |
| AMC391715 | JOSE 141 | GRAHAM | A LODE CLAIM | 2008 02/10/20 | |
| AMC391716 | JOSE 142 | GRAHAM | A LODE CLAIM | 2008 02/10/20 | •••• |
| AMC391717 | JOSE 143 | GRAHAM | A LODE CLAIM | 2008 02/10/20 | 100 14 00000 0000 |
| AMC391718 | JOSE 144 | GRAHAM | A LODE CLAIM | 2008 02/10/20 | NE NW |
| AMC391719 | JOSE 145 | GRAHAM | A LODE CLAIM | 2008 02/10/20 | 14 00000 0000 NE |
| AMC391720 | JOSE 146 | GRAHAM | A LODE CLAIM | **** | SW SE |
| AMC391721 | JOSE 147 | GRAHAM | | 2008 02/10/20 | |
| AMC391722 | JOSE 148 | GRAHAM | A LODE CLAIM | 2008 02/10/20 | SH SE |
| | | JIANIAN | A LODE CLAIM | 2008 02/10/20 | 08 14 0060S 0280E 033 SE |

| | | | | | | | £ | | | | | | _ | | _ |
|-----------|---------|-------------|-------------------------|----------|------|-------|---|--------------|-------------------------|------|--------|-----------------|-----------------------|----------|--------------------|
| Serial No | Claim | Name/Number | Combo | <u>.</u> | | _ | | Last | | | | | | ECEIVED | |
| AMC391723 | JOSE | | <u>County</u> GRAHAM | <u>D</u> | | CLAIM | | A Yr 2008 | Mc Loc Dt 02/10/2008 | | | Rng Se | <u> </u> | SAPER | rion ce |
| AMC391724 | JOSE : | 150 | | | | | | | | | | 0280E | 033 200 0 A UG | SW SE | • |
| AMC391725 | | | GRAHAM | А | LODE | CLAIM | | 2008 | 02/10/2008 | 14 | 0060s | 0280E | 033 | 28 A (| F 35 |
| | JOSE : | 121 | GRAHAM | A | LODE | CLAIM | | 2008 | 02/10/2008 | 14 | 0060s | 0280E | 033PHOENI; | K.SARTZO | NΛ |
| AMC391726 | JOSE : | 152 | GRAHAM | A | LODE | CLAIM | • | 2008 | 02/10/2008 | | | 0280E | | SE | 774 |
| AMC391727 | JOSE 3 | 153 | GRAHAM | A | LODE | CLAIM | | 2008 | 02/10/2008 | 14 | 0060s | 0280E | 033 | SW SE | |
| | JOSE 1 | 153 | GRAHAM | A | LODE | CLAIM | | 2008 | 02/10/2008 | 14 | 0070s | 0280E | 004 | NE NW | |
| AMC391728 | JOSE 1 | 154 | GRAHAM | A | LODE | CLAIM | | 2008 | 02/10/2008 | 14 | 0060s | 0280E | 033 | SE | |
| | JOSE 1 | 154 | GRAHAM | A | LODE | CLAIM | | 2008 | 02/10/2008 | 14 | 0070s | 0280E | 004 | NE | |
| AMC391729 | JOSE 1 | 155 | GRAHAM | A | LODE | CLAIM | | 2008 | 02/10/2008 | 14 | 0070s | 0280E | 004 | NE NW | |
| AMC391730 | JOSE 1 | 156 | GRAHAM | . А | LODE | CLAIM | | 2008 | 02/10/2008 | 14 | 0070s | 0280E | 004 | NE | |
| AMC391731 | JOSE 1 | 157 | GRAHAM | A | LODE | CLAIM | | 2008 | 02/10/2008 | 14 | 0070s | 0280E | 004 | NE NW | |
| AMC391732 | JOSE 1 | 158 | GRAHAM | A | LODE | CLAIM | | 2008 | 02/10/2008 | 14 | 0070s | 0280E | 004 | NE | |
| AMC391733 | JOSE 1 | .59 | GRAHAM | A | LODE | CLAIM | | 2008 | 02/10/2008 | 14 (| 0070s | 0280E | 004 | NE NW | |
| AMC391734 | JOSE 1 | .60 | GRAHAM | A | LODE | CLAIM | | 2008 | 02/10/2008 | 14 (| 0070s | 0280E | 004 | NE | |
| AMC391735 | JOSE 1 | 61 | GRAHAM | A | LODE | CLAIM | , | 2008 | 02/10/2008 | 14 (| 0070s | 0280E | 004 | NE NW SW | I SE |
| AMC391736 | JOSE 1 | 62 | GRAHAM | A | LODE | CLAIM | | 2008 | 02/10/2008 | 14 (| 0070s | 0280 E (| 004 | NE SE | |
| AMC391737 | JOSE 1 | 63 | GRAHAM | A | LODE | CLAIM | | 2008 | 02/10/2008 | 14 (| 0070s | 0280£ (| 004 | SW SE | |
| AMC391738 | JOSE 1 | 64 | GRAHAM | A | LODE | CLAIM | | 2008 | 02/10/2008 | 14 (| 070s | 0280E (| 004 | SE | |
| AMC391739 | JOSE 1 | 65 | GRAHAM | A | LODE | CLAIM | | 2008 | 02/10/2008 | 14 0 | 070s | 0280 E (| 004 | SW SE | |
| AMC391740 | JOSE 1 | 66 | GRAHAM | A | LODE | CLAIM | | 2008 | 02/10/2008 | 14 0 | 070s | 0280E (| 004 | SE | |
| AMC391741 | JOSE 1 | 67 | GRAHAM | A | LODE | CLAIM | | 2008 | 02/10/2008 | 14 0 | 070s (| 0280E (| 004. | SW SE , | - |
| AMC391742 | JOSE 1 | 68 | GRAHAM | A | LODE | CLAIM | | 2008 | 02/10/2008 | 14 0 | 070s (| 0280E (| 004 | SE | |
| AMC391743 | JOSE 16 | 69 | GRAHAM | A | LODE | CLAIM | | 2008 | 02/10/2008 | 14 0 | 070s (| 280E 0 | 004 | SW SE | (21) |
| • | | | | | | | | | | | | | | | \ \ \ \ \ |

| _ | | **** | the second secon | . |
|------------|-------------------|----------|--|--|
| Serial No | Claim Name/Number | County | <u>Last</u> | BLMAZSTATED |
| | JOSE 169 | GRAHAM | D Claim Type A Yr Mc Loc Dt A LODE CLAIM 2008 02/10/2008 | BLM AZ STATE SETION |
| AMC391744 | JOSE 170 | GRAHAM | A LODE CLAIM 2008 02/10/2008 | 14 0070S 0280E 009 14 0070S 0280E 009 14 0070S 0280E 004 14 0070S 0280E 004 |
| | JOSE 170 | GRAHAM | A LODE CLAIM 2008 02/10/2008 | 2. 00,00 0200E 004 SE -0 |
| AMC391745 | JOSE 171 | GRAHAM | A TORE CLATA | 14 0070S 0280 HOENIX. ARIZONA |
| AMC391746 | JOSE 172 | GRAHAM | 32/10/2008 | 14 0070S 0280E 009 NE NW |
| AMC391747 | JOSE 173 | GRAHAM | A LODE CLAIM 2008 02/10/2008 | 14 0070S 0280E 009 NE |
| | JOSE 173 | | A LODE CLAIM 2008 02/10/2008 | 14 0060S 0280E 027 NW SW |
| AMC391748 | | GRAHAM | A LODE CLAIM 2008 02/10/2008 | 14 0060S 0280E 028 NE SE |
| | JOSE 174 | GRAHAM | A LODE CLAIM 2008 02/10/2008 | 14 0060S 0280E 027 NW SW |
| AMC391749 | JOSE 175 | GRAHAM | A LODE CLAIM 2008 02/10/2008 | 14 0060S 0280E 027 SW |
| | JOSE 175 | GRAHAM | A LODE CLAIM 2008 02/10/2008 | 14 0060S 0280E 028 SE |
| AMC391750 | JOSE 176 | GRAHAM | A LODE CLAIM 2008 02/10/2008 | 14 00000 00000 |
| AMC391751 | JOSE 177 | GRAHAM | A LODE CLAIM 2008 02/10/2008 | 14 00000 00000 |
| | JOSE 177 | GRAHAM | à LODE CLATM | 14 0060S 0280E 027 SW |
| AMC391752 | JOSE 178 | GRAHAM | 3 TODE 07 3 TV | 14 0060S 0280E 028 SE |
| AMC391753 | JOSE 179 | GRAHAM | 3 100 | 14 0060S 0280E 027 SW |
| | JOSE 179 | GRAHAM | A LODE CLAIM 2008 02/10/2008 | 14 0060S 0280E 027 SW |
| AMC391754 | JOSE 180 | | A LODE CLAIM 2008 02/10/2008 | 14 0060S 0280E 028 SE |
| AMC391755 | JOSE 181 | GRAHAM | A LODE CLAIM 2008 02/10/2008 | 14 0060s 0280E 027 SW |
| , | | GRAHAM | A LODE CLAIM 2008 02/09/2008 | 14 0060S 0280E 027 SW |
| | JOSE 181 | GRAHAM . | A LODE CLAIM 2008 02/09/2008 | 14 0060S 0280E 028 SE |
| | JOSE 181 | GRAHAM | A LODE CLAIM 2008 02/09/2008 | 14 0060S 0280E 033 NE |
| | JOSE 181 | GRAHAM | A LODE CLAIM 2008 02/09/2008 | 14 00000 00000 |
| 'AMC391756 | JOSE 182 | GRAHAM | A LODE CLAIM 2008 02/09/2008 | |
| | JOSE 182 | GRAHAM | 3. 1000 et a a | 14 0060S 0280E 027 SW |
| | | | A LODE CLAIM 2008 02/09/2008 | 14 0060S 0280E 034 NW |

| | | | | ** | | | Dron |
|-----------|-----------------|-----------|--------------|---------------------|------------|----------------------|----------------------|
| Serial No | Claim Name/Numb | er County | D Claim Type | <u>Last</u> A Yr | Mc Loc Dt | Mr Twn Rng Sec | BLM AZSTATE OFF |
| AMC391757 | JOSE 183 | GRAHAM | A LODE CLAIM | 2008 | 02/09/2008 | 14 0060S 0280E 033 | NE 2008 AUG 28 A In: |
| | JOSE 183 | GRAHAM | A LODE CLAIM | 2008 | 02/09/2008 | 14 0060S 0280E 034 | 144 |
| AMC391758 | JOSE 184 | GRAHAM | A LODE CLAIM | 2008 | 02/09/2008 | 14 0060S 0280E 034 | NWPHOENIX, ARIZON. |
| AMC391759 | JOSE 185 | GRAHAM | A LODE CLAIM | . 2008 | 02/09/2008 | . 14 0060S 0280E 033 | NE |
| | JOSE 185 | GRAHAM | A LODE CLAIM | 2008 | 02/09/2008 | 14 0060s 0280E 034 | NW |
| AMC391760 | JOSE 186 | GRAHAM | A LODE CLAIM | 2008 | 02/09/2008 | 14 0060S 0280E 034 | NW |
| AMC391761 | JOSE 187 | GRAHAM | A LODE CLAIM | 2008 | 02/09/2008 | 14 0060S 0280E 033 | NE |
| | JOSE 187 | GRAHAM | A LODE CLAIM | 2008 | 02/09/2008 | 14 0060S 0280E 034 | NW . |
| AMC391762 | JOSE 188 | GRAHAM | A LODE CLAIM | 2008 | 02/09/2008 | 14 0060S 0280E 034 | NW |
| AMC391763 | JOSE 189 | GRAHAM | A LODE CLAIM | 2008 | 02/09/2008 | 14 0060S 0280E 033 | NE . |
| | JOSE 189 | GRAHAM | A LODE CLAIM | 2008 | 02/09/2008 | 14 0060S 0280E 034 | NW |
| AMC391764 | JOSE 190 | GRAHAM | A LODE CLAIM | 2008 | 02/09/2008 | 14 0060S 0280E 034 | NW |
| AMC391765 | JOSE 191 | GRAHAM | A LODE CLAIM | 2008 | 02/09/2008 | 14 0060S 0280E 033 | SE |
| | JOSE 191 | GRAHAM | A LODE CLAIM | 2008 | 02/09/2008 | 14 0060S 0280E 034 | SW |
| AMC391766 | JOSE 192 | GRAHAM | A LODE CLAIM | 2008 | 02/09/2008 | 14 0060S 0280E 034 | SW |
| AMC391767 | JOSE 193 | GRAHAM | A LODE CLAIM | 2008 | 02/09/2008 | 14 0060S 0280E 033 | SE |
| | JOSE 193 | GRAHAM | A LODE CLAIM | 2008 | 02/09/2008 | 14 0060S 0280E 034 | SW |
| AMC391768 | JOSE 194 | GRAHAM | A LODE CLAIM | 2008 | 02/09/2008 | 14 0060s 0280E 034 | SW |
| AMC391769 | JOSE 195 | GRAHAM | A LODE CLAIM | 2008 | 02/09/2008 | 14 0060s 0280E 033 | SE : |
| | JOSE 195 | GRAHAM | A LODE CLAIM | 2008 | 02/09/2008 | 14 0060S 0280E 034 | sw . |
| AMC391770 | JOSE 196 | GRAHAM | A LODE CLAIM | 2008 | 02/09/2008 | 14 0060S 0280E 034 | SW |
| AMC391771 | JOSE 197 | GRAHAM | A LODE CLAIM | 2008 | 02/09/2008 | 14 0060s 0280E 033 | SE |
| | JOSE 197 | GRAHAM | A LODE CLAIM | 2008 | 02/09/2008 | 14 0060S 0280E 034 | sw (15) |
| | | | | | | | ~ \ |

| | | | A Monte consequence of the contract of the con | | | | |
|----------------|-------------------|-------------------------|--|-------------|------------|--------------------|---------------------|
| Serial No | Claim Name/Number | Country | | Last | | | BLMARECEIVED |
| AMC391772 | JOSE 198 | <u>County</u> GRAHAM | D Claim Type | <u>A Yr</u> | Mc Loc Dt | Mr Twn Rng Sec | BLMARSEASE OFFICE |
| AMC391773 | TOCE 100 | | A LODE CLAIM | 2008 | 02/09/2008 | 14 0060S 0280E 034 | SW UFFICE |
| ALICS 51 7 7 3 | JOSE 199 | GRAHAM | A LODE CLAIM | 2008 | 02/09/2008 | 14 0060S 0280E 033 | 2008 AUG 28 A ID 35 |
| | JOSE 199 | GRAHAM | A LODE CLAIM | 2008 | 02/09/2008 | 14 0060S 0280E 034 | |
| | JOSE 199 | GRAHAM | A LODE CLAIM | 2008 | 02/09/2008 | 14 0070S 0280E 003 | PHOENIX. ARIZONA |
| | JOSE 199 | GRAHAM | A LODE CLAIM | 2008 | 02/09/2008 | 14 0070S 0280E 004 | NE . |
| AMC391774 | JOSE 200 | GRAHAM | A LODE CLAIM | 2008 (| 02/09/2008 | 14 0060S 0280E 034 | SW |
| NO201775 | JOSE 200 | GRAHAM | A LODE CLAIM | 2008 | 02/09/2008 | 14 0070S 0280E 003 | NW |
| AMC391775 | JOSE 201 | GRAHAM | A LODE CLAIM | 2008 (| 2/09/2008 | 14 0070S 0280E 003 | NW |
| | JOSE 201 | GRAHAM | A LODE CLAIM | 2008 0 | 2/09/2008 | 14 0070S 0280E 004 | NE |
| AMC391776 | JOSE 202 | GRAHAM | A LODE CLAIM | 2008 0 | 2/09/2008 | 14 0070S 0280E 003 | . NM |
| AMC391777 | JOSE 203 | GRAHAM | A LODE CLAIM | 2008 0 | 2/09/2008 | 14 0070S 0280E 003 | NW |
| | JOSE 203 | GRAHAM | A LODE CLAIM | 2008 0 | 2/09/2008 | 14 0070S 0280E 004 | NE |
| AMC391778 | JOSE 204 | GRAHAM | A LODE CLAIM | 2008 0 | 2/09/2008 | 14 0070S 0280E 003 | NW |
| AMC391779 | JOSE 205 | GRAHAM | A LODE CLAIM | 2008 0 | 2/09/2008 | 14 0070S 0280E 003 | NW |
| | JOSE 205 | GRAHAM | A LODE CLAIM | 2008 0 | 2/09/2008 | 14 0070S 0280E 004 | NE |
| AMC391780 | JOSE 206 | GRAHAM | A LODE CLAIM | 2008 02 | 2/09/2008 | 14 0070S 0280E 003 | NW |
| AMC391781 | JOSE 207 | GRAHAM | A LODE CLAIM | 2008 02 | 2/09/2008 | 14 0070S 0280E 003 | NW SW |
| MG201700 | JOSE 207 | GRAHAM | A LODE CLAIM | 2008 02 | 2/09/2008 | 14 0070S 0280E 004 | NE SE |
| AMC391782 | JOSE 208 | GRAHAM | A LODE CLAIM | 2008 02 | 2/09/2008 | 14 0070S 0280E 003 | NW SW |
| AMC391783 | JOSE 209 | GRAHAM | A LODE CLAIM | 2008 02 | /09/2008 | 14 0070S 0280E 003 | SW |
| • | JOSE 209 | GRAHAM | A LODE CLAIM | 2008 02 | /09/2008 | 14 0070S 0280E 004 | SE |
| AMC391784 | JOSE 210 | GRAHAM | A LODE CLAIM | 2008 02 | /09/2008 | 14 0070S 0280E 003 | sw _ |
| AMC391785 | JOSE 211 | [£] GRAHAM | A LODE CLAIM | 2008 02 | /09/2008 | 14 0070s 0280E 003 | sw (14-) |

| | | | | * | |
|-----------|-------------------|--------|--------------|----------------------------|---|
| Serial No | Claim Name/Number | County | D Claim Type | <u>Last</u> A Yr Mc Loc Dt | RECEIVED |
| ·. | JOSE 211 | GRAHAM | A LODE CLAIM | 2008 02/09/2008 | Mr Twn Rng Sec Z STATE () BELLEVision 14 0070S 0280E 004 SE |
| AMC391786 | JOSE 212 | GRAHAM | A LODE CLAIM | 2008 02/09/2008 | 14 0070S 0280000000 28 A 1 35 |
| AMC391787 | JOSE 213 | GRAHAM | A LODE CLAIM | 2008 02/09/2008 | 14 0070S 0280E 003 PHOENIX, ARIZUNA |
| | JOSE 213 | GRAHAM | A LODE CLAIM | 2008 .02/09/2008 | PHOENIX, ARIZUNA 14 0070s 0280E 004 SE |
| AMC391788 | JOSE 214 | GRAHAM | A LODE CLAIM | 2008 02/09/2008 | 14 0070S 0280E 003 SW |
| AMC391789 | JOSE 215 | GRAHAM | A LODE CLAIM | 2008 02/09/2008 | 14 0070S 0280E 003 SW |
| | JOSE 215 | GRAHAM | A LODE CLAIM | 2008 02/09/2008 | 14 0070S 0280E 004 SE |
| | JOSE 215 | GRAHAM | A LODE CLAIM | 2008 02/09/2008 | 14 0070S 0280E 009 NE |
| | JOSE 215 | GRAHAM | A LODE CLAIM | 2008 02/09/2008 | 14 0070S 0280E 010 NW |
| AMC391790 | JOSE 216 | GRAHAM | A LODE CLAIM | 2008 02/09/2008 | 14 0070S 0280E 003 SW |
| | JOSE 216 | GRAHAM | A LODE CLAIM | 2008 02/09/2008 | 14 0070S 0280E 010 NW |
| AMC391791 | JOSE 217 | GRAHAM | A LODE CLAIM | 2008 02/09/2008 | 14 0070S 0280E 009 NE |
| | JOSE 217 | GRAHAM | A LODE CLAIM | 2008 02/09/2008 | 14 0070s 0280E 010 NW |
| AMC391792 | JOSE 218 | GRAHAM | A LODE CLAIM | 2008 02/09/2008 | 14 0070S 0280E 010 NW |
| AMC391793 | JOSE 219 | GRAHAM | A LODE CLAIM | 2008 02/12/2008 | 14 0060S 0280E 027 NE NW SW SE |
| AMC391794 | JOSE 220 | GRAHAM | A LODE CLAIM | 2008 02/12/2008 | 14 0060S 0280E 027 SW SE |
| AMC391795 | JOSE 221 | GRAHAM | A LODE CLAIM | 2008 02/12/2008 | 14 0060S 0280E 027 SW SE |
| AMC391796 | JOSE 222 | GRAHAM | A LODE CLAIM | 2008 02/12/2008 | 14 0060S 0280E 027 SE |
| AMC391797 | JOSE 223 | GRAHAM | A LODE CLAIM | 2008 02/12/2008 | 14 0060S 0280E 027 SW SE |
| AMC391798 | JOSE 224 | GRAHAM | A LODE CLAIM | 2008 02/12/2008 | 14 0060S 0280E 027 SE |
| AMC391799 | JOSE 225 | GRAHAM | A LODE CLAIM | 2008 02/12/2008 | 14 0060S 0280E 027 SW SE |
| | JOSE 225 | GRAHAM | A LODE CLAIM | 2008 02/12/2008 | 14 0060S 0280E 034 NE NW |
| AMC391800 | JOSE 226 | GRAHAM | A LODE CLAIM | 2008 02/12/2008 | 14 0060S 0280E 027 SE |
| • | | | | | _ |

| | | | to the management of the | Last | | - | |
|------------|-------------------|---------------|--------------------------|------|--------------|--------------------|-----------------------|
| Serial No | Claim Name/Number | <u>County</u> | D Claim Type | A Yr | Mc Loc Dt | Mr Twn Rng Sec | RECEIVED |
| | JOSE 226 | GRAHAM | A LODE CLAIM | 2008 | 02/12/2008 | 14 0060S 0280E 034 | SLM AZ STATE OF SICE |
| AMC391801 | JOSE 227 | GRAHAM | A LODE CLAIM | 2008 | 02/12/2008 | 14 0060S 0280E 034 | 2008 AUG 28NWA 10: 35 |
| AMC391802 | JOSE 228 | GRAHAM | A LODE CLAIM | 2008 | 02/12/2008 | 14 0060S 0280E 034 | |
| AMC391803 | JOSE 229 | GRAHAM | A LODE CLAIM | 2008 | ρ2/11/2008 | | PHOENIX ARIZONA |
| AMC391804 | JOSE 230 | GRAHAM | A LODE CLAIM | - | - | 14 0060S 0280E 034 | NE NW |
| AMC391805 | JOSE 231 | GRAHAM | | 2008 | 02/11/2008 | 14 0060S 0280E 034 | NE |
| AMC391806 | JOSE 232 | GRAHAM | A LODE CLAIM | 2008 | 02/11/2008 | 14 0060S 0280E 034 | NE NW |
| AMC391807 | JOSE 233 | | A LODE CLAIM | 2008 | 02/11/2008 | 14 0060S 0280E 034 | NE |
| AMC391808 | | GRAHAM | A LODE CLAIM | 2008 | 02/12/2008 | 14 0060S 0280E 034 | NE NW |
| | JOSE 234 | GRAHAM | A LODE CLAIM | 2008 | 02/12/2008 | 14 0060S 0280E 034 | NE |
| AMC391809 | JOSE 235 | GRAHAM | A LODE CLAIM | 2008 | 02/12/2008 | 14 0060S 0280E 034 | SW SE |
| AMC391810 | JOSE 236 | GRAHAM | A LODE CLAIM | 2008 | 02/12/2008 | 14 0060S 0280E 034 | SE |
| AMC391811 | JOSE 237 | GRAHAM | A LODE CLAIM | 2008 | 02/12/2008 | 14 0060S 0280E 034 | SW SE |
| AMC391812 | JOSE 238 | GRAHAM | A LODE CLAIM | 2008 | 02/12/2008 | 14 0060S 0280E 034 | |
| AMC391813 | JOSE 239 | GRAHAM | A LODE CLAIM | 2008 | | | SE |
| AMC391814 | JOSE 240 | GRAHAM | A LODE CLAIM | | 02/12/2008 | 14 0060S 0280E 034 | SW SE |
| AMC391815 | JOSE 241 | GRAHAM | | 2008 | 02/12/2008 | 14 0060S 0280E 034 | SE |
| AMC391816 | JOSE 242 | GRAHAM | A LODE CLAIM | 2008 | 02/12/2008 | 14 0060S 0280E 034 | SW SE |
| AMC391817 | JOSE 243 | | A LODE CLAIM | 2008 | 02/12/2008 | 14 0060S 0280E 034 | SE |
| | • | GRAHAM | A LODE CLAIM | 2008 | 02/12/2008 | 14 0060S 0280E 034 | SW SE |
| \$MG201010 | JOSE 243 | GRAHAM | A LODE CLAIM | 2008 | 02/12/2008 | 14 0070S 0280E 003 | NE |
| AMC391818 | JOSE 244 | GRAHAM | A LODE CLAIM | 2008 | 02/12/2008 | 14 0060S 0280E 034 | SE |
| | JOSE 244 | GRAHAM | A LODE CLAIM | 2008 | 02/12/2008 | 14 0070S 0280E 002 | NW . |
| • | JOSE 244 | GRAHAM | A LODE CLAIM | 2008 | 02/12/2008 | 14 0070s 0280E 003 | |
| AMC391819 | JOSE 245 | GRAHAM | A LODE CLAIM | 2008 | 02/12/2008 | | NE O |
| · | | | | _000 | JE/ 12/ 2008 | 14 0070S 0280E 003 | NE (19 |

| | | | • | <u>Last</u> | p | ECEIVED |
|------------------------|-----------------------------|-------------------------|---------------------------|-----------------------------------|-----------------------------|-------------------|
| Serial No AMC391820 | Claim Name/Humber JOSE 246 | <u>County</u> GRAHAM | D Claim Type A LODE CLAIM | A Yr Mc Loc Dt 2008 02/12/2008 | Mr Twn Rng Sec 8 M A Z | STATE OF THE |
| | JOSE 246 | GRAHAM | A LODE CLAIM | 2008 02/12/2008 | 14 0070S 0280E 003 | |
| AMC391821 | JOSE 247 | GRAHAM | A LODE CLAIM | 2008 02/12/2008 | 14 0070S 0280E 003H0EN | |
| AMC391822 | JOSE 248 | GRAHAM | A LODE CLAIM | 2008 02/12/2008 | PHUEN 14 0070s.0280E 002 | IX, ARIZONA NW |
| | JOSE 248 | GRAHAM | A LODE CLAIM | 2008 02/12/2008 | 14 0070S 0280E 003 | NE |
| AMC391823 | JOSE 249 | GRAHAM | A LODE CLAIM | 2008 02/12/2008 | 14 0070S 0280E 003 | NE |
| AMC391824 | JOSE 250 | GRAHAM | A LODE CLAIM | 2008 02/12/2008 | 14 0070S 0280E 002 | NW |
| | JOSE 250 | GRAHAM | A LODE CLAIM | 2008 02/12/2008 | 14 0070S 0280E 003 | NE |
| AMC391825 | JOSE, 251 | GRAHAM | A LODE CLAIM | 2008 02/12/2008 | 14 0070S 0280E 003 | NE SE |
| AMC391826 | JOSE 252 | GRAHAM | A LODE CLAIM | 2008 02/12/2008 | 14 0070S 0280E 002 | NW SW |
| | JOSE 252 | GRAHAM | A LODE CLAIM | 2008 02/12/2008 | 14 0070S 0280E 003 | NE SE |
| AMC391827 | JOSE 253 | GRAHAM | A LODE CLAIM | 2008 02/12/2008 | 14 0070s 0280E 003 | SE |
| AMC391828 | JOSE 254 | GRAHAM | A LODE CLAIM | 2008 02/12/2008 | 14 0070S 0280E 003 | SE |
| AMC391829 | JOSE 255 | GRAHAM | A LODE CLAIM | 2008 02/12/2008 | 14 0060S 0280E 026 | SW |
| AMC391830 | JOSE 256 | GRAHAM | A LODE CLAIM | 2008 02/12/2008 | 14 0060S 0280E 026 | SW |
| | JOSE 256 | GRAHAM | A LODE CLAIM | 2008 02/12/2008 | 14 0060S 0280E 035 | NW |
| AMC391831 | JOSE 257 | GRAHAM | A LODE CLAIM | 2008 02/12/2008 | 14 0060S 0280E 035 | NW |
| AMC391832 | JOSE 258 | GRAHAM | A LODE CLAIM | 2008 02/12/2008 | 14 0060S 0280E 035 | NW |
| AMC391833 | JOSE 259 | GRAHAM | A LODE CLAIM | 2008 02/12/2008 | 14 0060S 0280E 035 | NW |
| AMC391834 | JOSE 260 | GRAHAM | A LODE CLAIM | 2008 02/12/2008 | 14 0060S 0280E 035 | NW |
| AMC391835 | JOSE 261 | GRAHAM | A LODE CLAIM | 2008 02/12/2008 | 14 0060S 0280E 035 | SW , , |
| AMC391836 | JOSE 262 | GRAHAM | A LODE CLAIM | 2008 02/12/2008 | 14 0060S 0280E 035 | sw |
| AMC391837 | JOSE 263 | GRAHAM | A LODE CLAIM | 2008 02/12/2008 | 14 0060S 0280E 035 | sw (|
| | | | | | | |

RECEIVED BLM AZ STATE OFFICE

2008 AUG 28 A 10: 34

PHOENIX. ARIZONA

| | | | | Last | | | |
|------------------------|----------------------------|-------------------------|---------------------------|------|-------------------------|--------------------------------------|--------------------------|
| Serial No AMC391838 | Claim Name/Number JOSE 264 | <u>County</u> GRAHAM | D Claim Type A LODE CLAIM | 2008 | Mc Loc Dt 02/11/2008 | Mr Twn Rng Sec 14 0060S 0280E 035 | <u>Subdivision</u> SW |
| AMC391839 | JOSE 265 | GRAHAM | A LODE CLAIM | 2008 | 02/11/2008 | 14 0060S 0280E 035 | sw |
| * | JOSE 265 | GRAHAM | A LODE CLAIM | 2008 | 02/11/2008 | 14 0070s 0280E 002 | NW |
| *AMC391840 | JOSE 266 | GRAHAM | A LODE CLAIM | 2008 | 02/11/2008 | 14 0070S 0280E 002 | NW |
| AMC391841 | JOSE 267 | GRAHAM | A LODE CLAIM | 2008 | 02/11/2008 | 14 0070S 0280E 002 | NW (|

After recording return to: M. L. Gerrow 4211 East Aquarius Drive Tucson, AZ 85718

Bureau of Land Management Department of the Interior 1 North Central Avenue Phoenix, Arizona 85004

NOTICE OF INTENT TO HOLD MINING CLAIMS AND PAYMENT OF BLM MAINTENANCE FEES

(nand total

RE: Payment of Annual Claim Maintenance Fee

Dear Sir or Madam:

This will serve as notice that Millrock Alaska LLC whose address for purposes of this filing is 111 West 16th Avenue, Bristol Bay Building, 3rd Floor, Anchorage, Alaska 99501, intends to hold the mining claims and/or mill sites described on Exhibit A attached hereto for the assessment year ending at 12 o'clock, noon, on September 1, 2009 by payment of the annual maintenance fee of \$125 per claim or site. Payment of such amount is made herewith for such assessment year for each of the claims and sites, the name, and BLM serial number with the book and page or index number of recording of the location notice in the official records of Graham County, Arizona, of which is set forth on Exhibit A attached hereto and by this reference incorporated herein.

By: X ARIZON

STATE OF ALASKA)

3rd JUDICIAL DISTRICT)

THIS IS TO CERTIFY that on the day of day of

IN WITNESS WHEREOF, I have hereunto set my hand and official seal.

NOTARY PUBLIC

Notary Public in and for the State of Alaska

My Commission Expires: Nowmba Ju

ires: Novemball 20

ENTERED INTO COMPUTER

SEP 13 2008 P

MILLROCK ALASKA LLC 111 W 16 AVE BRISTOL BAY BLDG ANCHORAGE, AK 99501

RECEIVED DLM AZ STATE OFFICE

2008 AUG 28 A 10: 32

| | | | | • | 200 400 28 A 10: 32 |) |
|-----------|--|--------|--|------------------------|----------------------|---------------------|
| Serial No | Claim Name/Number | County | D Claim Type | Last A Yr Mc Loc Dt | Mr TWH RHOK SERIZONA | <u>Sub</u> division |
| AMC391392 | SLICK 13 | GRAHAM | A LODE CLAIM | 2008 02/18/2008 | 14 0080S 0280E 020 | SW |
| AMC391393 | SLICK 14 | GRAHAM | A LODE CLAIM | 2008 02/18/2008 | 14 0080\$ 0280E 020 | SW SE |
| AMC391394 | SLICK 15 | GRAHAM | A LODE CLAIM | 2008 02/18/2008 | 14 0080S 0280E 020 | SW |
| - | FOR CHARGE PROPERTY AND THE PARTY OF THE PAR | | · ———————————————————————————————————— | <u>Last</u> | • . | |
| Serial No | Claim Name/Number | County | D Claim Type | A Yr Mc Loc Dt | Mr Twn Rng Sec | Subdivision |
| AMC391395 | SLICK 16 | GRAHAM | A LODE CLAIM | 2008 02/18/2008 | 14 0080S 0280E 020 | SW SE |
| AMC391396 | SLICK 17 | GRAHAM | A LODE CLAIM | 2008 02/18/2008 | 14 0080S 0280E 020 | SW |
| | SLICK 17 | GRAHAM | A LODE CLAIM | 2008 02/18/2008 | 14 0080S 0280E 029 | NW |
| AMC391397 | SLICK 18 | GRAHAM | A LODE CLAIM | 2008 02/18/2008 | 14 0080S 0280E 020 | SW SE |
| | SLICK 18 | GRAHAM | A LODE CLAIM | 2008 02/18/2008 | 14 0080S 0280E 029 | NE NW |
| AMC391398 | SLICK 19 | GRAHAM | A LODE CLAIM | 2008 02/18/2008 | 14 0080S 0280E 029 | NW |
| AMC391399 | SLICK 20 | GRAHAM | A LODE CLAIM | 2008 02/18/2008 | 14 0080S 0280E 029 | NE NW |
| AMC391400 | SLICK 21 | GRAHAM | A LODE CLAIM | 2008 02/18/2008 | 14 0080S 0280E 029 | NW |
| AMC391401 | SLICK 22 | GRAHAM | A LODE CLAIM | 2008 02/18/2008 | 14 0080S 0280E 029 | NE NW |
| AMC391402 | SLICK 23 | GRAHAM | A LODE CLAIM | 2008 02/18/2008 | 14 0080S 0280E 029 | NW |
| AMC391403 | SLICK 24 | GRAHAM | A LODE CLAIM | 2008 02/18/2008 | 14 0080S 0280E 029 | NE NW |
| AMC391404 | SLICK 25 | GRAHAM | A LODE CLAIM | 2008 02/18/2008 | 14 0080S 0280E 029 | NW SW |
| AMC391405 | SLICK 26 | GRAHAM | A LODE CLAIM | 2008 02/18/2008 | 14 0080S 0280E 029 | NE NW SW SE |
| AMC391406 | SLICK 27 | GRAHAM | A LODE CLAIM | 2008 02/18/2008 | 14 0080S 0280E 029 | SW |
| AMC391407 | SLICK 28 | GRAHAM | A LODE CLAIM | 2008 02/18/2008 | 14 0080S 0280E 029 | SW SE |
| AMC391408 | SLICK 29 | GRAHAM | A LODE CLAIM | 2008 02/18/2008 | 14 0080S 0280E 029 | SW |
| AMC391409 | SLICK 30 | GRAHAM | A LODE CLAIM | 2008 02/18/2008 | 14 0080S 0280E 029 | SW SE (18) |
| | | | | | | \sim |

| Serial No | Claim Name/Number | County | <u>D</u> | Claim Type | Last A Yr | Mc Loc Dt | RECEIVED RECEIVED | Subdivision |
|----------------------|--|----------|----------|------------|--------------|------------|-----------------------------|-------------|
| AMC391410 | SLICK 31 | GRAHAM | A | LODE CLAIM | 2008 | 02/18/2008 | 2014 Alleo 2802 20 1900 232 | SW |
| AMC391411 | SLICK 32 | GRAHAM | A | LODE CLAIM | 2008 | 02/18/2008 | PHOENIX, ARIZONA | SW SE |
| AMC391412 | SLICK, 33 | GRAHAM | A | LODE CLAIM | 2008 | 02/18/2008 | 14 0080S 0280E 029 | SW |
| AMC391413 | SLICK 34 | GRAHAM | A | LODE CLAIM | 2008 | 02/18/2008 | 14 0080S 0280E 029 | SW SE |
| AMC391414 | SLICK 47 | GRAHAM | A | LODE CLAIM | 2008 | 02/17/2008 | 14 0080S 0280E 020 | SE |
| AMC391415 | SLICK 48 | GRAHAM | A | LODE CLAIM | 2008 | 02/17/2008 | 14 0080S 0280E 021 | SW |
| ■ Late particular to | and the second s | | | | Last | . •• | | |
| Serial No | Claim Name/Number | County | ₽ | Claim Type | <u>A Yr</u> | Mc Loc Dt | Mr Twn Rng Sec | Subdivision |
| AMC391416 | SLICK 49 | GRAHAM | A | LODE CLAIM | 2008 | 02/17/2008 | 14 0080S 0280E 020 | SE |
| AMC391417 | SLICK 50 | GRAHAM | A | LODE CLAIM | 2008 | 02/17/2008 | 14 0080S 0280E 021 | SW |
| AMC391418 | SLICK 51 | GRAHAM | A | LODE CLAIM | 2008 | 02/17/2008 | 14 0080S 0280E 020 | SE |
| | SLICK 51 | GRAHAM | A | LODE CLAIM | 2008 | 02/17/2008 | 14 0080S 0280E 029 | NE . |
| AMC391419 | SLICK 52 | GRAHAM | A | LODE CLAIM | 2008 | 02/17/2008 | 14 0080S 0280E 021 | SW |
| | SLICK 52 | GRAHAM | A | LODE CLAIM | 2008 | 02/17/2008 | 14 0080S 0280E:028 | NW |
| AMC391420 | SLICK 53 | GRAHAM | A | LODE CLAIM | 2008 | 02/16/2008 | 14 0080S 0280E 029 | SE |
| AMC391421 | SLICK 54 | GRAHAM | A | LODE CLAIM | 2008 | 02/16/2008 | 14 0080S 0280E 028 | SW |
| AMC391422 | SLICK 55 | GRAHAM | A | LODE CLAIM | 2008 | 02/16/2008 | 14 0080S 0280E 029 | SE |
| AMC391423 | SLICK 56 | GRAHAM | A | LODE CLAIM | 2008 | 02/16/2008 | 14 0080S 0280E 028 | SW |
| AMC391424 | SLICK 57 | GRAHAM | A | LODE CLAIM | 2008 | 02/16/2008 | 14 0080S 0280E 033 | NW |
| AMC391425 | SLICK 58 | GRAHAM | A | LODE CLAIM | 2008 | 02/16/2008 | 14 0080S 0280E 033 | NW |
| AMC391426 | SLICK 59 | GRAHAM | A | LODE CLAIM | 2008 | 02/16/2008 | 14 0080S 0280E 033 | NW |
| AMC391427 | SLICK 60 | GRAHAM · | A | LODE CLAIM | 2008 | 02/16/2008 | 14 0080S 0280E 033 | NW: |
| | • | | | • | | | | <i>/</i> |

18

| Serial No | Claim Name/Number | <u>Còunty</u> | D Claim Type | Last A Yr | Mc Loc AptST | IVED MFOTWINCRNg Sec | Subdivision |
|-----------|-------------------|--|--------------|--------------|-----------------|---------------------------------|-------------|
| AMC391428 | SLICK 61 | GRAHAM | A LODE CLAIM | 2008 | 02/16/2004UG 28 | 3 14\0 [0 0] 20280E 033 | NW SW |
| AMC391429 | SLICK 62 | GRAHAM | A LODE CLAIM | 2008 | 02/16/2008 | 14 00805 0280E 033 ARIZONA | SW |
| AMC391430 | SLICK 63 | GRAHAM | A LODE CLAIM | 2008 | 02/16/2008 | 14 0080S 0280E 033 | SW |
| AMC391431 | SLICK 64 | GRAHAM | A LODE CLAIM | 2008 | 02/16/2008 | 14 0080S 0280E 033 | SW |
| AMC391432 | SLICK 65 | GRAHAM | A LODE CLAIM | 2008 | 02/16/2008 | 14 0080S 0280E 033 | SW |
| | SLICK 65 | GRAHAM | A LODE CLAIM | 2008 | 02/16/2008 | 14 0090S 0280E 004 | NW |
| | SLICK 65 | GRAHAM | A LODE CLAIM | 2008 | 02/16/2008 | 14 0090S 0280E 005 | NE |
| AMC391433 | SLICK 66 | GRAHAM | A LODE CLAIM | 2008 | 02/16/2008 | 14 0090S 0280E 004 | NW |
| | SLICK 66 | GRAHAM | A LODE CLAIM | 2008 | 02/16/2008 | 14 0090S 0280E 005 | NE |
| | - | make a North | <u> </u> | Last | , ., ., | | |
| Serial No | Claim Name/Number | County | D Claim Type | A Yr | Mc Loc Dt | Mr Twn Rng Sec | Subdivision |
| AMC391434 | SLICK 67 | GRAHAM | A LODE CLAIM | 2008 | 02/16/2008 | 14 0090S 0280E 004 | NW |
| | SLICK 67 | GRAHAM | A LODE CLAIM | 2008 | 02/16/2008 | 14 0090S 0280E 005 | NE |
| AMC391435 | SLICK 68 | GRAHAM | A LODE CLAIM | 2008 | 02/16/2008 | 14 0090S 0280E 004 | NW |
| | SLICK 68 | GRAHAM | A LODE CLAIM | 2008 | 02/16/2008 | 14 0090S 0280E 005 | NE |
| AMC391436 | SLICK 69 | GRAHAM | A LODE CLAIM | 2008 | 02/17/2008 | 14 0090S 0280E 004 | NW SW |
| | SLICK 69 | GRAHAM | A LODE CLAIM | 2008 | 02/17/2008 | 14 0090S 0280E 005 | NE SE |
| AMC391437 | SLICK 70 | GRAHAM | A LODE CLAIM | 2008 | 02/17/2008 | 14 0090S 0280E 004 | SW |
| | SLICK 70 | GRAHAM | A LODE CLAIM | 2008 | 02/17/2008 | 14 0090S 0280E 005 | SE |
| AMC391438 | SLICK 71 | GRAHAM | A LODE CLAIM | 2008 | 02/17/2008 | 14 0090S 0280E 004 | SW |
| | SLICK 71 | GRAHAM | A LODE CLAIM | 2008 | 02/17/2008 | 14 0090S 0280E 005 | SE |
| AMC391439 | SLICK 86 | GRAHAM | A LODE CLAIM | 2008 | 02/15/2008 | 14 0080S 0280E 021 | ·SW SE |

| | | | | | | | | • | 1 |
|------------------|--------------|-------------------|--------|----|--------------------------|---------------------|-------------------------|--|--------------------------|
| | Serial No | Claim Name/Number | County | Đ | Claim Type | <u>Last</u> A Yr | | RECEIVED PLMAZ STATE CREICE Mr Twn Rng Sec | <u>Subdivision</u> |
| ·. <u>-</u> . | | | | T | | 2008 | 02/15/2008 | 2008 AUG 28 A 10: 32 14 0080S 0280E 021 | SE |
| | AMC391440 | SLICK 87 | GRAHAM | | LODE CLAIM | | | 71 00003 02002 021 | SW SE |
| | AMC391441 | SLICK 88 | GRAHAM | A | LODE CLAIM | 2008 | 02/15/2008 | | |
| | AMC391442 | SLICK 89 | GRAHAM | A. | LODE CLAIM | 2008 | 02/15/2008 | 14 0080S 0280E 021 | SE |
| | AMC391443 | SLICK 90 | GRAHAM | A | LODE CLAIM | 2008 | 02/15/2008 | 14 0080S 0280E 021 | SW SE |
| , | | SLICK 90 | GRAHAM | A | LODE CLAIM | 2008 | 02/15/2008 | 14 0080S 0280E 028 | NE NW |
| | AMC391444 | SLICK 91 | GRAHAM | A | LODE CLAIM | 2008 | 02/16/2008 | 14 0080S 0280E 021 | SE |
| | | SLICK 91 | GRAHAM | A | LODE CLAIM | 2008 | 02/16/2008 | 14 0080S 0280E 028 | NE |
| | AMC391445 | SLICK 92 | GRAHAM | A | LODE CLAIM | 2008 | 02/16/2008 | 14 0080S 0280E 028 | NE |
| | AMC391446 | SLICK 93 | GRAHAM | A | LODE CLAIM | 2008 | 02/16/2008 | 14 0080S 0280E 028 | NE |
| | AMC391447 | SLICK 94 | GRAHAM | A | LODE CLAIM | 2008 | 02/16/2008 | 14 0080S 0280E 028 | NE |
| | AMC391448 | SLICK 95 | GRAHAM | A | LODE CLAIM | 2008 | 02/16/2008 | 14 0080S 0280E 028 | NE SE |
| | AMC391449 | SLICK 96 | GRAHAM | A | LODE CLAIM | 2008 | 02/16/2008 | 14 0080S 0280E 028 | SE |
| • | - | | | | | Lest | | | |
| | Serial No | Claim Name/Number | County | D | Claim Type LODE CLAIM | <u>a yr</u> 2008 | Mc Loc Dt 02/16/2008 | Mr Twn Rng Sec 14 0080S 0280E 028 | <u>Subdivision</u> SE |
| | AMC391450 | SLICK 97 | GRAHAM | | • | 2008 | 02/14/2008 | 14 0080S 0280E 028 | SW SE |
| | AMC391451 | SLICK 98 | GRAHAM | | LODE CLAIM | 2008 | 02/14/2008 | 14 0080S 0280E 028 | SE |
| | AMC391452 | SLICK 99 | GRAHAM | | LODE CLAIM | | | | SW SE |
| | AMC391453 | SLICK 100 | GRAHAM | A | LODE CLAIM | 2008 | 02/14/2008 | 14 0080S 0280E 028 | |
| | AMC391454 | SLICK 101 | GRAHAM | A | LODE CLAIM | 2008 | 02/14/2008 | 14 0080S 0280E 028 | SE |
| | AMC391455 | SLICK 102 | GRAHAM | A | LODE CLAIM | 2008 | 02/14/2008 | 14 0080S 0280E 033 | NE NW |
| | AMC391456 | SLICK 103 | GRAHAM | A | LODE CLAIM | 2008 | 02/14/2008 | 14 0080S 0280E 033 | NE |
| | AMC391457 | SLICK 104 | GRAHAM | A | LODE CLAIM | . 2008 | 02/14/2008 | 14 0080S 0280E 033 | NE NW |

RECEIVED BLM AZ STATE OFFICE

2008 AUG 28 A 10: 32

PHOENIX, ARIZONA

| Serial No | Claim Name/Number | County | D Claim Type | A Yr Mc Loc Dt | Mr Twn Rng Sec | Subdivision |
|-----------|-------------------|--------|--------------|-----------------|--------------------|-------------|
| AMC391458 | SLICK 105 | GRAHAM | A LODE CLAIM | 2008 02/14/2008 | 14 0080S 0280E 033 | NE |
| AMC391459 | SLICK 106 | GRAHAM | A LODE CLAIM | 2008 02/14/2008 | 14 0080S 0280E 033 | NE NW |
| AMC391460 | SLICK 107 | GRAHAM | A LODE CLAIM | 2008 02/14/2008 | 14 0080S 0280E 033 | NE |
| AMC391461 | SLICK 108 | GRAHAM | A LODE CLAIM | 2008 02/14/2008 | 14 0080S 0280E 033 | NE NW |
| AMC391462 | SLICK 109 | GRAHAM | A LODE CLAIM | 2008 02/14/2008 | 14 0080S 0280E 033 | NE |
| AMC391463 | SLICK 110 | GRAHAM | A LODE CLAIM | 2008 02/14/2008 | 14 0080S 0280E 033 | NE NW SW SE |
| AMC391464 | SLICK 111 | GRAHAM | A LODE CLAIM | 2008 02/14/2008 | 14 0080S 0280E 033 | NE SE |
| AMC391465 | SLICK 112 | GRAHAM | A LODE CLAIM | 2008 02/14/2008 | 14 0080S 0280E 033 | SW SE |
| AMC391466 | SLICK 113 | GRAHAM | A LODE CLAIM | 2008 02/14/2008 | 14 0080S 0280E 033 | SE |
| AMC391467 | SLICK 114 | GRAHAM | A LODE CLAIM | 2008 02/14/2008 | 14 0080S 0280E 033 | SW SE |
| AMC391468 | SLICK 115 | GRAHAM | A LODE CLAIM | 2008 02/14/2008 | 14 0080S 0280E 033 | SE |
| AMC391469 | SLICK 116 | GRAHAM | A LODE CLAIM | 2008 02/14/2008 | 14 0080S 0280E 033 | SW SE |
| AMC391470 | SLICK 117 | GRAHAM | A LODE CLAIM | 2008 02/14/2008 | 14 0080S 0280E 033 | SE |
| AMC391471 | SLICK 118 | GRAHAM | A LODE CLAIM | 2008 02/14/2008 | 14 0080S 0280E 033 | SW SE |
| | SLICK 118 | GRAHAM | A LODE CLAIM | 2008 02/14/2008 | 14 0090S 0280E 004 | NE NW (14 |
| | | | v. | | | |

| | | y despected (ME MI) | | | | PLM AZ STATE OFFICE | |
|------------------------|--------------------------------|-------------------------|--------------|---------------------|-------------|---------------------------------|-------------|
| | | Carratur | D Claim Type | <u>Last</u> A Yr | Mc Loc Dt | Mr Twn Rng Sec | Subdivision |
| Serial No AMC391472 | Claim Name/Number SLICK 119 | <u>County</u> GRAHAM | A LODE CLAIM | 2008 | 02/14/2008 | 14/109805 0280E 033 A 10: 32 | SE |
| AMC331472 | | GRAHAM | A LODE CLAIM | 2008 | 02/14/2008 | 14 0090S 0280E 004 | NE |
| | SLICK 119 | | A LODE CLAIM | 2008 | 02/14/2008 | 14 00908 02 ABIZONA | NE NW |
| AMC391473 | SLICK 120 | GRAHAM | | | | 14 0090S 0280E 004 | NE |
| AMC391474 | SLICK 121 | GRAHAM | A LODE CLAIM | 2008 | 02/14/2008 | - | |
| AMC391475 | SLICK 122 | GRAHAM | A LODE CLAIM | 2008 | 02/14/2008 | 14 0090S 0280E 004 | NE NW |
| AMC391476 | SLICK 123 | GRAHAM | A LODE CLAIM | 2008 | 02/14/2008 | 14 0090S 0280E 004 | NE |
| AMC391477 | SLICK 124 | GRAHAM | A LODE CLAIM | 2008 | 02/14/2008 | 14 0090S 0280E 004 | NE NW |
| | | GRAHAM | A LODE CLAIM | 2008 | 02/14/2008 | 14 0090S 0280E 004 | NE |
| AMC391478 | SLICK 125 | | A LODE CLAIM | 2008 | 02/14/2008. | 14 0090S 0280E 004 | NE NW SW SE |
| AMC391479 | SLICK 126 | GRAHAM | | 2008 | 02/14/2008 | 14 0090S 0280E 004 | NE SE |
| AMC391480 | SLICK 127 | GRAHAM | A LODE CLAIM | | | 14 0090S 0280E 004 | SW SE |
| AMC391481 | SLICK 128 | GRAHAM | A LODE CLAIM | 2008 | 02/14/2008 | | |
| AMC391482 | SLICK 129 | GRAHAM | A LODE CLAIM | 2008 | 02/14/2008 | 14 0090S 0280E 004 | SE |
| AMC391483 | SLICK 130 | GRAHAM | A LODE CLAIM | 2008 | 02/14/2008 | 14 0090S 0280E 004 | SW SE |
| AMC391484 | SLICK 131 | GRAHAM | A LODE CLAIM | 2008 | 02/14/2008 | 14 0090S 0280E 004 | SE |
| | SLICK 148 | GRAHAM | A LODE CLAIM | 2008 | 02/15/2008 | 14 0080S 0280E 021 | SE |
| AMC391485 | | GRAHAM | A LODE CLAIM | 2008 | 02/15/2008 | 14 0080S 0280E 022 | SW |
| | SLICK 148 | GRAHAM | A LODE CLAIM | 2008 | 02/15/2008 | 14 0080S 0280E 021 | SE |
| AMC391486 | SLICK 150 | | | 2008 | 02/15/2008 | 14 0080S 0280E 022 | SW |
| | SLICK 150 | GRAHAM | A LODE CLAIM | | | 14 0080S 0280E 021 | SE |
| AMC391487 | SLICK 152 | GRAHAM | A LODE CLAIM | 2008 | 02/15/2008 | | |
| | SLICK 152 | GRAHAM | A LODE CLAIM | 2008 | 02/15/2008 | 14 0080S 0280E 022 | SW |
| • | SLICK 152 | GRAHAM | A LODE CLAIM | 2008 | 02/15/2008 | 14 0080S 0280E 027 | NW |
| | SLICK 152 | GRAHAM | A LODE CLAIM | 2008 | 02/15/2008 | 14 0080S 0280E 028 \^ | NE (|
| NG201 400 | | GRAHAM | A LODE CLAIM | 2008 | 02/15/2008 | 14 0080S 0280E 022 | sw |
| AMC391488 | SLICK 153 | Givilini | | | | | • |

| | | | | | · | | | RECEIVED BLM AZ STATE OF | FIC | ٠. |
|-----------------|-------------------|--------|---|------------|---------------------|------------|----|-----------------------------|-----------------|-------------|
| Serial No | Claim Name/Number | County | ₽ | Claim Type | <u>Last</u> A Yr | Mc Loc Dt | Mr | Twn Rng Sec | s | Subdivision |
| | SLICK 153 | GRAHAM | A | LODE CLAIM | 2008 | 02/15/2008 | | 0080S 0280E 02-8 A 10 | | M |
| AMC391489 | SLICK 154 | GRAHAM | A | LODE CLAIM | 2008 | 02/15/2008 | 14 | 00805 0080NIX. ARIZO | YA ^N | IW |
| | SLICK 154 | GRAHAM | A | LODE CLAIM | 2008 | 02/15/2008 | | 0080S 0280E 028 | | ΙE |
| AMC391490 | SLICK 155 | GRAHAM | A | LODE CLAIM | 2008 | 02/15/2008 | 14 | 0080S 0280E 027 | N | W |
| AMC391491 | SLICK 156 | GRAHAM | A | LODE CLAIM | 2008 | 02/15/2008 | 14 | 0080S 0280E 027 | N | TW . |
| | SLICK 156 | GRAHAM | A | LODE CLAIM | 2008 | 02/15/2008 | 14 | 0080S 0280E 028 | N | IE . |
| AMC391492 | SLICK 157 | GRAHAM | A | LODE CLAIM | 2008 | 02/15/2008 | 14 | 0080S 0280E 027 | N | IW |
| AMC391493 | SLICK 158 | GRAHAM | A | LODE CLAIM | 2008 | 02/16/2008 | 14 | 0080S 0280E 027 | N | IW |
| | SLICK 158 | GRAHAM | A | LODE CLAIM | 2008 | 02/16/2008 | 14 | 0080S 0280E 028 | N | ΙE |
| AMC391494 | SLICK 159 | GRAHAM | A | LODE CLAIM | 2008 | 02/16/2008 | 14 | 0080S 0280E 027 | N | IW |
| AMC391495 | SLICK 160 | GRAHAM | A | LODE CLAIM | 2008 | 02/16/2008 | 14 | 0080S 0280E 027 | N | IW SW |
| | SLICK 160 | GRAHAM | A | LODE CLAIM | 2008 | 02/16/2008 | 14 | 0080S 0280E 028 | N | IE SE |
| AMC391496 | SLICK 161 | GRAHAM | A | LODE CLAIM | 2008 | 02/16/2008 | 14 | 0080S 0280E 027 | N | W SW |
| AMC391497 | SLICK 162 | GRAHAM | A | LODE CLAIM | 2008 | 02/16/2008 | 14 | 0080S 0280E 027 | s | W |
| * | SLICK 162 | GRAHAM | A | LODE CLAIM | 2008 | 02/16/2008 | 14 | 0080S 0280E 028 | s | E |
| AMC391498 | SLICK 163 | GRAHAM | A | LODE CLAIM | 2008 | 02/16/2008 | 14 | 0080S 0280E 027 | s | W |
| AMC391499 | SLICK 164 | GRAHAM | A | LODE CLAIM | 2008 | 02/16/2008 | 14 | 0080S 0280E 027 | s | W |
| | SLICK 164 | GRAHAM | A | LODE CLAIM | 2008 | 02/16/2008 | 14 | 0080S 0280E 028 | s | E |
| AMC391500 . | SLICK 165 | GRAHAM | A | LODE CLAIM | 2008 | 02/16/2008 | 14 | 0080S 0280E 027 | s | W |
| AMC391501 | SLICK 166 | GRAHAM | A | LODE CLAIM | 2008 | 02/16/2008 | 14 | 0080S 0280E 027 | s | W |
| | SLICK 166 | GRAHAM | A | LODE CLAIM | 2008 | 02/16/2008 | 14 | 00805 0280E 028 | s | E |
| AMC391502 | SLICK 167 | GRAHAM | A | LODE CLAIM | 2008 | 02/16/2008 | 14 | 0080S 0280E 027 | s | W |
| AMC391503 | SLICK 168 | GRAHAM | A | LODE CLAIM | 2008 | 02/16/2008 | 14 | 0080S 0280E 027 | s | w (, |
| - | | | | ** | | | | | - | |

| | <u>.</u> . | 1. 21. | | | | | 9LMAZ: | CEIVED STATE OFFICE |
|--------|------------|-------------------|--------|--------------|---------------------|------------|-------------------------|------------------------|
| Seri | ial No | Claim Name/Number | County | D Claim Type | <u>Last</u> A Yr | Mc Loc Dt | Mr Twn Rng Sec 2008 AUG | 28 ubdivision |
| | | SLICK 168 | GRAHAM | A LODE CLAIM | 2008 | 02/16/2008 | 14 0080S 0280E 028 | SE JZ |
| | 391504 | SLICK 169 | GRAHAM | A LODE CLAIM | 2008 | 02/16/2008 | 14 0080S 0280E 027 | ARIZONA |
| AMC3 | 91505 | SLICK 170 | GRAHAM | A LODE CLAIM | 2008 | 02/16/2008 | 14 0080S 0280E 033 | NE |
| | | SLICK 170 | GRAHAM | A LODE CLAIM | 2008 | 02/16/2008 | 14 0080S 0280E 034 | NW |
| AMC3 | 91506 | SLICK 171 | GRAHAM | A LODE CLAIM | 2008 | 02/16/2008 | 14 0080S 0280E 034 | NW |
| AMC3 | 91507 | SLICK 172 | GRAHAM | A LODE CLAIM | 2008 | 02/16/2008 | 14 0080S 0280E 033 | NE |
| | | SLICK 172 | GRAHAM | A LODE CLAIM | 2008 | 02/16/2008 | 14 0080S 0280E 034 | NW |
| AMC3 | 91508 | SLICK 173 | GRAHAM | A LODE CLAIM | 2008 | 02/16/2008 | 14 0080S 0280E 034 | NW |
| AMC3 | 91509 | SLICK 174 | GRAHAM | A LODE CLAIM | 2008 | 02/16/2008 | 14 0080S 0280E 033 | NE |
| | | SLICK 174 | GRAHAM | A LODE CLAIM | 2008 | 02/16/2008 | 14 0080S 0280E 034 | NW |
| AMC3 | 91510 | SLICK 175 | GRAHAM | A LODE CLAIM | 2008 | 02/16/2008 | 14 0080S 0280E 034 | NW |
| - AMC3 | 91511 | SLICK 176 | GRAHAM | A LODE CLAIM | 2008 | 02/16/2008 | 14 0080S 0280E 033 | NE |
| | | SLICK 176 | GRAHAM | A LODE CLAIM | 2008 | 02/16/2008 | 14 0080S,0280E 034 | NW |
| AMC39 | 91512 | SLICK 177 | GRAHAM | A LODE CLAIM | 2008 | 02/16/2008 | 14 0080S 0280E 034 | NW |
| AMC39 | 91513 | SLICK 178 | GRAHAM | A LODE CLAIM | 2008 | 02/16/2008 | 14 0080S 0280E 033 | NE SE |
| | | SLICK 178 | GRAHAM | A LODE CLAIM | 2008 | 02/16/2008 | 14 0080S 0280E 034 | NW SW |
| AMC39 | 91514 | SLICK 179 | GRAHAM | A LODE CLAIM | 2008 | 02/16/2008 | 14 0080S 0280E 034 | NW SW |
| AMC39 | 1515 | SLICK 180 | GRAHAM | A LODE CLAIM | 2008 | 02/16/2008 | 14 0080S 0280E 033 | SE |
| | | SLICK 180 | GRAHAM | A LODE CLAIM | 2008 | 02/16/2008 | 14 0080S 0280E 034 | SW |
| AMC39 | 1516 | SLICK 181 | GRAHAM | A LODE CLAIM | 2008 | 02/16/2008 | 14 0080S 0280E 034 | SW |
| AMC39 | 1517 | SLICK 182 | GRAHAM | A LODE CLAIM | 2008 | 02/17/2008 | 14 0080S 0280E 033 | SE |
| | | SLICK 182 | GRAHAM | A LODE CLAIM | 2008 | 02/17/2008 | 14 0080S 0280E 034 | sw |
| AMC39 | 1518 | SLICK 183 | GRAHAM | A LODE CLAIM | 2008 | 02/17/2008 | 14 0080S 0280E 034 | sw (|

| | , . | - | | Last | | |
|------------------------|--------------------------------|-------------------------|---------------------------|-----------------------------------|---|----------|
| Serial No AMC391519 | Claim Name/Number SLICK 184 | <u>County</u> GRAHAM | D Claim Type A LODE CLAIM | A Yr Mc Loc Dt 2008 02/17/2008 | Mr Twn Rng Sec RESubdivision 14 0080S 0280E 033 MAZ STATE OF FI | ارد ا |
| AMC391520 | SLICK 184 | GRAHAM | A LODE CLAIM | 2008 02/17/2008 | 14 0080S 0280E 034 SW 208 AUG 28 A In- | * |
| AMC391520 | SLICK 185 | GRAHAM | A LODE CLAIM | 2008 02/17/2008 | | _ |
| AMC391521 | SLICK 186 | GRAHAM | A LODE CLAIM | 2008 02/17/2008 | 14 00805 0280E 033 PHOENIXEARIZONA | |
| - | SLICK 186 | GRAHAM | A LODE CLAIM | 2008 02/17/2008 | 14 0080S 0280E 034 SW | |
| | SLICK 186 | GRAHAM | A LODE CLAIM - | 2008 02/17/2008 | 14 0090S 0280E 003 NW | |
| | SLICK 186 | GRAHAM | A LODE CLAIM | 2008 02/17/2008 | 14 0090S 0280E 004 NE | |
| AMC391522 | SLICK 187 | GRAHAM | A LODE CLAIM | 2008 02/17/2008 | 14 0080S 0280E 034 SW | |
| | SLICK 187 | GRAHAM | A LODE CLAIM | 2008 02/17/2008 | 14 0090S 0280E 003 NW | |
| AMC391523 | SLICK 188 | GRAHAM | A LODE CLAIM | 2008 02/17/2008 | 14 0090S 0280E 003 NW | |
| • | SLICK 188 | GRAHAM | A LODE CLAIM | 2008 02/17/2008 | 14 0090S 0280E 004 NE | |
| AMC391524 | SLICK 190 | GRAHAM | A LODE CLAIM | 2008 02/17/2008 | 14 0090S 0280E 003 NW | |
| | SLICK 190 | GRAHAM | A LODE CLAIM | 2008 02/17/2008 | 14 0090S 0280E 004 NE | |
| AMC391525 | SLICK 192 | GRAHAM | A LODE CLAIM | 2008 02/17/2008 | 14 0090S 0280E 003 NW | |
| | SLICK 192 | GRAHAM | A LODE CLAIM | 2008 02/17/2008 | 14 0090S 0280E 004 NE | |
| AMC391526 | SLICK 194 | GRAHAM | A LODE CLAIM | 2008 02/17/2008 | 14 0090S 0280E 003 NW SW | |
| • | SLICK 194 | GRAHAM | A LODE CLAIM | 2008 02/17/2008 | 14 0090S 0280E 004 NE SE | |
| AMC391527 | SLICK 196 | GRAHAM | A LODE CLAIM | 2008 02/17/2008 | 14 0090S 0280E 003 SW | |
| | SLICK 196 | GRAHAM | A LODE CLAIM | 2008 02/17/2008 | 14 0090S 0280E 004 SE | |
| AMC391528 | SLICK 198 | GRAHAM | A LODE CLAIM | 2008 02/17/2008 | 14 0090S 0280E 003 SW | |
| | SLICK 198 | GRAHAM | A LODE CLAIM | 2008 02/17/2008 | 14 0090S 0280E 004 SE | |
| AMC391529 | SLICK 204 | GRAHAM | A LODE CLAIM | 2008 02/17/2008 | 14 0080S 0280E 034 NE NW | |
| AMC391530 | SLICK 205 | GRAHAM | A LODE CLAIM | 2008 02/17/2008 | 14 0080S 0280E 034 NE NW | (1 |
| | | | | | | |

| | | - | | Last | | RECEIV | (FiDvision |
|------------|-------------------|--------|--------------|-------------|------------|--------------------------------|------------|
| Serial No | Claim Name/Number | County | D Claim Type | <u>A Yr</u> | Mc Loc Dt | | E-OFFICE |
| AMC391531 | SLICK 206 | GRAHAM | A LODE CLAIM | 2008 | 02/17/2008 | 14 0080S 0280E 034 | -NWI TICE |
| AMC391532 | SLICK 207 | GRAHAM | A LODE CLAIM | 2008 | 02/17/2008 | 14 0080S 0280E 034008 AUG 28NE | AW10: 32 |
| AMC391533 | SLICK 208 | GRAHAM | A LODE CLAIM | 2008 | 02/17/2008 | | NW SW SE |
| AMC391534 | SLICK 209 | GRAHAM | A LODE CLAIM | 2008 | 02/17/2008 | 14 0080S 0280E 034 | ANA P |
| AMC391535 | SLICK 210 | GRAHAM | A LODE CLAIM | 2008 | 02/17/2008 | 14 0080S 0280E 034 SW | I SE |
| AMC391536 | SLICK 211 | GRAHAM | A LODE CLAIM | 2008 | 02/17/2008 | 14 0080S 0280E 034 SW | SE |
| AMC391537 | SLICK 212 | GRAHAM | A LODE CLAIM | 2008 | 02/17/2008 | 14 0080S 0280E 034 SW | SE |
| | SLICK 212 | GRAHAM | A LODE CLAIM | 2008 | 02/17/2008 | 14 0090S 0280E 003 NE | NW 3 |
| AMC391538 | SLICK 230 | GRAHAM | A LODE CLAIM | 2008 | 02/18/2008 | 14 0080S 0280E 019 SV | i se |
| AMC391539 | SLICK 231 | GRAHAM | A LODE CLAIM | 2008 | 02/18/2008 | 14 0080S 0280E 019 SW | Y SE |
| AMC391540 | SLICK 232 | GRAHAM | A LODE CLAIM | 2008 | 02/18/2008 | 14 0080S 0280E 019 SV | i se |
| | SLICK 232 | GRAHAM | A LODE CLAIM | 2008 | 02/18/2008 | 14 0080S 0280E 030 NI | NW |
| AMC391541 | SLICK 233 | GRAHAM | A LODE CLAIM | 2008 | 02/18/2008 | 14 0080S 0280E 030 NI | E NW |
| AMC391542 | SLICK 234 | GRAHAM | A LODE CLAIM | 2008 | 02/18/2008 | 14 0080S 0280E 030 NI | E NW |
| _AMC391543 | SLICK 235 | GRAHAM | A LODE CLAIM | 2008 | 02/18/2008 | , | E NW |
| AMC391544 | SLICK 236 | GRAHAM | A LODE CLAIM | 2008 | 02/18/2008 | 14 0080S 0280E 030 NI | E NW SW SE |
| AMC391545 | SLICK 237 | GRAHAM | A LODE CLAIM | 2008 | 02/18/2008 | 14 0080S 0280E 030 ST | N SE |
| AMC391546 | SLICK 238 | GRAHAM | A LODE CLAIM | 2008 | 02/18/2008 | 14 0080S 0280E 030 SI | N SE |
| AMC391547 | SLICK 239 | GRAHAM | A LODE CLAIM | 2008 | 02/18/2008 | 14 0080S 0280E 030 SI | N SE |
| AMC391548 | SLICK 240 | GRAHAM | A LODE CLAIM | 2008 | 02/18/2008 | 14 0080S 0280E 030 ST | N SE |
| AMC391549 | SLICK 241 | GRAHAM | A LODE CLAIM | 2008 | 02/18/2008 | 14 0080S 0280E 019 S | E |
| AMC391550 | SLICK 242 | GRAHAM | A LODE CLAIM | 2008 | 02/18/2008 | 14 0080S 0280E 019 S | E |
| | SLICK 242 | GRAHAM | A LODE CLAIM | 2008 | 02/18/2008 | 14 0080S 0280E 020 S | A (|
| | | | | | | | |

| | The state of the s | | | | l: | |
|------------------------|--|-------------------------|---------------------------|--------------------------------|--|-----------|
| Serial No AMC391551 | Claim Name/Number SLICK 243 | <u>County</u> GRAHAM | D Claim Type A LODE CLAIM | A Yr Mc Loc Dt 2008 02/18/2008 | RECE Mr. Twn. Rng sell MAZSTA 14 00805 02808 019 | VED SE |
| AMC391552 | SLICK 244 | GRAHAM | A LODE CLAIM | 2008 02/18/2008 | 14 0080S 0280E 0198 AUG 28 | |
| | SLICK 244 | GRAHAM | A LODE CLAIM | 2008 02/18/2008 | 14 0080S 0280E 9200EHIX. | |
| AMC391553 | SLICK 245 | GRAHAM | A LODE CLAIM | 2008 02/18/2008 | 14 0080S 0280E 019 | SE |
| | SLICK 245 | GRAHAM | A LODE CLAIM | 2008 02/18/2008 | 14 0080S 0280E 030 | NE |
| AMC391554 | SLICK 246 | GRAHAM | A LODE CLAIM | 2008 02/18/2008 | 14 0080S 0280E 019 | SE |
| | SLICK 246 | GRAHAM | A LODE CLAIM | 2008 02/18/2008 | 14 0080S 0280E 020 | SW |
| | SLICK 246 | GRAHAM | A LODE CLAIM | 2008 02/18/2008 | 14 0080S 0280E 029 | NM |
| | SLICK 246 | GRAHAM | A LODE CLAIM | 2008 02/18/2008 | 14 0080S 0280E 030 | NE |
| AMC391555 | SLICK 247 | GRAHAM | A LODE CLAIM | 2008 02/18/2008 | 14 0080S 0280E 030 | NE |
| AMC391556 | SLICK 248 | GRAHAM | A LODE CLAIM | 2008 02/18/2008 | 14 0080S 0280E 029 | NW |
| | SLICK 248 | GRAHAM | A LODE CLAIM | 2008 02/18/2008 | 14 0080S 0280E 030 | NE |
| AMC391557 | SLICK 249 | GRAHAM | A LODE CLAIM | 2008 02/18/2008 | 14 0080S 0280E 030 | NE |
| AMC391558 | SLICK 250 | GRAHAM | A LODE CLAIM | 2008 02/18/2008 | 14 0080S 0280E 029 | NW |
| | SLICK 250 | GRAHAM | A LODE CLAIM | 2008 02/18/2008 | 14 0080S 0280E 030 | NE |
| AMC391559 | SLICK 251 | GRAHAM | A LODE CLAIM | 2008 02/18/2008 | 14 0080S 0280E 030 | NE |
| AMC391560 | SLICK 252 | GRAHAM | A LODE CLAIM | 2008 02/18/2008 | 14 0080S 0280E 029 | NW |
| | SLICK 252 | GRAHAM | A LODE CLAIM . | 2008 02/18/2008 | 14 0080S 0280E 030 | NE . |
| AMC391561 | SLICK 253 | GRAHAM | A LODE CLAIM | 2008 02/18/2008 | 14 0080S 0280E 030 | NE SE |
| AMC391562 | SLICK 254 | GRAHAM | A LODE CLAIM | 2008 02/18/2008 | 14 0080S 0280E 029 | NW SW |
| | SLICK 254 | GRAHAM | A LODE CLAIM | 2008 02/18/2008 | 14 0080S 0280E 030 | NE SE |
| AMC391563 | SLICK 255 | GRAHAM | A LODE CLAIM | 2008 02/18/2008 | 14 0080S 0280E 030 | SE |
| AMC391564 | SLICK 256 | GRAHAM | A LODE CLAIM | 2008 02/18/2008 | 14 0080S 0280E 029 | SW (|
| | | | | | | |

RECEIVED BLM AZ STATE OFFICE

2008 AUG 28 A 10: 33

PHOENIX. ARIZONA

| • | • • • | | | <u>Last</u> | | |
|------------|--------------------------------|-------------------------|---------------------------|-----------------------------------|--------------------------------------|--------------------------|
| Serial No | Claim Hame/Number SLICK 256 | <u>County</u> GRAHAM | D Claim Type A LODE CLAIM | A Yr Mc Loc Dt 2008 02/18/2008 | Mr Twn Rng Sec 14 0080S 0280E 030 | <u>Subdivision</u> SE |
| AMC391565 | SLICK 257 | GRAHAM | A LODE CLAIM | 2008 02/18/200 | 3 14 0080S 0280E 030 | SE |
| AMC391566 | SLICE 258 | GRAHAM | A LODE CLAIM | 2008 02/18/200 | 14 0080S 0280E 029 | SW |
| | SLICK 258 | GRAHAM | A LODE CLAIM | 2008 02/18/200 | 3 14 0080S 0280E 030 | SE |
| AMC391567 | SLICK 259 | GRAHAM | A LODE CLAIM | 2008 02/18/200 | 3 14 0080S 0280E 030. | SE |
| AMC391568 | SLICK 260 | GRAHAM | A LODE CLAIM | 2008 02/18/200 | 3 14 0080S 0280E 029 | SW |
| | SLICK 260 | GRAHAM | A LODE CLAIM | 2008 02/18/200 | 3 14 0080S 0280E 030 | SE |
| AMC391569 | SLICK 261 | GRAHAM | A LODE CLAIM | 2008 02/18/200 | 14 0080S 0280E 030 | SE |
| AMC391570 | SLICK 262 | GRAHAM | A LODE CLAIM | 2008 02/18/200 | B 14 0080S 0280E 029 | SW |
| 1210372313 | SLICK 262 | GRAHAM | A LODE CLAIM | 2008 02/18/200 | B 14 0080S 0280E 030 | SE |
| AMC391571 | SLICK 266 | GRAHAM | A LODE CLAIM | 2008 02/17/200 | B 14 0080S 0280E 027 | NE NW |
| AMC391572 | SLICK 267 | GRAHAM | A LODE CLAIM | 2008 02/17/200 | 8 14 0080S 0280E 027 | NE NW SW SE |
| AMC391573 | SLICK 268 | GRAHAM | A LODE CLAIM | 2008 02/17/200 | 8 14 0080S 0280E 027 | SW SE |
| AMC391574 | SLICK 269 | GRAHAM | A LODE CLAIM | 2008 02/17/200 | 8 14 0080S 0280E 027 | SW SE |
| AMC391575 | SLICK 270 | GRAHAM | A LODE CLAIM | 2008 02/17/200 | 8 14 0080S 0280E 027 | SW SE |
| AMC391576 | SLICK 271 | GRAHAM | A LODE CLAIM | 2008 02/17/200 | 8 14 0080S 0280E 027 | SW SE |
| 12100010 | | | | • | _ | - |

United States Department of the Interior Bureau of Land Management

BUSINESS & SUPPORT SVCS DIV

ONE N CENTRAL AVE SUITE 800 PHOENIX, AZ 85004 -4427

Phone: (602) 417-9200

No:

1773709

Transaction #: 1831444

Date of Transaction: 08/28/2008

CUSTOMER: MILLROCK EXLORATION CORP

111 W 16TH AVE

ANCHORAGE, AK 99501

| | - | - | _ | | | | | | | | | | | | | | | | |
|--|---|---|---|---|---|---|---|------|---|---|---|---|---|---|---|---|---|---|---|
| | | | | ٠ | ŀ | | | | _ | | | | _ | - | _ | - | _ | | |
| | Ν | ı | | | | E | D | V | |) | C | 0 | 1 | 1 | P | Ū | T | E | R |

Receipt

| LINE # | QTY | DESCRIPTION | REMARKS | UNIT PRICE | TOTAL |
|-----------|------|--|---------------------|---------------|----------|
| 1 | 1.00 | LOCATABLE MINERALS / MINING CLAIMS-NOT NEW- UNADJUD,ONE AUTH NO. ONLY / MINING CLAIM MONEY RECEIVED (455) CASES: AMC392937/\$70625.00 | MAINT 2009 (565) | - n/a - | 70625.00 |
| | | | ТОТА | L: \$7 | 0,625.00 |

| | | PAYMENT INFO | RMATION | |
|---|-----------|--|-------------|------------|
| 1 | AMOUNT: | \$70,625.00 | POSTMARKED: | N/A |
| | TYPE: | CHECK | RECEIVED: | 08/28/2008 |
| | CHECK NO: | 20138 | | |
| | | MILLROCK EXLORATIO 111 W 16TH AVE ANCHORAGE AK 99501 | N CORP | |

REMARKS

This receipt was generated by the automated BLM Collections and Billing System and is a paper representation of a portion of the official electronic record contained therein.

AMC 392937

391277

Ano 45

392937-958

391277-819

United States Depal Hent of the Interior **Bureau of Land Management**

BUSINESS & SUPPORT SVCS DIV ONE N CENTRAL AVE SUITE 800 PHOENIX, AZ 85004 -4427

Phone: (602) 417-9200

Receipt

No:

1773744

Transaction #: 1831480

Date of Transaction: 08/28/2008

ENTERED INTO COMPUTER

CUSTOMER: MAHLON L GERROW

MINERAL LAND SERVICES INC

4211 E AQUARIUS DR TUCSON, AZ 85718

SEP 13 2008 PB

| LINE # | QTY | DESCRIPTION | REMARKS | UNIT PRICE | TOTAL |
|-----------|------|--|--------------------|---------------|----------|
| 1 | 1.00 | LOCATABLE MINERALS / MINING CLAIMS-NOT NEW-UNADJUD,ONE AUTH NO. ONLY / MINING CLAIM MONEY RECEIVED (455) CASES: AMC392937/\$2750.00 | MAINT 2009 (22) | | 2750.00 |
| | | | TOTA | L: \$ | 2,750.00 |

| | | PAYMENT INFORMATION | | |
|-----------|------------------------|--|-------------|------------|
| NOTE: Ite | ems will appear on cre | dit card statement as "Bureau of Land Mgm | nt CO". | |
| 1 | AMOUNT: | \$2,750.00 | POSTMARKED: | N/A |
| | TYPE: | CREDIT CARD | RECEIVED: | 08/28/2008 |
| | · | MINERAL LAND SERVICES INC GERROW, MAHLON L 4211 E AQUARIUS DR TUCSON AZ 85718 | | B1 |
| | CARD NO: | XXXXXXXXXXXX7696 | AUTH CODE: | 18278Z |
| | NAME ON CARD: | MAHLON L GERROW | | |
| | EXPIRES: | 12/31/2009 | | |
| | SIGNATURE: | | | |

| DEMADIA | \neg |
|--|--------|
| REMARKS | - I |
| | |
| | |
| <u> </u> | - 1 |
| | |

This receipt was generated by the automated BLM Collections and Billing System and is a paper representation of a portion of the official electronic record contained therein.

391820-841

United States Department of the Interior Bureau of Land Management

BUSINESS & SUPPORT SVCS DIV ONE N CENTRAL AVE SUITE 800 PHOENIX, AZ 85004 -4427

Phone: (602) 417-9200

Receipt

No:

1839238

Transaction #: 1898616

Date of Transaction: 12/15/2008

CUSTOMER: MICHAEL SCHAEFER 5070 N STONEHOUSE PL TUCSON,AZ 85750-9618 US

| LINE # | QTY | DESCRIPTION | REMARKS | UNIT PRICE | TOTAL |
|-----------|-------|--|---------------|---------------|---------|
| 1 | 1.00 | LOCATABLE MINERALS / MINING CLAIMS-NOT NEW- UNADJUD,ONE AUTH NO. ONLY / MINING CLAIM MONEY RECEIVED CASES: AMC391592/\$160.00 | AMEND (16) | - n/a - | 160.00 |
| 2 | 20.00 | LOCATABLE MINERALS / MINING CLAIMS-NEW, UNADJUD, ONE OR MORE AUTH NOS / NEW MINING CLAIM PROCESSING FEE \$15 CASES: AMC395613/\$15.00, AMC395614/\$15.00, AMC395615/\$15.00, AMC395616/\$15.00, AMC395617/\$15.00, AMC395618/\$15.00, AMC395621/\$15.00, AMC395620/\$15.00, AMC395621/\$15.00, AMC395622/\$15.00, AMC395623/\$15.00, AMC395624/\$15.00, AMC395625/\$15.00, AMC395626/\$15.00, AMC395627/\$15.00, AMC395628/\$15.00, AMC395630/\$15.00, AMC395631/\$15.00, AMC395632/\$15.00 | | - n/a - | 300.00 |
| 3 | 20.00 | LOCATABLE MINERALS / MINING CLAIMS-NEW,UNADJUD, ONE OR MORE AUTH NOS / NEW MINING CLAIM LOCATION FEE \$30 CASES: AMC395613/\$30.00, AMC395614/\$30.00, AMC395615/\$30.00, AMC395616/\$30.00, AMC395617/\$30.00, AMC395618/\$30.00, AMC395621/\$30.00, AMC395620/\$30.00, AMC395621/\$30.00, AMC395623/\$30.00, AMC395624/\$30.00, AMC395625/\$30.00, AMC395626/\$30.00, AMC395627/\$30.00, AMC395628/\$30.00, AMC395629/\$30.00, AMC395630/\$30.00, AMC395631/\$30.00, AMC395632/\$30.00 | | - n/a - | 600.00 |
| 4 | 20.00 | LOCATABLE MINERALS / MINING CLAIMS- NEW,UNADJUD, ONE OR MORE AUTH NOS / NEW MINING CLM MAINT FEE \$125 (1993 CASES: AMC395613/\$125.00, AMC395614/\$125.00, AMC395615/\$125.00, AMC395616/\$125.00, AMC395617/ \$125.00, AMC395618/\$125.00, AMC395619/\$125.00, | | - n/a - | 2500.00 |

| | TOTAL: | \$3,560.00 |
|--|--------|------------|
| AMC395620/\$125.00, AMC395621/\$125.00, AMC395622/ \$125.00, AMC395623/\$125.00, AMC395624/\$125.00, AMC395625/\$125.00, AMC395626/\$125.00, AMC395627/ \$125.00, AMC395628/\$125.00, AMC395629/\$125.00, AMC395630/\$125.00, AMC395631/\$125.00, AMC395632/ \$125.00 | | |

| | | PAYMENT INFORMATION | | |
|---|-----------|--|-------------|------------|
| 1 | AMOUNT: | 3560.00 | POSTMARKED: | N/A |
| | TYPE: | CHECK | RECEIVED: | 12/15/2008 |
| | CHECK NO: | 118 | | |
| | - 11 | SCHAEFER, MICHAEL 5070 N STONEHOUSE PL TUCSON AZ 85750-9618 US | | |

| | |
|-------------|--|
| DEMADES | |
| KEWAKKS | |
| | |
| | |

This receipt was generated by the automated BLM Collections and Billing System and is a paper representation of a portion of the official electronic record contained therein.

NOTICE!!

These documents have been scanned! Do not place un-scanned documents beneath this notice! Do not remove this notice from this file!

> GPO Jacket No. 560-102 Print Order 61540 Rise Business Services, LLC Job=AZ15 5/23/2019



Box Number= AZ15082



Claim Begin-End: AMC391277-AMC391542

5 Miscellaneous



NO DOCUMENTS FOUND

NO DOCUMENTS FOUND NO DOCUMENTS FOUND

NOTICE!!

These documents have been scanned! Do not place un-scanned documents beneath this notice! Do not remove this notice from this file!

> GPO Jacket No. 560-102 Print Order 61540 Rise Business Services, LLC Job=AZ15 5/23/2019



Box Number = AZ15082



Claim Begin-End: AMC391277-AMC391542

6 Location Notices-Amendments and Supporting Documents



| | MINING CLAIM STATUS REPORT MTP CHECKED BY GEO CHECKED BY |
|-------------|--|
| , | Lead serial no. amc $39/277$ through amc $39/84/$ |
| | # |
| | OVER-THE-COUNTER [MAIL [] TIMELY FILED: YES [X] NO [|
| Lead# 39127 | LEGAL DESCRIPTION: T |
| | BLM[] FOREST SERVICE[] SUBJ TO PL 359: YES[] NO[] |
| | WILDERNESS AREA: NO[] YES[] |
| | SPLIT ESTATE: SX[] PX[] SRHA[] OTHER[] N/A[] PROPER NOTICE FILED IF LOCATED ON SRHA LANDS-YES[]NO[]N/A[] |
| | RECONVEYED MINERALS ON BLM LANDS REQUIRE OPENING ORDERS FROM 1944 TO 1993. OPEN TO ENTRY ON:N/A [] |
| | COMMENTS/STATUS: VOID [] PARTIALLY VOID [] PVT MINERALS [] WITHDRAWN LANDS [] OTHER [] |
| | |
| | |
| | Claimant acknowledges that portions of the following claim(s) site(s) may be void or voidable. |
| | Signature of claimant/ |
| | FINAL ADJUDICATION DATE 7/31/09 |

| MINING CLAIM STATUS REPO | RT MTP CHECKED BY GEO CHECKED BY |
|---|--|
| LEAD SERIAL NO. AMC 39/ | 277 THROUGH AMC 39/84/ |
| #PLACER PRO #ASSOCIATION PL MA #MILL SITE OVE #TUNNEL SITE SHO | HER FEES AL \$ 76,050,000 IL [V] TIMELY FILED: YES [X] NO [] R SEC R SEC R SEC |
| T | RSEC |
| BLM[] FOREST SERVICE[] | SUBJ TO PL 359: YES [] NO [] |
| WILDERNESS AREA: NO [] | YES[] |
| SPLIT ESTATE: SX[] PX[PROPER NOTICE FILED IF LOCA |] SRHA[] OTHER[] N/A[] ATED ON SRHA LANDS-YES[]NO[]N/A[] |
| RECONVEYED MINERALS ON I FROM 1944 TO 1993. OPEN TO I | BLM LANDS REQUIRE OPENING ORDERS ENTRY ON:N/A [] |
| COMMENTS/STATUS: VOID [WITHDRAWN LANDS [] OTH | PARTIALLY VOID [] PVT MINERALS [] |
| | |
| | |
| | |
| Claimant acknowledges that portion voidable. | s of the following claim(s) site(s) may be void or |
| | Signature of claimant |
| FINAL ADJU | JDICATION DATE |

BUREAU OF LAND MANAGEMENT Arizona State Office

FEDERAL EXPRESS SERVICE REQUEST

All Federal Express Service Requests MUST be in the Mail Room no later than 2:30 P.M.

| From: Bob KRITZ | | Phone: | 21 | Date: |
|--|---------------------|---------------------|----------------|----------------|
| 1506 KRITZ | STe:N | 602-417- | -9200 | 5/5/08 |
| Send To: (Do <u>not</u> send t Select from dropdown r | , | ss below | Phone: | |
| M.L. Gerrow | | | 520 | 0-299-5819 |
| 4211 E Aquar. | | | | |
| TUCSON, AZ | 85718-5211 | | | |
| | | | | |
| Attention: | | | | |
| Delivery Options: | | C | ash Value (if | over \$100) \$ |
| Overnight | First Overnigh | ıt - Delivery | by 8:00 or 8:3 | 30 am |
| | Priority Overn | ight - Delive | ery by 10:30 a | m |
| | Standard Over | rnight - Deli | very by 3:00 p | om |
| | Saturday Deliv | very | | |
| 2 <u>Business</u> Days | Delivery by 4:3 | 30 pm in 2 <u>И</u> | ORK days. | |
| Contents/Comments/Ot | her Specifications: | | | |
| Corrected Bum | Received dates. | | | |
| | | | | |
| | | | | |
| Tracking Number: | 93 1929 C | 1564 | | |

PHOENIX, ARIZONA

15:27 G 2- YAM 8005

R.L.M. AZ STATE OFFICE

Requested By: XPLORE, LLC

Page 1 of 2

Wendy John, Graham County Recorder 04-25-2008 09:14 AM Recording Fee \$13.00



ARIZONA NOTICE OF LOCATION (Lode Claim)

| PHO | 2003 | B.L.M |
|--------|------|--------------|
| | APA | AZ |
| >< | 2 | 50 |
| \geq | 28 | A |
| 7 | D | JED 03/ED |
| 2 | • | 9 |

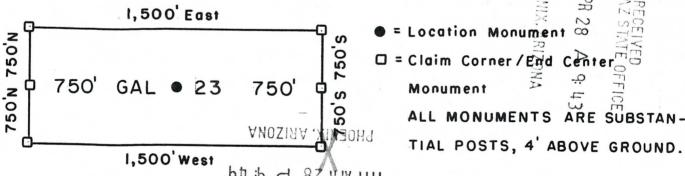
| NOTICE IS HEREBY GIVEN THAT MILLROCK ALASKA LLC, whose mailing address is 111 West |
|---|
| 16 th Avenue, Bristol Bay Building, 3 rd Floor, Anchorage, AK 99501, by its undersigned agent, makes this |
| location of the GAL 23 lode mining claim, in the Unknown Mining District, Graham County, |
| Arizona. |
| The general course of the claim is from East to West, and said claim is located within |
| SSPRAN Coulomb July 45 [-], quarter(s) of Section(s) 3/ Township 7S, Range 19E, |
| GSRB&M, Graham County, Arizona. |
| This claim is 1500 feet in length and 600 feet in width. |
| This Notice of Location is posted on the center line of the claim. |
| The claim runs from the location monument on which this notice is posted 750 feet in a File. |
| direction to the East end line and 750 feet in a W'ly direction to the West end line. The claim |
| boundaries are marked by six monuments, one at each corner and one at the center of each end line. The |
| location monument on which this notice is posted is situated within Section, Township 7S, |
| Range 19E, GSRB&M, Graham County, Arizona, and is approximately 6900 feet North and |
| feet East from the SE corner of Section 1, Township 8S, Range 18E, GSRB&M, Pinal |
| County, Arizona. |
| The undersigned claims the ground as depicted on the map which is attached to a copy of this |
| Notice of Location filed in the office of the County Recorder, Graham County, Safford, Arizona. |
| The claim has been monumented in accordance with State and Federal law. Corner and location |
| nonuments are substantial posts projecting at least four feet above the ground |
| Located, dated, and posted on the ground this $2/57$ day of <u>FEBRUARY</u> , 2008. |
| PHOENIX, ARIZONA |
| Millrock Alaska LLC (Owner) |
| PH :P A 82 AAA FPPI |
| FIFD VIDILIBLE BY (Agent) |
| Minex Exploration |
| ACCEPIED THIS DATE. |

| | 1 inch = 3600 | | 10 | 5000 | 0 | SRN | |
|------|---------------|---|------|-----------|---------------|--|--------|
| | 2,000 | C A NOTE | | The Many | in the second | | 32 |
| | | 36 | | 31:09 | | | |
| | 6,900 N | 3 5 5 5 5 5 5 5 5 5 5 5 5 5 5 5 5 5 5 5 | 23 | 240 | 61 | 25. 25. 25. 25. 25. 25. 25. 25. 25. 25. | Ø 5000 |
| ×56Z | 6,300 N | 0 00 | 25 | 26 | 62 • | | |
| | 5,700 N | | 27 | 28 | 63 | 801 | •81 |
| | 5,100' N | 1 9 2 | 29. | 30 | Prospect | .82 | 1/83 |
| | 4,500'N | | 310 | \$2 | 65 | 084 | • 85 |
| 127 | 3,9000 | 5 Spring 6 | 33 | 34 Spring | 66 • | •86 | 87 |
| SI | 3,300' N | 7, , 8 | 35 | 36 | 3M 4648 67 | 88, | .89 |
| 0 | 2,700 N | 1 9 . 10 | 3/7 | 38.6 | 68 | 90 | 9 9 |
| MG | 5,100 N - | N. P. N.S. | 39 | 404 | 69 | 92 | ex •93 |
| 1 | 1,500 N | 13. | 4(-) | 42. | 70 | 94 | 95 |

Graham County, AZ

All GAL Location Monuments are tied to the SE Corner of Section I, T 8 S-R 18 E, G & SRM, Pinal County, AZ.

All GAL Lode Claims are 600' X 1,500' except GAL 80, 81, 124 and 115, which are 300' X 1,500'.



Attached To And Made A Part Of GAL 23 Location Notice Page 2 Of 2

2008-55414 Page 1 of 2

Requested By: XPLORE, LLC

Wenda John, Graham Counta Recorder 04-25-2008 09:14 AM Recordina Fee \$13.00



ARIZONA NOTICE OF LOCATION (Lode Claim)

28 D <u>.</u>

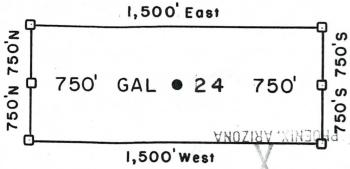
| NOTICE IS HEREBY GIVEN THAT MILLROCK ALASKA LLC, whose mailing address is 111 West |
|---|
| 16 th Avenue, Bristol Bay Building, 3 rd Floor, Anchorage, AK 99501, by its undersigned agent, makes this |
| location of the GAL 24 lode mining claim, in the Unknown Mining District, Graham County, |
| Arizona. |
| The general course of the claim is from East to West, and said claim is located within,,,, |
| GSRB&M, Graham County, Arizona. |
| This claim is 1500 feet in length and 600 feet in width. |
| This Notice of Location is posted on the center line of the claim. |
| The claim runs from the location monument on which this notice is posted 750 feet in a E'ly |
| direction to the East end line and 750 feet in a W'ly direction to the West end line. The claim |
| boundaries are marked by six monuments, one at each corner and one at the center of each end line. The |
| location monument on which this notice is posted is situated within Section $3/$, Township 7S, |
| Range 19E, GSRB&M, Graham County, Arizona, and is approximately 6,900 feet. North and |
| 2, 250 feet East from the SE corner of Section 1, Township 8S, Range 18E, GSRB&M, Pinal |
| County, Arizona. |
| The undersigned claims the ground as depicted on the map which is attached to a copy of this |
| Notice of Location filed in the office of the County Recorder, Graham County, Safford, Arizona. |
| The claim has been monumented in accordance with State and Federal law. Corner and location |
| monuments are substantial posts projecting at least four feet above the ground. |
| Located, dated, and posted on the ground this $2 5 $ day of FEBRUARY, 2008. |
| ANOEMIX, ARIZONA |
| Millrock Alaska LLC (Owner) |
| By(Agent) Minex Exploration |
| |

| SCALE 1 inch = 500 | RIBE | Cental | 5000 | O | SRM | |
|--------------------|-----------------------|-----------|-----------|----------------|-------|-------------|
| 2,000 | Control of the second | 100 | 31.8 | 200 | | 32 |
| | 36 | | 52 | | | |
| | \$ 3 5865× | THE DINNE | a a | | 25.50 | 95,000 K |
| 6,900' N | | 23 | 34 | 61-0 | | |
| 56Z 6,300 M | | 25 • | 26 | 62.6 | | |
| 5,700 N - | | 27 | 28 | 63 Prospect | 80 | · 81 |
| 5,100' N | 1 1 2 | 29. | 30 | 64 | .82 | 1/83 |
| 4,500'N | | 3 | 32 | 65 | 184 | • 85 |
| 3,900 N | 5 • Spring 6 | 33 | 34 Spring | 66 | • 86 | 87 |
| 3,300 N | 7 8 | 35 | 36 | 4649 67 | • 88, | •89 |
| 2,700 N | 1 9 4 6 0 | 37 | 38 6 | 68 | 90 | 91 |
| 8,100' N - | II, III | 39 | 404 | 69 | 92 | × •93 |
| 1,500 N | 13. | 4 | 42. | no. | 94 | 95 |

Graham County, AZ

All GAL Location Monuments are tied to the SE Corner of Section I, T 8 S-R 18 E, G & SRM, Pinal County, AZ.

All GAL Lode Claims are $600' \times 1,500'$ except GAL 80,81,114 and 115, which are $300' \times 1,500'$.



Millrock Alaska LLC^{OS to d 87 UdV} Lbbl III West 16th Avenue Bristol Bay Building, 3rd Floor Anchorage, AK 99501 ■ = Location Monument

□ = Claim Corner/End Center

Monument

ALL MONUMENTS ARE SUBSTAN
TIAL POSTS, 4 ABOVE GROUND.

Attached To And Made A Part Of GAL 24 Location Notice Page 2 Of 2

2008-U3415
Pase 1 of 2
Requested By: XPLORE, LLC
Wendy John, Graham County Recorder
04-25-2008 09:14 AM Recording Fee \$13.00



ARIZONA NOTICE OF LOCATION (Lode Claim)

B.L.M. AZ STATE OFFIC

NOTICE IS HEREBY GIVEN THAT MILLROCK ALASKA LLC, whose mailing address is 111 West 16th Avenue, Bristol Bay Building, 3rd Floor, Anchorage, AK 99501, by its undersigned agent, makes this location of the GAL Z5 lode mining claim, in the Unknown Mining District, Graham County. Arizona. The general course of the claim is from East to West, and said claim is located within ______, Swf5E, quarter(s) of Section(s) 31, Township 7S, Range 19E, GSRB&M, Graham County, Arizona. This claim is 1500 feet in length and 600 feet in width. This Notice of Location is posted on the center line of the claim. The claim runs from the location monument on which this notice is posted 750 feet in a E'ly direction to the East end line and 750 feet in a W'ly direction to the West end line. The claim boundaries are marked by six monuments, one at each corner and one at the center of each end line. The location monument on which this notice is posted is situated within Section ______, Township 7S, Range 19E, GSRB&M, Graham County, Arizona, and is approximately <u>6,300</u> feet North and 750 feet East from the SE corner of Section 1, Township 8S, Range 18E, GSRB&M, Pinal County, Arizona. The undersigned claims the ground as depicted on the map which is attached to a copy of this Notice of Location filed in the office of the County Recorder, Graham County, Safford, Arizona. The claim has been monumented in accordance with State and Federal law. Corner and location monuments are substantial posts projecting at least four feet above the ground. Located, dated, and posted on the ground this ______ day of _FEBRUAR_\/ PHOENIX, ARIZONA Millrock Alaska LLC (Owner) (Agent)

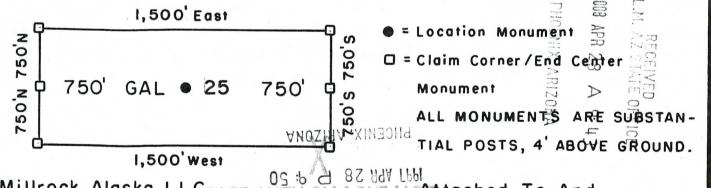
Minex Exploration

| M, 005 5:00 5:00 5:00 5:00 5:00 5:00 5:00 | | 31.055.25.01 | 61-9 | 2,250 | 32 |
|---|----------|---|--|--------------|--|
| \$5065× | MULCELLE | R IN | | | 11171/21111 |
| -1((())30%5×) | MULCELLE | 10 | | | 5000 |
| 10 4 8 | | | | | 3 (1) |
| | 25 • | 26 | 62 • | | |
| | SUN | 85 | 63 | × • 80 1 | 281 |
| 2 | 29. | 30 | 64 | -82 | 1/83 |
| | 3 | 32 | 65 | •84 | • 85 |
| 5 . Spring 6 | 33 | 3 4 Spring | 66 • | • 86x | 87 |
| 7, 8 | 35 | 36 | 3M 4548 67 | .88 | •89 |
| 9.0 | 37 | 38.6 | 68 | 90 | 9(|
| 10. | 39 | 40. | 69 | 92 | × • 93 |
| | 3 | 3 9 4 3 9 5 0 5 0 5 0 0 5 0 0 5 0 0 0 5 0 0 0 0 | 1 1 2 29 30 30 3 3 4 6 6 5 36 6 5 10 3 7 3 3 4 6 6 6 6 6 6 6 6 6 6 6 6 6 6 6 6 6 | 7 | 1 1 2 29 30 64 82 3 9 4 31 32 65 84 5 Suring 6 33 34 34 Suring 66 86 7 9 8 35 36 36 46 67 888, 9 9 10 37 38 6 68 990 11 9 2 39 40 69 92 |

Graham County, AZ

All GAL Location Monuments are tied to the SE Corner of Section I, T 8 S-R 18 E, G & SRM, Pinal County, AZ.

All GAL Lode Claims are $600' \times 1,500' \text{ except GAL } 80,81,114 \text{ and } 115, \text{ which are } 300' \times 1,500'.$



Millrock Alaska LLC

III West 16th Avenue

Bristol Bay Building, 3rd Floor

M W V SIVIE OFFICE

Attached To And
Made A Part Of
GAL 25 Location Notice
Page 2 Of 2

Anchorage, AK 99501

2008-03416

Page 1 of 2 Requested By: XPLORE, LLC

Wenda John, Graham Counta Recorder 04-25-2008 09:14 AM Recordina Fee \$13.00



ARIZONA NOTICE OF LOCATION (Lode Claim)

STATE OFF 28 D <u>ب</u>

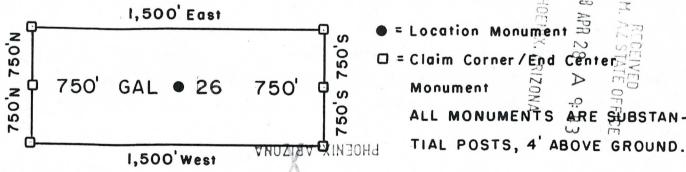
| NOTICE IS HEREBY GIVEN THAT MILLROCK ALASKA LLC, whose mailing address is 111 West |
|---|
| 16 th Avenue, Bristol Bay Building, 3 rd Floor, Anchorage, AK 99501, by its undersigned agent, makes this |
| location of the GAL Z lode mining claim, in the Unknown Mining District, Graham County, |
| Arizona. |
| The general course of the claim is from East to West, and said claim is located within, |
| GSRB&M, Graham County, Arizona. |
| This claim is 1500 feet in length and 600 feet in width. |
| This Notice of Location is posted on the center line of the claim. |
| The claim runs from the location monument on which this notice is posted 750 feet in a E'ly |
| direction to the East end line and 750 feet in a W'ly direction to the West end line. The claim |
| boundaries are marked by six monuments, one at each corner and one at the center of each end line. The |
| location monument on which this notice is posted is situated within Section, Township 7S, |
| Range 19E, GSRB&M, Graham County, Arizona, and is approximately <u>८, ३००</u> feet North and |
| Z, Z50 feet East from the SE corner of Section 1, Township 8S, Range 18E, GSRB&M, Pinal |
| County, Arizona. |
| The undersigned claims the ground as depicted on the map which is attached to a copy of this |
| Notice of Location filed in the office of the County Recorder, Graham County, Safford, Arizona. |
| The claim has been monumented in accordance with State and Federal law. Corner and location |
| monuments are substantial posts projecting at least four feet above the ground. |
| Located, dated, and posted on the ground this day ofFEBRUARY_, 2008. |
| Millrock Alaska LLC (Owner) |
| 05 :P Q 85 A9A FPPI |
| By(Agent) Minex Exploration |

| SCALE | RIBE | Conral | 719年 | | SRN | |
|-------------|--------------|--------|-----------|----------|------------------|----------|
| inch = 500 | | 0 | 5000 | 100 | Mine | |
| 2,000 | | | 31.8 | | | 32 |
| | 36 | | | | | |
| 6,900 N | 0 8 5865× | 23. | 24 | V61-9- | 0 9 9 9 | 6 |
| 56Z 6,300 M | 000 | 25 • | 26. | 62 | | |
| 5,700 W = | | 27 | 28 | 153 | 801 | 81 |
| 5,100' N | 2 | 29. | 30 | Prospect | .82 | 1/83 |
| 4,500' N | | 310 | 32 | 65 | •84 | •85 |
| 3,900 N | 5 • Spring 6 | 33 | 34 Spring | 66 • | • 86 | 87 |
| 3,300' N - | 7 | 35. | 36 6 | 4648 67 | 88 | •89 |
| 2,700 N | 1 9 . 10 | 37 | 38.6 | 68 | 90 | 9(5 |
| 2,100 N | צוויינו | 39 | 404 | 69 | 92 | ex •93 |
| 1,500 N | 13. | 410 | 42. | 70. | •94 | 95 |

Graham County, AZ

All GAL Location Monuments are tied to the SE Corner of Section I, T 8 S-R 18 E, G & SRM, Pinal County, AZ.

All GAL Lode Claims are 600' X 1,500' except GAL 80,81,114 and 115, which are 300' X 1,500'.



Millrock Alaska LLC

III West 16th Avenue

Bristol Bay Building, 3rd Flooring

Anchorage, AK 99501

Attached To And Made A Part Of GAL 26 Location Notice Page 2 Of 2

1.000.000.000.000

2008-03417

Fage 1 of 2

Requested By: XPLORE, LLC

Wendy John, Graham County Recorder 04-25-2008 09:14 AM Recording Fee \$13.00



ARIZONA NOTICE OF LOCATION (Lode Claim)

| | | m |
|------------------|------------------|--------|
| 79 | 2003 | |
| 9 | APR | PAR |
| PHOENIX, ARIZONA | APR 28 | STA |
| RIZ | \triangleright | VED OF |
| A | ج. | OFFICE |
| | t | CE |

County, Arizona.

The undersigned claims the ground as depicted on the map which is attached to a copy of this Notice of Location filed in the office of the County Recorder, Graham County, Safford, Arizona.

Range 19E, GSRB&M, Graham County, Arizona, and is approximately 5, 700 feet North and

750 feet East from the SE corner of Section 1, Township 8S, Range 18E, GSRB&M, Pinal

The claim has been monumented in accordance with State and Federal law. Corner and location monuments are substantial posts projecting at least four feet above the ground.

Located, dated, and posted on the ground this ______ day of _FEBRUARY_, 2008.

PHOENIX, ARIZONA

100 PHOENIX, ARIZONA

100 PHOENIX, ARIZONA

Millrock Alaska LLC (Owner)

By _____(Agent)

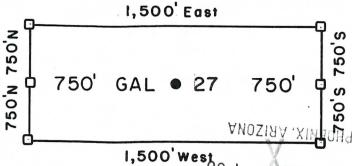
Minex Exploration

| inch = " | | io io | 5000 | un le | Mine | |
|-------------|--------------|--------|-----------|-----------------|------|-------------|
| 2,000 | GA | | 31-8 | n | | 32 |
| | 36 | | 1 | | | |
| 6,900 N | 5885× | 23 | 248 | 61. | | 9 |
| 567 6.300 M | 000 | 25 • | 26 | 62 • | | |
| 5,700 N | | 27 | 28 | 63 | 80 | e8 1 |
| 5,100 N | 1 2 2 | 29 | 30 | 64 | .82 | 1/83 |
| 4,500' N | 34 | 37 | 32 | 65 | •84 | *85 |
| 3,900 N | 5 • Spring 6 | 33 | 34 Spring | 66 • | 86 | 87 |
| 3,300 N | 7 | 35. | 36 | 464 5.67 | •88 | •89 |
| 2,700 N | 1 9 . 0 | 310-71 | 38.6 | 68 • | 90 | 9(|
| 3,100 N = | 11,10 | 39 | 40 | 69 | 92 | ex •93 |
| 1,500 N | 13. | 420 | 42. | no. | 94 | 95 |

Graham County, AZ

All GAL Location Monuments are tied to the SE Corner of Section I, T 8 S-R 18 E, G & SRM, Pinal County, AZ.

All GAL Lode Claims are 600' x 1,500' except GAL 80, 81, 14 and 115, which are 300' x 1,500'.



Millrock Alaska LLC

III West 16th Avenue

Bristol Bay Building, 3rd Floor

Anchorage, AK 99501

■ = Location Monument OFFICE

□ = Claim Corner/End Genter

Monument

TIAL POSTS, 4' ABOVE GROUND.

Attached To And Made A Part Of GAL 27 Location Notice Page 2 Of 2

2008-43418

Page 1 of 2 Requested By: XPLORE, LLC

Wendy John, Graham County Recorder 04-25-2008 09:14 AM Recording Fee \$13.00



م 43

ARIZONA NOTICE OF LOCATION (Lode Claim)

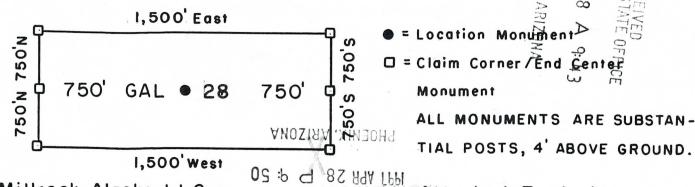
| NOTICE IS HEREBY GIVEN THAT MILLROCK ALASKA LLC, whose mailing address is 111 West |
|--|
| 16 th Avenue, Bristol Bay Building, 3 rd Floor, Anchorage, AK 99501, by its undersigned agent, makes this |
| location of the GAL lode mining claim, in the Unknown Mining District, Graham County, |
| Arizona. |
| The general course of the claim is from East to West, and said claim is located within |
| The general course of the claim is from East to West, and said claim is located within 773-7719E, 195, 5E, NWINE, quarter(s) of Section(s) 31, 6, Township 8S, Range 19E, |
| GSRB&M, Graham County, Arizona. |
| This claim is 1500 feet in length and 600 feet in width. |
| This Notice of Location is posted on the center line of the claim. |
| The claim runs from the location monument on which this notice is posted 750 feet in a E'ly |
| direction to the East end line and 7.50 feet in a W'ly direction to the West end line. The claim |
| boundaries are marked by six monuments, one at each corner and one at the center of each end line. The |
| location monument on which this notice is posted is situated within Section, Township 8S, |
| Range 19E, GSRB&M, Graham County, Arizona, and is approximately 5,700 feet North and |
| 2, 750 feet East from the SE corner of Section 1, Township 8S, Range 18E, GSRB&M, Pinal |
| County, Arizona. |
| The undersigned claims the ground as depicted on the map which is attached to a copy of this |
| Notice of Location filed in the office of the County Recorder, Graham County, Safford, Arizona. |
| The claim has been monumented in accordance with State and Federal law. Corner and location |
| monuments are substantial posts projecting at least four feet above the ground. |
| Located, dated, and posted on the ground this 215T day of _FEBRUARY, 2008. |
| OS :b 러 8건 병생 Lbbl Millrock Alaska LLC (Owner) |
| By(Agent) Minex Exploration |
| A STATE OF THE PARTY OF THE PAR |

| Jinch = 5600 | | 0 | 5000 | 0 | Mine | |
|--------------|------------|---------------|--------------|----------------|---|-------------|
| 2,000 | G | No. | 31:0 | No. | | 32 |
| | 36 | | 182. 182. | | | |
| 6,900'N | 3 N 5865× | Millionilli (| | | 1000 1000 1000 1000 1000 1000 1000 100 | 9 9 |
| | 0 78 | 23 | 24 | 61 | 6 | o // |
| 56Z 6,300 N | | 25 | 26 | 62 0 | | |
| 5.700 W | | 27 | 28 | 63 Prospect | 80 | -81 |
| 5,100'N | 2 | 29. | 1 30 | 64 | .82 | 183 |
| 4,500' N | | 37 | 32 | 65 | 184 | •85 |
| 3,900 N | 5 Spring 5 | 33 | 3 4 print | 66 • | 86 | 87 |
| 3,300 N | 7, 8 | 35 | 36 | 8M 4649 67 | • 88 | •89 |
| 2,700 N | 9 . 10 | 3 | 38.6 | 68 • | 90 | 91 |
| 2,100 N = | 11,12 | 39 | 40. | 69 | 92 | × • 93 |
| 1,500 N | 13. 14 | 410 | 42. | no. | 94 | 95 |

Graham County, AZ

All GAL Location Monuments are tied to the SE Corner of Section I, T 8 S-R 18 E, G & SRM, Pinal County, AZ.

All GAL Lode Claims are 600' x 1,500' except GAL 30, 1, 114 and 115, which are 300' x 1,500'.



Millrock Alaska LLC

III West 16th Avenue

Bristol Bay Building, 3rd Floor

Anchorage, AK 99501

Attached To And
Made A Part Of
GAL 28 Location Notice

Page 2 Of 2



Page 1 of 2
Requested By: XPLORE, LLC
Wendy John, Graham County Recorder
04-25-2008 09:14 AM Recording Fee \$13.00



ECEIVED Z STATE OFFICE 28 D <u>ب</u> t_u

ARIZONA NOTICE OF LOCATION (Lode Claim)

| NOTICE IS HEREBY GIVEN THAT MILLROCK ALASKA LLC, whose mailing address is 111 West |
|--|
| 16 th Avenue, Bristol Bay Building, 3 rd Floor, Anchorage, AK 99501, by its undersigned agent, makes this |
| location of the GAL lode mining claim, in the Unknown Mining District, Graham County, |
| Arizona. |
| The general course of the claim is from East to West, and said claim is located within, |
| ,, quarter(s) of Section(s), Township 8S, Range 19E, |
| GSRB&M, Graham County, Arizona. |
| This claim is 1500 feet in length and 600 feet in width. |
| This Notice of Location is posted on the center line of the claim. |
| The claim runs from the location monument on which this notice is posted 750 feet in a E'ly |
| direction to the East end line and 750 feet in a W'ly direction to the West end line. The claim |
| boundaries are marked by six monuments, one at each corner and one at the center of each end line. The |
| location monument on which this notice is posted is situated within Section, Township 8S, |
| Range 19E, GSRB&M, Graham County, Arizona, and is approximately 5,100 feet North and |
| feet East from the SE corner of Section 1, Township 8S, Range 18E, GSRB&M, Pinal |
| County, Arizona. |
| The undersigned claims the ground as depicted on the map which is attached to a copy of this |
| Notice of Location filed in the office of the County Recorder, Graham County, Safford, Arizona. |
| The claim has been monumented in accordance with State and Federal law. Corner and location |
| monuments are substantial posts projecting at least four feet above the ground. |
| Located, dated, and posted on the ground this |
| PHOENIX, ARIZONA |
| OS : 6 d 82 8dV Lbbl Millrock Alaska LLC (Owner) |
| THE TO VALUE OF THE PARTY OF TH |
| (Agent) By (Agent) |
| Minex Exploration |

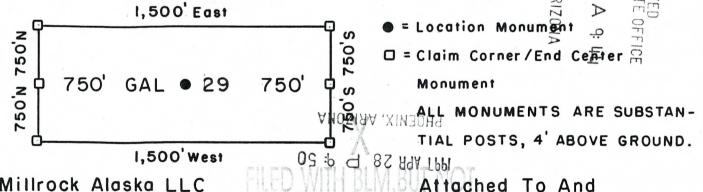
| inch = " | | i o | 5000 | G. 8. | Mine | |
|------------|------------|------|-----------|----------------|------|----------|
| 2,000 | GA | | 31:0 | r S | | 32 |
| | 36 | | N | | | |
| 6,900 N | 5845× | 23. | 24 | 61. | 2000 | 6 |
| 6,300 M | 0 6 | 25 • | 26 | 62 • | | |
| 5,700 N = | | 27 | 28 | 63 | 80 | 18. |
| 5.100' N | 2 | 29 | 30 | Prospect | .82 | 1/83 |
| 4,500 N | | 300 | \$2 | 65 | 084 | •85 |
| 3,900 0 | 5 Spring 6 | 33 | 34 Spring | 66 • | 86x | 87 |
| 3,300 N | 7. | 35 | 36 | 4648 67 | • 88 | .89 |
| 2,700 N | 1 9 4 10 | 37 | 38.6 | 68 | 90 | 9(|
| 2,100' N → | 111-112 | 39 | 40. | 69 | 50 | ax •93 |
| 1,500 N | 13. | 420 | 42. | to. | 94 | 95 |

Graham County, AZ

All GAL Location Monuments are tied to the SE Corner of Section I,

T. 8 S-R 18 E, G & SRM, Pinal County, AZ.

All GAL Lode Claims are 600' X 1,500' except GAL 80, 81, 114 and 115, which are 300' X 1,500'.



Millrock Alaska LLC
III West 16th Avenue

Bristol Bay Building, 3rd Floor

Anchorage, AK 99501

Made A Part Of GAL 29 Location Notice

Page 2 Of 2

2008-U3420
Pase 1 of 2
Requested By: XPLORE, LLC
Wendy John, Graham County Recorder
04-25-2008 09:14 AM Recording Fee \$13.00



ARIZONA NOTICE OF LOCATION (Lode Claim)

B.L.M. AZ STATE OFFICE

2008 APR 28 A 9: 44

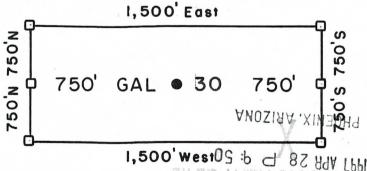
PHOEMIX. ARIZONA

| NOTICE IS HEREBY GIVEN THAT MILLROCK ALASKA LLC, whose mailing address is 111 West |
|---|
| 16 th Avenue, Bristol Bay Building, 3 rd Floor, Anchorage, AK 99501, by its undersigned agent, makes this |
| location of the GAL 30 lode mining claim, in the Unknown Mining District, Graham County |
| Arizona. |
| The general course of the claim is from East to West, and said claim is located within |
| ,, NwfNE, quarter(s) of Section(s), Township 8S, Range 19E, |
| GSRB&M, Graham County, Arizona. |
| This claim is 1500 feet in length and 600 feet in width. |
| This Notice of Location is posted on the center line of the claim. |
| The claim runs from the location monument on which this notice is posted 750 feet in a E'ly |
| direction to the East end line and 750 feet in a W'ly direction to the West end line. The claim |
| boundaries are marked by six monuments, one at each corner and one at the center of each end line. The |
| location monument on which this notice is posted is situated within Section, Township 8S, |
| Range 19E, GSRB&M, Graham County, Arizona, and is approximately 5/00 feet North and |
| Z, Z50 feet East from the SE corner of Section 1, Township 8S, Range 18E, GSRB&M, Pinal |
| County, Arizona. |
| The undersigned claims the ground as depicted on the map which is attached to a copy of this |
| Notice of Location filed in the office of the County Recorder, Graham County, Safford, Arizona. |
| The claim has been monumented in accordance with State and Federal law. Corner and location |
| monuments are substantial posts projecting at least four feet above the ground. |
| Located, dated, and posted on the ground thisZl 5T day of <u>FEBRVARソ</u> , 2008. |
| PHOENIX, ARIZONA |
| Millrock Alaska LLC (Owner) |
| 02 :P 9 82 89A FPPI |
| By(Agent) |
| Minex/Exploration |

| inch = 500 | JAN CONTRACTOR OF THE PROPERTY | io io | 5000 | 50. 10. | Mine | |
|-------------|--|-----------|-----------|----------------|-------|---------------|
| 2,000 | C TOTAL | No. | 31.9 | N L | | 32 |
| | 36 | | 31:0 | | | |
| | \$ \$ \$665× | Millering | | | 100 P | 6 ,000 |
| 6,900 N | 008 | 23 | 24 | 61- | W. | 6 |
| 56Z 6,300 N | | 27 | 26 | 62.6 | | |
| 5,700 N | | | | 63 Prospect | 80 | -81 |
| 5.100' N | 4 - 2 | 29 | 30 | 64. | .82 | 183 |
| 4,500'N | | 37 | 32 | 65 | •84 | • 85 |
| 3,900 N | 5 Francing 6 | 33 | 34 Spring | 66 • | 86. | 87 |
| 3,300 N | 7, 8 | 35. | 36 | 4649 67 | 88 | •89 |
| 2,700 N | 1-9-10 | 3 | 38.6 | 68 • | 90 | 9(|
| 5,100' N - | 10,10 | 39 | 404 | 69 • | 92 | 93 |
| 1,500' N | 13. 14 | 4 | 42. | no. | •94 | 95 |

Graham County, AZ

All GAL Location Monuments are tied to the SE Corner of Section I, T 8 S-R 18 E, G & SRM, Pinal County, AZ. All GAL Lode Claims are 600' X 1,500' except GAL \$80,381, 114 and 115, which are 300' x 1,500'.



Millrock Alaska LLC III West 16th Avenue Bristol Bay Building, 3rd Floor Anchorage, AK 99501

= Location Monument □ = Claim Corner/End Center

Monument

ALL MONUMENTS ARE SUBSTAN-TIAL POSTS, 4' ABOVE GROUND.

Attached To And Made A Part Of GAL 30 Location Notice Page 2 Of 2

C



2008-J3421 Page 1 of 2 Requested By: XPLORE, LLC

Wenda John, Graham Counta Recorder 04-25-2008 09:14 AM Recordina Fee \$13.00



ARIZONA NOTICE OF LOCATION (Lode Claim)

28 TATE OFF D <u>ب</u>

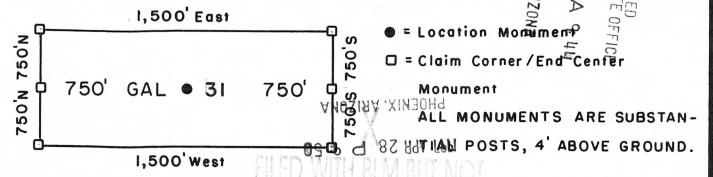
| NOTICE IS HEREBY GIVEN THAT MILLROCK ALASKA LLC, whose mailing address is 111 West |
|---|
| 16 th Avenue, Bristol Bay Building, 3 rd Floor, Anchorage, AK 99501, by its undersigned agent, makes this |
| location of the GAL lode mining claim, in the Unknown Mining District, Graham County |
| Arizona. |
| The general course of the claim is from East to West, and said claim is located within,,,, quarter(s) of Section(s), Township 8S, Range 19E |
| GSRB&M, Graham County, Arizona. |
| This claim is 1500 feet in length and 600 feet in width. |
| This Notice of Location is posted on the center line of the claim. |
| The claim runs from the location monument on which this notice is posted 750 feet in a E'l |
| direction to the East end line and 750 feet in a W'ly direction to the West end line. The claim |
| boundaries are marked by six monuments, one at each corner and one at the center of each end line. The |
| location monument on which this notice is posted is situated within Section 6 . Township 8S |
| Range 19E, GSRB&M, Graham County, Arizona, and is approximately 4,500 feet North and |
| 750 feet East from the SE corner of Section 1, Township 8S, Range 18E, GSRB&M, Pinal |
| County, Arizona. |
| The undersigned claims the ground as depicted on the map which is attached to a copy of this |
| Notice of Location filed in the office of the County Recorder, Graham County, Safford, Arizona. |
| The claim has been monumented in accordance with State and Federal law. Corner and location |
| monuments are substantial posts projecting at least four feet above the ground. |
| Located dated, and posted on the ground this day ofFEBRUARY_, 2008. |
| OS :b d 82 8dV Lbbl Millrock Alaska LLC (Owner) |
| By(Agent) |
| Minex Exploration |

| inch = 600 | | 0 | 5000 | n i | SRM | |
|------------|------------|------|-----------|---------------|-------|----------|
| 2,000 | GAND | | 31:8 | in the second | | 32 |
| | 36 | | | | | |
| 6,900' N | 5845× | 23. | 248 | 61 | 25.00 | 6 |
| 6,300 M | 000 | 25 • | 26 | 62 0 | | |
| 5,700 N | | 27 | 28 | 63 | 801 | 81 |
| 5.100' N | 2 | 29 | 30 | 64 • Prospect | .82 | 1/83 |
| 4,500 N | | 310 | \$2 | 65 | •84 | •85 |
| 3,900 N | 5 Spring 5 | 33 | 34 Spring | 66 • | 86. | 87 |
| 3,300 N | (R) | 35. | 36 | 4649 67 | 88, | •89 |
| 2,700 N | 1 9 . 10 | 37 | 38.6 | 68 | •90 | 9(|
| 2,100'N | 11-1-12 | 39 | 40. | 69 | 92 | 93 |
| 1,500 N | 13. 4 14 | 410 | 42. | 70 | 94 | 95 |

Graham County, AZ

All GAL Location Monuments are tied to the SE Corner of Section I, T 8 S-R 18 E, G & SRM, Pinal County, AZ.

All GAL Lode Claims are 600' x 1,500' except GAL 80 81,714 and 115, which are 300' x 1,500'.



Millrock Alaska LLC

III West 16th Avenue

Bristol Bay Building, 3rd Floor
Anchorage, AK 99501

Made A Part Of

OF GAL 31 Location Notice

Page 2 Of 2



2008-03422
Pase 1 of 2
Requested By: XPLORE, LLC
Wends John, Graham County Recorder
04-25-2008 09:14 AM Recordins Fee \$13.00



ARIZONA NOTICE OF LOCATION (Lode Claim)

B.L.M. AZ STATE OFFICE

2000 APR 28 A 9: 50

PHOENIX, ARIZONA

| NOTICE IS HEREBY GIVEN THAT MILLROCK ALASKA LLC, whose mailing address is 111 West |
|---|
| 16 th Avenue, Bristol Bay Building, 3 rd Floor, Anchorage, AK 99501, by its undersigned agent, makes this |
| location of the GAL lode mining claim, in the Unknown Mining District, Graham County |
| Arizona. |
| The general course of the claim is from East to West, and said claim is located within |
| , NwkNE quarter(s) of Section(s), Township 8S, Range 19E, |
| GSRB&M, Graham County, Arizona. |
| This claim is 1500 feet in length and 600 feet in width. |
| This Notice of Location is posted on the center line of the claim. |
| The claim runs from the location monument on which this notice is posted |
| direction to the East end line and 750 feet in a W'ly direction to the West end line. The claim |
| boundaries are marked by six monuments, one at each corner and one at the center of each end line. The |
| location monument on which this notice is posted is situated within Section, Township 8S, |
| Range 19E, GSRB&M, Graham County, Arizona, and is approximately 4500 feet North and |
| 2,250 feet East from the SE corner of Section 1, Township 8S, Range 18E, GSRB&M, Pinal |
| County, Arizona. |
| The undersigned claims the ground as depicted on the map which is attached to a copy of this |
| Notice of Location filed in the office of the County Recorder, Graham County, Safford, Arizona. |
| The claim has been monumented in accordance with State and Federal law. Corner and location |
| monuments are substantial posts projecting at least four feet above the ground. |
| Located, dated, and posted on the ground this 215T day of FEBRUARY 2008. |

Millrock Alaska LLC (Owner)

By _____(Agent)

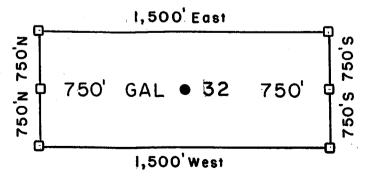
Minex/Exploration

| | SCALE | A LOLE | | | . G S | SHM | |
|-----------|-------------|--------------|---|---|-------|------------|----------|
| | inch = 3600 | | 0 | 5000 | 0 | Mine | |
| | 2,000 | | | 31:8 | | | 32 |
| 新黎 | | 36 | | 31 % | | | |
| | | 7 | | /////////////////////////////////////// | | | 5000 |
| | 6.900 N | 9 4 | | | 61 | | 6 |
| ×56Z | 6.300 N | | 25 | 26 | 62. | | |
| | 5.700 W-4 | | 27 | 28 | 63 | 80 | 183 |
| | 5 LQQ NI F | 2 | 29. | 30. | 64 | .82 | 783 |
| | 4,500 N | | | | 65 | 184 | 85 1 |
| | | 5 5 | | 3 A Spring | | | THE PERM |
| | | 5 + Second 6 | 110 110 110 110 110 110 110 110 110 110 | | 66 | 86 | 118/16 |
| 132 | 3,300 N | 7 | 135 | 36 | 45.67 | . 88 | •89 |
| | 2,700 N | 9.4.0 | | 38 6 | 68 | 90 | 9 15 |
| | 2,100 N | | 39 | 406 | 69 | 92 | 93 |
| | 1,500 N | 13. | 4 | 42. | 70 | 94 | 95 |

Graham County, AZ

All GAL Location Monuments are tied to the SE Corner of Section I, T. 8 S-R 18 E, G & SRM, Pinal County, AZ.

All GAL Lode Claims are 600' X 1,500' except GAL 80,81,114 and 115, which are 300' X 1,500'.



Millrock Alaska LLC III West 16th Avenue Bristol Bay Building, 3rd Floor Anchorage, AK 99501

- = Location Monument
- □ = Claim Corner/End Center

Monument

TIAL POSTS, 4 AB EVE GROUND.

Attached To And STATE OF STATE

(Agent)



| 1000 | 1000 | 1000 | 1000 | 1000 | 1000 | 1000 | 1000 | 1000 | 1000 | 1000 | 1000 | 1000 | 1000 | 1000 | 1000 | 1000 | 1000 | 1000 | 1000 | 1000 | 1000 | 1000 | 1000 | 1000 | 1000 | 1000 | 1000 | 1000 | 1000 | 1000 | 1000 | 1000 | 1000 | 1000 | 1000 | 1000 | 1000 | 1000 | 1000 | 1000 | 1000 | 1000 | 1000 | 1000 | 1000 | 1000 | 1000 | 1000 | 1000 | 1000 | 1000 | 1000 | 1000 | 1000 | 1000 | 1000 | 1000 | 1000 | 1000 | 1000 | 1000 | 1000 | 1000 | 1000 | 1000 | 1000 | 1000 | 1000 | 1000 | 1000 | 1000 | 1000 | 1000 | 1000 | 1000 | 1000 | 1000 | 1000 | 1000 | 1000 | 1000 | 1000 | 1000 | 1000 | 1000 | 1000 | 1000 | 1000 | 1000 | 1000 | 1000 | 1000 | 1000 | 1000 | 1000 | 1000 | 1000 | 1000 | 1000 | 1000 | 1000 | 1000 | 1000 | 1000 | 1000 | 1000 | 1000 | 1000 | 1000 | 1000 | 1000 | 1000 | 1000 | 1000 | 1000 | 1000 | 1000 | 1000 | 1000 | 1000 | 1000 | 1000 | 1000 | 1000 | 1000 | 1000 | 1000 | 1000 | 1000 | 1000 | 1000 | 1000 | 1000 | 1000 | 1000 | 1000 | 1000 | 1000 | 1000 | 1000 | 1000 | 1000 | 1000 | 1000 | 1000 | 1000 | 1000 | 1000 | 1000 | 1000 | 1000 | 1000 | 1000 | 1000 | 1000 | 1000 | 1000 | 1000 | 1000 | 1000 | 1000 | 1000 | 1000 | 1000 | 1000 | 1000 | 1000 | 1000 | 1000 | 1000 | 1000 | 1000 | 1000 | 1000 | 1000 | 1000 | 1000 | 1000 | 1000 | 1000 | 1000 | 1000 | 1000 | 1000 | 1000 | 1000 | 1000 | 1000 | 1000 | 1000 | 1000 | 1000 | 1000 | 1000 | 1000 | 1000 | 1000 | 1000 | 1000 | 1000 | 1000 | 1000 | 1000 | 1000 | 1000 | 1000 | 1000 | 1000 | 1000 | 1000 | 1000 | 1000 | 1000 | 1000 | 1000 | 1000 | 1000 | 1000 | 1000 | 1000 | 1000 | 1000 | 1000 | 1000 | 1000 | 1000 | 1000 | 1000 | 1000 | 1000 | 1000 | 1000 | 1000 | 1000 | 1000 | 1000 | 1000 | 1000 | 1000 | 1000 | 1000 | 1000 | 1000 | 1000 | 1000 | 1000 | 1000 | 1000 | 1000 | 1000 | 1000 | 1000 | 1000 | 1000 | 1000 | 1000 | 1000 | 1000 | 1000 | 1000 | 1000 | 1000 | 1000 | 1000 | 1000 | 1000 | 1000 | 1000 | 1000 | 1000 | 1000 | 1000 | 1000 | 1000 | 1000 | 1000 | 1000 | 1000 | 1000 | 1000 | 1000 | 1000 | 1000 | 1000 | 1000 | 1000 | 1000 | 1000 | 1000 | 1000 | 1000 |

2008-03423
Pase 1 of 2
Requested By: XPLORE, LLC
Wendy John, Graham County Recorder
04-25-2008 09:14 AM Recording Fee \$13.00

ARIZONA NOTICE OF LOCATION (Lode Claim)

2008 APR 28 A 9: 50
PHOENIX, ARIZONA

Minex Exploration

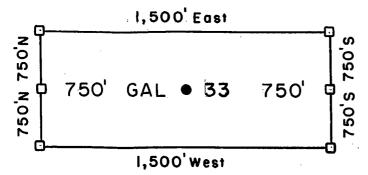
| SCALE | RIBE | Contral R | 19 E | Gu B | SRM | gs |
|-----------|---------------|-----------|-----------------|--------------|-----------|-------|
| inch | | 300 | \$000 VS | 0 | Mine | |
| 2,000 | 36 | | 31:8 | | | 3.2 |
| - 00e,a | \$865× | | 24 | 61-9 | | |
| 567 6 300 | 96 | 27 | 26 | 62 9 | | |
| 5-100 N | | 29 | 307 | Prospects 64 | • 80 THE | 181 T |
| 4,500 N | | | | 65 | •84 | ·85 8 |
| 3.900 N | 5 • Specing 6 | | 36 | 66 • | 88 | 89 |
| 2708 N | 1 9 40 | | 38.6 | 68 | 190 | 9 5 |
| 1,500 N | 13. 4 14 | 39 | 42. | 69 | 92 | 93 |
| | | | | | A THE ARM | |

GAL 23-137 Lode Claims - Located February 21,2008

Graham County, AZ

All GAL Location Monuments are tied to the SE Corner of Section I, T. 8 S-R 18 E, G & SRM, Pinal County, AZ.

All GAL Lode Claims are 600' X 1,500' except GAL 80, 81, 114 and 115, which are 300' X 1,500'.



Millrock Alaska LLC III West 16th Avenue Bristol Bay Building, 3rd Floor Anchorage, AK 99501 ■ = Location Monument 28 | STATE OF FIGURE OF

Attached To And Made A Part Of GAL 33 Location Notice Page 2 Of 2



2008-03424

Page 1 of 2

Requested By: XPLORE, LLC

Wends John, Graham Counts Recorder 04-25-2008 09:14 AM Recordins Fee \$13.00



ZIOR APR 28 A 9: 53
PHOENIX, ARIZONA

ARIZONA NOTICE OF LOCATION (Lode Claim)

NOTICE IS HEREBY GIVEN THAT MILLROCK ALASKA LLC, whose mailing address is 111 West

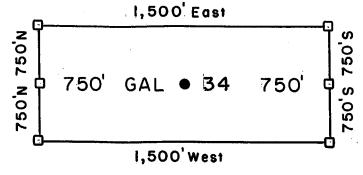
| 16 th Avenue, Bristol Bay Building, 3 rd Floor, Anchorage, AK 99501, by its undersigned agent, makes this |
|---|
| location of the GAL lode mining claim, in the Unknown Mining District, Graham County, |
| Arizona. |
| The general course of the claim is from East to West, and said claim is located within, |
| , Nw INF, quarter(s) of Section(s), Township 8S, Range 19E, |
| GSRB&M, Graham County, Arizona. |
| This claim is 1500 feet in length and 600 feet in width. |
| This Notice of Location is posted on the center line of the claim. |
| The claim runs from the location monument on which this notice is posted 750 feet in a E'ly |
| direction to the East end line and 750 feet in a W'ly direction to the West end line. The claim |
| boundaries are marked by six monuments, one at each corner and one at the center of each end line. The |
| location monument on which this notice is posted is situated within Section, Township 8S, |
| Range 19E, GSRB&M, Graham County, Arizona, and is approximately 3,900 feet North and 2,250 feet East from the SE corner of Section 1, Township 8S, Range 18E, GSRB&M, Pinal |
| County, Arizona. |
| The undersigned claims the ground as depicted on the map which is attached to a copy of this |
| Notice of Location filed in the office of the County Recorder, Graham County, Safford, Arizona. |
| The claim has been monumented in accordance with State and Federal law. Corner and location |
| monuments are substantial posts projecting at least four feet above the ground. |
| Located, dated, and posted on the ground this |
| Millrock Alaska LLC (Owner) |
| |
| By(Agent) |
| Miglex Exploration |

| SCALE | F 8 E | Contai Pi | 19 F | | SAM | 98 |
|------------|---------------------|-----------|------------|---|------|------|
| inch | | 200 | 5000 | | Mine | |
| 2,000 | | | 318 | | | 32 |
| | 36 | | 31.0 | | | |
| 6,900 | 000 | | 24 | 61 | 250 | 6.00 |
| 6,300 M | 9 9 | P5 | 26 | 62 | | |
| 5 700 M | | 27 | 28 | 63 Prospects | 80 1 | 81 |
| 5,00 N | | | 30 | 64 | -82 | 283 |
| 3.900 | 5 5 Spring S | | Sections 1 | 66 | 86 | 85 8 |
| 3300 N | T) | 5 | 7772 W | *************************************** | 88 | 39 |
| 2,700 N | 1 9 0 | | 38,6 | 68(4 | 90 | 9 5 |
| 77 2 100 N | 11/1/2 | 39 | 406 | 69 | 93 | 93 |
| 1,500 N | 13. | | 42 | 10 | 94 | • 95 |

Graham County, AZ

All GAL Location Monuments are tied to the SE Corner of Section I, T.8 S-R I8 E, G & SRM, Pinal County, AZ.

All GAL Lode Claims are 600' X 1,500' except GAL 8, 8, 1, 3 and 115, which are 300' X 1,500'.



Millrock Alaska LLC
III West 16th Avenue
Bristol Bay Building, 3rd Floor
Anchorage, AK 99501

- = Location Monument
- □ = Claim Corner/End Center

Monument

ALL MONUMENTS ARE SUBSTAN-TIAL POSTS, 4' ABOVE GROUND.

Attached To And Made A Part Of GAL 34 Location Notice Page 2 Of 2



2008-03425

Pase 1 of 2
Pase 1 of 2
Requested By: XPLORE, LLC
Wendy John, Graham County Recorder
04-25-2008 09:14 AM Recording Fee \$13.00

ARIZONA NOTICE OF LOCATION (Lode Claim)

B.L.M. AZ STATE OFFICE

2000 APR 28 A 9: 53

PHOENIX, ARIZONA

Millrock Alaska LLC (Owner

By _____(Agent)

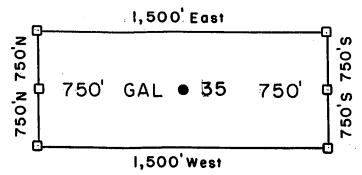
Mine Exploration

| SCALE | 7 18 E | Conta | 349 | . G. 8 | SRM | engs) |
|---------|----------|-------|---------|--------|----------|----------------|
| inch = | | | 5000 00 | 120 | Mine | |
| 2,000 | | | 31:8 | | | 32 |
| | 36 | | | | | |
| 8,900 N | 70 0 | | 248 | 61 | 0 | 10000 10000 |
| 6,300 N | 0 8 | 25 | 26 | 624 | | |
| 5.700 W | | 21 | 28 | 63 | • 80 T | |
| 5-100 N | 112 | 29 | 300 | 64 • | 82 | 1283 1283 |
| 4,500 N | 3,0 | | 32 | 65 | 184 | *85 |
| 3,900 0 | 5 Spring | 33 | 34 600 | 66 | 86 | 1187 |
| 3.300 N | 7, | 35 | 36 | 1649 6 | 88 | •89 |
| 2,799 N | 9,40 | 1200 | 38.6 | 68 | 90 | 9(|
| 2100 N | 10,12 | 39 | 400 | 69 | 92 | × 193 |
| 1,500 N | 13. 4 14 | 41. | 420 | ao. | (6.94 | 95 |

Graham County, AZ

All GAL Location Monuments are tied to the SE Corner of Section I, IT 8 S-R 18 E, G & SRM, Pinal County, AZ.

All GAL Lode Claims are 600' X 1,500' except GAL \$0,\$1,\$14 and \$15, which are 300' X 1,500'.



Millrock Alaska LLC III West 16th Avenue Bristol Bay Building, 3rd Floor Anchorage, AK 99501 ● = Location Monument > AFE

Monument

ALL MONUMENTS ARE SUBSTAN-TIAL POSTS, 4' ABOVE GROUND.

Attached To And Made A Part Of GAL 35 Location Notice Page 2 Of 2

2002-03426

Page 1 of 2



Requested By: XPLORE, LLC Wendy John, Graham County Recorder 04-25-2008 09:14 AM Recording Fee \$13.00

ARIZONA NOTICE OF LOCATION (Lode Claim)

CT

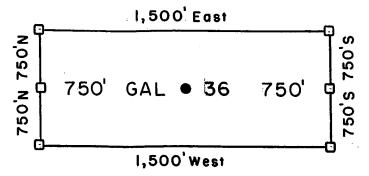
| NOTICE IS REREBY GIVEN THAT MILLROCK ALASKA LLC, whose mailing address is 111 West |
|---|
| 16 th Avenue, Bristol Bay Building, 3 rd Floor, Anchorage, AK 99501, by its undersigned agent, makes this |
| location of the GAL lode mining claim, in the Unknown Mining District, Graham County |
| Arizona. |
| The general course of the claim is from East to West, and said claim is located within |
| , Nw INF, quarter(s) of Section(s) 5 , Township 8S, Range 19E |
| GSRB&M, Graham County, Arizona. |
| This claim is 1500 feet in length and 600 feet in width. |
| This Notice of Location is posted on the center line of the claim. |
| The claim runs from the location monument on which this notice is posted 750 feet in a E'l |
| direction to the East end line and 750 feet in a W'ly direction to the West end line. The claim |
| boundaries are marked by six monuments, one at each corner and one at the center of each end line. The |
| location monument on which this notice is posted is situated within Section |
| Range 19E, GSRB&M, Graham County, Arizona, and is approximately 3,300 feet North and |
| Z, Z50 feet East from the SE corner of Section 1, Township 8S, Range 18E, GSRB&M, Pinal |
| County, Arizona. |
| The undersigned claims the ground as depicted on the map which is attached to a copy of this |
| Notice of Location filed in the office of the County Recorder, Graham County, Safford, Arizona. |
| The claim has been monumented in accordance with State and Federal law. Corner and location |
| monuments are substantial posts projecting at least four feet above the ground. |
| Located, dated, and posted on the ground this 215T day of FEBRUARY, 2008. |
| |
| Millrock Alaska LLC (Owner) |
| |
| By(Agent) |
| Minex Exploration |
| |

| SCALE | RIBE | Contai | 7 19 E | 6.8 | SRM | ings |
|---------------------|--------------|--------|-----------|--------------|-------|---------------|
| inch | | | 5000 | 9 | Mine | |
| 2,000 | 36 | | 31:5 | | | 32 |
| | | 50 | R | | | 5000 |
| 6,900 N | 000 | | 24 | 61-9 | 6 | 6 5000 |
| 55EZ 6,300 M | | 27 | 26 | .62.0 | | |
| 5-700 | William Hall | | | 63 Prospe | 80 | 81 |
| 5,100 N | | 29 | 300 | 65 | .82 | 83 |
| 3,900 N | 5 | 33 | 3 4 Sprin | 66 | 86 | 85 |
| 3300 N | | 35 | 36 | | 88 | .89 |
| 2,798 N | 1 9 0 0 | | 38.6 | 68 | 90 | 9(|
| 3 100 N | | 39 | 40. | 69 | 92 | ex •93 |
| 1,500 N | 13.4 | 4(| 422 | 70 | (5)94 | 95 |

Graham County, AZ

All GAL Location Monuments are tied to the SE Corner of Section I, T. 8 S-R 18 E, G & SRM, Pinal County, AZ.

All GAL Lode Claims are 600' X 1,500' except GAL 80,81,114 and L15, which are 300' X 1,500'.



Millrock Alaska LLC III West 16th Avenue Bristol Bay Building, 3rd Floor Anchorage, AK 99501 ■ = Location Monument STATE

CENTER

CENTER

Monument STATE

MONUMENTS ARE SUBSTAN
TIAL POSTS, 4' ABOVE GROUND.

Attached To And Made A Part Of GAL 36 Location Notice Page 2 Of 2

| 100 | 100 | 100 | 100 | 100 | 100 | 100 | 100 | 100 | 100 | 100 | 100 | 100 | 100 | 100 | 100 | 100 | 100 | 100 | 100 | 100 | 100 | 100 | 100 | 100 | 100 | 100 | 100 | 100 | 100 | 100 | 100 | 100 | 100 | 100 | 100 | 100 | 100 | 100 | 100 | 100 | 100 | 100 | 100 | 100 | 100 | 100 | 100 | 100 | 100 | 100 | 100 | 100 | 100 | 100 | 100 | 100 | 100 | 100 | 100 | 100 | 100 | 100 | 100 | 100 | 100 | 100 | 100 | 100 | 100 | 100 | 100 | 100 | 100 | 100 | 100 | 100 | 100 | 100 | 100 | 100 | 100 | 100 | 100 | 100 | 100 | 100 | 100 | 100 | 100 | 100 | 100 | 100 | 100 | 100 | 100 | 100 | 100 | 100 | 100 | 100 | 100 | 100 | 100 | 100 | 100 | 100 | 100 | 100 | 100 | 100 | 100 | 100 | 100 | 100 | 100 | 100 | 100 | 100 | 100 | 100 | 100 | 100 | 100 | 100 | 100 | 100 | 100 | 100 | 100 | 100 | 100 | 100 | 100 | 100 | 100 | 100 | 100 | 100 | 100 | 100 | 100 | 100 | 100 | 100 | 100 | 100 | 100 | 100 | 100 | 100 | 100 | 100 | 100 | 100 | 100 | 100 | 100 | 100 | 100 | 100 | 100 | 100 | 100 | 100 | 100 | 100 | 100 | 100 | 100 | 100 | 100 | 100 | 100 | 100 | 100 | 100 | 100 | 100 | 100 | 100 | 100 | 100 | 100 | 100 | 100 | 100 | 100 | 100 | 100 | 100 | 100 | 100 | 100 | 100 | 100 | 100 | 100 | 100 | 100 | 100 | 100 | 100 | 100 | 100 | 100 | 100 | 100 | 100 | 100 | 100 | 100 | 100 | 100 | 100 | 100 | 100 | 100 | 100 | 100 | 100 | 100 | 100 | 100 | 100 | 100 | 100 | 100 | 100 | 100 | 100 | 100 | 100 | 100 | 100 | 100 | 100 | 100 | 100 | 100 | 100 | 100 | 100 | 100 | 100 | 100 | 100 | 100 | 100 | 100 | 100 | 100 | 100 | 100 | 100 | 100 | 100 | 100 | 100 | 100 | 100 | 100 | 100 | 100 | 100 | 100 | 100 | 100 | 100 | 100 | 100 | 100 | 100 | 100 | 100 | 100 | 100 | 100 | 100 | 100 | 100 | 100 | 100 | 100 | 100 | 100 | 100 | 100 | 100 | 100 | 100 | 100 | 100 | 100 | 100 | 100 | 100 | 100 | 100 | 100 | 100 | 100 | 100 | 100 | 100 | 100 | 100 | 100 | 100 | 100 | 100 | 100 | 100 | 100 | 100 | 100 | 100 | 100 | 100 | 100 | 100 | 100 | 100 | 100 | 100 | 100 | 100 | 100 | 100 | 100 | 100 | 100 | 100 | 100 | 100 | 100 | 100 | 100 | 100 | 100 | 100

2008-03427
Pase 1 of 2
Requested By: XPLORE, LLC
Wendy John, Graham County Recorder
04-25-2008 09:14 AM Recording Fee \$13.00



2000 APR 28 A 9:53
PHOENIX, ARIZONA

ARIZONA NOTICE OF LOCATION (Lode Claim)

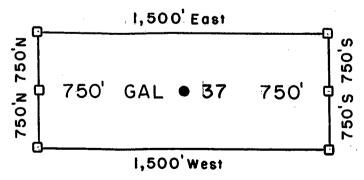
| NOTICE IS HEREBY GIVEN THAT MILLROCK ALASKA LLC, whose mailing address is 111 West |
|---|
| 16 th Avenue, Bristol Bay Building, 3 rd Floor, Anchorage, AK 99501, by its undersigned agent, makes this |
| location of the GAL 37 lode mining claim, in the Unknown Mining District, Graham County |
| Arizona. |
| The general course of the claim is from East to West, and said claim is located within |
| ,, Nw \$5w, quarter(s) of Section(s), Township 8S, Range 19E |
| GSRB&M, Graham County, Arizona. |
| This claim is 1500 feet in length and 600 feet in width. |
| This Notice of Location is posted on the center line of the claim. |
| The claim runs from the location monument on which this notice is posted 750 feet in a E'l |
| direction to the East end line and 750 feet in a W'ly direction to the West end line. The claim |
| boundaries are marked by six monuments, one at each corner and one at the center of each end line. The |
| location monument on which this notice is posted is situated within Section, Township 8S, |
| Range 19E, GSRB&M, Graham County, Arizona, and is approximately 2,700 feet North and |
| 750 feet East from the SE corner of Section 1, Township 8S, Range 18E, GSRB&M, Pinal |
| County, Arizona. |
| The undersigned claims the ground as depicted on the map which is attached to a copy of this |
| Notice of Location filed in the office of the County Recorder, Graham County, Safford, Arizona. |
| The claim has been monumented in accordance with State and Federal law. Corner and location |
| monuments are substantial posts projecting at least four feet above the ground. |
| Located, dated, and posted on the ground this 2 15T day of FEBRUARY, 2008. |
| |
| Millrock Alaska LLC (Owner) |
| |
| By(Agent) |
| Miney Exploration / |

| | STOALE | | R/18 | | Torral R | 19 É | | SRM | engs | 80 |
|-------|----------|--------|--------------|----------|----------|--|---------------|--------|---|------------|
| | l inch | - Sego | | | .0 | \$000 V | | Mine | | P |
| | 2,000 | | | | | 31:0 | | | 32 W | |
| | | | 36 | | | Lai | | | 71/7/////////////////////////////////// | |
| 劉宸 | 6,900' N | | 9 | 6 | | 24 | 61 | | 6 5000 | |
| ×56Z) | 6.300 N | | | | 27 | 26 | 62 • 63 | | | S |
| | 5.700 N | | | | 29 | 30. | Prospect 64 | 82 | 783 1/83 | |
| | 4,500 N | | | | | 132 | 65 | . 84 | 85 | .//// 8 |
| | 3,900 N | | 0000 | Spring 6 | 33 | 3 A Spring | 66 • | 986 | 18/18 | |
| | 3,300 N | | | • | 35 | 36 | 15 6 7 | 88. | •89 | |
| | 2,700 N | | 9 | | 338 77 | 3866 | 68(1) | 90 | 9(|) |
| ard . | 2,100 N | | 13. | •) 2 | 39 | 42. | 69 | 92 | 93 | 1/// |
| | | | The state of | | | THE STATE OF THE S | | A WEST | bhata) | HH |

Graham County, AZ

All GAL Location Monuments are tied to the SE Corner of Section I, I.8 S-R 18 E, G & SRM, Pinal County, AZ.

All GAL Lode Claims are 600' X 1,500' except GAL 80,81,114 and L15, which are 300' X 1,500'.



Millrock Alaska LLC III West 16th Avenue Bristol Bay Building, 3rd Floor Anchorage, AK 99501

> Attached To And Made A Part Of GAL 37 Location Notice Page 2 Of 2

2008-03428
Pase 1 of 2
Requested Bs: XPLORE, LLC
Wends John, Graham Counts Recorder
04-25-2008 09:14 AM Recordins Fee \$13.00



ARIZONA NOTICE OF LOCATION (Lode Claim)

B.L.M. AZ STATE OFFICE

2003 APR 28 A 9: 54

PHOENIX, ARIZONA

| NOTICE IS HEREBY GIVEN THAT MILLROCK ALASKA LLC, whose mailing address is 111 West |
|---|
| 16 th Avenue, Bristol Bay Building, 3 rd Floor, Anchorage, AK 99501, by its undersigned agent, makes this |
| location of the GAL 38 lode mining claim, in the Unknown Mining District, Graham County, |
| Arizona. |
| The general course of the claim is from East to West, and said claim is located within |
| ,, <u>Swise</u> , quarter(s) of Section(s) <u>6</u> , Township 8S, Range 19E, |
| GSRB&M, Graham County, Arizona. |
| This claim is 1500 feet in length and 600 feet in width. |
| This Notice of Location is posted on the center line of the claim. |
| The claim runs from the location monument on which this notice is posted 750 feet in a E'ly |
| direction to the East end line and feet in a W'ly direction to the West end line. The claim |
| boundaries are marked by six monuments, one at each corner and one at the center of each end line. The |
| location monument on which this notice is posted is situated within Section, Township 8S, |
| Range 19E, GSRB&M, Graham County, Arizona, and is approximately <u>Z,700</u> feet North and |
| ZZ50 feet East from the SE corner of Section 1, Township 8S, Range 18E, GSRB&M, Pinal |
| County, Arizona. |
| The undersigned claims the ground as depicted on the map which is attached to a copy of this |
| Notice of Location filed in the office of the County Recorder, Graham County, Safford, Arizona. |
| The claim has been monumented in accordance with State and Federal law. Corner and location |
| monuments are substantial posts projecting at least four feet above the ground. |
| Located, dated, and posted on the ground this 215T day of FEBRUARY, 2008. |
| Millrock Alaska LLC (Owner) |
| |

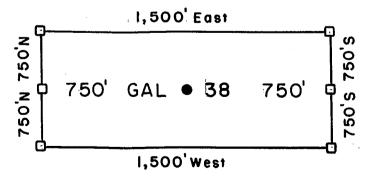
By ______(Agent)
Minex Exploration

| SCALE | TIBE | | は多様 | Ow Br | SRM | |
|-------------|------------|--------|--------------|-------|-------|-------------|
| inch = 3600 | | n n | 5000 | 0 | Mine | |
| 2,000 | CONTRACTOR | | 31.8 | | | 32 |
| | 36 | | | | | |
| | | | Lair Control | | | 55000 |
| 6,900 N | 00 | | 24 | 61 | 09.00 | 6 |
| 6,300 M | |)/25 • | 26 | 62 | | |
| 5.700 W | | 27 | 28 | 63 | 801 | 118 |
| 5-100 N 7- | 2 | 29 | 300 | 64 | .82 | 1283 |
| 4,500 N | | | 32 | 65 | 184 | 85 |
| M. Goe. E. | 5 Spring 6 | 33 | 3 4 Sprin | 66 | 86 | 87 |
| 3,300 N | | 350 | 36 | | 88. | •89 |
| 2,700 N | 9,44,10 | 137 | 38,6 | 647 | 90 | 9(|
| \$100 N | | 39 | | 69 | 92 | × • 93 |
| 1,500 N | 13. | 41 | 42 | ao f | 94 | 95 |

Graham County, AZ

All GAL Location Monuments are tied to the SE Corner of Section 1, I 8 S-R 18 E, G & SRM, Pinal County, AZ.

All GAL Lode Claims are 600' X 1,500' except GAL 80,81,114 and 115, which are 300' X 1,500'.



Millrock Alaska LLC III West 16th Avenue Bristol Bay Building, 3rd Floor Anchorage, AK 99501 ■ = Location Monument 28 STATE OF STAT

Attached To And Made A Part Of GAL 38 Location Notice Page 2 Of 2



2003-03429 Page 1 of 2

Requested By: XPLORE, LLC Wendy John, Graham County Recorder 04-25-2008 09:14 AM Recording Fee \$13.00

ARIZONA NOTICE OF LOCATION (Lode Claim)

NOTICE IS HEREBY GIVEN THAT MILLROCK ALASKA LLC, whose mailing address is 111 West

| 16 th Avenue, Bristol Bay Building, 3 rd Floor, Anchorage, AK 99501, by its undersigned agent, makes this |
|---|
| location of the GAL lode mining claim, in the Unknown Mining District, Graham County |
| Arizona. |
| The general course of the claim is from East to West, and said claim is located within |
| ,,,, quarter(s) of Section(s), Township 8S, Range 19E, |
| GSRB&M, Graham County, Arizona. |
| This claim is 1500 feet in length and 600 feet in width. |
| This Notice of Location is posted on the center line of the claim. |
| The claim runs from the location monument on which this notice is posted 750 feet in a E'ly |
| direction to the East end line and 750 feet in a W'ly direction to the West end line. The claim |
| boundaries are marked by six monuments, one at each corner and one at the center of each end line. The |
| location monument on which this notice is posted is situated within Section, Township 8S, |
| Range 19E, GSRB&M, Graham County, Arizona, and is approximately Z/OO feet North and |
| feet East from the SE corner of Section 1, Township 8S, Range 18E, GSRB&M, Pinal |
| County, Arizona. |
| The undersigned claims the ground as depicted on the map which is attached to a copy of this |
| Notice of Location filed in the office of the County Recorder, Graham County, Safford, Arizona. |
| The claim has been monumented in accordance with State and Federal law. Corner and location |
| monuments are substantial posts projecting at least four fact about the annual |

monuments are substantial posts projecting at least four feet above the ground.

Located, dated, and posted on the ground this ___ 215T day of FEBRUARY, 2008.

Millrock Alaska LLC (Owner)

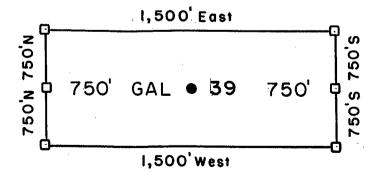
By (Agent) Minex Exploration

| SCALE | RIBE | Conta | 19£ | G B | SRM | |
|----------|-------------|-------|--------------|----------|------|------------|
| inch | | | 5000 | ST ST | | 70 |
| 2,000 | 36 | | 31:8 | | | 32 |
| | 168 | | lai- | | | 5000 |
| 6,900 N | 600 | 25 | 26 | 62.0 | | 6 |
| 5-700 0 | | 27 | 28 | 63 | 801 | 813 |
| 5,100 N | 1 2 | 29 | 30 | Prospect | .82 | 1/83 |
| 4,500 N | | | 32 | 65 | 184 | 85 |
| 3,900 11 | 5 Specing 6 | 33 | 3 4 Sprin | 66 | 86 | 8/1 |
| 3360 N | 7 | 35 | 36 | 67 | •88. | •89 |
| 2700 | 9 1 9 10 | 12000 | 3866 2000 | 6.4 | 90 | 9(|
| 1,500 N | 13. | 39 | 40. | 70 | 92 | 95 |

Graham County, AZ

All GAL Location Monuments are tied to the SE Corner of Section 1, T. 8 S-R 18 E, G & SRM, Pinal County, AZ.

All GAL Lode Claims are 600' X 1,500' except GAL \$0,\$1,\$14 and 115, which are 300' x 1,500'.



Millrock Alaska LLC III West 16th Avenue Bristol Bay Building, 3rd Floor Anchorage, AK 99501

- = Location Monument
- □ = Claim Corner/End Center

Monument

ALL MONUMENTS ARE SUBSTAN-TIAL POSTS, 4' ABOVE GROUND.

Attached To And Made A Part Of GAL 39 Location Notice Page 2 Of 2

2008-03430 Page 1 of 2

Requested By: XPLORE, LLC Wendy John, Graham County Recorder 04-25-2008 09:14 AM Recording Fee \$13.00



ARIZONA NOTICE OF LOCATION (Lode Claim)

BILM AZ STATE OFFICE

2008 APR 28 A 9: 54

PHOENIX, ARIZONA

| NOTICE IS HEREBY GIVEN THAT MILLROCK ALASKA LLC, whose mailing address is 111 West |
|---|
| 16 th Avenue, Bristol Bay Building, 3 rd Floor, Anchorage, AK 99501, by its undersigned agent, makes this |
| location of the GAL lode mining claim, in the Unknown Mining District, Graham County |
| Arizona. |
| The general course of the claim is from East to West, and said claim is located within |
| , <u>Sw\$5E</u> , quarter(s) of Section(s) <u>S</u> , Township 8S, Range 19E, |
| GSRB&M, Graham County, Arizona. |
| This claim is 1500 feet in length and 600 feet in width. |
| This Notice of Location is posted on the center line of the claim. |
| The claim runs from the location monument on which this notice is posted 750 feet in a E'ly |
| direction to the East end line and 750 feet in a W'ly direction to the West end line. The claim |
| boundaries are marked by six monuments, one at each corner and one at the center of each end line. The |
| location monument on which this notice is posted is situated within Section, Township 8S, |
| Range 19E, GSRB&M, Graham County, Arizona, and is approximately 2,/00 feet North and |
| Z, Z 50 feet East from the SE corner of Section 1, Township 8S, Range 18E, GSRB&M, Pinal |
| County, Arizona. |
| The undersigned claims the ground as depicted on the map which is attached to a copy of this |
| Notice of Location filed in the office of the County Recorder, Graham County, Safford, Arizona. |
| The claim has been monumented in accordance with State and Federal law. Corner and location |
| monuments are substantial posts projecting at least four feet above the ground. |
| Located, dated, and posted on the ground this 215T day of FEBRUARY, 2008. |
| , |

Millrock Alaska LLC (Owner)

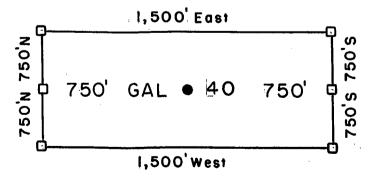
By ______(Agent)
Minex Exploration

| SCALE | K 18 E | | | | SRM | |
|----------|----------------------|----------|----------|--|------|------------|
| inch | | i i | 5000 T W | 0000 | Mine | |
| 2,000 | | | 31:8 | | | 32 |
| | 36 | | | | | |
| | | | | | | 10,000 |
| 6,900 N | 9 4 | | 3 | 61 | | 6 |
| 6,300 N | | V/25 •// | 26 | .62 | | |
| 5,700 W | | 27 | 28 | 63 | 801 | 18 |
| 5,100' N | 2 | 29. | 30, | 64 | .82 | 1/83 |
| 4,500'N | | | 32 | 65 | 184 | 85 |
| Wool, | 5 5 Spring 6 | 33 | 34. | 66 | 86 | |
| 3300 N | | 35 | 36 | 6 | 88, | 89 |
| 2,700 N | 9,440 | | 38.6 | 68 | 90 | 9 5 |
| 2 too N | | 33 | 40 | 69 | 92 | × 493 |
| 1,500 N | | 400 | 420 | (# CO) (| (4) | 95 |

Graham County, AZ

All GAL Location Monuments are tied to the SE Corner of Section I, T. 8 S-R 18 E, G & SRM, Pinal County, AZ.

All GAL Lode Claims are 600' X 1,500' except GAL FO, 1,14 and L15, which are 300' X 1,500'.



Millrock Alaska LLC
III West 16th Avenue
Bristol Bay Building, 3rd Floor
Anchorage, AK 99501

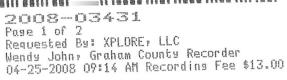
● = Location Monument → Composition

■ = Claim Corner/End Cemter

Monument

ALL MONUMENTS ARE SUBSTAN-TIAL POSTS, 4' ABOVE GROUND.

Attached To And
Made A Part Of
GAL 40 Location Notice
Page 2 Of 2





÷ò 5

ARIZONA NOTICE OF LOCATION (Lode Claim)

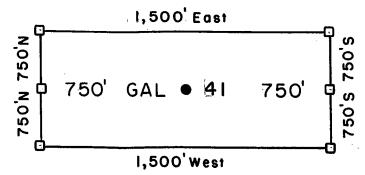
| SCALE | RISE | Central | 7194 | 6.8 | SRM | mgs |
|----------|-----------|---------|-----------|--------|-------|------------|
| inch | | N NO | 5000 | 9 | Mine | |
| 2,000 | 36 | | 31:0 | | | 32 |
| | | | To a | | | |
| E.POO N | 98 | | 28 | 161 | | 65000 |
| 6,300 N | 9 8 | 25 • | 26 | 629 | | Ö |
| 5.700 W | 97 | 27 | 28 | 63 | 80 | 18. |
| 5-100' N | 2 | 29. | 300 | 64 | -82 | 1/83 |
| 4,500 N | | | 92 | 65 | 184 | 85 |
| 3,9000 | 5 Specing | | 34 6 prin | 66 | •86 | |
| 3,360 N | 7, 8 | | 36 | 160,67 | 88 | 99 |
| 2,700 N | 1 9 1 0 | 337 771 | 38.6 | 6:1 | 90 | 9 5 |
| , 100 M | 2 | 39 | 400 | 69 | 92 | ex 93 |
| 1,500 N | 134 | 4(1) | 422 | 120 | (1.94 | 95 |

GAL 23-137 Lode Claims - Located February 21,2008

Graham County, AZ

All GAL Location Monuments are tied to the SE Corner of Section I, T 8 S-R 18 E, G & SRM, Pinal County, AZ.

All GAL Lode Claims are 600' X 1,500' except GAL 80, 81, 44 and 115, which are 300' X 1,500'.



Millrock Alaska LLC III West 16th Avenue Bristol Bay Building, 3rd Floor Anchorage, AK 99501

> Attached To And Made A Part Of GAL 41 Location Notice Page 2 Of 2

Pase 1 of 2
Requested Bu: XPLORE, LLC
Wenda John, Graham County Recorder
04-25-2008 09:14 AM Recording Fee \$13.00



RECEIVED
RECEIVE
RECEIVED
RECEIVED
RECEIVED
RECEIVE
RECE

ARIZONA NOTICE OF LOCATION (Lode Claim)

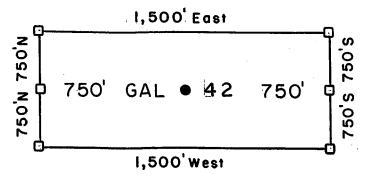
| NOTICE IS HEREBY GIVEN THAT MILLROCK ALASKA LLC, whose mailing address is 111 West |
|---|
| 16 th Avenue, Bristol Bay Building, 3 rd Floor, Anchorage, AK 99501, by its undersigned agent, makes this |
| location of the GAL lode mining claim, in the Unknown Mining District, Graham County, |
| Arizona. |
| The general course of the claim is from East to West, and said claim is located within, |
| , 5w 45E, quarter(s) of Section(s), Township 8S, Range 19E, |
| GSRB&M, Graham County, Arizona. |
| This claim is 1500 feet in length and 600 feet in width. |
| This Notice of Location is posted on the center line of the claim. |
| The claim runs from the location monument on which this notice is posted 750 feet in a E'ly |
| direction to the East end line and 750 feet in a W'ly direction to the West end line. The claim |
| boundaries are marked by six monuments, one at each corner and one at the center of each end line. The |
| location monument on which this notice is posted is situated within Section, Township 8S, |
| Range 19E, GSRB&M, Graham County, Arizona, and is approximately 1500 feet North and |
| 2,250 feet East from the SE corner of Section 1, Township 8S, Range 18E, GSRB&M, Pinal |
| County, Arizona. |
| The undersigned claims the ground as depicted on the map which is attached to a copy of this |
| Notice of Location filed in the office of the County Recorder, Graham County, Safford, Arizona. |
| The claim has been monumented in accordance with State and Federal law. Corner and location |
| monuments are substantial posts projecting at least four feet above the ground. |
| Located, dated, and posted on the ground this 215T day of FEBRUARY, 2008. |
| |
| Millrock Alaska LLC (Owner) |
| // /</td |
| By(Agent) |
| Minex Exploration |

| | SCALE | R 18 | | Contral | 19 £ | 6 B | SRM | ngs | 000 |
|-----------|----------|------|----------|------------|-------------|------------|-------|---------------|-------------------|
| | inch = | | | 0 | 5000 | 0 | Mine | | |
| | 2,000 | | | | 31: | | M. S. | 32 | |
| 新版 | | 36 | | | 31:0 | | | | |
| | 6,900 N | | 3 (5×) | | 240 | 61. | | 6 5000 | |
|) Sez | 6.306' N | | | 25 | 26 | 62. | | 6 | The second second |
| | 5,700 W | | | 27 | 28 | 63 | 801 | 813 | |
| | 5 100 N | | 2 | 29. | 300 | 64 Prospec | .82 | 1283 | 7/// |
| | 4,500 N | | | | 32 | 65 | 184 | 85 | 8 |
| | 3,900 N | 0000 | Spring 6 | 311 | 34 Spring | 66 | 86 | 187 | |
| | 3,300 N | | . 8 | 135 | 36 | 464 67 | 88, | •89 | |
| 7) | 2,700 N | 1 9 | •//(0 | 1377 | 39.6 | 68 | 90 | 9(4 | 5 |
| 771/0 | | | 1. | 33 | 40 | 69 | 92 | 93 | 7/ |
| 700 | 1,500 N | 134 | 14 | 42 | 42. | 70 | 94 | • 95 | |

Graham County, AZ

All GAL Location Monuments are tied to the SE Corner of Section 1, T.8 S-R 18 E, G & SRM, Pinal County, AZ.

All GAL Lode Claims are 600' X 1,500' except GAL 30, 1,44 and 115, which are 300' X 1,500'.



Millrock Alaska LLC III West 16th Avenue Bristol Bay Building, 3rd Floor Anchorage, AK 99501

- - · Claim Corner/End Center Monument - 영구 등

ALL MONUMENTS ARE SUBSTAN-TIAL POSTS, 4' ABOVE GROUND.

Attached To And Made A Part Of GAL 42 Location Notice Page 2 Of 2

| 10000 | 10000 | 10000 | 10000 | 10000 | 10000 | 10000 | 10000 | 10000 | 10000 | 10000 | 10000 | 10000 | 10000 | 10000 | 10000 | 10000 | 10000 | 10000 | 10000 | 10000 | 10000 | 10000 | 10000 | 10000 | 10000 | 10000 | 10000 | 10000 | 10000 | 10000 | 10000 | 10000 | 10000 | 10000 | 10000 | 10000 | 10000 | 10000 | 10000 | 10000 | 10000 | 10000 | 10000 | 10000 | 10000 | 10000 | 10000 | 10000 | 10000 | 10000 | 10000 | 10000 | 10000 | 10000 | 10000 | 10000 | 10000 | 10000 | 10000 | 10000 | 10000 | 10000 | 10000 | 10000 | 10000 | 10000 | 10000 | 10000 | 10000 | 10000 | 10000 | 10000 | 10000 | 10000 | 10000 | 10000 | 10000 | 10000 | 10000 | 10000 | 10000 | 10000 | 10000 | 10000 | 10000 | 10000 | 10000 | 10000 | 10000 | 10000 | 10000 | 10000 | 10000 | 10000 | 10000 | 10000 | 10000 | 10000 | 10000 | 10000 | 10000 | 10000 | 10000 | 10000 | 10000 | 10000 | 10000 | 10000 | 10000 | 10000 | 10000 | 10000 | 10000 | 10000 | 10000 | 10000 | 10000 | 10000 | 10000 | 10000 | 10000 | 10000 | 10000 | 10000 | 10000 | 10000 | 10000 | 10000 | 10000 | 10000 | 10000 | 10000 | 10000 | 10000 | 10000 | 10000 | 10000 | 10000 | 10000 | 10000 | 10000 | 10000 | 10000 | 10000 | 10000 | 10000 | 10000 | 10000 | 10000 | 10000 | 10000 | 10000 | 10000 | 10000 | 10000 | 10000 | 10000 | 10000 | 10000 | 10000 | 10000 | 10000 | 10000 | 10000 | 10000 | 10000 | 10000 | 10000 | 10000 | 10000 | 10000 | 10000 | 10000 | 10000 | 10000 | 10000 | 10000 | 10000 | 10000 | 10000 | 10000 | 10000 | 10000 | 10000 | 10000 | 10000 | 10000 | 10000 | 10000 | 10000 | 10000 | 10000 | 10000 | 10000 | 10000 | 10000 | 10000 | 10000 | 10000 | 10000 | 10000 | 10000 | 10000 | 10000 | 10000 | 10000 | 10000 | 10000 | 10000 | 10000 | 10000 | 10000 | 10000 | 10000 | 10000 | 10000 | 10000 | 10000 | 10000 | 10000 | 10000 | 10000 | 10000 | 10000 | 10000 | 10000 | 10000 | 10000 | 10000 | 10000 | 10000 | 10000 | 10000 | 10000 | 10000 | 10000 | 10000 | 10000 | 10000 | 10000 | 10000 | 10000 | 10000 | 10000 | 10000 | 10000 | 100000 | 10000 | 10000 | 10000 | 10000 | 10000 | 10000 | 10000 | 100

2008-03433

Pase 1 of 2

Requested By: XPLORE, LLC

Wendy John, Graham County Recorder

04-25-2008 09:14 AM Recording Fee \$13.00



ARIZONA NOTICE OF LOCATION (Lode Claim)

DOD APR 28 A 9: 55
PHOENIX, ARIZONA

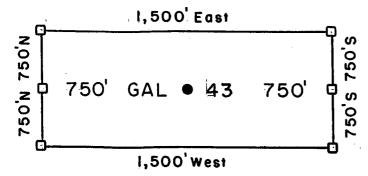
| NOTICE IS HEREBY GIVEN THAT MILLROCK ALASKA LLC, whose mailing address is 111 West |
|---|
| 16 th Avenue, Bristol Bay Building, 3 rd Floor, Anchorage, AK 99501, by its undersigned agent, makes this |
| location of the GAL lode mining claim, in the Unknown Mining District, Graham County |
| Arizona. |
| The general course of the claim is from East to West, and said claim is located within |
| ,,,, quarter(s) of Section(s), Township 8S, Range 19E |
| GSRB&M, Graham County, Arizona. |
| This claim is 1500 feet in length and 600 feet in width. |
| This Notice of Location is posted on the center line of the claim. |
| The claim runs from the location monument on which this notice is posted 750 feet in a E'l |
| direction to the East end line and 750 feet in a W'ly direction to the West end line. The claim |
| boundaries are marked by six monuments, one at each corner and one at the center of each end line. The |
| location monument on which this notice is posted is situated within Section, Township 8S, |
| Range 19E, GSRB&M, Graham County, Arizona, and is approximatelyfeet North and |
| feet East from the SE corner of Section 1, Township 8S, Range 18E, GSRB&M, Pinal |
| County, Arizona. |
| The undersigned claims the ground as depicted on the map which is attached to a copy of this |
| Notice of Location filed in the office of the County Recorder, Graham County, Safford, Arizona. |
| The claim has been monumented in accordance with State and Federal law. Corner and location |
| monuments are substantial posts projecting at least four feet above the ground. |
| Located, dated, and posted on the ground this 215T day of FEBRUARY, 2008. |
| |
| Millrock Alaska LLC (Owner) |
| |
| By(Agent) |
| Minex Exploration |

| ie | 1,500 | NA THE | <u> </u> | | | 42 | 1697 ONU | (5) 94 (5) | an' ?'95 W(((|
|--------|--|--------|-----------|--------------|--|------------|-----------|-------------------|----------------------|
| 77 | 900, | N | 19 | 6 86 | 43. | 44 Spring | 100 | 96 | 97 |
| | 300 | N | | Ruins V8 | 457 | 46. | 72. | 98 | 99 |
| | 300 | 8 | Creek 19. | BM 424520 | 47.0 | 48 | 73 | •000 | *101 13 |
| | 900 | S | 21. | 22 | 49. | 50 • | 74 | 102 | • 03 13 |
| M. | 1,500 | | No. | | 5.51 | 52 | 15 | 10A | 105 13 |
| 100 | 2,100 | | | | 2 000 | 54 | 76 9 any | on • 106 | 107 113 |
| 400 | $\mathcal{M} \subseteq \mathbb{R}^{n}$ | | 12 0 | | (B) 1111 1111 1111 11 11 11 11 11 11 11 11 | 56.7 | 779 N | •108 | 8 eor one |
| | 3,300 | クラントは | 2000 | | 5 7 × 520 | 58 | 78 | OLIO H | |
| | 3,900 | ** | | 75 | 59 • | 60• | 79 | [-112] | 13 • [] { |
| Spring | | | | | | | CAL. | 7 115 | |
| 9 | Sc | ALE | | the state of | 4798 S'w79 | u. | W.W. | - (p | u t |
| 15 | | ich = | | | 0 | 250 250 | 00 | ,250°E | |
| 19 | 2,0 | | | | 00 | 5465 X | - P | TO VO | S |
| 714 | 8 E | | Ø//Sh | (IN) | B B | ID E | , G B | SHM | |
| R | 8 E | , 0 | e SF | M S | | 19 E | G 8 | TO VO | |

Graham County, AZ

All GAL Location Monuments are tied to the SE Corner of Section I, I.8 S-R 18 E, G & SRM, Pinal County, AZ.

All GAL Lode Claims are 600' x 1,500' except GAL 80 81,114 and 115, which are 300' x 1,500'.



Millrock Alaska LLC
III West 16th Avenue
Bristol Bay Building, 3rd Floor
Anchorage, AK 99501

● = Location Monument Conference Center Conference Center Conference Center Ce

Monument

ALL MONUMENTS ARE SUBSTAN-TIAL POSTS, 4' ABOVE GROUND.

Attached To And Made A Part Of GAL 43 Location Notice Page 2 Of 2

2008-03434
Pase 1 of 2
Requested By: XPLORE, LLC
Wendy John, Graham County Recorder
04-25-2008 09:14 AM Recording Fee \$13.00



ARIZONA NOTICE OF LOCATION (Lode Claim)

RECEIVED
REC

| NOTICE IS HEREBY GIVEN THAT MILLROCK ALASKA LLC, whose mailing address is 111 West |
|---|
| 16 th Avenue, Bristol Bay Building, 3 rd Floor, Anchorage, AK 99501, by its undersigned agent, makes this |
| location of the GAL lode mining claim, in the Unknown Mining District, Graham County, |
| Arizona. |
| The general course of the claim is from East to West, and said claim is located within, |
| ,, 5w45E, quarter(s) of Section(s), Township 8S, Range 19E, |
| GSRB&M, Graham County, Arizona. |
| This claim is 1500 feet in length and 600 feet in width. |
| This Notice of Location is posted on the center line of the claim. |
| The claim runs from the location monument on which this notice is posted 750 feet in a E'ly |
| direction to the East end line and 750 feet in a W'ly direction to the West end line. The claim |
| boundaries are marked by six monuments, one at each corner and one at the center of each end line. The |
| location monument on which this notice is posted is situated within Section, Township 8S, |
| Range 19E, GSRB&M, Graham County, Arizona, and is approximately 900 feet North and |
| Z,Z50 feet East from the SE corner of Section 1, Township 8S, Range 18E, GSRB&M, Pinal |
| County, Arizona. |
| The undersigned claims the ground as depicted on the map which is attached to a copy of this |
| Notice of Location filed in the office of the County Recorder, Graham County, Safford, Arizona. |
| The claim has been monumented in accordance with State and Federal law. Corner and location |
| monuments are substantial posts projecting at least four feet above the ground. |
| Located, dated, and posted on the ground this day ofFEBRUARY_, 2008. |
| |

Millrock Ajaska LLC (Owner)

Minex Exploration

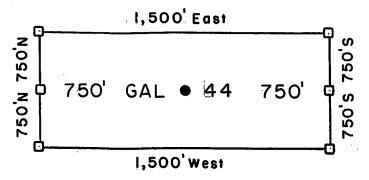
(Agent)

| 1,500 N | 130 | 355 | | MAE OF TO WILL | (1094 S | |
|------------|----------------------|----------------|-----------|----------------|-----------|------------|
| 900 N | 15 V6 | 434 | 44 Spring | * 100 m | 96 | 97 |
| 300 N | Rums | 45 | 46 | 72. | 98 | 499 |
| 300 5 | Oreeli 19. BM 424520 | 47.0 | 48• | 73 05288 | •100 | 101 134 |
| 900 5 | 21-1-22 | 49. | 50 | 74 | 102 | • 03 3 |
| \$500 | | 5 60 | 52 | 75 | 104 | 105 13 |
| 2,160 \$ | | 4800 | 54 | 76 9 ny o | •106 | 107 13 |
| 2,706 \$ | 12 019 | 155 | 56.7 | 77 | 108 | *109 B |
| 3,300 3 | 120/07/2 | 5 7 520 | 58 | 78 | 10 | |
| 3,900 \$ | | 59 • | 60• | 79 | [•112]] | |
| | | | | | | |
| SCALE | | 4798 S w ng | Ш | THE WAY | | <u> </u> |
| l'inch = | | - 2 | 250 | 200 \ 2 | ,250 E | 6,750 |
| 2,000 | | 8 | 5465 X | | io ° | |
| JR 18 E, 6 | B/SRM>: | B B | ISE, | G 8 | SKM | |

Graham County, AZ

All GAL Location Monuments are tied to the SE Corner of Section 1, IL 8 S-R 18 E, G & SRM, Pinal County, AZ.

All GAL Lode Claims are 600' X 1,500' except GAL 80,81,114 and 115, which are 300' X 1,500'.



Millrock Alaska LLC III West 16th Avenue Bristol Bay Building, 3rd Floor Anchorage, AK 99501 ■ = Location Monument 28 In ECEIVED 28 IN E

Attached To And Made A Part Of GAL 44 Location Notice Page 2 Of 2

1000 House to the control of the con

2008-03435
Page 1 of 2
Requested By: XPLORE, LLC

SE RECORDER

Requested By: XPLORE, LLC Wendy John, Graham County Recorder 04-25-2008 09:14 AM Recording Fee \$13.00

ARIZONA NOTICE OF LOCATION (Lode Claim)

ZUUR APR 28 A 9: 55
PHOENIX, ARIZONA

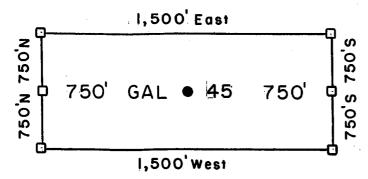
| NOTICE IS HEREBY GIVEN THAT MILLROCK ALASKA LLC, whose mailing address is 111 West |
|---|
| 16 th Avenue, Bristol Bay Building, 3 rd Floor, Anchorage, AK 99501, by its undersigned agent, makes this |
| location of the GAL 45 lode mining claim, in the Unknown Mining District, Graham County |
| Arizona. |
| The general course of the claim is from East to West, and said claim is located within |
| ,, quarter(s) of Section(s), Township 8S, Range 19E |
| GSRB&M, Graham County, Arizona. |
| This claim is 1500 feet in length and 600 feet in width. |
| This Notice of Location is posted on the center line of the claim. |
| The claim runs from the location monument on which this notice is posted 750 feet in a E'ly |
| direction to the East end line and 750 feet in a W'ly direction to the West end line. The claim |
| boundaries are marked by six monuments, one at each corner and one at the center of each end line. The |
| location monument on which this notice is posted is situated within Section, Township 8S, |
| Range 19E, GSRB&M, Graham County, Arizona, and is approximately 300 feet North and |
| 750 feet East from the SE corner of Section 1, Township 8S, Range 18E, GSRB&M, Pinal |
| County, Arizona. |
| The undersigned claims the ground as depicted on the map which is attached to a copy of this |
| Notice of Location filed in the office of the County Recorder, Graham County, Safford, Arizona. |
| The claim has been monumented in accordance with State and Federal law. Corner and location |
| monuments are substantial posts projecting at least four feet above the ground. |
| Located, dated, and posted on the ground this 215T day of FEBRUARY, 2008. |
| |
| Millrock Alaska LLC (Owner) By(Agent) |
| Minex Exploration ∫ |

| 1,500 N | 130 MILES | (4. (* (* (* (* (* (* (* (* (* (* (* (* (* | | | K12943 | a) *95 W(((|
|-----------------|----------------------|--|----------|---------------------------------|-----------------|---|
| 900' N | 15. 16 | 43 | 44 Sprin | 100 | 96 | 97 |
| 300 N | Ruins | 45 | 46. | 72. | 98 | 99 |
| 300' \$ | Creek 19 8 8 42 4 20 | 47 | 48 | 73 05288 | 100 | 101 13 |
| 900 3 | \$1. 22 | 49 | 50 | 74 | 102 | • 03 13: |
| M 500 5 | | 7.5 | 52 | 75 | 104 | 105 13 |
| 2,100 \$ | | 5 3 | 15 A C | 76.9 ny | | 107 13 |
| 2,700 \$ | 12 016 | 1 7 PM 1111 1111 1111 1111 1111 1111 111 | 56.7 | | 80.4 | F109 8 |
| 3,900 S | 22/16/15/16 | 5 7 8520 | 58 | 78 | Thio h | 8 |
| | | 59• | 60• | 79 | [• 2] | |
| Sorange College | | | | S. W. Line | | |
| SCALE | | У 4798 S шуу | О | . 7 . 6 . 7 . 6 . 7 | 202 | - 1 - 1 - 1 - 1 - 1 - 1 - 1 - 1 - 1 - 1 |
| 2,000 | | 200 | 25.50 | 200 | 2,00 | |
| | R SRM | R | 19 F | 68 | SRM | 3 3 |
| | 911/9/2019/ | | | | | |

Graham County, AZ

All GAL Location Monuments are tied to the SE Corner of Section I, T.8 S-R I8 E, G & SRM, Pinal County, AZ.

All GAL Lode Claims are 600' x 1,500' except GAL 80,81,114 and 115, which are 300' x 1,500'. □ □ □



Millrock Alaska LLC III West 16th Avenue Bristol Bay Building, 3rd Floor Anchorage, AK 99501 ■ = Location Monument AZ STATE OF SUBSTANTIAL POSTS, 4' ABOVE GROUND.

Attached To And Made A Part Of GAL 45 Location Notice Page 2 Of 2



2008-03436
Pase 1 of 2
Requested By: XPLORE, LLC
Wends John, Graham County Recorder
04-25-2008 09:14 AM Recording Fee \$13.00

ARIZONA NOTICE OF LOCATION (Lode Claim)

2008 APR 28 A 9: 56
PHOENIX, ARIZONA

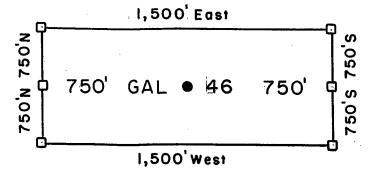
| NOTICE IS HEREBY GIVEN THAT MILLROCK ALASKA LLC, whose mailing address is 111 West |
|--|
| 16 th Avenue, Bristol Bay Building, 3 rd Floor, Anchorage, AK 99501, by its undersigned agent, makes this |
| location of the GAL lode mining claim, in the Unknown Mining District, Graham County, |
| Arizona. |
| The general course of the claim is from East to West, and said claim is located within, |
| , 5w45E, quarter(s) of Section(s), Township 8S, Range 19E, |
| GSRB&M, Graham County, Arizona. |
| This claim is 1500 feet in length and 600 feet in width. |
| This Notice of Location is posted on the center line of the claim. |
| The claim runs from the location monument on which this notice is posted 750 feet in a E'ly |
| direction to the East end line and |
| boundaries are marked by six monuments, one at each corner and one at the center of each end line. The |
| location monument on which this notice is posted is situated within Section, Township 8S, |
| Range 19E, GSRB&M, Graham County, Arizona, and is approximately 300 feet North and |
| ZZ50 feet East from the SE corner of Section 1, Township 8S, Range 18E, GSRB&M, Pinal |
| County, Arizona. |
| The undersigned claims the ground as depicted on the map which is attached to a copy of this |
| Notice of Location filed in the office of the County Recorder, Graham County, Safford, Arizona. |
| The claim has been monumented in accordance with State and Federal law. Corner and location |
| monuments are substantial posts projecting at least four feet above the ground. |
| Located, dated, and posted on the ground this |
| |
| Millrock Alaska LLC (Owner) |
| to the second of |
| By(Agent) |
| Minex Exploration |

| 1,500 W | 130 1/19 | | W(\\\\\\\\\\\\\\\\\\\\\\\\\\\\\\\\\\\\ |
|----------|------------------------|--------------------|--|
| 900 N | 15 16 43 | Spring 7 800 | 96 97 |
| 300 N | Rums 18 | 46 | 98 99 |
| 300'5 | week 194 BM 4225200 47 | 48 7 73 9 | •100 •101 13· |
| 900 5 | 21-1 22 49 | 50 • 74 • | 02 03 13! |
| \$ 00 S | | 5 52 | 104 1195 3 |
| 2,100 \$ | | 163 54 76 9 9 1 | |
| 2.700 \$ | | 755 56 7 77 | 8 60% |
| 3,300 S | 57 | 58 78 78 79 | •112 113 • |
| | 4798 | | |
| 5CALE | | | 5,750 6,750 6,750 |
| R 8 E, 6 | SRM | R 19 E, G 8 | SRM |

Graham County, AZ

All GAL Location Monuments are tied to the SE Corner of Section I, T.8 S-R I8 E, G & SRM, Pinal County, AZ.

All GAL Lode Claims are 600' X 1,500' except GAL 80,81,914 and U5, which are 300' X 1,500'.



Millrock Alaska LLC
III West 16th Avenue
Bristol Bay Building, 3rd Floor
Anchorage, AK 99501

■ = Location Monument STATE

Monument STATE

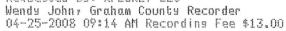
Monument STATE

ALL MONUMENTS ARE SUBSTAN
TIAL POSTS, 4' ABOVE GROUND.

Attached To And Made A Part Of GAL 46 Location Notice Page 2 Of 2

2008-03437 Page 1 of 2

Requested By: XPLORE, LLC





UT

ARIZONA NOTICE OF LOCATION (Lode Claim)

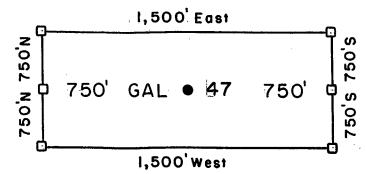
| NOTICE IS HEREBY GIVEN THAT MILLROCK ALASKA LLC, whose mailing address is 111 West |
|---|
| 16 th Avenue, Bristol Bay Building, 3 rd Floor, Anchorage, AK 99501, by its undersigned agent, makes this |
| location of the GAL lode mining claim, in the Unknown Mining District, Graham County, |
| Arizona. |
| The general course of the claim is from East to West, and said claim is located within, |
| ,, quarter(s) of Section(s), Township 8S, Range 19E, |
| GSRB&M, Graham County, Arizona. |
| This claim is 1500 feet in length and 600 feet in width. |
| This Notice of Location is posted on the center line of the claim. |
| The claim runs from the location monument on which this notice is posted 750 feet in a E'ly |
| direction to the East end line and 750 feet in a W'ly direction to the West end line. The claim |
| boundaries are marked by six monuments, one at each corner and one at the center of each end line. The |
| location monument on which this notice is posted is situated within Section, Township 8S, |
| Range 19E, GSRB&M, Graham County, Arizona, and is approximately 300 feet South and |
| feet East from the SE corner of Section 1, Township 8S, Range 18E, GSRB&M, Pinal |
| County, Arizona. |
| The undersigned claims the ground as depicted on the map which is attached to a copy of this |
| Notice of Location filed in the office of the County Recorder, Graham County, Safford, Arizona. |
| The claim has been monumented in accordance with State and Federal law. Corner and location |
| monuments are substantial posts projecting at least four feet above the ground. |
| Located, dated, and posted on the ground this 215T day of FEBRUARY, 2008. |
| |
| Millrock Alaska LLC (Owner) |
| By(Agent) |
| Minex Exploration |

| 1,590 | N | £13. | | | MERRONUS | 11.0 9.4 % | |
|--|-----------|----------------|------------|-----------|------------|-------------------|----------|
| 900 | N | 15, 6 | 43 | 44 Spring | 71.00 | 96 | 97 |
| 309 | N | Ruins | 2 45 | 46. | 72. | .98 | •99 |
| 300 | Score | e 19 × 8M/4245 | 0 47 | 48 | 73 5288 | (100 | 101 13- |
| 300 | 9 | 21. 22 | 49 | 50 | 74 | 102 | • 103 13 |
| 1.500 | | | 5 5/ | 52 | 75. | 104 | 105 13 |
| 2,100 | | | 53 | | 76.9 any o | n • 106 | 107 13 |
| 2,700 | | 1510 W | 155 | 56.7 | 773 | 108 | 109 8 |
| 3,300 | S | | 5 7 | 58 | 78 | 10-11 | |
| 3,900 | | | > 59 • | 60• | 79 | -112 11 | 3 1 |
| | | | 4798 | | | | |
| | ALE Month | | ு தயுற்ற | 2500 E | ·0 | 250 E | 6,750 |
| 1/2 // \ \ \ \ \ \ \ \ \ \ \ \ \ \ \ \ \ | 000 | CDNA | 000 | 5465 X | | | |
| 7 TO C | | S WAI | | , ID-E | , a di | | |

Graham County, AZ

All GAL Location Monuments are tied to the SE Corner of Section I, T. 8 S-R 18 E, G & SRM, Pinal County, AZ.

All GAL Lode Claims are 600' X 1,500' except GAL 30 美 1, \$14 and 115, which are 300' X 1,500'.



Millrock Alaska LLC III West 16th Avenue Bristol Bay Building, 3rd Floor Anchorage, AK 99501 ● = Location Monument > AFD □ = Claim Corner/End Centers Monument

> ALL MONUMENTS ARE SUBSTAN-TIAL POSTS, 4' ABOVE GROUND.

Attached To And Made A Part Of GAL 47 Location Notice Page 2 Of 2



2008-03438
Pase 1 of 2
Requested By: XPLORE, LLC
Wendy John, Graham County Recorder
04-25-2008 09:14 AM Recording Fee \$13.00



ARIZONA NOTICE OF LOCATION (Lode Claim)

B.L.M. AZ STATE OFFIC 2000 APR 28 A 9: 51 PHOENIX, ARIZONA

| NOTICE IS HEREBY GIVEN THAT MILLROCK ALASKA LLC, whose mailing address is 111 West |
|---|
| 16 th Avenue, Bristol Bay Building, 3 rd Floor, Anchorage, AK 99501, by its undersigned agent, makes this |
| location of the GAL 48 lode mining claim, in the Unknown Mining District, Graham County, |
| Arizona. |
| The general course of the claim is from East to West, and said claim is located within, |
| ,, NwfNE, quarter(s) of Section(s), Township 8S, Range 19E, |
| GSRB&M, Graham County, Arizona. |
| This claim is 1500 feet in length and 600 feet in width. |
| This Notice of Location is posted on the center line of the claim. |
| The claim runs from the location monument on which this notice is posted 750 feet in a E'ly |
| direction to the East end line and 750 feet in a W'ly direction to the West end line. The claim |
| boundaries are marked by six monuments, one at each corner and one at the center of each end line. The |
| location monument on which this notice is posted is situated within Section, Township 8S, |
| Range 19E, GSRB&M, Graham County, Arizona, and is approximately 300 feet South and |
| Z,Z50 feet East from the SE corner of Section 1, Township 8S, Range 18E, GSRB&M, Pinal |
| County, Arizona. |
| The undersigned claims the ground as depicted on the map which is attached to a copy of this |
| Notice of Location filed in the office of the County Recorder, Graham County, Safford, Arizona. |
| The claim has been monumented in accordance with State and Federal law. Corner and location |
| monuments are substantial posts projecting at least four feet above the ground. |
| Located, dated, and posted on the ground this |
| Millrock Alaşka LLC (Owner) |
| Λ_{\star} , Λ_{\star} |

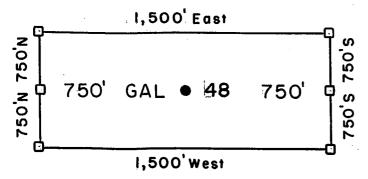
By ______(Agent)
Minex Exploration

| 1,500 N | 134 | (355° M))) | | 17797 ONUS | ST 94 | 7°95 W(((|
|----------------|------------------|---------------|----------|--|--|------------|
| 900 N | 15 V6 | 43 | 44 Sprin | 1000 | 96 | 97 |
| 309 N | Rums | 45 | 46 | 72. | 98 | 99 |
| 300' 3 | Creek 19 8M42420 | 747 | 48 | 73 05288 | •000 | •101 13 |
| 900 9 | 21. 22 | 49 | 50 | 74 | \$01 | • 03 3 |
| M 500 S | | 0.51 | 52 | 75 | 104 | 105 13 |
| 2,100 \$ | | 1800 | 54 | 76 9 any a | 12 M 1 1 1 1 1 1 1 1 1 1 1 1 1 1 1 1 1 1 | 107 13 |
| 2,700 \$ | 019 | J. H. Alle | 56.7 | | 108 | 8 901 |
| 3,300 S | T27/167 () 1 | 5 7 | 58 | 78 • | 110-11 | 8 |
| 3,900 \$ | | 59 • | 60• | 79 | -112 11 | 3 |
| | | j (1) | | | 772/15 | |
| SCALE | | 4798 S ш д | <u>ш</u> | , o | 20 E | LA LA |
| Linch = | | 0 | 25.5 | 00. 90. 10. 10. 10. 10. 10. 10. 10. 10. 10. 1 | | |
| 2,000 P Q F | 8 SRM | | 5465 X | | CDM | ` S |
| | | | | , UMA | | (四) |

Graham County, AZ

All GAL Location Monuments are tied to the SE Corner of Section 1, T. 8 S-R 18 E, G & SRM, Pinal County, AZ.

All GAL Lode Claims are 600' X 1,500' except GAL 86 85, 114 and 115, which are 300' X 1,500'.



Millrock Alaska LLC III West 16th Avenue Bristol Bay Building, 3rd Floor Anchorage, AK 99501 ■ = Location Moment All End Center

| Converted Center | Converted Center | Converted Center | Converted Center | Converted Center | Converted Center | Converted Center | Converted Center | Converted Center | Converted Center | Converted Center | Converted Center | Converted Center | Converted Center | Converted Center | Converted Center | Converted Center | Converted Center | Converted Center | Converted Center | Converted Center | Converted Center | Converted Center | Converted Center | Converted Center | Converted Center | Converted Center | Converted Center | Converted Center | Converted Center | Converted Center | Converted Center | Converted Center | Converted Center | Converted Center | Converted Center | Converted Center | Converted Center | Converted Center | Converted Center | Converted Center | Converted Center | Converted Center | Converted Center | Converted Center | Converted Center | Converted Center | Converted Center | Converted Center | Converted Center | Converted Center | Converted Center | Converted Center | Converted Center | Converted Center | Converted Center | Converted Center | Converted Center | Converted Center | Converted Center | Converted Center | Converted Center | Converted Center | Converted Center | Converted Center | Converted Center | Converted Center | Converted Center | Converted Center | Converted Center | Converted Center | Converted Center | Converted Center | Converted Center | Converted Center | Converted Center | Converted Center | Converted Center | Converted Center | Converted Center | Converted Center | Converted Center | Converted Center | Converted Center | Converted Center | Converted Center | Converted Center | Converted Center | Converted Center | Converted Center | Converted Center | Converted Center | Converted Center | Converted Center | Converted Center | Converted Center | Converted Center | Converted Center | Converted Center | Converted Center | Converted Center | Converted Center | Converted Center | Converted Center | Converted Center | Converted Ce

ALL MONUMENTS ARE SUBSTAN-TIAL POSTS, 4' ABOVE GROUND.

Attached To And Made A Part Of GAL 48 Location Notice Page 2 Of 2

2008-03439 Page 1 of 2 Requested By: XPLORE, LLC Wenda John: Graham Counta Recorder 04-25-2008 09:14 AM Recording Fee \$13.00



ARIZONA NOTICE OF LOCATION (Lode Claim)

÷ CT

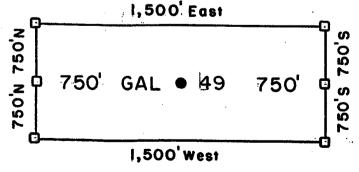
| NOTICE IS HEREBY GIVEN THAT MILLROCK ALASKA LLC, whose mailing address is 111 West |
|---|
| 16 th Avenue, Bristol Bay Building, 3 rd Floor, Anchorage, AK 99501, by its undersigned agent, makes this |
| location of the GAL 49 lode mining claim, in the Unknown Mining District, Graham County, |
| Arizona. |
| The general course of the claim is from East to West, and said claim is located within, |
| ,,, quarter(s) of Section(s)7, Township 8S, Range 19E, |
| GSRB&M, Graham County, Arizona. |
| This claim is 1500 feet in length and 600 feet in width. |
| This Notice of Location is posted on the center line of the claim. |
| The claim runs from the location monument on which this notice is posted 750 feet in a E'ly |
| direction to the East end line and 750 feet in a W'ly direction to the West end line. The claim |
| boundaries are marked by six monuments, one at each corner and one at the center of each end line. The |
| location monument on which this notice is posted is situated within Section, Township 8S, |
| Range 19E, GSRB&M, Graham County, Arizona, and is approximately 900 feet South and |
| 750 feet East from the SE corner of Section 1, Township 8S, Range 18E, GSRB&M, Pinal |
| County, Arizona. |
| The undersigned claims the ground as depicted on the map which is attached to a copy of this |
| Notice of Location filed in the office of the County Recorder, Graham County, Safford, Arizona. |
| The claim has been monumented in accordance with State and Federal law. Corner and location |
| monuments are substantial posts projecting at least four feet above the ground. |
| Located, dated, and posted on the ground this |
| |
| Millrock Alaska LLC (Owner) |
| By(Agent) |
| Minex Exploration |

| 1,500 N | 134 MINE 134 MINE | | W197 5 95 |
|-----------|-------------------------|--------------|----------------|
| 900 N | 16 43 | Spring | 96 97 |
| 300 N | Rums 8 | 46 . 72 | 98 99 |
| 300's | reely 19 BM 124 20 47 6 | 73 5288 | 100 101 134 |
| 900 \$ | 27-1-22 49 | 50 74 | •102 • 103 13! |
| M 500 5 | | | 4/0A -105 13 |
| 2,100 | | | |
| 2,700 \$ | 17.5 | | 8 901 |
| 3,300 s | 574 | 58 78 | LIG TI |
| 3,900 5 | 59+ | 79. | 12113 |
| | | | CAR CAR |
| SCALE | 4798 8 ш | u u | |
| linch = | | | N.C. |
| R 8 E . 6 | SRM SE | IOE GR | S |
| TIO L, V | | 19=E, 6 8 | |

Graham County, AZ

All GAL Location Monuments are tied to the SE Corner of Section I, I 8 S-R 18 E, G & SRM, Pinal County, AZ.

All GAL Lode Claims are 600' x 1,500' except GAL 80 81, 14 and U5, which are 300' x 1,500'.



Millrock Alaska LLC

III West 16th Avenue

Bristol Bay Building, 3rd Floor
Anchorage, AK 99501

- = Location Monument AFE

 □ = Claim Corner/End Center
 - Monument 5 5

ALL MONUMENTS ARE SUBSTAN-TIAL POSTS, 4' ABOVE GROUND.

Attached To And Made A Part Of GAL 49 Location Notice Page 2 Of 2



2002-03440

Pase 1 of 2
Requested Bu: XPLORE, LLC
Wendu John, Graham County Recorder
04-25-2008 09:14 AM Recording Fee \$13.00



ARIZONA NOTICE OF LOCATION (Lode Claim)

<u>.</u>0 UT

| NOTICE IS HEREBY GIVEN THAT MILLROCK ALASKA LLC, whose mailing address is 111 West |
|---|
| 16 th Avenue, Bristol Bay Building, 3 rd Floor, Anchorage, AK 99501, by its undersigned agent, makes this |
| location of the GAL lode mining claim, in the Unknown Mining District, Graham County, |
| Arizona. |
| The general course of the claim is from East to West, and said claim is located within, |
| , NwŁw <u>f</u> , quarter(s) of Section(s), Township 8S, Range 19E, |
| GSRB&M, Graham County, Arizona. |
| This claim is 1500 feet in length and 600 feet in width. |
| This Notice of Location is posted on the center line of the claim. |
| The claim runs from the location monument on which this notice is posted 750 feet in a E'ly |
| direction to the East end line and 750 feet in a W'ly direction to the West end line. The claim |
| boundaries are marked by six monuments, one at each corner and one at the center of each end line. The |
| location monument on which this notice is posted is situated within Section, Township 8S, |
| Range 19E, GSRB&M, Graham County, Arizona, and is approximately 900 feet South and |
| 2, 250 feet East from the SE corner of Section 1, Township 8S, Range 18E, GSRB&M, Pinal |
| County, Arizona. |
| The undersigned claims the ground as depicted on the map which is attached to a copy of this |
| Notice of Location filed in the office of the County Recorder, Graham County, Safford, Arizona. |
| The claim has been monumented in accordance with State and Federal law. Corner and location |
| monuments are substantial posts projecting at least four feet above the ground. |
| Located, dated, and posted on the ground this 215T day of FEBRUARY, 2008. |
| Millrock Alaska LLC (Owner) |
| MINIOUV WINGING FFO (OMINIO) |

Minex Exploration

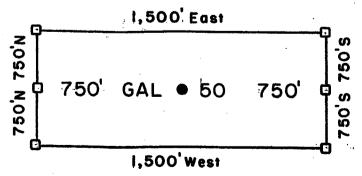
(Agent)

| 1.500 N | 130 M | 7.54.55 MANUM | 42 | 1697 ONU | (1) (19) | 7.95.111 |
|-----------------|-------------------|----------------|-----------|----------------------------------|--|------------|
| 900 N | 15. 16 | | 44 Spring | | 96 | 97 |
| 300 N | Ruins | 45 | 46. | 72. | 98 | •99 |
| 300'5 | Creek 9 BM 424520 | 47.0 | 48 • | 73 | ·000 | 101 13 |
| 900 5 | 22 | 49. | 50 | 74/ | 102 | 03 |
| 500 3 | | •51 | 25 | 15 | 104 | •105 K |
| 2,100'5 | | 7,000 | 5 | 76 9 ny | The state of the s | 07 12 |
| 2,700 5 | 12 | 955 | 56.7 | 77. | 108 | 8 601 |
| 3,300 S | 27 / January | 5 (*)520 | 58 | 78 | - LIO-I | 18 |
| 3,900'8 | | 59 • | 60. | 79.0 3 3.7 | | 3 |
| | | | | 14 | (() | |
| SCALE | | 4798 S'w'rg | <u>и</u> | · in | 10 | |
| I inch = | | 0 | 10 N | 00 00 00 00 00 00 | C ? | 8 8 |
| 2.000 R 18 F | B SRM | | IO F | 68 | CPM | , 2 |
| MANUAL TO | | IZ D | | | | 3/1 |

Graham County, AZ

All GAL Location Monuments are tied to the SE Corner of Section I, T.8 S-R 18 E, G & SRM, Pinal County, AZ.

All GAL Lode Claims are 600' x 1,500' except GAL 80,87, 14 and 115, which are 300' x 1,500'.

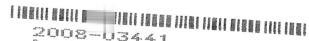


Millrock Alaska LLC III West 16th Avenue Bristol Bay Building, 3rd Floor Anchorage, AK 99501

- - ALL MONUMENTS ARE SUBSTAN-TIAL POSTS, 4' ABOVE GROUND.

Attached To And Made A Part Of GAL 50 Location Notice Page 2 Of 2

(Agent)



2008-03441
Pase 1 of 2
Requested By: XPLORE, LLC
Wendy John, Graham County Recorder
04-25-2008 09:14 AM Recording Fee \$13.00



ARIZONA NOTICE OF LOCATION (Lode Claim)

-0 5

| NOTICE IS HEREBY GIVEN THAT MILLROCK ALASKA LLC, whose mailing address is 111 West |
|---|
| 16 th Avenue, Bristol Bay Building, 3 rd Floor, Anchorage, AK 99501, by its undersigned agent, makes this |
| location of the GAL lode mining claim, in the Unknown Mining District, Graham County |
| Arizona. |
| The general course of the claim is from East to West, and said claim is located within |
| ,,,, quarter(s) of Section(s), Township 8S, Range 19E, |
| GSRB&M, Graham County, Arizona. |
| This claim is 1500 feet in length and 600 feet in width. |
| This Notice of Location is posted on the center line of the claim. |
| The claim runs from the location monument on which this notice is posted 750 feet in a E'ly |
| direction to the East end line and 750 feet in a W'ly direction to the West end line. The claim |
| boundaries are marked by six monuments, one at each corner and one at the center of each end line. The |
| location monument on which this notice is posted is situated within Section, Township 8S, |
| Range 19E, GSRB&M, Graham County, Arizona, and is approximately 1,500 feet South and |
| feet East from the SE corner of Section 1, Township 8S, Range 18E, GSRB&M, Pinal |
| County, Arizona. |
| The undersigned claims the ground as depicted on the map which is attached to a copy of this |
| Notice of Location filed in the office of the County Recorder, Graham County, Safford, Arizona. |
| The claim has been monumented in accordance with State and Federal law. Corner and location |
| monuments are substantial posts projecting at least four feet above the ground. |
| Located, dated, and posted on the ground this |
| |
| Millrock Alaska LLC (Owner) |
| N // _ |

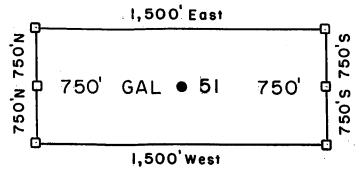
Minex Exploration

| 1,500 N | 130 | | WK149435795 |
|------------|------------------------|---------------------------------|-------------------------|
| 900 N | 15. 16 43. | Spring 71 500 | 96 97 |
| 300 N | Ruins 18 45 | 46. 72 | 98 99 |
| 300 8 | Cree 19 88M 42452 0 47 | 48 73 0528 | •000 101 13 |
| 900 \$ | 81. 55 49. | 50 74 4 | 102) 103 3 |
| 00 S | 1/1/1/2018/C21/18/C | 5 52 | */04 • 105 13 |
| 2,100 \$ | | | nyan • 106 8 107 13 |
| 2,700 \$ | 12 00 | 55 56.7 27e | 8 604 |
| 3,300 s | | 58 78 | |
| 3,900 \$ | 59 | 600 79 | 12113 |
| | | | |
| SCALE | 4798 S.L | ing ing | |
| | | 0 2 2 2 2 2 3 | 8 250 6 750 6 750 |
| 2,000 | | 5466 X 5600 B9 | S |
| THIS E, US | B/SRM> 182 | K 19 E, 6 8 | X DIKM NO CE |

Graham County, AZ

All GAL Location Monuments are tied to the SE Corner of Section I, T. 8 S-R 18 E, G & SRM, Pinal County, AZ.

All GAL Lode Claims are 600' X 1,500' except GAL 80,81,114 and L15, which are 300' X 1,500'.



Millrock Alaska LLC III West 16th Avenue Bristol Bay Building, 3rd Floor Anchorage, AK 99501 ■ = Location Monument

□ = Claim Corner End Center

Monument

ALL MONUMENTS ARE SUBSTAN
TIAL POSTS, 4' ABOVE GROUND.

Attached To And Made A Part Of GAL 51 Location Notice Page 2 Of 2



RECORDER STATE OF THE STATE OF

2008-03442
Pase 1 of 2
Requested By: XPLORE, LLC
Wendy John, Graham County Recorder
04-25-2008 09:14 AM Recording Fee \$13.00

L.M. AZ STATE OFFICE

2008 APR 28 A 9:56

PHOENIX, ARIZONA

ARIZONA NOTICE OF LOCATION (Lode Claim)

NOTICE IS HEREBY GIVEN THAT MILLROCK ALASKA LLC, whose mailing address is 111 West

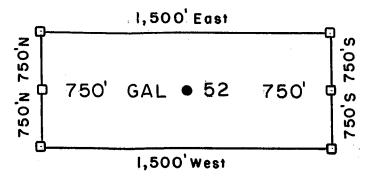
| 16 th Avenue, Bristol Bay Building, 3 rd Floor, Anchorage, AK 99501, by its undersigned agent, makes this |
|---|
| location of the GAL lode mining claim, in the Unknown Mining District, Graham County |
| Arizona. |
| The general course of the claim is from East to West, and said claim is located within |
| , Nw4NE, quarter(s) of Section(s), Township 8S, Range 19E, |
| GSRB&M, Graham County, Arizona. |
| This claim is 1500 feet in length and 600 feet in width. |
| This Notice of Location is posted on the center line of the claim. |
| The claim runs from the location monument on which this notice is posted 750 feet in a E'ly |
| direction to the East end line and feet in a W'ly direction to the West end line. The claim |
| boundaries are marked by six monuments, one at each corner and one at the center of each end line. The |
| location monument on which this notice is posted is situated within Section, Township 8S, |
| Range 19E, GSRB&M, Graham County, Arizona, and is approximately 1500 feet South and |
| 2, 250 feet East from the SE corner of Section 1, Township 8S, Range 18E, GSRB&M, Pinal |
| County, Arizona. |
| The undersigned claims the ground as depicted on the map which is attached to a copy of this |
| Notice of Location filed in the office of the County Recorder, Graham County, Safford, Arizona. |
| The claim has been monumented in accordance with State and Federal law. Corner and location |
| monuments are substantial posts projecting at least four feet above the ground. |
| Located, dated, and posted on the ground this 215T day of FEBRUARY, 2008. |
| |
| Millrock Alaska LLC (Owner) |
| |
| By(Agent) |
| Minex Exploration |

| 1,500 N | 130 | 4 6 4 4 4 4 4 4 4 4 4 4 4 4 4 4 4 4 4 4 | | 79 7 | K129435 |) *95 \\(((|
|-----------|----------------------|---|------------|--|----------|----------------------------|
| 900 N | 15-116 | 43 | 44 Spring | 100 | 96 | 97 |
| 300 N | Ruins | 45 | 46. | 72. | •98 | 199 |
| 300'8 | Creek 19 8 M. 424520 | 47 | 48 | 73 05288 | •000 | •101 13 |
| 900 5 | 214 22 | 490 | 50 | 74 | 102 | • 03 13: |
| 500 3 | | 5.5 | 52 | 15 | 104 | •105 13 |
| 2,100 \$ | | 153 | 5 4 | 76 9 a ny | on • 106 | 107 13 |
| 2,,700 \$ | 12 00 | 755 | 7 | | • 108 | 109 8 |
| 3,300 s | 529 60 1 | 5 7 | 58 | 78 | 1011 | |
| 3,900 \$ | | 59 • | 60. | 79 | [:112] | 3. |
| | | | | S. A. | 7/1/ | |
| SCALE | | 4798 S'ш/g | u . | in A | 20 20 | |
| linch = | | | 22 | .00 20 20 20 20 20 20 20 20 20 20 20 20 2 | | 6,750 000 000 000 |
| 2,000 | | 8 | 10°F | | | |
| TIBE, | | E B | IDE, | 68 | DIKIVI | |

Graham County, AZ

All GAL Location Monuments are tied to the SE Corner of Section 1, I.8 S-R 18 E, G & SRM, Pinal County, AZ.

All GAL Lode Claims are 600' X 1,500' except GAL 80,81,114 and 115, which are 300' X 1,500'.



Millrock Alaska LLC III West 16th Avenue Bristol Bay Building, 3rd Floor Anchorage, AK 99501 PHOEMENTS ARE SUBSTANTIAL POSTS, 4' ABOVE GROUND.

Attached To And Made A Part Of GAL 52 Location Notice Page 2 Of 2

2008-03443 Page 1 of 2 Requested Ba: XFLORE, LLC Wenda John, Graham Counta Recorder 04-25-2008 09:14 AM Recordina Fee \$13.00



ARIZONA NOTICE OF LOCATION (Lode Claim)

D .0

| NOTICE IS HEREBY GIVEN THAT MILLROCK ALASKA LLC, whose mailing address is 111 West |
|--|
| 16 th Avenue, Bristol Bay Building, 3 rd Floor, Anchorage, AK 99501, by its undersigned agent, makes this |
| location of the GAL 53 lode mining claim, in the Unknown Mining District, Graham County, |
| Arizona. |
| The general course of the claim is from East to West, and said claim is located within,,,, quarter(s) of Section(s), Township 8S, Range 19E, |
| GSRB&M, Graham County, Arizona. |
| This claim is 1500 feet in length and 600 feet in width. |
| This Notice of Location is posted on the center line of the claim. |
| The claim runs from the location monument on which this notice is posted 750 feet in a E'ly |
| direction to the East end line and 750 feet in a W'ly direction to the West end line. The claim |
| boundaries are marked by six monuments, one at each corner and one at the center of each end line. The |
| location monument on which this notice is posted is situated within Section, Township 8S, |
| Range 19E, GSRB&M, Graham County, Arizona, and is approximately Z100 feet South and |
| |
| County, Arizona. |
| The undersigned claims the ground as depicted on the map which is attached to a copy of this |
| Notice of Location filed in the office of the County Recorder, Graham County, Safford, Arizona. |
| The claim has been monumented in accordance with State and Federal law. Corner and location |
| monuments are substantial posts projecting at least four feet above the ground. |
| Located, dated, and posted on the ground thisZI_ST day of _FEBRUARY, 2008. |
| Millrock Alaska LLC (Owner) |

Minex Exploration

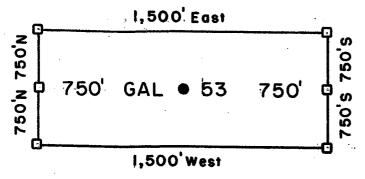
(Agent)

| Si ~ | 1,500 | N | | 134 | | 3 55 | 545 | | | | 197 | MIKK, | 194 | 为一个 | 95 |] [(() |
|------|--------|----------|--------------------|------------------|-----------|-------------|-------|-----------------------|----------------|-------------------------------------|-------------------|-------|-------|--------|-----|---------------|
| | 900 | N | | 15. | | 6 | 43 | | 44 50 | ring | 1 000 | | 96 | 16 | 97 | |
| | 300 | N | | 图 | Ruin | , 18 j | 45 | N. | 46. | M | 2 | | • 98 | | 99 | 1 |
| | 300 | 8 | Cree | 19 | X BM | 20 | 47 | O (| 48 • | | 3 052 | 88 | 1000 | | 101 | 13 |
| | 900 | S | | | 7 | 2 | 49 | | 50 | | 4 | | •102 | | 03 | 13 |
| | 1,500 | | | | | | 870 | 5 | 52 | | 5 | | 104 | | 105 | 13 |
| 4007 | 2,100 | | | | 原 | | 3 480 | 53 | 54. | | 69 | nyon | • 106 | 8 | 107 | 13 |
| 400 | 2,700 | 源 | 1 2 | 50 | 0 | Na. | \$ 7 | 155 | 56 | 7 | 7 | | 108 | Sprine | 109 | 8 |
| | 3,300 | S | | | | | 57 | 520: | 58 | | 78 • ∫ | | PILO | 前 | | |
| | 3,900 | 50 | | limit M | مراج |) | 59 | | 60• | · - Y- | 79 | 30 | •112 | 113 | P | T O |
| | | 河 | | | | | | | 24 | | 301 | | | | | |
| | | (,0) | \\\\\\\\\ \\\\\ | ار بها المرات | ξ \. | | 4798 | · |) . u . | | اللا | | | اننست | | |
| | | ALE | 29 | | | | | ய ^{ற்ற} O | 0/ | | 450 | | 250 E | V 800 | 8 | 9 |
| | J-74 / | ich = | | | ن سروی | | 8 | 0 6 1 | 5465 X | | | | 10°C | | o l | |
| R | 8 E | . 6 | 8 | SF | M | 700 200 | | R | 19 | $\hat{\mathbf{E}}_{\mathbf{a}}^{<}$ | G 8 | 3/5 | RN | | | |

Graham County, AZ

All GAL Location Monuments are tied to the SE Corner of Section I, I 8 S-R 18 E, G & SRM, Pinal County, AZ.

All GAL Lode Claims are 600' X 1,500' except GAL 80,81,114 and L15, which are 300' X 1,500'.



Millrock Alaska LLC
III West 16th Avenue
Bristol Bay Building, 3rd Floor
Anchorage, AK 99501

- = Location Monument &
- = Claim Corner/End Center

ALL MONUMENTS ARE SUBSTAN-TIAL POSTS, 4' ABOVE GROUND.

Attached To And Made A Part Of GAL 53 Location Notice Page 2 Of 2

| 100 | 100 | 100 | 100 | 100 | 100 | 100 | 100 | 100 | 100 | 100 | 100 | 100 | 100 | 100 | 100 | 100 | 100 | 100 | 100 | 100 | 100 | 100 | 100 | 100 | 100 | 100 | 100 | 100 | 100 | 100 | 100 | 100 | 100 | 100 | 100 | 100 | 100 | 100 | 100 | 100 | 100 | 100 | 100 | 100 | 100 | 100 | 100 | 100 | 100 | 100 | 100 | 100 | 100 | 100 | 100 | 100 | 100 | 100 | 100 | 100 | 100 | 100 | 100 | 100 | 100 | 100 | 100 | 100 | 100 | 100 | 100 | 100 | 100 | 100 | 100 | 100 | 100 | 100 | 100 | 100 | 100 | 100 | 100 | 100 | 100 | 100 | 100 | 100 | 100 | 100 | 100 | 100 | 100 | 100 | 100 | 100 | 100 | 100 | 100 | 100 | 100 | 100 | 100 | 100 | 100 | 100 | 100 | 100 | 100 | 100 | 100 | 100 | 100 | 100 | 100 | 100 | 100 | 100 | 100 | 100 | 100 | 100 | 100 | 100 | 100 | 100 | 100 | 100 | 100 | 100 | 100 | 100 | 100 | 100 | 100 | 100 | 100 | 100 | 100 | 100 | 100 | 100 | 100 | 100 | 100 | 100 | 100 | 100 | 100 | 100 | 100 | 100 | 100 | 100 | 100 | 100 | 100 | 100 | 100 | 100 | 100 | 100 | 100 | 100 | 100 | 100 | 100 | 100 | 100 | 100 | 100 | 100 | 100 | 100 | 100 | 100 | 100 | 100 | 100 | 100 | 100 | 100 | 100 | 100 | 100 | 100 | 100 | 100 | 100 | 100 | 100 | 100 | 100 | 100 | 100 | 100 | 100 | 100 | 100 | 100 | 100 | 100 | 100 | 100 | 100 | 100 | 100 | 100 | 100 | 100 | 100 | 100 | 100 | 100 | 100 | 100 | 100 | 100 | 100 | 100 | 100 | 100 | 100 | 100 | 100 | 100 | 100 | 100 | 100 | 100 | 100 | 100 | 100 | 100 | 100 | 100 | 100 | 100 | 100 | 100 | 100 | 100 | 100 | 100 | 100 | 100 | 100 | 100 | 100 | 100 | 100 | 100 | 100 | 100 | 100 | 100 | 100 | 100 | 100 | 100 | 100 | 100 | 100 | 100 | 100 | 100 | 100 | 100 | 100 | 100 | 100 | 100 | 100 | 100 | 100 | 100 | 100 | 100 | 100 | 100 | 100 | 100 | 100 | 100 | 100 | 100 | 100 | 100 | 100 | 100 | 100 | 100 | 100 | 100 | 100 | 100 | 100 | 100 | 100 | 100 | 100 | 100 | 100 | 100 | 100 | 100 | 100 | 100 | 100 | 100 | 100 | 100 | 100 | 100 | 100 | 100 | 100 | 100 | 100 | 100 | 100 | 100 | 100 | 100 | 100 | 100 | 100 | 100 | 100 | 100 | 100 | 100 | 100 | 100 | 100 | 100 | 100 | 100 | 100 | 100

2008-03444 Page 1 of 2

Requested By: XPLORE, LLC

Wends John, Graham Counts Recorder 04-25-2008 09:14 AM Recordins Fee \$13.00



PHOENIX, ARIZONA

ARIZONA NOTICE OF LOCATION (Lode Claim)

NOTICE IS HEREBY GIVEN THAT MILLROCK ALASKA LLC, whose mailing address is 111 West

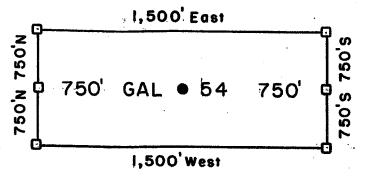
| 16 th Avenue, Bristol Bay Building, 3 rd Floor, Anchorage, AK 99501, by its undersigned agent, makes this |
|---|
| location of the GAL lode mining claim, in the Unknown Mining District, Graham County, |
| Arizona. |
| The general course of the claim is from East to West, and said claim is located within |
| , Nw 4NE, quarter(s) of Section(s)7_, Township 8S, Range 19E, |
| GSRB&M, Graham County, Arizona. |
| This claim is 1500 feet in length and 600 feet in width. |
| This Notice of Location is posted on the center line of the claim. |
| The claim runs from the location monument on which this notice is posted 750 feet in a E'ly |
| direction to the East end line and 750 feet in a W'ly direction to the West end line. The claim |
| boundaries are marked by six monuments, one at each corner and one at the center of each end line. The |
| location monument on which this notice is posted is situated within Section, Township 8S, |
| Range 19E, GSRB&M, Graham County, Arizona, and is approximately Z, IOO feet South and |
| 2, 250 feet East from the SE corner of Section 1, Township 8S, Range 18E, GSRB&M, Pinal |
| County, Arizona. |
| The undersigned claims the ground as depicted on the map which is attached to a copy of this |
| Notice of Location filed in the office of the County Recorder, Graham County, Safford, Arizona. |
| The claim has been monumented in accordance with State and Federal law. Corner and location |
| monuments are substantial posts projecting at least four feet above the ground. |
| Located, dated, and posted on the ground this 215T day of FEBRUARY, 2008. |
| Millrock Alaska LLÇ (Owner) |
| |
| By(Agent) |
| Minex Exploration |

| 1,500 N | 30 | 345 | | 16. 18. 18. 18. 18. 18. 18. 18. 18. 18. 18 | W194 % | 7.95 |
|---------------------|----------------------|-------------------------|-----------|--|-----------------|--|
| 900 N | 16 | | 44 Spring | 100 | 96 | 97 |
| 300 N | Rums | A SOL | 46. | 72. | 98 | •99 |
| 300'5 | Creek 19 (BM agas 2) | 0 747 | 48 | 73 (5288 | 100 | *IOI 13* |
| 800 5 | 27 32 | 49. | 50 • | 74 | 102 | •103 13 |
| 200 5 | | 8 0 60 5 | 52 | 15 | •10A | •105 13 |
| 2,100'\$ | 7/9/3/5 | 4800 | 544 | 75 9 nv | an • 106 | 107 13 |
| 2,700 5 | 12 0 0 | E 7 55 | \$ 1.7. | | 108 | 8 eor |
| 3,300 s | | 5 7 × 520: | 58 | 78 • | 101 | |
| 3,900 5 | | 59 • | 60• | 79 | - 112 II | 3 |
| | | | 24/ | north. | 7115 | A |
| SCALE | | 4798 S' w) 9 | u O | u o | - u 20 20 | |
| linch = | | -0 -0 -0 -0 | 100 | 200 | N.C. | 8 |
| 2,000 R 18 E . G | BISEM | 88 7 | IO E | 68 | CPM | 1. 1. 1. 1. 1. 1. 1. 1. 1. 1. 1. 1. 1. 1 |
| TIVIO LI | | | | | | |

Graham County, AZ

All GAL Location Monuments are tied to the SE Corner of Section I, T. 8 S-R 18 E, G & SRM, Pinal County, AZ.

All GAL Lode Claims are 600' x 1,500' except GAL 80,81,114 and LL5, which are 300' x 1,500'.



Millrock Alaska LLC
III West 16th Avenue
Bristol Bay Building, 3rd Floor
Anchorage, AK 99501

■ = Location Monument AZE

□ = Claim Corner/End Center

Monument ALL MONUMENTS ARE SUBSTAN
TIAL POSTS, 4' ABOVE GROUND.

Attached To And Made A Part Of GAL 54 Location Notice Page 2 Of 2

2008 U3445

Requested By: XPLORE, LLC Wendy John, Graham County Recorder 04-25-2008 09:14 AM Recording Fee \$13.00



ARIZONA NOTICE OF LOCATION (Lode Claim)

OT

| NOTICE IS HEREBY GIVEN THAT MILLROCK ALASKA LLC, whose mailing address is 111 West |
|---|
| 16 th Avenue, Bristol Bay Building, 3 rd Floor, Anchorage, AK 99501, by its undersigned agent, makes this |
| location of the GAL lode mining claim, in the Unknown Mining District, Graham County, |
| Arizona. |
| The general course of the claim is from East to West, and said claim is located within, |
| , Nw \subseteq 5w, quarter(s) of Section(s), Township 8S, Range 19E, |
| GSRB&M, Graham County, Arizona. |
| This claim is 1500 feet in length and 600 feet in width. |
| This Notice of Location is posted on the center line of the claim. |
| The claim runs from the location monument on which this notice is posted 750 feet in a E'ly |
| direction to the East end line and 750 feet in a W'ly direction to the West end line. The claim |
| boundaries are marked by six monuments, one at each corner and one at the center of each end line. The |
| location monument on which this notice is posted is situated within Section, Township 8S, |
| Range 19E, GSRB&M, Graham County, Arizona, and is approximately 2,700 feet South and |
| feet East from the SE corner of Section 1, Township 8S, Range 18E, GSRB&M, Pinal |
| County, Arizona. |
| The undersigned claims the ground as depicted on the map which is attached to a copy of this |
| Notice of Location filed in the office of the County Recorder, Graham County, Safford, Arizona. |
| The claim has been monumented in accordance with State and Federal law. Corner and location |
| monuments are substantial posts projecting at least four feet above the ground. |
| Located, dated, and posted on the ground this215Tday of FEBRUARY, 2008. |
| |

Ву

Millrock Alaska LLC (Owner)

Minex Exploration

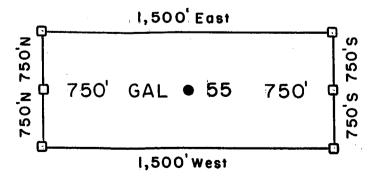
(Agent)

| 1,500 N | 13. | | 474.94.357.95 WWW |
|-------------|--|---------------------------------------|---------------------|
| 900 N | 15-16 8 43-9 | Spring 7 | 96 97 |
| 300 N | Ruins 18 | 46. 72. | 98 99 |
| 300 8 | Creek 19 XBM 422520 42 00 | 48 • 73 · | *(100 *101 131 |
| 900 5 | 21-1 22 49- | 50 74 4 | 102 03 3 |
| M 500 S | | 52 | 104 1105 43 |
| 2,100'5 | | 54. 76950 | on • 106 8 • 107 13 |
| 2,700 \$ | 12 0 0 0 0 0 0 0 0 0 0 0 0 0 0 0 0 0 0 0 | 56.7 | 8 e01 marg |
| 3,300 s | 5 7 A 520 | 78 | |
| 3,900 \$ | 59- | 60• 79 • | 1.112 115 |
| | | and the second | |
| SCALE | 4798 | u u | |
| I finch a | | 2 2 2 2 2 2 2 2 2 2 2 2 2 2 2 2 2 2 2 | 6,750 E |
| 2,000 | | 5465 SEOO D | S |
| 3 R 18 E, G | 8/SRM> I R | 19 E, G 8 | SRM |

Graham County, AZ

All GAL Location Monuments are tied to the SE Corner of Section I, T.8 S-R I8 E, G & SRM, Pinal County, AZ.

All GAL Lode Claims are 600' X 1,500' except GAL 80, 81, 114 and L15, which are 300' X 1,500'.



Millrock Alaska LLC III West 16th Avenue Bristol Bay Building, 3rd Floor Anchorage, AK 99501 ■ = Location Monument STATE

Claim Corner Ænd Genter

Monument ALL MONUMENTS ÆRE SUBSTAN
TIAL POSTS, 4' ABOVE GROUND.

Attached To And Made A Part Of GAL 55 Location Notice Page 2 Of 2

2008-3446
Pase 1 of 2
Requested Bs: XPLORE, LLC
Wends John, Graham Counts Recorder
04-25-2008 09:14 AM Recordins Fee \$13.00



ZION APR 28 A 9:57
PHOENIX, ARIZONA

ARIZONA NOTICE OF LOCATION (Lode Claim)

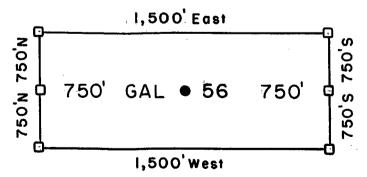
| NOTICE IS HEREBY GIVEN THAT MILLROCK ALASKA LLC, whose mailing address is 111 West |
|---|
| 16 th Avenue, Bristol Bay Building, 3 rd Floor, Anchorage, AK 99501, by its undersigned agent, makes this |
| location of the GAL lode mining claim, in the Unknown Mining District, Graham County, |
| Arizona. |
| The general course of the claim is from East to West, and said claim is located within, |
| ,, <u>Sw, 5E</u> , quarter(s) of Section(s), Township 8S, Range 19E, |
| GSRB&M, Graham County, Arizona. |
| This claim is 1500 feet in length and 600 feet in width. |
| This Notice of Location is posted on the center line of the claim. |
| The claim runs from the location monument on which this notice is posted 750 feet in a E'ly |
| direction to the East end line and 750 feet in a W'ly direction to the West end line. The claim |
| boundaries are marked by six monuments, one at each corner and one at the center of each end line. The |
| location monument on which this notice is posted is situated within Section, Township 8S, |
| Range 19E, GSRB&M, Graham County, Arizona, and is approximately 2,700 feet South and |
| Z, Z50 feet East from the SE corner of Section 1, Township 8S, Range 18E, GSRB&M, Pinal |
| County, Arizona. |
| The undersigned claims the ground as depicted on the map which is attached to a copy of this |
| Notice of Location filed in the office of the County Recorder, Graham County, Safford, Arizona. |
| The claim has been monumented in accordance with State and Federal law. Corner and location |
| monuments are substantial posts projecting at least four feet above the ground. |
| Located, dated, and posted on the ground thisZIST day of FEBRUARY, 2008. |
| |
| Millrock Alaska LLC (Owner) |
| $\mathbb{R}^{n} = \mathbb{R}^{n} = \mathbb{R}^{n}$ |
| By(Agent) Minex Exploration |

| 1,500 | N 13 | | | | OF PROMUS | 1294 |) * 95 (((|
|-------|------------------|------------|-----------------------|-------------------|--|---------|----------------------|
| 900 | N ~ 15 | 6 | 43.9 | 44 Spring | 1 1 2 00 0 0 0 0 0 0 0 0 0 0 0 0 0 0 0 0 | 96 | 97 |
| 300 | N | Rums 18 | 45 | 46 | 72. | 98 | 199 |
| 300 | S Creek 19 | XBM 42A520 | 47 | 48 | 73 05288 | •100 | 101 13 |
| 900 | 21 | 32 | 49. | 50 • | 74-7 | 102 | •103 3 |
| 1.500 | | | 5 5 | 52 | 75 | 104 | 105 130 |
| 2,100 | | | 53 | 540 | 76 9 nyo | 106 | 107 13 |
| 2,700 | | | 55 | 7 | | 108 | 109 B |
| 3,300 | 55/17/152011/8/S | | 5 7 | 58 | 78 | 0.11 | |
| 3,900 | | | 59 ♦ | 60• | 79 0 8 | -112 11 | 3 |
| Sorma | | | | | The state of the s | | |
| SC | UE CONTRACT | | 4798 S ш 79 | u_ | u V | 00 | Line Line |
| | ch = | | 10 | 200 200 200 | 200 | 25.0 | |
| 2,0 | | | 8 | 5465 X | | | |
| THOE | , 6 8 / S | MA | B A | IDE, | S C | | |

Graham County, AZ

All GAL Location Monuments are tied to the SE Corner of Section I, T. 8 S-R 18 E, G & SRM, Pinal County, AZ.

All GAL Lode Claims are 600' X 1,500' except GAL 80 81 114 and 115, which are 300' X 1,500'.



Millrock Alaska LLC III West 16th Avenue Bristol Bay Building, 3rd Floor Anchorage, AK 99501 ■ = Location Monument

STATE

STATE

STATE

STATE

STATE

STATE

STATE

STATE

Monument

ALL MONUMENTS ARE SUBSTAN
TIAL POSTS, 4' ABOVE GROUND.

Attached To And Made A Part Of GAL 56 Location Notice Page 2 Of 2

2008-03447 Page 1 of 2 Requested By: XPLORE, LLC

Wends John, Graham Counts Recorder 04-25-2008 09:14 AM Recordins Fee \$13.00



ARIZONA NOTICE OF LOCATION (Lode Claim)

UT

| NOTICE IS HEREBY GIVEN THAT MILLROCK ALASKA LLC, whose mailing address is 111 West |
|---|
| 16 th Avenue, Bristol Bay Building, 3 rd Floor, Anchorage, AK 99501, by its undersigned agent, makes this |
| location of the GAL lode mining claim, in the Unknown Mining District, Graham County, |
| Arizona. |
| The general course of the claim is from East to West, and said claim is located within, |
| ,,,, quarter(s) of Section(s)7, Township 8S, Range 19E, |
| GSRB&M, Graham County, Arizona. |
| This claim is 1500 feet in length and 600 feet in width. |
| This Notice of Location is posted on the center line of the claim. |
| The claim runs from the location monument on which this notice is posted 750 feet in a E'ly |
| direction to the East end line and 750 feet in a W'ly direction to the West end line. The claim |
| boundaries are marked by six monuments, one at each corner and one at the center of each end line. The |
| location monument on which this notice is posted is situated within Section, Township 8S, |
| Range 19E, GSRB&M, Graham County, Arizona, and is approximately 3, 300 feet South and |
| 750 feet East from the SE corner of Section 1, Township 8S, Range 18E, GSRB&M, Pinal |
| County, Arizona. |
| The undersigned claims the ground as depicted on the map which is attached to a copy of this |
| Notice of Location filed in the office of the County Recorder, Graham County, Safford, Arizona. |
| The claim has been monumented in accordance with State and Federal law. Corner and location |
| monuments are substantial posts projecting at least four feet above the ground. |
| Located, dated, and posted on the ground this 215T day of FEBRUARY, 2008. |
| |
| Millrock Alaska LLC (Owner) |

Minex Exploration

(Agent)

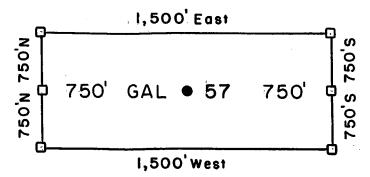
| 1,500 N | 130 | 3 3 550 | | CEPTONIUK | 1.4.94 |)** 95 \/(((|
|--|---|-----------------------|---------------------------------------|---------------------|----------------------------------|---------------------|
| 900' N | 15. 6 | 43 | 44 Spring | 100 | 96 | 97 |
| 300 N | Rums 18 | 45 | 46 | 72 | 98 | , 99 |
| 300 S - Cree | 19. BM 424520 | 47 | 48 | 73 | •000 | 101 13- |
| 900 5 | 21-1-22 | 49. | 50 • | 74 | 102 | • 103 13! |
| 500 | | 5 | 52 | 75 | -10A | · 105 3 |
| 2,100 | | 600 | 54 | 76 Ganyor | • 106 | 107 13 |
| 2,700 \$ 12 | .01510 .01511 | 155 | 56.7 | | •108 | 109 8 |
| 5,300' S | | 5 7 | 58 | 78 | 1011 | 8 |
| 3,900 | | 59 • | 600 | 79 . 8 | 1-112 | |
| | | | | | | |
| SCALE | | 4798 S ш 7g | , m | 50. | 20 P | 2 8 |
| 2,000 | | 2 | 00/ 00/ 22/ 24/82/ 54/82/ | 200 | 2,00 | 6,750 |
| R 8 E, 68 | SRM | R | 19E, | GA | SRM® | 3 |
| The second secon | A Marian | March - North | ** ** ***** ** ** | A STATE OF THE JUST | Carry 1 19 21 Sec. Jours No. and | 2010 1 12 |

GAL 23-137 Lode Claims - Located February 21,2008

Graham County, AZ

All GAL Location Monuments are tied to the SE Corner of Section I, T 8 S-R 18 E, G & SRM, Pinal County, AZ.

All GAL Lode Claims are 600' X 1,500' except GAL 80,81,114 and 115, which are 300' X 1,500'.



Millrock Alaska LLC III West 16th Avenue Bristol Bay Building, 3rd Floor Anchorage, AK 99501

> Attached To And Made A Part Of GAL 57 Location Notice Page 2 Of 2

STATE ORDER

2008-03448
Pase 1 of 2
Requested By: XPLORE, LLC
Wendy John, Graham County Recorder
04-25-2008 09:14 AM Recordins Fee \$13.00

ARIZONA NOTICE OF LOCATION (Lode Claim)

3.L.M. AZ STATE OFFICE

2000 APR 28 A 9: 57

PHOENIX, ARIZONA

| NOTICE IS HEREBY GIVEN THAT MILLROCK ALASKA LLC, whose mailing address is 111 West |
|---|
| 16 th Avenue, Bristol Bay Building, 3 rd Floor, Anchorage, AK 99501, by its undersigned agent, makes this |
| location of the GAL 58 lode mining claim, in the Unknown Mining District, Graham County, |
| Arizona. |
| The general course of the claim is from East to West, and said claim is located within, |
| ,, 5\omega \frac{4}{5}\omega , quarter(s) of Section(s)7, Township 8S, Range 19E, |
| GSRB&M, Graham County, Arizona. |
| This claim is 1500 feet in length and 600 feet in width. |
| This Notice of Location is posted on the center line of the claim. |
| The claim runs from the location monument on which this notice is posted 750 feet in a E'ly |
| direction to the East end line and 750 feet in a W'ly direction to the West end line. The claim |
| boundaries are marked by six monuments, one at each corner and one at the center of each end line. The |
| location monument on which this notice is posted is situated within Section, Township 8S, |
| Range 19E, GSRB&M, Graham County, Arizona, and is approximately 3, 300 feet South and |
| Z, Z50 feet East from the SE corner of Section 1, Township 8S, Range 18E, GSRB&M, Pinal |
| County, Arizona. |
| The undersigned claims the ground as depicted on the map which is attached to a copy of this |
| Notice of Location filed in the office of the County Recorder, Graham County, Safford, Arizona. |
| The claim has been monumented in accordance with State and Federal law. Corner and location |
| monuments are substantial posts projecting at least four feet above the ground |

Located, dated, and posted on the ground this _

Millrock Alaska LLC (Owner)

Minex Exploration

(Agent)

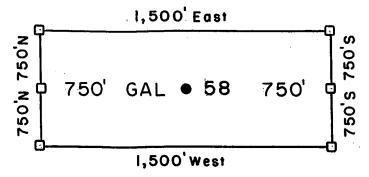
day of FEBRUARY, 2008.

| 1,500 | N | 130 | M 19 | | | 11100000000000000000000000000000000000 | W 294 % | 5) * 95 W(((|
|-------|--|---|----------|-------------|--|--|----------|---------------------|
| 900 | N | 15. | •/16 | 43.4 | 44 Spri | ng 71000 | 96 | 97 |
| 300 | N | | Ruins | 18 45 A | 46. | 72. | •98 | 199 |
| 300 | 8 | Oree 19 | X BM 424 | 20 47 0 | 48 | 73 05288 | •000 | 101 13 |
| 900 | S | 214 | 22 | | 50 | 74 | •105 | •103 13! |
| 1.500 | | 100 | | 5 | 52 | 25 | 7/104 | 195 13 |
| 2,100 | 3 | | | 2000 | 3 54 | 76 9 ny | on •106 | 107 13 |
| 2,700 | | | 0 | 1987-15 | TO THE PERSON NAMED IN COLUMN TWO IS NOT THE PERSON NAMED IN THE PERSON NAMED IN THE PERSON NAMED IN THE PER | | •108 | 9 eol guran |
| | | 250) | | 5 7 | | 78 | PLIO | |
| 3,900 | 5 | | 7/5 | 59 • | 60• | 79 | [-112] | 13 1 9 7 |
| | | | | | | | 7115 | |
| SC | ALE S | | 4 | 4798 S'n | | , w | - (10) | W Lilly |
| | でと言じてつご | | | | | | 7250 | |
| 2,0 | | | J. | 08 | 5465 X | | 10000 | S |
| 8 E | | EXIST | M | Dala J. F | CISE | , 6 8 | SRM | |
| | 900 300 300 300 300 2,100 2,700 3,900 | 960' N 306' S 2,100' S 2,700 S 3,900' S 3,900' S 2,000' | 960' N | 900' N | 960' N | 900 N | \$600' N | 900' N |

Graham County, AZ

All GAL Location Monuments are tied to the SE Corner of Section I, T.8 S-R 18 E, G & SRM, Pinal County, AZ.

All GAL Lode Claims are 600' X 1,500' except GAL 80, 14 and 15, which are 300' X 1,500'.



Millrock Alaska LLC
III West 16th Avenue
Bristol Bay Building, 3rd Floor
Anchorage, AK 99501

■ = Location Monument

□ = Claim Corner/End Center

Monument

ALL MONUMENTS ARE SUBSTAN
TIAL POSTS, 4' ABOVE GROUND.

Attached To And Made A Part Of GAL 58 Location Notice Page 2 Of 2

100 M 100 M

2008-03449
Page 1 of 2
Requested By: XPLORE, LLC
Wendy John, Graham County Recorder
04-25-2008 09:14 AM Recording Fee \$13.00



ARIZONA NOTICE OF LOCATION (Lode Claim)

2008 APR 28 A 9:57
PHOENIX, ARIZONA

| NOTICE IS HEREBY GIVEN THAT MILLROCK ALASKA LLC, whose mailing address is 111 West |
|---|
| 16 th Avenue, Bristol Bay Building, 3 rd Floor, Anchorage, AK 99501, by its undersigned agent, makes this |
| location of the GAL lode mining claim, in the Unknown Mining District, Graham County |
| Arizona. |
| The general course of the claim is from East to West, and said claim is located within |
| ,, quarter(s) of Section(s), Township 8S, Range 19E, |
| GSRB&M, Graham County, Arizona. |
| This claim is 1500 feet in length and 600 feet in width. |
| This Notice of Location is posted on the center line of the claim. |
| The claim runs from the location monument on which this notice is posted 750 feet in a E'ly |
| direction to the East end line and 750 feet in a W'ly direction to the West end line. The claim |
| boundaries are marked by six monuments, one at each corner and one at the center of each end line. The |
| location monument on which this notice is posted is situated within Section, Township 8S, |
| Range 19E, GSRB&M, Graham County, Arizona, and is approximately 3,900 feet South and |
| feet East from the SE corner of Section 1, Township 8S, Range 18E, GSRB&M, Pinal |
| County, Arizona. |
| The undersigned claims the ground as depicted on the map which is attached to a copy of this |
| Notice of Location filed in the office of the County Recorder, Graham County, Safford, Arizona. |
| The claim has been monumented in accordance with State and Federal law. Corner and location |
| monuments are substantial posts projecting at least four feet above the ground. |
| Located, dated, and posted on the ground thisZ15T day of _FEBRUARY, 2008. |
| |
| Millrock Alaska LLC (Owner) |
| M = M = M = M |
| By(Agent) |
| Minex Exploration / |
| |

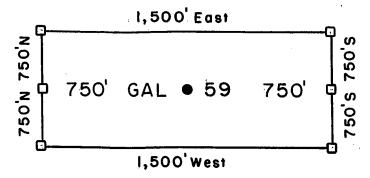
| | 500 \\ | V | 15 15 15 15 15 15 15 15 15 15 15 15 15 1 | 19 | 4 | | | | WK574943 | 5) 95 | W ((((|
|-------------|------------|-------------------|--|---------|-------|----------------|----------|--|-----------|----------|---------------|
| 7 | 900 | | 15. | • / 16 | 4 2 | | 44 Sprin | 7120 | 96 | 97 | |
| 兰阶末 | 300 | y | | Rums | 18 45 | | 46. | 72. | 98 | 99 | S |
| | 300' | 5 | ree 19 | BM 4245 | 20 47 | | 48 • | 73 | •000 | *IOI | 137 |
| | 800 | S | 219 | 22 | 46 | | 50 | 74 | •102 | •103 | 13: |
| | 500 | S . | TO THE | | 18/2 | 55 | 52 | 75 | 7-104 | •105 | 13 |
| 0.2 | ,l00' | S RAPE | | | | • 5 3 800 C | 54 | 76 9 an | yon • 106 | 107 | 13 |
| MINE L | 6.17 | | 12 0 | 06 | | 155 | 56.7 | | •108 | 9109 | 8 |
| | ラニノ | S | 3000 | | 57 | \$ 520 | 58 | 78 | 10 | an t | (6) |
| 3 | ,900' | 5 | | | 59 | 大学者 | 60• | 79 | 8 / 112 | 113 | |
| Spring | | | | | | | | The state of the s | | | |
| | SCAL | LE | | 4 | 4798 | ين. 9 سيم | ш. О | , m | 200 | <u> </u> | |
| 13 15 | l jac | 1. 1. 1. 1. 1. 1. | | | | 20 | 250 | | 2,2 | 92/20 | do 0 |
| T. R. I.S. | 2,00 | | SP | M | 00 | | 19 F | CO | EBM | | 5 ⁄ |
| 1730 A. M.C | → | (AMAR) | | | | | | 3-07P | | | E |

GAL 23-137 Lode Claims - Located February 21,2008

Graham County, AZ

All GAL Location Monuments are tied to the SE Corner of Section I, T 8 S-R 18 E, G & SRM, Pinal County, AZ.

All GAL Lode Claims are 600' X 1,500' except GAL 80 81; 114 and 115, which are 300' X 1,500'.



Millrock Alaska LLC
III West 16th Avenue
Bristol Bay Building, 3rd Floor
Anchorage, AK 99501

> Attached To And Made A Part Of GAL 59 Location Notice Page 2 Of 2

2008-03450
Pase 1 of 2
Requested By: XPLORE, LLC
Wendy John, Graham County Recorder
04-25-2008 09:14 AM Recording Fee \$13.00



ARIZONA NOTICE OF LOCATION (Lode Claim)

8.L.M. AZ STATE OFFICE OFFICE

| NOTICE IS HEREBY GIVEN THAT MILLROCK ALASKA LLC, whose mailing address is 111 West |
|---|
| 16 th Avenue, Bristol Bay Building, 3 rd Floor, Anchorage, AK 99501, by its undersigned agent, makes this |
| location of the GAL lode mining claim, in the Unknown Mining District, Graham County |
| Arizona. |
| The general course of the claim is from East to West, and said claim is located within |
| ,, <u>Sw\$55</u> , quarter(s) of Section(s)7 . Township 8S, Range 19E, |
| GSRB&M, Graham County, Arizona. |
| This claim is 1500 feet in length and 600 feet in width. |
| This Notice of Location is posted on the center line of the claim. |
| The claim runs from the location monument on which this notice is posted 750 feet in a E'ly |
| direction to the East end line and 750 feet in a W'ly direction to the West end line. The claim |
| boundaries are marked by six monuments, one at each corner and one at the center of each end line. The |
| location monument on which this notice is posted is situated within Section, Township 8S, |
| Range 19E, GSRB&M, Graham County, Arizona, and is approximately 3, 900 feet South and |
| 2,250 feet East from the SE corner of Section 1, Township 8S, Range 18E, GSRB&M, Pinal |
| County, Arizona. |
| The undersigned claims the ground as depicted on the map which is attached to a copy of this |
| Notice of Location filed in the office of the County Recorder, Graham County, Safford, Arizona. |
| The claim has been monumented in accordance with State and Federal law. Corner and location |
| monuments are substantial posts projecting at least four feet above the ground. |
| Located, dated, and posted on the ground this 2157 day of FEBRVARY, 2008. |
| |

Millrock Alaska LLC (Owner)

Minex Exploration

_(Agent)

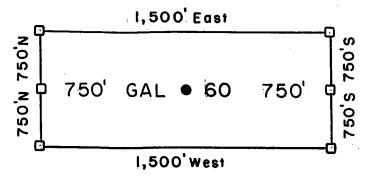
| 1,500 N | 130 16 19 19 | | | (1) (1943) |) * 95 W(((|
|-----------------|-----------------------|-----------|----------|------------|---|
| 900 N | 15. 16 4 | 34 | orma | 96 | 97 |
| 300 N | Ruins 18 | 46. | 72. | 98 | 99 |
| 300' \$ | Cree 19 8 8 42452 0 4 | 7 • 48 • | 3 .05288 | •000 | 101 13 |
| 900 \$ | 219 22 | 50 | 74 | •102 | •103 13 |
| 500 | 100 | 55 52 | 25 | 7404 | •105 13 |
| 2,100 \$ | | 53 540 | 76.9 nv | •106 | 107 13 |
| 2,700 5 | 12 :00 | 155 56 | 7 | 108 | 109 8 |
| 5 ,300 S | 520 | 7-520 58 | 78 | # NIO II | |
| 3,900 \$ | 5 | 9 • / 60• | 79 • 8 | [-112]11 | 3 1 2 |
| | | | V. S. C. | | |
| SCALE | 479 | | ب س | | _ W |
| jinch = | | | | 250 | 6,750 0,000 0 0,000 0,000 0,000 0,000 0,000 0,000 0,000 0,000 0,000 0 0,000 0 |
| 2,000 | 78,8 | 546 | 5100 | in o | |
| 14 18 E(, 69 | 8/SRM | 7 R 19 | E, 68 | SRM | |

GAL 23-137 Lode Claims - Located February 21,2008

Graham County, AZ

All GAL Location Monuments are tied to the SE Corner of Section I, T. 8 S-R 18 E, G & SRM, Pinal County, AZ.

All GAL Lode Claims are 600' X 1,500' except GAL 80,81,114 and 115, which are 300' X 1,500'.



Millrock Alaska LLC
III West 16th Avenue
Bristol Bay Building, 3rd Floor
Anchorage, AK 99501

■ = Location Monument AZ STATE OF AZ STATE OF FINAL MONUMENTS ARE SUBSTANTIAL POSTS, 4' ABOVE GROUND.

Attached To And Made A Part Of GAL 60 Location Notice Page 2 Of 2



2008-03451
Pase 1 of 2
Requested By: XPLORE, LLC
Wendy John, Graham County Recorder
04-25-2008 09:14 AM Recording Fee \$13.00



ARIZONA NOTICE OF LOCATION (Lode Claim)

B.L.M. AZ STATE OFFICE

2000 APR 28 A 9:57

PHOENIX, ARIZONA

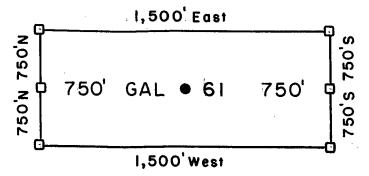
| NOTICE IS HEREBY GIVEN THAT MILLROCK ALASKA LLC, whose mailing address is 111 West |
|--|
| 16 th Avenue, Bristol Bay Building, 3 rd Floor, Anchorage, AK 99501, by its undersigned agent, makes this |
| location of the GAL lode mining claim, in the Unknown Mining District, Graham County |
| Arizona. |
| The general course of the claim is from East to West, and said claim is located within,,,, quarter(s) of Section(s), Township 7S, Range 19E, |
| GSRB&M, Graham County, Arizona. |
| This claim is 1500 feet in length and 600 feet in width. |
| This Notice of Location is posted on the center line of the claim. |
| The claim runs from the location monument on which this notice is posted750 feet in a E'ly |
| direction to the East end line and 750 feet in a W'ly direction to the West end line. The claim |
| boundaries are marked by six monuments, one at each corner and one at the center of each end line. The |
| location monument on which this notice is posted is situated within Section, Township 7S, |
| Range 19E, GSRB&M, Graham County, Arizona, and is approximately 6,900 feet North and |
| 3,750 feet East from the SE corner of Section 1, Township 8S, Range 18E, GSRB&M, Pinal |
| County, Arizona. |
| The undersigned claims the ground as depicted on the map which is attached to a copy of this |
| Notice of Location filed in the office of the County Recorder, Graham County, Safford, Arizona. |
| The claim has been monumented in accordance with State and Federal law. Corner and location |
| monuments are substantial posts projecting at least four feet above the ground. |
| Located, dated, and posted on the ground this |
| , |
| Millrock Alaska LLC (Owner) By |
| |

| STOALE | RI8E | Conta | 19 £ | 6.8 | SRM | ngs | R |
|--------------------|--------------|-------|-------------|-----------|--|------------|------|
| inch = 2,000 | C | | 3000 00 | 200 | | | |
| | 36 | | 31.0 | | | 32 | |
| 0.900 | 9 4 8 | | 285 | 61-1 | | 65,000 | |
| 5-700 W | | 27 | 26 | 63 | | | S |
| 5-100'N | | 29 | 307 | Prospects | -82 | 783 783 | 7 |
| 4,500 N | | | 32 | 65 | 184 | •85 | 8 |
| 3,900 N 3,300 N | 5 • Spring 6 | | 34 Faring | 66 | 88 | 89 | S |
| 2.7GON | 1 9 0 0 | 13 | 38.6 | 68(| 90 | -5//min | 5 |
| 1,500 N | 13. 4 (4) | 39 | 42. | 69 | | 93 | 5/// |
| | | | | | A STATE OF THE STA | 95 | |

Graham County, AZ

All GAL Location Monuments are tied to the SE Corner of Section I, T. 8 S-R 18 E, G & SRM, Pinal County, AZ.

All GAL Lode Claims are 600' X 1,500' except GAL 80,81,114 and 115, which are 300' X 1,500'.



Millrock Alaska LLC III West 16th Avenue Bristol Bay Building, 3rd Floor Anchorage, AK 99501 - Location Monument 28 STATES

- Claim Corner/End Center | STATES |

Monument | Substan
TIAL POSTS, 4' ABOVE GROUND.

Attached To And Made A Part Of GAL 61 Location Notice Page 2 Of 2



2008-03452
Pase 1 of 2
Requested By: XPLORE, LLC
Wends John, Graham County Recorder
04-25-2008 09:14 AM Recording Fee \$13.00

ARIZONA NOTICE OF LOCATION (Lode Claim)

3.L.M. AZ STATE CFFIC

2000 APR 28 A 9: 5

PHOEMIX, ARIZONA

| NOTICE IS HEREBY GIVEN THAT MILLROCK ALASKA LLC, whose mailing address is 111 West |
|---|
| 16 th Avenue, Bristol Bay Building, 3 rd Floor, Anchorage, AK 99501, by its undersigned agent, makes this |
| location of the GAL lode mining claim, in the Unknown Mining District, Graham County, |
| Arizona. |
| The general course of the claim is from East to West, and said claim is located within, |
| , <u>5E</u> , <u>5</u> w, quarter(s) of Section(s) <u>31,32</u> , Township 7S, Range 19E, |
| GSRB&M, Graham County, Arizona. |
| This claim is 1500 feet in length and 600 feet in width. |
| This Notice of Location is posted on the center line of the claim. |
| The claim runs from the location monument on which this notice is posted 750 feet in a E'ly |
| direction to the East end line and 750 feet in a W'ly direction to the West end line. The claim |
| boundaries are marked by six monuments, one at each corner and one at the center of each end line. The |
| location monument on which this notice is posted is situated within Section3 /, Township 7S, |
| Range 19E, GSRB&M, Graham County, Arizona, and is approximately <u>6,300</u> feet North and |
| 3,750 feet East from the SE corner of Section 1, Township 8S, Range 18E, GSRB&M, Pinal |
| County, Arizona. |
| The undersigned claims the ground as depicted on the map which is attached to a copy of this |
| Notice of Location filed in the office of the County Recorder, Graham County, Safford, Arizona. |
| The claim has been monumented in accordance with State and Federal law. Corner and location |
| monuments are substantial posts projecting at least four feet above the ground. |
| Located, dated, and posted on the ground thisZ15T day of _FEBRUARY, 2008. |
| Millrock Alaska LLC (Owner) |
| |

Minex Exploration

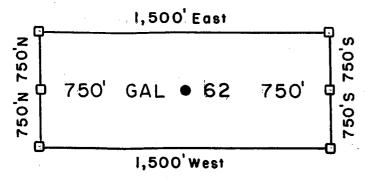
(Agent)

| inch'z | | | | | パバクス・・・・ ロバイノー | | ≅K |
|--------------------|---|--|--|--|----------------|--|-----|
| | | io io | 5000 | 0 | Mine | | |
| 2,000 | | | 31:0 | | | 32 | |
| 31 | 6 | | 6 | | | | |
| | | | | | | 25000 | |
| | 9 6 | | 24 | 612 | | | 沙龙 |
| 300 N | | | 26 | .62 | | | P |
| 700 7 | | | | Prospect | 80 | 81 | |
| LOO'N THE | 20 | 29 | 30 | 64 | .82 | 283 | 1 |
| ,500 N | | | 32 | 65 | 184 | 85 | ٤ |
| S. Jook M. Coolers | 5 Spring 6 | 300 | 3.4 Spring | 66 | 86 | 18/ | Ć |
| 300 N | | 35 | 36 | 46 67 | 88 | •89 | |
| 700 N | 9.4.10 | NEW STATE | | 68 | | 9 / 5 | 5 ¯ |
| | | + 13 (25) (4) = 3 | | | | | |
| | | | | | | De | 1 |
| | 300 N 300 N 300 N 300 N 300 N | 36 36 300 N 300 N 3 | 36 36 300 N 300 N 3 | 36 300 N 300 N | 36 | 36 308 308 308 308 308 308 308 308 | 36 |

Graham County, AZ

All GAL Location Monuments are tied to the SE Corner of Section I, T. 8 S-R 18 E, G & SRM, Pinal County, AZ.

All GAL Lode Claims are 600' X 1,500' except GAL 80,81, 114 and 115, which are 300' X 1,500'.



Millrock Alaska LLC III West 16th Avenue Bristol Bay Building, 3rd Floor Anchorage, AK 99501 ■ = Location Monument 28 STATE

STATE

CETY

STATE

Attached To And Made A Part Of GAL 62 Location Notice Page 2 Of 2

(Agent)

2008-03453 Page 1 of 2 Requested Ba: XPLORE, LLC

Wendy John, Graham County Recorder 04-25-2008 09:14 AM Recording Fee \$13.00



ARIZONA NOTICE OF LOCATION (Lode Claim)

÷,

| NOTICE IS HEREBY GIVEN THAT MILLROCK ALASKA LLC, whose mailing address is 111 West |
|---|
| 16 th Avenue, Bristol Bay Building, 3 rd Floor, Anchorage, AK 99501, by its undersigned agent, makes this |
| location of the GAL <u>63</u> lode mining claim, in the Unknown Mining District, Graham County, |
| Arizona. |
| The general course of the claim is from East to West, and said claim is located within, |
| SE , $S\omega$, NE , quarter(s) of Section(s) $31,32,6$, Township 8S, Range 19E, |
| GSRB&M, Graham County, Arizona. |
| This claim is 1500 feet in length and 600 feet in width. |
| This Notice of Location is posted on the center line of the claim. |
| The claim runs from the location monument on which this notice is posted 750 feet in a E'ly |
| direction to the East end line and 750 feet in a W'ly direction to the West end line. The claim |
| boundaries are marked by six monuments, one at each corner and one at the center of each end line. The |
| location monument on which this notice is posted is situated within Section, Township 8S, |
| Range 19E, GSRB&M, Graham County, Arizona, and is approximately 5,700 feet North and |
| 3,750 feet East from the SE corner of Section 1, Township 8S, Range 18E, GSRB&M, Pinal |
| County, Arizona. |
| The undersigned claims the ground as depicted on the map which is attached to a copy of this |
| Notice of Location filed in the office of the County Recorder, Graham County, Safford, Arizona. |
| The claim has been monumented in accordance with State and Federal law. Corner and location |
| monuments are substantial posts projecting at least four feet above the ground. |
| Located, dated, and posted on the ground this |
| |
| Millrock Alaska LLC (Owner) |
| $\mathcal{U} = \mathcal{U} + \mathcal{U} = \mathcal{U}$ |

Minex Exploration

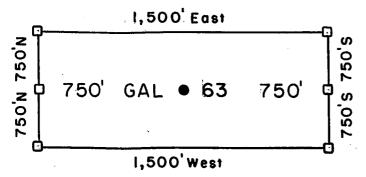
| SCALE | RIBE | Contail R | 19£ | , G. 8 | SRM | ings |
|---------|--------------|------------|----------|--------|--------|------|
| inch | | | \$000 S | 100 | Mine | |
| 2,000 | 36 | | 31:8 | | | 32 |
| | | TO B | i n | | | 5000 |
| 009,5 | 9 4 5 | | 24 | 6 | | 6 |
| 5.700 N | | 27 | 26 | 629 | 1 80 T | 18 |
| 5.100 N | 2 | 29. | 307 | 64 | 82 | 203 |
| 4,500 N | | 3 | 32 | 65 | 100 | 85 |
| 3.90000 | 5 5 Second 6 | 30 | 34 Sprin | 66 • | 86 | |
| 3.360 N | | 135 | 36.6 | 68. | 88, | 9 5 |
| 7 Stoom | | 39 | 406 | 69 | 90 | 293 |
| 1,500 N | 134 4 14 | A | 420 | 70 | 94 | 95 |

GAL 23-137 Lode Claims - Located February 21,2008

Graham County, AZ

All GAL Location Monuments are tied to the SE Corner of Section I, T. 8 S-R 18 E, G & SRM, Pinal County, AZ.

All GAL Lode Claims are 600' X 1,500' except GAL 80 81,414 and U5, which are 300' X 1,500'.



Millrock Alaska LLC
III West 16th Avenue
Bristol Bay Building, 3rd Floor
Anchorage, AK 99501

● = Location Monument STATE

■ = Claim Corner/End Center

Monument S8

TIAL POSTS, 4' ABOVE GROUND.

Attached To And Made A Part Of GAL 63 Location Notice Page 2 Of 2

2008-03454
Pase 1 of 2
Requested Bs: XPLORE, LLC
Wends John, Graham Counts Recorder
04-25-2008 09:14 AM Recordins Fee \$13.00



ARIZONA NOTICE OF LOCATION (Lode Claim)

-0 50

| NOTICE IS HEREBY GIVEN THAT MILLROCK ALASKA LLC, whose mailing address is 111 West |
|---|
| 16 th Avenue, Bristol Bay Building, 3 rd Floor, Anchorage, AK 99501, by its undersigned agent, makes this |
| location of the GAL lode mining claim, in the Unknown Mining District, Graham County, |
| Arizona. |
| The general course of the claim is from East to West, and said claim is located within, |
| ,,, quarter(s) of Section(s), Township 8S, Range 19E, |
| GSRB&M, Graham County, Arizona. |
| This claim is 1500 feet in length and 600 feet in width. |
| This Notice of Location is posted on the center line of the claim. |
| The claim runs from the location monument on which this notice is posted 750 feet in a E'ly |
| direction to the East end line and 750 feet in a W'ly direction to the West end line. The claim |
| boundaries are marked by six monuments, one at each corner and one at the center of each end line. The |
| location monument on which this notice is posted is situated within Section, Township 8S, |
| Range 19E, GSRB&M, Graham County, Arizona, and is approximately 5,/06 feet North and |
| 3,750 feet East from the SE corner of Section 1, Township 8S, Range 18E, GSRB&M, Pinal |
| County, Arizona. |
| The undersigned claims the ground as depicted on the map which is attached to a copy of this |
| Notice of Location filed in the office of the County Recorder, Graham County, Safford, Arizona. |
| The claim has been monumented in accordance with State and Federal law. Corner and location |
| monuments are substantial posts projecting at least four feet above the ground. |
| Located, dated, and posted on the ground thisZI ST day of _FEBRUARY, 2008. |
| Millrock Alaska LLC (Owner) |

(Agent)

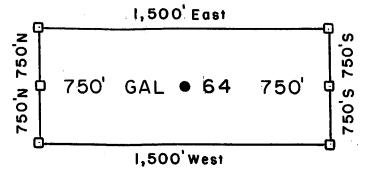
Miglex Exploration

| SCALE | RIBE | conra | 194 | 6 8 | SRM | ings | 800 |
|----------|--------------|-----------|-----------|--------|------------|--|-----------|
| inch = | | | 5000 | | Mine | | |
| 2,000 | | | 31:8 | | | 32 | |
| | 36 | 50 | | | | 7)[[[][[][][][][][][][][][][][][][][][][| |
| 6,900' N | 9 6 | | 248 | 161 | | 6 | |
| 6,300 W | | P5 | 26 | .62 | | | |
| \$ 700 W | | 27 | 28 | Prospe | 30 | 81 | |
| 5.100' 1 | | 29 | 30 | 64 | .82 | 783 | 7// |
| 4,500 N | | | 32 | 65 | 184 | *85 | 3 |
| 3.3000 | 5 • Second 6 | 33 | 3 4 print | 66 | 486 | 118 | C |
| 3300 1 | • 8 | 35 | 36 | 464 67 | 188. | .89 | ີທີ. = |
| 2,700 N | 1 9 | | 38.6 | 68 | 90 | | 5 |
| \$100 m | | 39 | 40. | 69 | 92 | 0× 493 | 7// |
| 1,500 N | 13. | 135 | 422 | (40 h) | 94 | • 95 | |

Graham County, AZ

All GAL Location Monuments are tied to the SE Corner of Section I, T. 8 S-R 18 E, G & SRM, Pinal County, AZ.

All GAL Lode Claims are 600' X 1,500' except GAL 80,81, 14 and 115, which are 300' X 1,500'.



Millrock Alaska LLC III West 16th Avenue Bristol Bay Building, 3rd Floor Anchorage, AK 99501 ■ = Location Monument AECOTION

■ = Claim Corner/End Center Fig.

Monument 55

TIAL POSTS, 4' ABOVE GROUND.

Attached To And Made A Part Of GAL 64 Location Notice Page 2 Of 2

| Billion | Company | Comp

2008-03455 Page 1 of 2 Requested By: XPLORE, LLC

Requested By: XPLORE, LLC Wendy John, Graham County Recorder 04-25-2008 09:14 AM Recording Fee \$13.00





ARIZONA NOTICE OF LOCATION (Lode Claim)

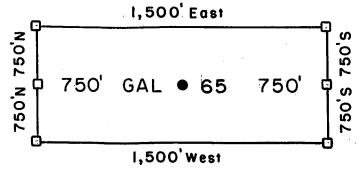
| NOTICE IS HEREBY GIVEN THAT MILLROCK ALASKA LLC, whose mailing address is 111 West |
|---|
| 16 th Avenue, Bristol Bay Building, 3 rd Floor, Anchorage, AK 99501, by its undersigned agent, makes this |
| location of the GAL lode mining claim, in the Unknown Mining District, Graham County, |
| Arizona. |
| The general course of the claim is from East to West, and said claim is located within, |
| ,,, quarter(s) of Section(s), Township 8S, Range 19E, |
| GSRB&M, Graham County, Arizona. |
| This claim is 1500 feet in length and 600 feet in width. |
| This Notice of Location is posted on the center line of the claim. |
| The claim runs from the location monument on which this notice is posted 750 feet in a E'ly |
| direction to the East end line and 750 feet in a W'ly direction to the West end line. The claim |
| boundaries are marked by six monuments, one at each corner and one at the center of each end line. The |
| location monument on which this notice is posted is situated within Section, Township 8S, |
| Range 19E, GSRB&M, Graham County, Arizona, and is approximately 4500 feet North and |
| 3, 750 feet East from the SE corner of Section 1, Township 8S, Range 18E, GSRB&M, Pinal |
| County, Arizona. |
| The undersigned claims the ground as depicted on the map which is attached to a copy of this |
| Notice of Location filed in the office of the County Recorder, Graham County, Safford, Arizona. |
| The claim has been monumented in accordance with State and Federal law. Corner and location |
| monuments are substantial posts projecting at least four feet above the ground. |
| Located, dated, and posted on the ground this 215T day ofFEBRUARY, 2008. |
| |
| Millrock Alaşka LLC (Owner) |
| $\mathcal{U} = \mathcal{U}$ |
| By(Agent) |
| Minex Exploration |

| SCALE | RISE V | Torral 6 | 29 £ | 6.8 | SRM | ngs , 8 |
|--------------------|----------------|----------|-------------|---------|------|--------------------|
| l inch z | | | 5000 | | Mine | |
| 2,000 | | | 31:0 | | | 32 |
| | 36 | | 31:8 | | | 717/7/2011 (477.72 |
| 8,900'N | | | 24 | 61. | | |
| 562 6.300 N | | 27 | 26 | 62 63 | | |
| 5,700 N | | 29 | 30. | Prospe6 | 82 | 281 T |
| 4,500 N | 34 | | 32 | 65 | 184 | 85 8 |
| 3.900 N | 5 • 3 spring 6 | 33 | 3 4 5 print | 66 | • 86 | |
| 3.300 N | | 35 | 36 | 15.367 | 88, | 99 |
| 2,700 N | 1 9 4 0 | | 38,6 | 687 | 90 | 9(5 |
| 2,100 N | 13.4.14 | 39 | 42. | 69 | 93 | 93 |
| | | | | | | • 95 W |

Graham County, AZ

All GAL Location Monuments are tied to the SE Corner of Section I, T. 8 S-R 18 E, G & SRM, Pinal County, AZ.

All GAL Lode Claims are 600' X 1,500' except GAL 80, 81, 114 and 115, which are 300' X 1,500'.



Millrock Alaska LLC III West 16th Avenue Bristol Bay Building, 3rd Floor Anchorage, AK 99501 ● = Location Mon¥men&

☐ = Claim Corner Ænd Center

Monument

ALL MONUMENTS TARE SUBSTAN-

Attached To And Made A Part Of GAL 65 Location Notice Page 2 Of 2

2008-03456 Pase 1 of 2 Requested By: XPLORE, LLC Wendy John, Graham County Recorder 04-25-2008 09:14 AM Recordins Fee \$13.00



ARIZONA NOTICE OF LOCATION (Lode Claim)

2000 APR 28 A 9:
PHOENIX, ARIZONA

| NOTICE IS HEREBY GIVEN THAT MILLROCK ALASKA LLC, whose mailing address is 111 West |
|---|
| 16 th Avenue, Bristol Bay Building, 3 rd Floor, Anchorage, AK 99501, by its undersigned agent, makes this |
| location of the GAL lode mining claim, in the Unknown Mining District, Graham County, |
| Arizona. |
| The general course of the claim is from East to West, and said claim is located within |
| ,,, quarter(s) of Section(s), Township 8S, Range 19E, |
| GSRB&M, Graham County, Arizona. |
| This claim is 1500 feet in length and 600 feet in width. |
| This Notice of Location is posted on the center line of the claim. |
| The claim runs from the location monument on which this notice is posted 750 feet in a E'ly |
| direction to the East end line and feet in a W'ly direction to the West end line. The claim |
| boundaries are marked by six monuments, one at each corner and one at the center of each end line. The |
| location monument on which this notice is posted is situated within Section, Township 8S, |
| Range 19E, GSRB&M, Graham County, Arizona, and is approximately 3,900 feet North and |
| 3,750 feet East from the SE corner of Section 1, Township 8S, Range 18E, GSRB&M, Pinal |
| County, Arizona. |
| The undersigned claims the ground as depicted on the map which is attached to a copy of this |
| Notice of Location filed in the office of the County Recorder, Graham County, Safford, Arizona. |
| The claim has been monumented in accordance with State and Federal law. Corner and location |
| monuments are substantial posts projecting at least four feet above the ground. |
| Located, dated, and posted on the ground thisZ15T day ofFEBRUARY, 2008. |
| Millrock Alaska LLC (Owner) |
| |

Minex Exploration

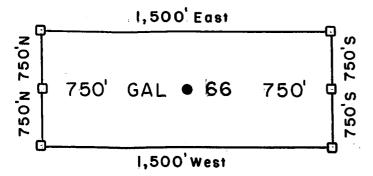
(Agent)

| | SCALE | | R 18 | | | Cental | 194 | S Gu | 8 | RN | ings [| |
|---------|---------|------|----------------|---------|--------|----------|-----------|------|-----------|-----------|----------------|---------------|
| | linch | 3600 | | | | 90 | 5000 | N A | | | | |
| | 2,000 | | 36 | | 7 | | 31:8 | | | | 32 | |
| | | | 30 | | | | | | | 11/10/1/2 | O5 5000 | |
| 加加 | ,900' N | | 9 | 065 | | | 24 | 61 | | | 65000 | |
| ×567) 6 | | | | 11/8/11 | V 2011 | 5 | 26 | 62 | | | | |
| | THURST) | | | | | | | | ospects - | •80 T | 18 | F |
| | | | | | | | 30 | 64 | | .82 | 85 |))//][E |
| | (C) (CE | | \$000 5 | | | | 34 Spring | 66 | 合和 | • 86 | 37111818 | |
| 3 | ,300 N | | | . 8 | | | 36 | | | .88 | •89 | |
| | 700 N | | 1 , 9 | •/(lo | | 771 | 38.6 | 68 | | 90 | 9(| 5 |
| | TOO N | | | • 112 | | | 40 | 69 | | 92 | 93 | |
| | 500 N | | 134 | 14 | | 55{\J}}} | 42 | 100 | | •94 | 95 | } //((|

Graham County, AZ

All GAL Location Monuments are tied to the SE Corner of Section I, IT 8 S-R 18 E, G & SRM, Pinal County, AZ.

All GAL Lode Claims are 600' x 1,500' except GAL 80,81,414 and L15, which are 300' x 1,500'.



Millrock Alaska LLC III West 16th Avenue Bristol Bay Building, 3rd Floor Anchorage, AK 99501

- = Location Monument> □ □ □ = Claim Corner/End Genter
 - Monument

ALL MONUMENTS ARE SUBSTAN-TIAL POSTS, 4' ABOVE GROUND.

Attached To And Made A Part Of GAL 66 Location Notice Page 2 Of 2

2008-03457 Page 1 of 2 Requested By: XPLORE, LLC Wendy John, Graham County Recorder 04-25-2008 09:14 AM Recording Fee \$13.00



ARIZONA NOTICE OF LOCATION (Lode Claim)

PHOENIX, ARIZONA -0 UT

| Ω 18 |
|---|
| NOTICE IS HEREBY GIVEN THAT MILLROCK ALASKA LLC, whose mailing address is 111 West |
| 16 th Avenue, Bristol Bay Building, 3 rd Floor, Anchorage, AK 99501, by its undersigned agent, makes this |
| location of the GAL 67 lode mining claim, in the Unknown Mining District, Graham County, |
| Arizona. |
| The general course of the claim is from East to West, and said claim is located within, |
| ,,, quarter(s) of Section(s), Township 8S, Range 19E, |
| GSRB&M, Graham County, Arizona. |
| This claim is 1500 feet in length and 600 feet in width. |
| This Notice of Location is posted on the center line of the claim. |
| The claim runs from the location monument on which this notice is posted |
| direction to the East end line and 750 feet in a W'ly direction to the West end line. The claim |
| boundaries are marked by six monuments, one at each corner and one at the center of each end line. The |
| location monument on which this notice is posted is situated within Section, Township 8S, |
| Range 19E, GSRB&M, Graham County, Arizona, and is approximately 3300 feet North and |
| 3, 750 feet East from the SE corner of Section 1, Township 8S, Range 18E, GSRB&M, Pinal |
| County, Arizona. |
| The undersigned claims the ground as depicted on the map which is attached to a copy of this |
| Notice of Location filed in the office of the County Recorder, Graham County, Safford, Arizona. |
| The claim has been monumented in accordance with State and Federal law. Corner and location |
| monuments are substantial posts projecting at least four feet above the ground. |
| Located, dated, and posted on the ground this215T day of _FEBRUARY, 2008. |
| Millrock Alaska LLC (Owner) |

Minex Exploration

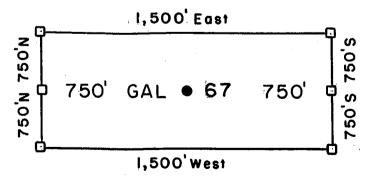
(Agent)

| SCALE | RIBE |) Conta | 9 E 6 | SSRM | ngs S |
|--------------|------------|---------|-------------|-----------|-------|
| inch | 100 | O | 00 00 | Mine | R |
| 2,000 | | | 31:2 | | 32 |
| | 36 | | | | |
| 6,900 N | 98 | | 61 | | 6.00 |
| 6,300 W | | | 6 .62 | | |
| | | | 63 | papets 80 | 81 |
| | | 29 | 64 | -82 | 83 |
| 4,500 N | | | 65 | 184 | 85 8 |
| 1) 1 3.900 M | 5 Second 6 | 333 | 4 6 9 mg 66 | 86 | 18/15 |
| 3.300 N | | | 6 | 88, | 89 |
| 1 2 306 N | 1 9 40 | 13/7/5 | 6 | 190 | 9(5 |
| 77 2 100 W | | 39 | 69 | | 193 |
| 1,500 N | 134 4/14 | 4 | 20 10 | 94 | 95 |

Graham County, AZ

All GAL Location Monuments are tied to the SE Corner of Section I, T 8 S-R 18 E, G & SRM, Pinal County, AZ.

All GAL Lode Claims are 600' x 1,500' except GAL 80,81, 114 and 115, which are 300' x 1,500'. \Box



Millrock Alaska LLC III West 16th Avenue Bristol Bay Building, 3rd Floor Anchorage, AK 99501 ■ = Location Monument 28 STATE OF STAT

Attached To And Made A Part Of GAL 67 Location Notice Page 2 Of 2

2008-03458
Page 1 of 2
Requested By: XPLORE, LLC
Wendy John, Graham County Recorder
04-25-2008 09:14 AM Recording Fee \$13.00



ARIZONA NOTICE OF LOCATION (Lode Claim)

3.L.M. AZ STATE OFFICE

2008 APR 28 A 9: 59

PHOENIX, ARIZONA

| NOTICE IS HEREBY GIVEN THAT MILLROCK ALASKA LLC, whose mailing address is 111 West |
|--|
| 16 th Avenue, Bristol Bay Building, 3 rd Floor, Anchorage, AK 99501, by its undersigned agent, makes this |
| location of the GAL Salar Sala |
| Arizona. |
| The general course of the claim is from East to West, and said claim is located within |
| ,, NE43E, quarter(s) of Section(s), Township 8S, Range 19E |
| GSRB&M, Graham County, Arizona. |
| This claim is 1500 feet in length and 600 feet in width. |
| This Notice of Location is posted on the center line of the claim. |
| The claim runs from the location monument on which this notice is posted 750 feet in a E' |
| direction to the East end line and 750 feet in a W'ly direction to the West end line. The claim |
| boundaries are marked by six monuments, one at each corner and one at the center of each end line. The |
| location monument on which this notice is posted is situated within Section, Township 8S, |
| Range 19E, GSRB&M, Graham County, Arizona, and is approximately 2,700 feet North and |
| 3,750 feet East from the SE corner of Section 1, Township 8S, Range 18E, GSRB&M, Pinal |
| County, Arizona. |
| The undersigned claims the ground as depicted on the map which is attached to a copy of this |
| Notice of Location filed in the office of the County Recorder, Graham County, Safford, Arizona. |
| The claim has been monumented in accordance with State and Federal law. Corner and location |
| monuments are substantial posts projecting at least four feet above the ground. |
| Located, dated, and posted on the ground this Z_I ST day ofFEBRUARY, 2008. |
| |
| Millrock Alaska II C (Owner) |

Ву

Millrock Alaska LLC (Owner)

Minex Exploration

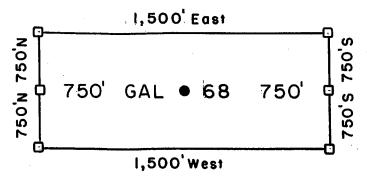
(Agent)

| | SCALE | R 18 | | Central | 19 5 | 6 8 S | SRM | |
|-----------------|-------------|--|----------|---------|---------|-----------|------|-------|
| | linch = 560 | | | 10 | 9000 | 9 | Mine | |
| | 2,000 | | | | 31.0 | | | 32 |
| | | 36 | 2) | | | | | |
| | 900 1 | 9 | 5 (5×) | | 24 | | | 5000 |
| A) 75 13/// | | 9 | | | THE THE | 61. | | 6 |
| | 306' M | | | 27 | 26 | 63 | | |
| | LOO' IN | | | | | Prospects | 80 | 81 |
| | | | | 29 | 30 | 64 | .82 | 283 |
| | 500 N | | | 3 | | 65 | 184 | 85 8 |
| | 900 N | / (() 00 () 10 () | Spring 6 | 31 | | 66 | 86 | 18/18 |
| | 300 N | | 8 | | 36 | 3,640,67 | 88. | 99 |
| | 700 N | 1 9 | (0 | 3 | 38.6 | 68 | 90 | 9(5 |
| 7/(2 | 100' 10 | | 18 | 39 | 406 | 69 | 92 | •93 |
| | ioo' N | 13. | /14 | 4 | 420 | 10 | 94 | 95 |

Graham County, AZ

All GAL Location Monuments are tied to the SE Corner of Section I, T. 8 S-R 18 E, G & SRM, Pinal County, AZ.

All GAL Lode Claims are 600' X 1,500' except GAL 80,81,#14 and LL5, which are 300' X 1,500'.



Millrock Alaska LLC III West 16th Avenue Bristol Bay Building, 3rd Floor Anchorage, AK 99501 ● = Location Monument 20 STATE OFFICE Monument

ALL MONUMENTS ARE SUBSTANTIAL POSTS, 4' ABOVE GROUND.

Attached To And Made A Part Of GAL 68 Location Notice Page 2 Of 2

2008-03459 Pase 1 of 2 Requested By: XPLORE, LLC Wendy John, Graham County Recorder 04-25-2008 09:14 AM Recording Fee \$13.00



ARIZONA NOTICE OF LOCATION (Lode Claim)

B.L.M. AZ STATE OFF

2000 APR 28 A 9:

PHOENIX, ARIZON

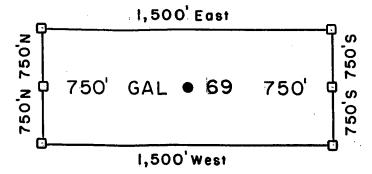
| NOTICE IS HEREBY GIVEN THAT MILLROCK ALASKA LLC, whose mailing address is 111 West |
|--|
| 16 th Avenue, Bristol Bay Building, 3 rd Floor, Anchorage, AK 99501, by its undersigned agent, makes this |
| location of the GAL 69 lode mining claim, in the Unknown Mining District, Graham County, |
| Arizona. |
| The general course of the claim is from East to West, and said claim is located within,,,, quarter(s) of Section(s), Township 8S, Range 19E, |
| GSRB&M, Graham County, Arizona. |
| This claim is 1500 feet in length and 600 feet in width. |
| This Notice of Location is posted on the center line of the claim. |
| The claim runs from the location monument on which this notice is posted 750 feet in a E'ly |
| direction to the East end line and 750 feet in a W'ly direction to the West end line. The claim |
| boundaries are marked by six monuments, one at each corner and one at the center of each end line. The |
| location monument on which this notice is posted is situated within Section, Township 8S, |
| Range 19E, GSRB&M, Graham County, Arizona, and is approximately Z, 100 feet North and |
| 3, 750 feet East from the SE corner of Section 1, Township 8S, Range 18E, GSRB&M, Pinal |
| County, Arizona. |
| The undersigned claims the ground as depicted on the map which is attached to a copy of this |
| Notice of Location filed in the office of the County Recorder, Graham County, Safford, Arizona. |
| The claim has been monumented in accordance with State and Federal law. Corner and location |
| monuments are substantial posts projecting at least four feet above the ground. |
| Located, dated, and posted on the ground this215T day of _FEBRUARY_, 2008. |
| Millrock Alaska LLC (Owner) By(Agent) Minex Exploration |

| | ALE | RIB | | Contail P | 19 F | 6.8 | SRM | ugs | (1008 |
|-------------|--|----------|---|-----------|---|-----------------|--|------------|---|
| | 16b = | | | 0 | \$000 \ \ \ \ \ \ \ \ \ \ \ \ \ \ \ \ \ \ | | Mine | | R. |
| ₹ 2, | 00 | | | | 31:0 | | ////////////////////////////////////// | 32 | |
| | | 36 | | | Lai | | | | N. A. |
| 6,904 | | | \$ 06 0 0 0 0 0 0 0 0 0 0 0 0 0 0 0 0 0 0 | | 24 | 61- | 988 | 15,000 | 7 |
| 6.50 C | | | | 25 | | 62 • | | N/4/11/1/2 | E E |
| 570 | 199111112 | | | 27 | 28 | 63 Prospects | 80 | 81 | |
| 5,100 | | | | 37 | 30 | 64 | 82 | 203 | |
| 3.90 | | 5 | 6 | | 34 print | 66 | 84 | 85 7 8 | 3 |
| 3.300 | | Z | 3 | 35 | 36 | 46.7 | 88. | 89 | 3 |
| 1 270 | | 1 9 | /(o | 77/5 | 38,6 | 68(| 90 | 9 5 | के |
| 2100 | $\mathbf{v} \approx 0.01 \times 10^{-2}$ | | 1)2 | 39 | 40 | 69 | 92 | 93 | 7// |
| 1,500 | 100 | 136 | 4 | | 42 | | 94 | 95 | |

Graham County, AZ

All GAL Location Monuments are tied to the SE Corner of Section 1, T. 8 S-R 18 E, G & SRM, Pinal County, AZ.

All GAL Lode Claims are 600' X 1,500' except GAL 80,81,114 and LL5, which are 300' X 1,500'.



Millrock Alaska LLC III West 16th Avenue Bristol Bay Building, 3rd Floor Anchorage, AK 99501

> Attached To And Made A Part Of GAL 69 Location Notice Page 2 Of 2

2008-03460
Pase 1 of 2
Requested By: XPLORE, LLC
Wendy John, Graham County Recorder
04-25-2008 09:14 AM Recording Fee \$13.00



ARIZONA NOTICE OF LOCATION (Lode Claim)

| NOTICE IS HEREBY GIVEN THAT MILLROCK ALASKA LLC, whose mailing address is 111 West |
|---|
| 16 th Avenue, Bristol Bay Building, 3 rd Floor, Anchorage, AK 99501, by its undersigned agent, makes this |
| location of the GALlode mining claim, in the Unknown Mining District, Graham County, |
| Arizona. |
| The general course of the claim is from East to West, and said claim is located within |
| ,, <u>5E</u> , quarter(s) of Section(s) <u>6</u> , Township 8S, Range 19E, |
| GSRB&M, Graham County, Arizona. |
| This claim is 1500 feet in length and 600 feet in width. |
| This Notice of Location is posted on the center line of the claim. |
| The claim runs from the location monument on which this notice is posted 750 feet in a E'ly |
| direction to the East end line and 750 feet in a W'ly direction to the West end line. The claim |
| boundaries are marked by six monuments, one at each corner and one at the center of each end line. The |
| location monument on which this notice is posted is situated within Section, Township 8S, |
| Range 19E, GSRB&M, Graham County, Arizona, and is approximately <u>1500</u> feet North and |
| 3,750 feet East from the SE corner of Section 1, Township 8S, Range 18E, GSRB&M, Pinal |
| County, Arizona. |
| The undersigned claims the ground as depicted on the map which is attached to a copy of this |
| Notice of Location filed in the office of the County Recorder, Graham County, Safford, Arizona. |
| The claim has been monumented in accordance with State and Federal law. Corner and location |
| monuments are substantial posts projecting at least four feet above the ground. |
| Located, dated, and posted on the ground thisZI ST day of _FEBRUARY_, 2008. |
| Millrock Alaska LLC (Owner) |
| |

Minex Exploration

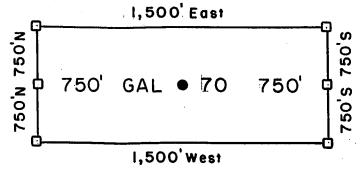
(Agent)

| | SCALE | | 7 18 | | Conta | 19 É | 6.8 | SRM | mgs | |
|-----|--------------------|--------|------|----------|------------|----------|---------------|------|----------------------------|-------|
| | inch- | \$ 600 | | | | 3000 S | 100 | Mine | | |
| | 2,000 | | 36 | | | 31.8 | | | 32 | |
| | 6,900' N | | | 3 | | lai | 61. | 9 | 5000 | |
| 562 | 6,300 N | | | 4.8 | P 5 | 26 | 62. | | 6 | |
| | 5-700 N | | | | 27 | 28 | 63 Prospe6 | 80 | 181 1 €83 | |
| | 4,500 N | | | | | | 65 | 184 | 85 | 8 |
| | 3,900 N 3,300 N | | 5 | Spring 6 | 30 | 3 Sprink | 66 • | 86. | 11/87 | S |
| | 3,300 N 2,700 N | | B | | | 36 | 68 | 98 | •89 •9(| 5 |
| | \$100, M | | | •) 2 | 39 | 40 | 69 | 92 | 93 | 57/// |
| | 1,500 | | 134 | | | | | 94 | 95 | |

Graham County, AZ

All GAL Location Monuments are tied to the SE Corner of Section I, T. 8 S-R 18 E, G & SRM, Pinal County, AZ.

All GAL Lode Claims are 600' X 1,500' except GAL 80 81,114 and 115, which are 300' X 1,500'.



Millrock Alaska LLC III West 16th Avenue Bristol Bay Building, 3rd Floor Anchorage, AK 99501

- = Location Monument
- □ = Claim Corner/End Center

Monument

ALL MONUMENTS ARE SUBSTAN-TIAL POSTS, 4' ABOVE GROUND.

Attached To And Made A Part Of GAL 70 Location Notice Page 2 Of 2

A COLOR OF THE COL

2008-03461 Page 1 of 2 Requested By: XPLORE, LLC

Wendy John, Graham County Recorder 04-25-2008 09:14 AM Recording Fee \$13.00





ARIZONA NOTICE OF LOCATION (Lode Claim)

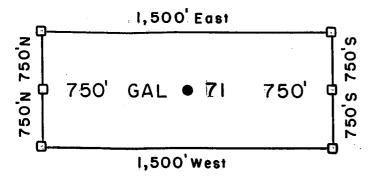
| NOTICE IS HEREBY GIVEN THAT MILLROCK ALASKA LLC, whose mailing address is 111 West |
|---|
| 16 th Avenue, Bristol Bay Building, 3 rd Floor, Anchorage, AK 99501, by its undersigned agent, makes this |
| location of the GALlode mining claim, in the Unknown Mining District, Graham County, |
| Arizona. |
| The general course of the claim is from East to West, and said claim is located within |
| , <u>5E</u> , quarter(s) of Section(s) <u>6</u> , Township 8S, Range 19E, |
| GSRB&M, Graham County, Arizona. |
| This claim is 1500 feet in length and 600 feet in width. |
| This Notice of Location is posted on the center line of the claim. |
| The claim runs from the location monument on which this notice is posted 7,50 feet in a E'ly |
| direction to the East end line and 750 feet in a W'ly direction to the West end line. The claim |
| boundaries are marked by six monuments, one at each corner and one at the center of each end line. The |
| location monument on which this notice is posted is situated within Section, Township 8S, |
| Range 19E, GSRB&M, Graham County, Arizona, and is approximately 900 feet North and |
| 3,750 feet East from the SE corner of Section 1, Township 8S, Range 18E, GSRB&M, Pinal |
| County, Arizona. |
| The undersigned claims the ground as depicted on the map which is attached to a copy of this |
| Notice of Location filed in the office of the County Recorder, Graham County, Safford, Arizona. |
| The claim has been monumented in accordance with State and Federal law. Corner and location |
| monuments are substantial posts projecting at least four feet above the ground. |
| Located, dated, and posted on the ground this215T day of _FEBRUARY, 2008. |
| |
| Millrock Alaska LLC (Owner) |
| By (Agent) |
| Minex Exploration |

| 1,500 | N | 34 / 14 | 3 4. 5500000000000000000000000000000000000 | 32 | | 194 |) 95 ///// |
|-------------|---|-------------|---|--------------|-------------|-----------|-------------------|
| 900 | N | 5. 6 | 43. | 44 Spring | 300 | 96 | 97 |
| 300 | N | Ruins 18 | 45 | 46 | 72 | 98 | 99 |
| 300 | S Creek | 9 BM 424520 | 47 | 48 | C5288 | 100 | 101 13- |
| 900 | | 214 22 | 49. | 50 • | 74 | 102 | • 03 3 |
| 1500 M | | | 5/5/ | 52 | 150 | 104 | 105 13 |
| 2,100 | | | 153 | 5 4. | 76 9 anyon | •106 | 107 13 |
| 2.700 | | 210 | -155 | 56.7 | | •108 | 8 e01 |
| 3,300 | \$ 1500 | | 5 7 | 58 | 78 | PIIO III | |
| 3,900 | *************************************** | | 59 • | 60. | 79 | • 112 113 | |
| Sormo | | | | | | | |
| | ALE | | 4798 S. wing | 200 <u>0</u> | 50. F | 20 | 8 2 |
| Walter Valx | 16h = 1000 | | 9 6 | 5465 × | 00 D | 2000 | 6,750 |
| RI8 E | ,68,5 | RM | R | 19 E, | GB | RM | |
| | | | | | | | |

Graham County, AZ

All GAL Location Monuments are tied to the SE Corner of Section 1, I.8 S-R 18 E, G & SRM, Pinal County, AZ.

All GAL Lode Claims are 600' X 1,500' except GAL 80,81,114 and 115, which are 300' X 1,500'.



Millrock Alaska LLC III West 16th Avenue Bristol Bay Building, 3rd Floor Anchorage, AK 99501 ■ = Location Monument 28 STATE OF FINE OF FIN

Attached To And Made A Part Of GAL 71 Location Notice Page 2 Of 2



2008-03462
Pase 1 of 2
Requested By: XPLORE, LLC
Wendy John, Graham County Recorder
04-25-2008 09:14 AM Recording Fee \$13.00



ARIZONA NOTICE OF LOCATION (Lode Claim)

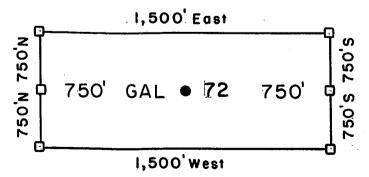
ZUOB APR 28 A IO: O
PHOENIX, ARIZONA

| NOTICE IS HEREBY GIVEN THAT MILLROCK ALASKA LLC, whose mailing address is 111 West |
|---|
| 16 th Avenue, Bristol Bay Building, 3 rd Floor, Anchorage, AK 99501, by its undersigned agent, makes this |
| location of the GAL lode mining claim, in the Unknown Mining District, Graham County, |
| Arizona. |
| The general course of the claim is from East to West, and said claim is located within, |
| ,, <u>5 E</u> , quarter(s) of Section(s), Township 8S, Range 19E, |
| GSRB&M, Graham County, Arizona. |
| This claim is 1500 feet in length and 600 feet in width. |
| This Notice of Location is posted on the center line of the claim. |
| The claim runs from the location monument on which this notice is posted 750 feet in a E'ly |
| direction to the East end line and 750 feet in a W'ly direction to the West end line. The claim |
| boundaries are marked by six monuments, one at each corner and one at the center of each end line. The |
| location monument on which this notice is posted is situated within Section, Township 8S, |
| Range 19E, GSRB&M, Graham County, Arizona, and is approximately |
| 3, 750 feet East from the SE corner of Section 1, Township 8S, Range 18E, GSRB&M, Pinal |
| County, Arizona. |
| The undersigned claims the ground as depicted on the map which is attached to a copy of this |
| Notice of Location filed in the office of the County Recorder, Graham County, Safford, Arizona. |
| The claim has been monumented in accordance with State and Federal law. Corner and location |
| monuments are substantial posts projecting at least four feet above the ground. |
| Located, dated, and posted on the ground this |
| |
| Millrock Alaska LLC (Owner) |
| By(Agent) |
| Minex Exploration |

| 1.500 N | 134 | 335 MAHAN | | MAPPE ONUK | (1) (1) (1) (1) (1) (1) (1) (1) (1) (1) | |
|----------|---------------------|------------------|-----------|------------|---|---|
| 900 N | 15 16 8 | 434 | 44 Spring | 1000 | 96 | 97 |
| 300 N | Ruins 18 | 45 | 46 | 72. | 98 | ?99 |
| 300's | ree 1 9 8 M 42452 0 | 47.0 | 48 • | 73 9 5288 | 1000 | 101 13 |
| 900 S | 214 22 | 490 | 50 | 74 | 102 | •103 13 |
| 500 5 | | 5 | 52 | 75 | 104 | 105 13 |
| 2,100 \$ | ~ (W) x (W) | 53 | 540 | 76.9 anyo | n • 106 | 107 113 |
| 2,700 \$ | 0000 | 755 | 56.7 | 333 | •108 | 109 8 |
| 3,300 s | 2016 | 57 | 58 | 78 | ALIO II | 8 |
| 3,900 \$ | | 59 • | 60• | 79 | • 12 N | |
| | | | | | | |
| SCALE | Tradition 1 | 4798 S'iui '8 | ш | m. | (L | <u> </u> |
| linch = | | | 200 | 200 | 7520 | 8 8 6 6 6 6 6 6 6 6 6 6 6 6 6 6 6 6 6 6 |
| 2.000 | | 3 | 5405 X | | | S |
| TO E, S | N/DIXIND | 沙人人 | IDE, | いる。 | DHM | |

Graham County, AZ

All GAL Location Monuments are tied to the SE Corner of Section I, T. 8 S-R 18 E, G & SRM, Pinal County, AZ.



Millrock Alaska LLC III West 16th Avenue Bristol Bay Building, 3rd Floor Anchorage, AK 99501

> ALL MONUMENTS ARE SUBSTAN-TIAL POSTS, 4' ABOVE GROUND.

Attached To And Made A Part Of GAL 72 Location Notice Page 2 Of 2



2008-03463 Page 1 of 2 Requested By: XPLORE, LLC Wends John, Graham Counts Recorder 04-25-2008 09:14 AM Recordins Fee \$13.00



ARIZONA NOTICE OF LOCATION (Lode Claim)

PINDENIX, ARIZOMA

| 44.498 |
|---|
| NOTICE IS HEREBY GIVEN THAT MILLROCK ALASKA LLC, whose mailing address is 111 West |
| 16 th Avenue, Bristol Bay Building, 3 rd Floor, Anchorage, AK 99501, by its undersigned agent, makes this |
| location of the GAL lode mining claim, in the Unknown Mining District, Graham County, |
| Arizona. |
| The general course of the claim is from East to West, and said claim is located within, |
| ,,, quarter(s) of Section(s), Township 8S, Range 19E, |
| GSRB&M, Graham County, Arizona. |
| This claim is 1500 feet in length and 600 feet in width. |
| This Notice of Location is posted on the center line of the claim. |
| The claim runs from the location monument on which this notice is posted 750 feet in a E'ly |
| direction to the East end line and 7.50 feet in a W'ly direction to the West end line. The claim |
| boundaries are marked by six monuments, one at each corner and one at the center of each end line. The |
| location monument on which this notice is posted is situated within Section, Township 8S, |
| Range 19E, GSRB&M, Graham County, Arizona, and is approximately 300 feet South and |
| 3,750 feet East from the SE corner of Section 1, Township 8S, Range 18E, GSRB&M, Pinal |
| County, Arizona. |
| The undersigned claims the ground as depicted on the map which is attached to a copy of this |
| Notice of Location filed in the office of the County Recorder, Graham County, Safford, Arizona. |
| The claim has been monumented in accordance with State and Federal law. Corner and location |
| monuments are substantial posts projecting at least four feet above the ground. |
| Located, dated, and posted on the ground this |
| |
| Millrock Alaska LLC (Owner) |

Minex Exploration

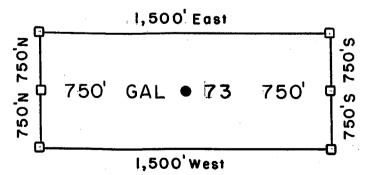
(Agent)

| 1,500 N | 130 16 16 | 345 | | | K(14.94 %) | | //(((|
|-----------|-----------|---|---------------|---------|------------|-------|-------------|
| 900' N | 5-1/16 | 43. | 44 Sprin | 200 | 96 | 97 | |
| 300 N | Rums | 45 | 46. | 72 · | 98 | 99 | S |
| 300'8 | Creek 19 | 0 47 | 48. | 73 | •000 | •101 | 134 |
| 900' 5 | 21-1-22 | 49 | 50 | 74 | 102 | • 103 | 13! |
| 500 5 | | 5.5 | 52 | 75 | 7.104 | •105 | 3 |
| 2,100'5 | | *************************************** | 544 | 76.9 nx | on • 106 | 107 | 13 |
| 2,700 \$ | 2 0 0 | 155 | 56.7 | | •108 | 109 | 8 |
| 3,300's | | 5 7 | 58 | 78 | 10 | | |
| 3,900 \$ | | 59 ♦ | 60• | 79• | -112 H | 3 • 0 | .8%. ' } |
| | | | | | | | |
| SCALE | | 4798 S шид | 25 00 E | | 20 | 2 2 E | S . |
| 2,000 | | 000 | 5465 X | 5200 | 2000 | 6 C | ao |
| R 18 E, G | 8/SRM= | R | 19 E | , G 8 | SRM | 3) (8 | |

GAL 23-137 Lode Claims - Located February 21,2008

All GAL Location Monuments are tied to the SE Corner of Section I, T. 8 S-R 18 E, G & SRM, Pinal County, AZ.

All GAL Lode Claims are 600' X 1,500' except GAL 80,81,114 and 115, which are 300' X 1,500'.



Millrock Alaska LLC III West 16th Avenue Bristol Bay Building, 3rd Floor Anchorage, AK 99501

- = Location Monument
- □ = Claim Corner/End Center

Monument

ALL MONUMENTS ARE SUBSTAN-TIAL POSTS, 4' ABOVE GROUND.

Attached To And Made A Part Of GAL 73 Location Notice Page 2 Of 2

(Agent)



2008-03464

Pase 1 of 2
Requested By: XPLORE, LLC
Wendy John, Graham County Recorder
04-25-2008 09:14 AM Recording Fee \$13.00

ARIZONA NOTICE OF LOCATION (Lode Claim)

2000 APR 28 A IO: I
PHOENIX, ARIZONA

| NOTICE IS HEREBY GIVEN THAT MILLROCK ALASKA LLC, whose mailing address is 111 West |
|---|
| 16 th Avenue, Bristol Bay Building, 3 rd Floor, Anchorage, AK 99501, by its undersigned agent, makes this |
| location of the GAL lode mining claim, in the Unknown Mining District, Graham County |
| Arizona. |
| The general course of the claim is from East to West, and said claim is located within |
| ,,, quarter(s) of Section(s), Township 8S, Range 19E, |
| GSRB&M, Graham County, Arizona. |
| This claim is 1500 feet in length and 600 feet in width. |
| This Notice of Location is posted on the center line of the claim. |
| The claim runs from the location monument on which this notice is posted 750 feet in a E'ly |
| direction to the East end line and 750 feet in a W'ly direction to the West end line. The claim |
| boundaries are marked by six monuments, one at each corner and one at the center of each end line. The |
| location monument on which this notice is posted is situated within Section, Township 8S, |
| Range 19E, GSRB&M, Graham County, Arizona, and is approximately 900 feet South and |
| 3,750 feet East from the SE corner of Section 1, Township 8S, Range 18E, GSRB&M, Pinal |
| County, Arizona. |
| The undersigned claims the ground as depicted on the map which is attached to a copy of this |
| Notice of Location filed in the office of the County Recorder, Graham County, Safford, Arizona. |
| The claim has been monumented in accordance with State and Federal law. Corner and location |
| monuments are substantial posts projecting at least four feet above the ground. |
| Located, dated, and posted on the ground this 215T day of FEBRUARY, 2008. |
| Millrock Alaska LLC (Owner) |
| Williock Alaska LEC (Owner) |
| |

Minex Exploration

| 1,500 N | 130 | 35 556 | #2 <u>*</u> | 169970\\U | (1/2943) |)• 95 /// |
|----------|---------------------|---------------|-------------|-----------|-----------|------------------|
| 900 N | 15.4 16 | 434 | 44 Spring | 1000 | 96 | 97 |
| 300 N | Ruins | 45 | 46 | 72. | 98 | •99 |
| 300's | Creek 19 BM 42452 0 | 47 | 48 | 73 | •000 | *101 13 |
| 900 \$ | 214 22 | 40 | 50 | 74 | •102 | 003 |
| 1500 S | | 5.5 | 52 | 75 | 104 | ·105 H3 |
| 2,100 \$ | | 4000 5 3 | 5 4 | 76 Gany | | 107 113 |
| 2,700 \$ | 12 000 | 155 | 7 | 779 | 108 | 109 8 |
| 3,300 s | 720/00/1/ | 57 | 58 | 78 | 0 | |
| 3,900 | | 59 • | 60• | 79 | [•112 11 | 3 |
| | | | | | 777 | |
| SCALE | | 4798 S'ung | u | u V | 20 | L L |
| I Jack = | | - Q | 200 | .0 29 | 250 | 8 |
| 2,000 | 8 | 8 | 5465 X | 7.00 | | |
| THO L, U | B/SRM>I | 以内 | ISE, | G 8 | DIM | |

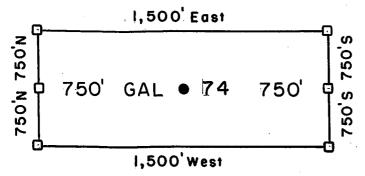
GAL 23-137 Lode Claims - Located February 21,2008

Graham County, AZ

All GAL Location Monuments are tied to the SE Corner of Section I,

T.8 S-R 18 E, G & SRM, Pinal County, AZ.

All GAL Lode Claims are 600' X 1,500' except GAL 多0,多1, 14 and 15, which are 300' X 1,500'.



Millrock Alaska LLC III West 16th Avenue Bristol Bay Building, 3rd Floor Anchorage, AK 99501 ● = Location Monument ATE OF ATE OF

ALL MONUMENTS ARE SUBSTAN-TIAL POSTS, 4' ABOVE GROUND.

Attached To And Made A Part Of GAL 74 Location Notice Page 2 Of 2

2008-03465
Pase 1 of 2
Requested Bs: XPLORE, LLC
Wends John, Graham County Recorder
04-25-2008 09:14 AM Recordins Fee \$13.00



ARIZONA NOTICE OF LOCATION (Lode Claim)

21.M. AZ STATE OFFICE

2000 APR 28 A 10: 02

PHOENIX, ARIZONA

| NOTICE IS HEREBY GIVEN THAT MILLROCK ALASKA LLC, whose mailing address is 111 West |
|---|
| 16 th Avenue, Bristol Bay Building, 3 rd Floor, Anchorage, AK 99501, by its undersigned agent, makes this |
| location of the GAL lode mining claim, in the Unknown Mining District, Graham County, |
| Arizona. |
| The general course of the claim is from East to West, and said claim is located within, |
| ,,,, |
| GSRB&M, Graham County, Arizona. |
| This claim is 1500 feet in length and 600 feet in width. |
| This Notice of Location is posted on the center line of the claim. |
| The claim runs from the location monument on which this notice is posted 750 feet in a E'ly |
| direction to the East end line and 750 feet in a W'ly direction to the West end line. The claim |
| boundaries are marked by six monuments, one at each corner and one at the center of each end line. The |
| location monument on which this notice is posted is situated within Section, Township 8S, |
| Range 19E, GSRB&M, Graham County, Arizona, and is approximately feet South and |
| 3, 750 feet East from the SE corner of Section 1, Township 8S, Range 18E, GSRB&M, Pinal |
| County, Arizona. |
| The undersigned claims the ground as depicted on the map which is attached to a copy of this |
| Notice of Location filed in the office of the County Recorder, Graham County, Safford, Arizona. |
| The claim has been monumented in accordance with State and Federal law. Corner and location |
| monuments are substantial posts projecting at least four feet above the ground. |
| Located, dated, and posted on the ground this 21 ^{5T} day of FEBRUARY, 2008. |
| |
| Millrock Alaska LLC (Owner) |
| |
| By Al (Agent) |

Minex/Exploration

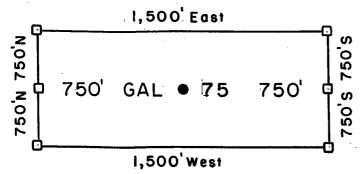
| 1,500 N | 130 | 1345 MINN | | 1697 ONU | W 94 | |
|---------------|---------------------|--|-----------|----------|----------|--------------------------|
| 900' N | 15 V6 | 439 | 44 Spring | 100 | 96 | 97 |
| 300 N | Rums | 45 | 46. | 72. | 98 | •99 |
| 300'8 | Oreels 19 BM 424520 | 147 | 48 | 73 05288 | •000 | 101 13 |
| 900 5 | 21-1- 22 | 49 | 50 | 74 | 102 | •103 13! |
| 300 3 | | 0.51 | 52 | 75 | -104 | •105 13 |
| 2,100'5 | | 53 | 5 | 76 9 any | on • 106 | 107 13 |
| 2,700 5 | 12 000 | A PAIN THE | 56.7 | 77 | 108 | 109 8 |
| 5,306' s | 220/67/2 | 5 7 | 58 | 78 | 101 | 8 |
| 3,900 \$ | | 59 | 60. | 79 | -112 | |
| Some Services | | | | | 7715 | |
| SCALE | | 4798 S W 29 | ш | n V | 20 | L L |
| linch = | | 9 | 25.0 | 000 | No > | 6,750 |
| 2,000 | RSRM | | 5468X | C O | e Day | ` \$\\ S ` |
| TO L, O | | The state of the s | | , U A | | |

GAL 23-137 Lode Claims - Located February 21,2008

Graham County, AZ

All GAL Location Monuments are tied to the SE Corner of Section I, IT.8 S-R 18 E, G & SRM, Pinal County, AZ.

All GAL Lode Claims are 600' X 1,500' except GAL 380, \$1,\$14 and \$15, which are 300' X 1,500'.



Millrock Alaska LLC III West 16th Avenue Bristol Bay Building, 3rd Floor Anchorage, AK 99501 ● = Location Monument → (20) □ = Claim Corner/End Center: (20) Monument

> ALL MONUMENTS ARE SUBSTAN-TIAL POSTS, 4' ABOVE GROUND.

Attached To And Made A Part Of GAL **75** Location Notice Page 2 Of 2



2008-13466
Page 1 of 2
Requested By: XPLORE, LLC
Wendy John, Graham County Recorder
04-25-2008 09:14 AM Recording Fee \$13.00

ARIZONA NOTICE OF LOCATION (Lode Claim)

2008 APR 28 A 10: 02
PHOENIX, ARIZONA

| NOTICE IS HEREBY GIVEN THAT MILLROCK ALASKA LLC, whose mailing address is 111 West |
|---|
| 16 th Avenue, Bristol Bay Building, 3 rd Floor, Anchorage, AK 99501, by its undersigned agent, makes this |
| location of the GAL lode mining claim, in the Unknown Mining District, Graham County, |
| Arizona. |
| The general course of the claim is from East to West, and said claim is located within |
| ,,,, quarter(s) of Section(s), Township 8S, Range 19E, |
| GSRB&M, Graham County, Arizona. |
| This claim is 1500 feet in length and 600 feet in width. |
| This Notice of Location is posted on the center line of the claim. |
| The claim runs from the location monument on which this notice is posted |
| direction to the East end line and 750 feet in a W'ly direction to the West end line. The claim |
| boundaries are marked by six monuments, one at each corner and one at the center of each end line. The |
| location monument on which this notice is posted is situated within Section, Township 8S, |
| Range 19E, GSRB&M, Graham County, Arizona, and is approximately 2, 100 feet South and |
| 3,750 feet East from the SE corner of Section 1, Township 8S, Range 18E, GSRB&M, Pinal |
| County, Arizona. |
| The undersigned claims the ground as depicted on the map which is attached to a copy of this |
| Notice of Location filed in the office of the County Recorder, Graham County, Safford, Arizona. |
| The claim has been monumented in accordance with State and Federal law. Corner and location |
| monuments are substantial posts projecting at least four feet above the ground. |
| Located, dated, and posted on the ground this 215T day of FEBRUARY, 2008. |
| |
| Millrook Alaskatt C (Ourse) |

Millrock Alaska/LLC (Owner

Minex Exploration

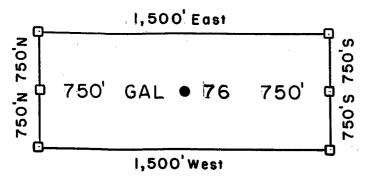
(Agent)

| 1,500 | N | 136- | | | | (NEPA ONU | K1 0 9 4 3 2 | 7 .95 |
|--------------|---|---|--|--------------|----------|-----------|--------------|--------------|
| 900 | N | 15. | 6/16/18 | 434 | 44 Sprin | | 96 | 97 |
| 300 | N | | Ruins | 8 45 | 46 | 72. | 98 | •99 |
| 300 | 8 | creek 19 | X BM, 4245 | 0 47 | 48 | 73 | •000 | *101 13 |
| 900 | 9 | 219 | . 32 | 49 | 50 • | 74 | •103 | • 103 13: |
| 1,500 | | | | 8 9.51 | 58 | 75 | 104 | •105 13 |
| 2,100 | S | | | 1000 | | 76 9 any | • 106 | 107 13 |
| 14 12 15 | | 12 / 0 | | | 3 - 9 M | 273 | 108 | 109 8 |
| البير سي | いこと、これ | 520/60 | | 5 7 × 520 | -1 | 78 | | |
| 3,900 | | | 3/3/ | > 59 • | 60• | 79 | [• 112] II | 3 |
| | | | | | | 34 | T 2115 | |
| SC | ALE | | 4 | 4798 Sung | u v | , m. V | | in the |
| | ジョンヘン | | | and his | 200 | 2 | 7250 | 8 8 |
| 2,0 | | | | -00 | 5465 X | 5500 | | S |
| o F | , 0 | Ø//Sh | (M) | , 187 K | , ISE | , 6 B | SHM | |
| | 900 300 300 3,00 3,900 3,900 | 960' N 300' S 300' S 2,100' S 2,700 S 3,900' S 3,900' S | 900' N 15. 300' S 0. 19. 900' S 12. 2,700 S 12. 3,900' S 3,900' | 900' N | 960' N | 900 N | 960 N | 960' N |

GAL 23-137 Lode Claims - Located February 21,2008

All GAL Location Monuments are tied to the SE Corner of Section I, T. 8 S-R 18 E, G & SRM, Pinal County, AZ.

All GAL Lode Claims are 600' X 1,500' except GAL 80,81,114 and LL5, which are 300' X 1,500'.



Millrock Alaska LLC III West 16th Avenue Bristol Bay Building, 3rd Floor Anchorage, AK 99501 ■ = Location Monument ZSTAN
Claim Corner/End Center VI

Monument © FE

ALL MONUMENTS PRE SUBSTAN
TIAL POSTS, 4' ABOVE GROUND.

Attached To And Made A Part Of GAL 76 Location Notice Page 2 Of 2

| 1995 | 1995 | 1995 | 1995 | 1995 | 1995 | 1995 | 1995 | 1995 | 1995 | 1995 | 1995 | 1995 | 1995 | 1995 | 1995 | 1995 | 1995 | 1995 | 1995 | 1995 | 1995 | 1995 | 1995 | 1995 | 1995 | 1995 | 1995 | 1995 | 1995 | 1995 | 1995 | 1995 | 1995 | 1995 | 1995 | 1995 | 1995 | 1995 | 1995 | 1995 | 1995 | 1995 | 1995 | 1995 | 1995 | 1995 | 1995 | 1995 | 1995 | 1995 | 1995 | 1995 | 1995 | 1995 | 1995 | 1995 | 1995 | 1995 | 1995 | 1995 | 1995 | 1995 | 1995 | 1995 | 1995 | 1995 | 1995 | 1995 | 1995 | 1995 | 1995 | 1995 | 1995 | 1995 | 1995 | 1995 | 1995 | 1995 | 1995 | 1995 | 1995 | 1995 | 1995 | 1995 | 1995 | 1995 | 1995 | 1995 | 1995 | 1995 | 1995 | 1995 | 1995 | 1995 | 1995 | 1995 | 1995 | 1995 | 1995 | 1995 | 1995 | 1995 | 1995 | 1995 | 1995 | 1995 | 1995 | 1995 | 1995 | 1995 | 1995 | 1995 | 1995 | 1995 | 1995 | 1995 | 1995 | 1995 | 1995 | 1995 | 1995 | 1995 | 1995 | 1995 | 1995 | 1995 | 1995 | 1995 | 1995 | 1995 | 1995 | 1995 | 1995 | 1995 | 1995 | 1995 | 1995 | 1995 | 1995 | 1995 | 1995 | 1995 | 1995 | 1995 | 1995 | 1995 | 1995 | 1995 | 1995 | 1995 | 1995 | 1995 | 1995 | 1995 | 1995 | 1995 | 1995 | 1995 | 1995 | 1995 | 1995 | 1995 | 1995 | 1995 | 1995 | 1995 | 1995 | 1995 | 1995 | 1995 | 1995 | 1995 | 1995 | 1995 | 1995 | 1995 | 1995 | 1995 | 1995 | 1995 | 1995 | 1995 | 1995 | 1995 | 1995 | 1995 | 1995 | 1995 | 1995 | 1995 | 1995 | 1995 | 1995 | 1995 | 1995 | 1995 | 1995 | 1995 | 1995 | 1995 | 1995 | 1995 | 1995 | 1995 | 1995 | 1995 | 1995 | 1995 | 1995 | 1995 | 1995 | 1995 | 1995 | 1995 | 1995 | 1995 | 1995 | 1995 | 1995 | 1995 | 1995 | 1995 | 1995 | 1995 | 1995 | 1995 | 1995 | 1995 | 1995 | 1995 | 1995 | 1995 | 1995 | 1995 | 1995 | 1995 | 1995 | 1995 | 1995 | 1995 | 1995 | 1995 | 1995 | 1995 | 1995 | 1995 | 1995 | 1995 | 1995 | 1995 | 1995 | 1995 | 1995 | 1995 | 1995 | 1995 | 1995 | 1995 | 1995 | 1995 | 1995 | 1995 | 1995 | 1995 | 1995 | 1995 | 1995 | 1995 | 1995 | 1995 | 1995 | 1995 | 1995 | 1995 | 1995 | 1995 | 1995 | 1995 | 1995 | 1995 | 1995 | 1995 | 1995 | 1995 | 1995 | 1995 | 1995 | 1995 | 1995 | 1995 | 1995 |

2008-03467
Pase 1 of 2
Requested By: XPLORE, LLC
Wendy John, Graham County Recorder
04-25-2008 09:14 AM Recording Fee \$13.00



L.M. AZ STATE OFFICE

ON APR 28 A IO: 02

PHOENIX, ARIZONA

ARIZONA NOTICE OF LOCATION (Lode Claim)

| NOTICE IS HEREBY GIVEN THAT MILLROCK ALASKA LLC, whose mailing address is 111 West |
|---|
| 16 th Avenue, Bristol Bay Building, 3 rd Floor, Anchorage, AK 99501, by its undersigned agent, makes this |
| location of the GAL lode mining claim, in the Unknown Mining District, Graham County, |
| Arizona. |
| The general course of the claim is from East to West, and said claim is located within, |
| ,, NE43E, quarter(s) of Section(s), Township 8S, Range 19E, |
| GSRB&M, Graham County, Arizona. |
| This claim is 1500 feet in length and 600 feet in width. |
| This Notice of Location is posted on the center line of the claim. |
| The claim runs from the location monument on which this notice is posted 750 feet in a E'ly |
| direction to the East end line and 750 feet in a W'ly direction to the West end line. The claim |
| boundaries are marked by six monuments, one at each corner and one at the center of each end line. The |
| location monument on which this notice is posted is situated within Section, Township 8S, |
| Range 19E, GSRB&M, Graham County, Arizona, and is approximately <u>Z, 700</u> feet South and |
| 3,750 feet East from the SE corner of Section 1, Township 8S, Range 18E, GSRB&M, Pinal |
| County, Arizona. |
| The undersigned claims the ground as depicted on the map which is attached to a copy of this |
| Notice of Location filed in the office of the County Recorder, Graham County, Safford, Arizona. |
| The claim has been monumented in accordance with State and Federal law. Corner and location |
| monuments are substantial posts projecting at least four feet above the ground. |
| Located, dated, and posted on the ground this 215T day of FEBRUARY, 2008. |
| |
| Millrock Alaska LLC (Owner) |
| |
| By(Agent) |
| Minex Exploration |

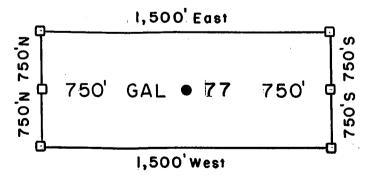
| 1,500 N | 13. | 3450 | | 177970 | (1) (1) (1) | m *95 W(((|
|-------------------|-------------------------|---|------------|------------------|-------------|-------------------|
| 900 N | 15. 16.8 | 439 | 44 · Sprin | 1000 | 96 | 97 |
| 300 N | Ruins 8 | 45 | 46. | 72. | • 98 | 99 |
| 300'8 | Or ee 1 19 8 BM 42452 0 | 47 | 48• | 73 | •000 | 101 13- |
| 900 5 | 214 22 | 49. | 50 | 74 | 102 | • 03 3 |
| 300 | | -51 | 52 | 75 | 104 | 105 13 |
| 2,100 | | 1800 | 54 | 76 Gany | | 107 113 |
| 400 2,700 5 | 12 .00 | 3)\\\\\\\\\\\\\\\\\\\\\\\\\\\\\\\\\\\\ | 7 | | 108 | 8 601 |
| 3,300'S | J201160 16 16 | 5 7 520 | 58 | 78 | 1 | 8 |
| 3,900 8 | | 59.♦ | 60• | 79 | -112 | |
| Sommon A Colonia | | j (1) | | J. A. | ((()) | |
| SCALE | | 4798 S ني S | <u>.</u> ш | , in S | 20 E | L L |
| inch = | | 0 2 1 | 220 | 0 0 0 0 | 20% c / | |
| 2,000 7 D 10 E | A CRM | | 5465 X | | | |
| | | ISA D | | , UTON | | 製造一位 |

GAL 23-137 Lode Claims - Located February 21,2008

Graham County, AZ

All GAL Location Monuments are tied to the SE Corner of Section I, T.8 S-R I8 E, G & SRM, Pinal County, AZ.

All GAL Lode Claims are 600' X 1,500' except GAL 80 81,714 and 115, which are 300' X 1,500'.



Millrock Alaska LLC III West 16th Avenue Bristol Bay Building, 3rd Floor Anchorage, AK 99501 ■ = Location Monument 20 STATE OF THE STATE

Attached To And Made A Part Of GAL 77 Location Notice Page 2 Of 2

2002-03468

Pase 1 of 2 Requested Bs: XPLORE, LLC Wends John, Graham Counts Recorder 04-25-2008 09:14 AM Recordins Fee \$13.00



ARIZONA NOTICE OF LOCATION (Lode Claim)

2008 APR 28 A 10: 0
PHOENIX, ARIZONA

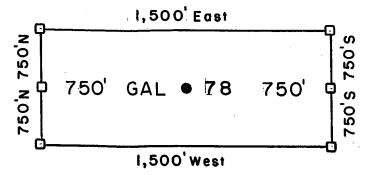
| NOTICE IS HEREBY GIVEN THAT MILLROCK ALASKA LLC, whose mailing address is 111 West |
|---|
| 16 th Avenue, Bristol Bay Building, 3 rd Floor, Anchorage, AK 99501, by its undersigned agent, makes this |
| location of the GAL lode mining claim, in the Unknown Mining District, Graham County, |
| Arizona. |
| The general course of the claim is from East to West, and said claim is located within, |
| ,, <u>5 E</u> , quarter(s) of Section(s), Township 8S, Range 19E, |
| GSRB&M, Graham County, Arizona. |
| This claim is 1500 feet in length and 600 feet in width. |
| This Notice of Location is posted on the center line of the claim. |
| The claim runs from the location monument on which this notice is posted 750 feet in a E'ly |
| direction to the East end line and 750 feet in a W'ly direction to the West end line. The claim |
| boundaries are marked by six monuments, one at each corner and one at the center of each end line. The |
| location monument on which this notice is posted is situated within Section, Township 8S, |
| Range 19E, GSRB&M, Graham County, Arizona, and is approximately 3,300 feet South and |
| 13,750 feet East from the SE corner of Section 1, Township 8S, Range 18E, GSRB&M, Pinal |
| County, Arizona. |
| The undersigned claims the ground as depicted on the map which is attached to a copy of this |
| Notice of Location filed in the office of the County Recorder, Graham County, Safford, Arizona. |
| The claim has been monumented in accordance with State and Federal law. Corner and location |
| monuments are substantial posts projecting at least four feet above the ground. |
| Located, dated, and posted on the ground this 215T day of FEBRUARY, 2008. |
| |
| Millrock Alaska LLC (Owner) |
| M = M + M = M + M = M + M = M + M = M + M = M = |
| By(Agent) |
| Minex Exploration / |

| 1,500 W | 13. 14 | | | K/14943 | a) `•'95 ₩(((|
|-----------|--------------------|--------------------------|--|-------------|----------------------|
| 900' N | 15 • 14 V6 | 434 | Spring | 96 | 97 |
| 300 N | Rums | 45 46 | :::::::::::::::::::::::::::::::::::::: | 98 | 99 |
| 300 \$ | Green 19 BM 424520 | 47 0 48 | 73 05288 | •000 | 101 134 |
| 900 \$ | 21-1-22 | 49 50 | 74 | et02 | • 103 13! |
| 300 | | 9.51 52 | 75 | 74104 | 195 13 |
| 2,160 \$ | | 4800 0 70 | | on •106 | 107 13 |
| 2.700 s | 12 000 | 755 | 7 | 108 | 109 8 |
| 3,300 s | 120/00/15 | 5 7 520 58 | 1/1/(22 - 22 - 22)) 1/1 | TIO I | |
| 3,900'\$ | | 59 • 60 | | 112 | 3 1 1 |
| | | | | 7/1/5 | |
| SCALE | | 798 S. 11 70 | ш | | L L |
| I inch = | | 0 | 0 0 0 0 0 0 0 | 7220 | 6,750 |
| 2,000 | 000 | | 7.00 | | S |
| THIS E, W | BISRM | KIE | E, G & | SKM | |

GAL 23-137 Lode Claims - Located February 21,2008

All GAL Location Monuments are tied to the SE Corner of Section I, I 8 S-R 18 E, G & SRM, Pinal County, AZ.

All GAL Lode Claims are 600' X 1,500' except GAL 80,81, 114 and 115, which are 300' X 1,500'.



Millrock Alaska LLC
III West 16th Avenue
Bristol Bay Building, 3rd Floor
Anchorage, AK 99501

> Attached To And Made A Part Of GAL 78 Location Notice Page 2 Of 2

(Agent)



2008-03469
Pase 1 of 2
Requested Bs: XPLORE, LLC
Wends John, Graham Counts Recorder
04-25-2008 09:14 AM Recordins Fee \$13.00



ARIZONA NOTICE OF LOCATION (Lode Claim)

| NOTICE IS HEREBY GIVEN THAT MILLROCK ALASKA LLC, whose mailing address is 111 West |
|---|
| 16 th Avenue, Bristol Bay Building, 3 rd Floor, Anchorage, AK 99501, by its undersigned agent, makes this |
| location of the GAL lode mining claim, in the Unknown Mining District, Graham County |
| Arizona. |
| The general course of the claim is from East to West, and said claim is located within |
| ,, <u>5 E</u> , quarter(s) of Section(s), Township 8S, Range 19E |
| GSRB&M, Graham County, Arizona. |
| This claim is 1500 feet in length and 600 feet in width. |
| This Notice of Location is posted on the center line of the claim. |
| The claim runs from the location monument on which this notice is posted 750 feet in a E'l |
| direction to the East end line and 750 feet in a W'ly direction to the West end line. The claim |
| boundaries are marked by six monuments, one at each corner and one at the center of each end line. The |
| location monument on which this notice is posted is situated within Section, Township 8S, |
| Range 19E, GSRB&M, Graham County, Arizona, and is approximately 3,900 feet South and |
| 3,750 feet East from the SE corner of Section 1, Township 8S, Range 18E, GSRB&M, Pinal |
| County, Arizona. |
| The undersigned claims the ground as depicted on the map which is attached to a copy of this |
| Notice of Location filed in the office of the County Recorder, Graham County, Safford, Arizona. |
| The claim has been monumented in accordance with State and Federal law. Corner and location |
| monuments are substantial posts projecting at least four feet above the ground. |
| Located, dated, and posted on the ground this 215T day of FEBRUARY, 2008. |
| Millrock Alaska LLC (Owner) |

Ву

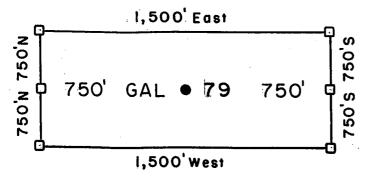
Minex Exploration /

| 1,500 W | 13. | 14 Me | 3455 | | | 47 294 38 | ↑ 95 // | //(((|
|---------|--|------------|----------------|-----------|----------|------------------|----------------|-----------|
| 960 | N PO NOTE OF THE PARTY OF THE P | 6 | 43 | 44 Spring | 1000 | 96 | 97 | |
| | | Ruins 18 | 45 | 46 | 72. | • 98 | •99 | 5 |
| 300 | Creek 19 | XBM 424 20 | 47 | 48 | 73 | •000 | •101 | 137 |
| | | 32 | 49 | 50 | 74 | •102 | •103 | 13: |
| 1.500 | | | 5 | 52 | 75 | 104 | •105 | 3 |
| 2,100 | | | 400 | 54. | 76.9 any | on • 106 | 107 | 3 |
| 2,700 | 2 01 | 000 | - 55 | 7 | 279 | •108 | 109 E | 8 |
| 3,300 | | | 5 7 | 58 | 78 | 7101 | | , 89, 1 |
| 3,900 | | 7/3 | 59 • | 60• | 79 | [-112] | 13 | |
| | | | | | | | | |
| SCA | LE CONTROL | 1 | 4798 S w 79 | u . | ₩.W. | - Lu 20 20 | w to | 8 |
| Linc | 何んの別用的終われ | | | 250 | 9 | 250 | | |
| 2,00 | | 76 | 8 | 5465 X | 100 PB | 0000 | S | \$P }_ |
| HISE, | G & SF | (N) | K | ISE. | 68 | SHM | 3) (8 | \sim |

GAL 23-137 Lode Claims - Located February 21,2008

All GAL Location Monuments are tied to the SE Corner of Section I, IT.8 S-R 18 E, G & SRM, Pinal County, AZ.

All GAL Lode Claims are 600' X 1,500' except GAL 80,81,114 and L15, which are 300' X 1,500'.



Millrock Alaska LLC III West 16th Avenue Bristol Bay Building, 3rd Floor Anchorage, AK 99501 ● = Location Monument & STATE OFFICE STATE OFFICE Monument ALL MONUMENTS ARE SUBSTANTIAL POSTS, 4' ABOVE GROUND.

Attached To And Made A Part Of GAL 79 Location Notice Page 2 Of 2

(Agent)



2008-13470
Pase 1 of 2
Requested Bs: XPLORE, LLC
Wends John, Graham Counts Recorder
04-25-2008 09:14 AM Recordins Fee \$13.00



ARIZONA NOTICE OF LOCATION (Lode Claim)

B.L.M. AZ STATE OFFI

2000 APR 28 A 10: C

PHOENIX, ARIZONA

| NOTICE IS HEREBY GIVEN THAT MILLROCK ALASKA LLC, whose mailing address is 111 West |
|---|
| 16 th Avenue, Bristol Bay Building, 3 rd Floor, Anchorage, AK 99501, by its undersigned agent, makes this |
| |
| location of the GAL 80 lode mining claim, in the Unknown Mining District, Graham County, |
| Arizona. |
| The general course of the claim is from East to West, and said claim is located within |
| The general course of the claim is from East to West, and said claim is located within |
| GSRB&M, Graham County, Arizona. |
| This claim is 1500 feet in length and 300 feet in width. |
| This Notice of Location is posted on the center line of the claim. |
| The claim runs from the location monument on which this notice is posted $\frac{750}{}$ feet in a E'ly |
| direction to the East end line and 750 feet in a W'ly direction to the West end line. The claim |
| boundaries are marked by six monuments, one at each corner and one at the center of each end line. The |
| location monument on which this notice is posted is situated within Section, Township 8S, |
| Range 19E, GSRB&M, Graham County, Arizona, and is approximately 5, 550 feet North and |
| 5,250 feet East from the SE corner of Section 1, Township 8S, Range 18E, GSRB&M, Pinal |
| County, Arizona. |
| The undersigned claims the ground as depicted on the map which is attached to a copy of this |
| Notice of Location filed in the office of the County Recorder, Graham County, Safford, Arizona. |
| The claim has been monumented in accordance with State and Federal law. Corner and location |
| monuments are substantial posts projecting at least four feet above the ground. |
| Located, dated, and posted on the ground this 215T day of FEBRUARY, 2008. |
| Millrock Alaska I.I.C (Oumar) |
| Millrock Alaska LLC (Owner) |
| |

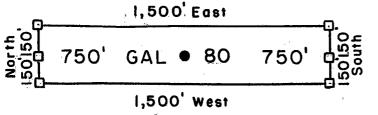
Minex Exploration

| | Mine | Runa |
|---------------|--|---|
| | 32 | RIO E 68 SRM |
| | | |
| 61.9 | 10 00 00 00 00 00 00 00 00 00 00 00 00 0 | 6,900 N |
| 62 | | 6 300 W |
| 63 Prospec | 80 | 5,559 N |
| 65 | 62 63 | 5,100 N BM Corrat 18 19 2 2 2 500 N 4882 |
| 66 | •86 | 120 121 1 1 1 1 1 1 1 1 1 1 1 1 1 1 1 1 |
| 4644 67 | 88. | 122 123 |
| 66 | 90 | 5 124 25 7 2700 N 4 SCALE |
| 69 • | 92 93 | 126 1276 |
| | 96 97 | ES ! |

GAL 23-137 Lode Claims - Located February 21, 2008

All GAL Location Monuments are tied to the SE Corner of Section I, T. 8 S-R 18 E, G & SRM, Pinal County, AZ.

All GAL Lode Claims are 600' X 1,500' except GAL 80 81 14 and Ц5, which are 300' X 1,500'.



■ = Location Monument Ament A

ALL MONUMENTS ARE SUBSTAN-TIAL POSTS, 4' ABOVE GROUND.

Millrock Alaska LLC III West 16th Avenue Bristol Bay Building, 3rd Floor Anchorage, AK 99501 Attached To And Made A Part Of GAL 80 Location Notice Page 2 Of 2

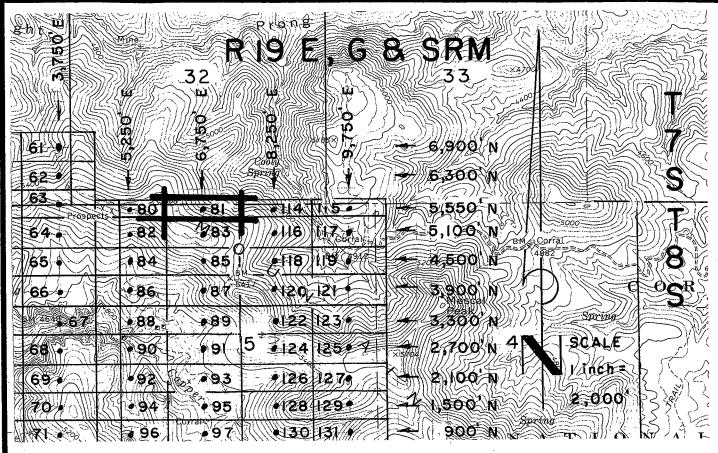
2008-03471 Page 1 of 2 Requested By: XPLORE, LLC Wendy John, Graham County Recorder 04-25-2008 09:14 AM Recording Fee \$13.00



ARIZONA NOTICE OF LOCATION (Lode Claim)

| NOTICE IS HEREBY GIVEN THAT MILLROCK ALASKA LLC, whose mailing address is 111 West |
|---|
| 16 th Avenue, Bristol Bay Building, 3 rd Floor, Anchorage, AK 99501, by its undersigned agent, makes this |
| location of the GAL 8/ lode mining claim, in the Unknown Mining District, Graham County, |
| Arizona. |
| The general course of the claim is from East to West, and said claim is located within |
| GSRB&M, Graham County, Arizona. |
| This claim is 1500 feet in length and 300 feet in width. |
| This Notice of Location is posted on the center line of the claim. |
| The claim runs from the location monument on which this notice is posted 750 feet in a E'ly |
| direction to the East end line and 750 feet in a W'ly direction to the West end line. The claim |
| boundaries are marked by six monuments, one at each corner and one at the center of each end line. The |
| location monument on which this notice is posted is situated within Section, Township 8S, |
| Range 19E, GSRB&M, Graham County, Arizona, and is approximately 5, 550 feet North and |
| <u>る, 750</u> feet East from the SE corner of Section 1, Township 8S, Range 18E, GSRB&M, Pinal |
| County, Arizona. |
| The undersigned claims the ground as depicted on the map which is attached to a copy of this |
| Notice of Location filed in the office of the County Recorder, Graham County, Safford, Arizona. |
| The claim has been monumented in accordance with State and Federal law. Corner and location |
| monuments are substantial posts projecting at least four feet above the ground. |
| Located, dated, and posted on the ground this21 st day of _FEBRUARY, 2008. |
| Millrock Alaşka LLC (Owner) |
| |

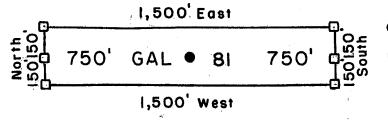
Ву Minex Exploration (Agent)



GAL 23-137 Lode Claims - Located February 21,2008

All GAL Location Monuments are tied to the SE Corner of Section 1, T.8 S-R 18 E, G & SRM, Pinal County, AZ.

All GAL Lode Claims are $600' \times 1,500' = \text{except GAL } 80,81,114 \text{ and } 15, \text{ which are } 300' \times 1,500'.$



● = Location Monument STATE

■ = Claim Corner/End Center

Monument NA

ALL MONUMENTS ARE SUBSTAN-TIAL POSTS, 4' ABOVE GROUND.

Millrock Alaska LLC III West 16th Avenue Bristol Bay Building, 3rd Floor Anchorage, AK 99501 Attached To And Made A Part Of GAL 81 Location Notice Page 2 Of 2

2008-03472
Pase 1 of 2
Requested By: XPLORE, LLC
Wendy John, Graham County Recorder
04-25-2008 09:14 AM Recording Fee \$13.00



ARIZONA NOTICE OF LOCATION (Lode Claim)

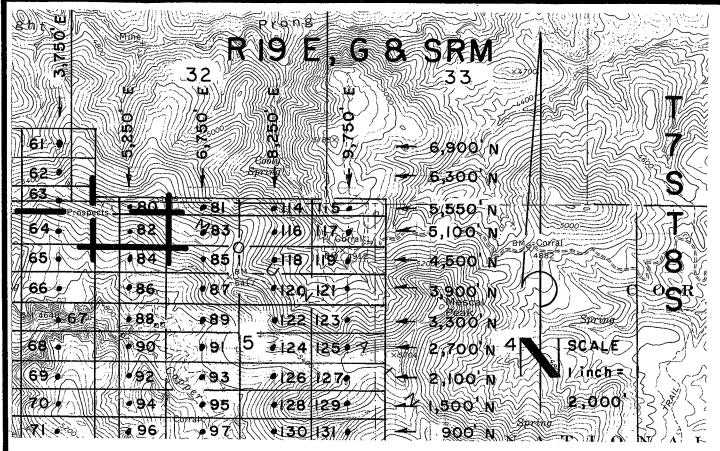
B.L.M. AZ STATE OFFICE

2000 APR 28 A 10: 0:

PHOENIX, ARIZONA

| NOTICE IS HEREBY GIVEN THAT MILLROCK ALASKA LLC, whose mailing address is 111 West |
|---|
| 16 th Avenue, Bristol Bay Building, 3 rd Floor, Anchorage, AK 99501, by its undersigned agent, makes this |
| location of the GAL 82 lode mining claim, in the Unknown Mining District, Graham County, |
| Arizona. |
| The general course of the claim is from East to West, and said claim is located within, |
| GSRB&M, Graham County, Arizona. |
| This claim is 1500 feet in length and 600 feet in width. |
| This Notice of Location is posted on the center line of the claim. |
| The claim runs from the location monument on which this notice is posted 750 feet in a E'ly |
| direction to the East end line and 750 feet in a W'ly direction to the West end line. The claim |
| boundaries are marked by six monuments, one at each corner and one at the center of each end line. The |
| location monument on which this notice is posted is situated within Section, Township 8S, |
| Range 19E, GSRB&M, Graham County, Arizona, and is approximately 5/00 feet North and |
| 5, 250 feet East from the SE corner of Section 1, Township 8S, Range 18E, GSRB&M, Pinal |
| County, Arizona. |
| The undersigned claims the ground as depicted on the map which is attached to a copy of this |
| Notice of Location filed in the office of the County Recorder, Graham County, Safford, Arizona. |
| The claim has been monumented in accordance with State and Federal law. Corner and location |
| monuments are substantial posts projecting at least four feet above the ground. |
| Located, dated, and posted on the ground this 215T day of FEBRUARY, 2008. |
| Millrock Alaska LLC (Owner) |
| By (Agent) |

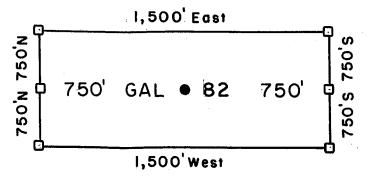
Minex Exploration



GAL 23-137 Lode Claims - Located February 21,2008

All GAL Location Monuments are tied to the SE Corner of Section I, T. 8 S-R 18 E, G & SRM, Pinal County, AZ.

All GAL Lode Claims are 600' X 1,500' except GAL 80,81,114 and 115, which are 300' X 1,500'.



Millrock Alaska LLC
III West 16th Avenue
Bristol Bay Building, 3rd Floor
Anchorage, AK 99501

■ = Location Monument AZ STATE OFF STATE STATE OF STATE OFF STATE OFF STATE OFF STATE OFF STATE OFF STATE OF STAT

Attached To And Made A Part Of GAL 82 Location Notice Page 2 Of 2

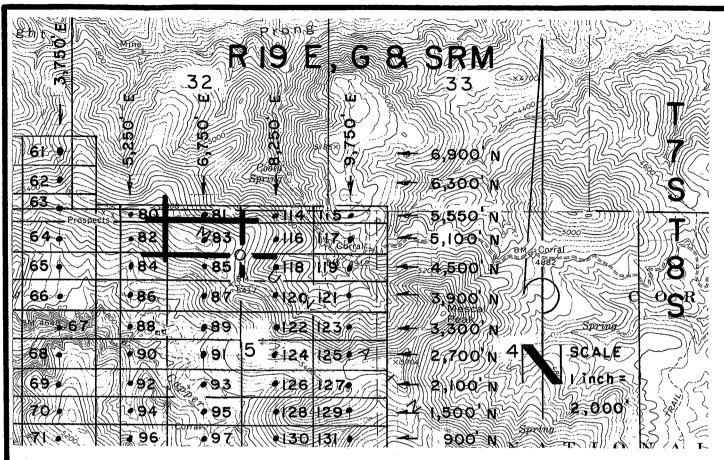
2008-03473
Pase 1 of 2
Requested By: XPLORE, LLC
Wendy John, Graham County Recorder
04-25-2008 09:14 AM Recording Fee \$13.00



ARIZONA NOTICE OF LOCATION (Lode Claim)

ZIBB APR 28 A IO: O
PHOENIX, ARIZONA

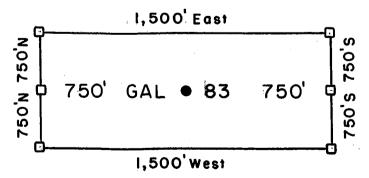
| NOTICE IS HEREBY GIVEN THAT MILLROCK ALASKA LLC, whose mailing address is 111 West |
|---|
| 16 th Avenue, Bristol Bay Building, 3 rd Floor, Anchorage, AK 99501, by its undersigned agent, makes this |
| location of the GAL 83 lode mining claim, in the Unknown Mining District, Graham County |
| Arizona. |
| The general course of the claim is from East to West, and said claim is located within |
| ,,,, quarter(s) of Section(s), Township 8S, Range 19E |
| GSRB&M, Graham County, Arizona. |
| This claim is 1500 feet in length and 600 feet in width. |
| This Notice of Location is posted on the center line of the claim. |
| The claim runs from the location monument on which this notice is posted |
| direction to the East end line and 750 feet in a W'ly direction to the West end line. The claim |
| boundaries are marked by six monuments, one at each corner and one at the center of each end line. The |
| location monument on which this notice is posted is situated within Section, Township 8S, |
| Range 19E, GSRB&M, Graham County, Arizona, and is approximately 5,100 feet North and |
| feet East from the SE corner of Section 1, Township 8S, Range 18E, GSRB&M, Pinal |
| County, Arizona. |
| The undersigned claims the ground as depicted on the map which is attached to a copy of this |
| Notice of Location filed in the office of the County Recorder, Graham County, Safford, Arizona. |
| The claim has been monumented in accordance with State and Federal law. Corner and location |
| monuments are substantial posts projecting at least four feet above the ground. |
| Located, dated, and posted on the ground this |
| |
| Millrock Alaska LLC (Owner) |
| |
| By(Agent) |
| Minex Exploration |



GAL 23-137 Lode Claims - Located February 21,2008

All GAL Location Monuments are tied to the SE Corner of Section I, T. 8 S-R 18 E, G & SRM, Pinal County, AZ.

All GAL Lode Claims are 600' X 1,500' except GAL 80,81,414 and 115, which are 300' X 1,500'.



Millrock Alaska LLC
III West 16th Avenue
Bristol Bay Building, 3rd Floor
Anchorage, AK 99501

■ = Location Monument & STATE

| Claim Corner/End Center | Conter | Conter

Attached To And Made A Part Of GAL 83 Location Notice Page 2 Of 2

2008-03474

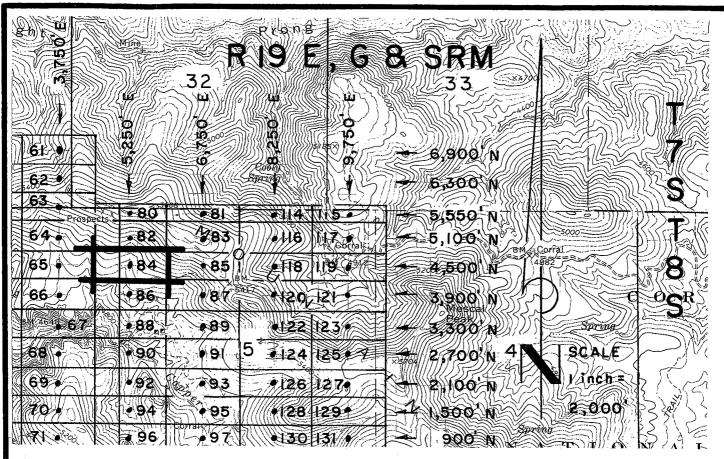
RECORDER NOT HE

Pase 1 of 2 Requested Bs: XPLORE, LLC Wends John, Graham Counts Recorder 04-25-2008 09:14 AM Recordins Fee \$13.00

ARIZONA NOTICE OF LOCATION (Lode Claim)

B.L.M. AZ STATE OFFICE OF STATE OF STAT

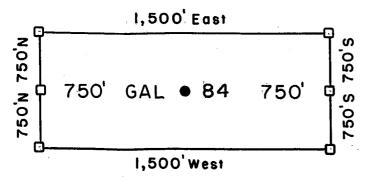
| NOTICE IS HEREBY GIVEN THAT MILLROCK ALASKA LLC, whose mailing address is 111 West |
|---|
| 16 th Avenue, Bristol Bay Building, 3 rd Floor, Anchorage, AK 99501, by its undersigned agent, makes this |
| location of the GAL lode mining claim, in the Unknown Mining District, Graham County, |
| Arizona. |
| The general course of the claim is from East to West, and said claim is located within, |
| , NE, NW, quarter(s) of Section(s) 4,5, Township 8S, Range 19E, |
| GSRB&M, Graham County, Arizona. |
| This claim is 1500 feet in length and 600 feet in width. |
| This Notice of Location is posted on the center line of the claim. |
| The claim runs from the location monument on which this notice is posted 750 feet in a E'ly |
| direction to the East end line and |
| boundaries are marked by six monuments, one at each corner and one at the center of each end line. The |
| location monument on which this notice is posted is situated within Section, Township 8S, |
| Range 19E, GSRB&M, Graham County, Arizona, and is approximately 4500 feet North and |
| 5,250 feet East from the SE corner of Section 1, Township 8S, Range 18E, GSRB&M, Pinal |
| County, Arizona. |
| The undersigned claims the ground as depicted on the map which is attached to a copy of this |
| Notice of Location filed in the office of the County Recorder, Graham County, Safford, Arizona. |
| The claim has been monumented in accordance with State and Federal law. Corner and location |
| monuments are substantial posts projecting at least four feet above the ground. |
| Located, dated, and posted on the ground this 2 5T day of FEBRUARY, 2008. |
| |
| Millrock Alaska LLC (Owner) |
| M // - |
| By(Agent) |
| Miney Exploration |



GAL 23-137 Lode Claims - Located February 21,2008

All GAL Location Monuments are tied to the SE Corner of Section I, T.8 S-R 18 E, G & SRM, Pinal County, AZ.

All GAL Lode Claims are 600' X 1,500' except GAL 80,81, 114 and 115, which are 300' X 1,500'.



Millrock Alaska LLC III West 16th Avenue Bristol Bay Building, 3rd Floor Anchorage, AK 99501 ■ = Location Monument 28 STATE OF STAT

Attached To And Made A Part Of GAL 84 Location Notice Page 2 Of 2

2008-03475 Pase 1 of 2 Requested Bs: XPLORE, LLC Wends John, Graham Counts Recorder 04-25-2008 09:14 AM Recordins Fee \$13.00



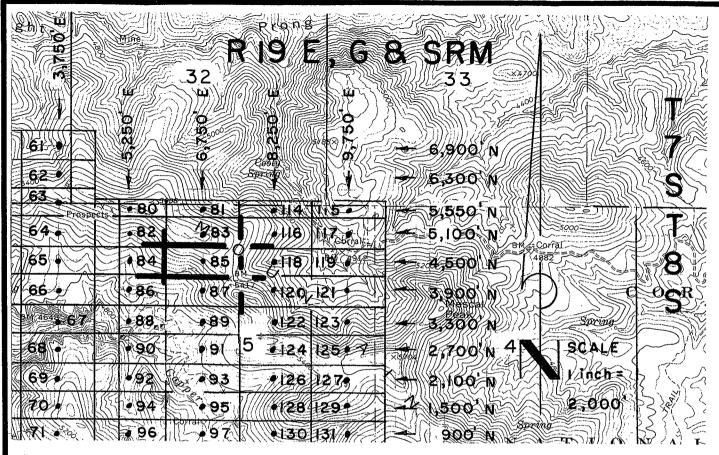
ARIZONA NOTICE OF LOCATION (Lode Claim)

BILM AZ STATE OFFI

2000 APR 28 A 10: 0

PHOENIX, ARIZONA

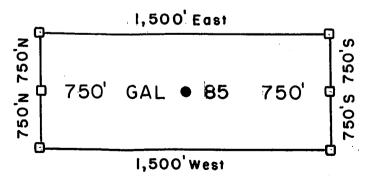
| NOTICE IS HEREBY GIVEN THAT MILLROCK ALASKA LLC, whose mailing address is 111 West |
|---|
| 16 th Avenue, Bristol Bay Building, 3 rd Floor, Anchorage, AK 99501, by its undersigned agent, makes this |
| location of the GAL 85 lode mining claim, in the Unknown Mining District, Graham County |
| Arizona. |
| The general course of the claim is from East to West, and said claim is located within |
| ,, quarter(s) of Section(s), Township 8S, Range 19E, |
| GSRB&M, Graham County, Arizona. |
| This claim is 1500 feet in length and 600 feet in width. |
| This Notice of Location is posted on the center line of the claim. |
| The claim runs from the location monument on which this notice is posted 750 feet in a E'ly |
| direction to the East end line and 750 feet in a W'ly direction to the West end line. The claim |
| boundaries are marked by six monuments, one at each corner and one at the center of each end line. The |
| location monument on which this notice is posted is situated within Section, Township 8S, |
| Range 19E, GSRB&M, Graham County, Arizona, and is approximately 4500 feet North and |
| 6,750 feet East from the SE corner of Section 1, Township 8S, Range 18E, GSRB&M, Pinal |
| County, Arizona. |
| The undersigned claims the ground as depicted on the map which is attached to a copy of this |
| Notice of Location filed in the office of the County Recorder, Graham County, Safford, Arizona. |
| The claim has been monumented in accordance with State and Federal law. Corner and location |
| monuments are substantial posts projecting at least four feet above the ground. |
| Located, dated, and posted on the ground this 215T day of FEBRVARY, 2008. |
| |
| Millrock Alaska LLC (Owner) |
| M/L |
| By (Agent) |
| Minex Exploration √ |



GAL 23-137 Lode Claims - Located February 21,2008

All GAL Location Monuments are tied to the SE Corner of Section I, T. 8 S-R 18 E, G & SRM, Pinal County, AZ.

All GAL Lode Claims are 600' X 1,500' except GAL 80,81, 114 and 115, which are 300' X 1,500'.



Millrock Alaska LLC III West 16th Avenue Bristol Bay Building, 3rd Floor Anchorage, AK 99501

> Attached To And Made A Part Of GAL 85 Location Notice Page 2 Of 2

| 100 | 100 | 100 | 100 | 100 | 100 | 100 | 100 | 100 | 100 | 100 | 100 | 100 | 100 | 100 | 100 | 100 | 100 | 100 | 100 | 100 | 100 | 100 | 100 | 100 | 100 | 100 | 100 | 100 | 100 | 100 | 100 | 100 | 100 | 100 | 100 | 100 | 100 | 100 | 100 | 100 | 100 | 100 | 100 | 100 | 100 | 100 | 100 | 100 | 100 | 100 | 100 | 100 | 100 | 100 | 100 | 100 | 100 | 100 | 100 | 100 | 100 | 100 | 100 | 100 | 100 | 100 | 100 | 100 | 100 | 100 | 100 | 100 | 100 | 100 | 100 | 100 | 100 | 100 | 100 | 100 | 100 | 100 | 100 | 100 | 100 | 100 | 100 | 100 | 100 | 100 | 100 | 100 | 100 | 100 | 100 | 100 | 100 | 100 | 100 | 100 | 100 | 100 | 100 | 100 | 100 | 100 | 100 | 100 | 100 | 100 | 100 | 100 | 100 | 100 | 100 | 100 | 100 | 100 | 100 | 100 | 100 | 100 | 100 | 100 | 100 | 100 | 100 | 100 | 100 | 100 | 100 | 100 | 100 | 100 | 100 | 100 | 100 | 100 | 100 | 100 | 100 | 100 | 100 | 100 | 100 | 100 | 100 | 100 | 100 | 100 | 100 | 100 | 100 | 100 | 100 | 100 | 100 | 100 | 100 | 100 | 100 | 100 | 100 | 100 | 100 | 100 | 100 | 100 | 100 | 100 | 100 | 100 | 100 | 100 | 100 | 100 | 100 | 100 | 100 | 100 | 100 | 100 | 100 | 100 | 100 | 100 | 100 | 100 | 100 | 100 | 100 | 100 | 100 | 100 | 100 | 100 | 100 | 100 | 100 | 100 | 100 | 100 | 100 | 100 | 100 | 100 | 100 | 100 | 100 | 100 | 100 | 100 | 100 | 100 | 100 | 100 | 100 | 100 | 100 | 100 | 100 | 100 | 100 | 100 | 100 | 100 | 100 | 100 | 100 | 100 | 100 | 100 | 100 | 100 | 100 | 100 | 100 | 100 | 100 | 100 | 100 | 100 | 100 | 100 | 100 | 100 | 100 | 100 | 100 | 100 | 100 | 100 | 100 | 100 | 100 | 100 | 100 | 100 | 100 | 100 | 100 | 100 | 100 | 100 | 100 | 100 | 100 | 100 | 100 | 100 | 100 | 100 | 100 | 100 | 100 | 100 | 100 | 100 | 100 | 100 | 100 | 100 | 100 | 100 | 100 | 100 | 100 | 100 | 100 | 100 | 100 | 100 | 100 | 100 | 100 | 100 | 100 | 100 | 100 | 100 | 100 | 100 | 100 | 100 | 100 | 100 | 100 | 100 | 100 | 100 | 100 | 100 | 100 | 100 | 100 | 100 | 100 | 100 | 100 | 100 | 100 | 100 | 100 | 100 | 100 | 100 | 100 | 100 | 100 | 100 | 100 | 100 | 100 | 100 | 100 | 100 | 100 | 100 | 100 | 100

2008-03476 Page 1 of 2

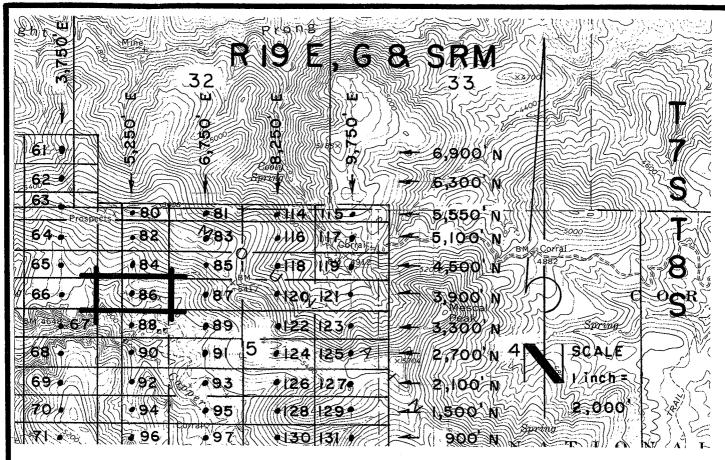


Requested By: XPLORE, LLC Wends John, Graham Counts Recorder 04-25-2008 09:14 AM Recordins Fee \$13.00

ARIZONA NOTICE OF LOCATION (Lode Claim)

PHOENIX, ARIZONA Z STATE OFFICE

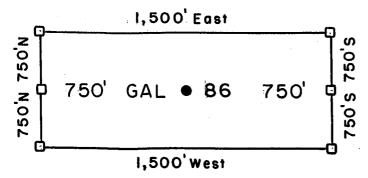
| NOTICE IS HEREBY GIVEN THAT MILLROCK ALASKA LLC, whose mailing address is 111 West |
|---|
| 16 th Avenue, Bristol Bay Building, 3 rd Floor, Anchorage, AK 99501, by its undersigned agent, makes this |
| location of the GAL lode mining claim, in the Unknown Mining District, Graham County |
| Arizona. |
| The general course of the claim is from East to West, and said claim is located within |
| , NE, wunder(s) of Section(s) 5, 5, Township 8S, Range 19E |
| GSRB&M, Graham County, Arizona. |
| This claim is 1500 feet in length and 600 feet in width. |
| This Notice of Location is posted on the center line of the claim. |
| The claim runs from the location monument on which this notice is posted $\frac{750}{}$ feet in a E'l |
| direction to the East end line and 750 feet in a W'ly direction to the West end line. The claim |
| boundaries are marked by six monuments, one at each corner and one at the center of each end line. The |
| location monument on which this notice is posted is situated within Section, Township 8S, |
| Range 19E, GSRB&M, Graham County, Arizona, and is approximately 3,900 feet North and |
| 5, 750 feet East from the SE corner of Section 1, Township 8S, Range 18E, GSRB&M, Pinal |
| County, Arizona. |
| The undersigned claims the ground as depicted on the map which is attached to a copy of this |
| Notice of Location filed in the office of the County Recorder, Graham County, Safford, Arizona. |
| The claim has been monumented in accordance with State and Federal law. Corner and location |
| monuments are substantial posts projecting at least four feet above the ground. |
| Located, dated, and posted on the ground this 215T day of FEBRUARY, 2008. |
| |
| Millrock Alaska LLC (Owner) |
| |
| By (Agent) |
| Minex Exploration |
| |



GAL 23-137 Lode Claims - Located February 21,2008

All GAL Location Monuments are tied to the SE Corner of Section I, T. 8 S-R 18 E, G & SRM, Pinal County, AZ.

All GAL Lode Claims are 600' X 1,500' except GAL 80, 8 114 and 115, which are 300' X 1,500'.



Millrock Alaska LLC III West 16th Avenue Bristol Bay Building, 3rd Floor Anchorage, AK 99501 ■ = Location Monument

□ = Claim Corner/End Center

Monument

ALL MONUMENTS ARE SUBSTAN
TIAL POSTS, 4' ABOVE GROUND.

Attached To And Made A Part Of GAL 86 Location Notice Page 2 Of 2

2008-03477
Page 1 of 2
Requested By: XPLORE, LLC
Wendy John, Graham County Recorder
04-25-2008 09:14 AM Recording Fee \$13.00

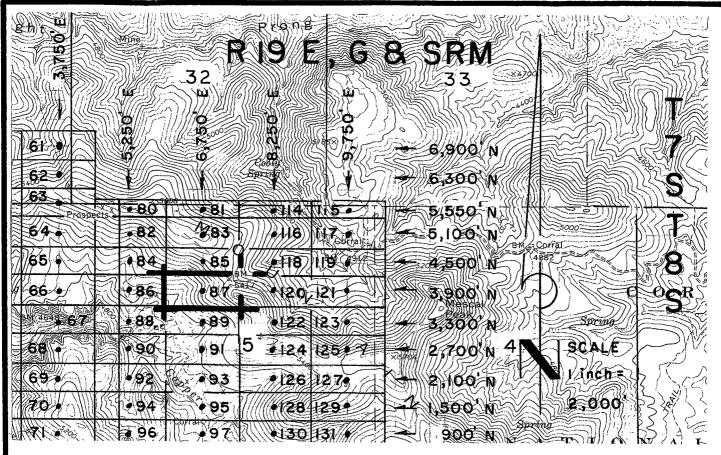


ARIZONA NOTICE OF LOCATION (Lode Claim)

| NOTICE IS HEREBY GIVEN THAT MILLROCK ALASKA LLC, whose mailing address is 111 West |
|---|
| 16 th Avenue, Bristol Bay Building, 3 rd Floor, Anchorage, AK 99501, by its undersigned agent, makes this |
| location of the GAL 87 lode mining claim, in the Unknown Mining District, Graham County |
| Arizona. |
| The general course of the claim is from East to West, and said claim is located within |
| ,,,, quarter(s) of Section(s), Township 8S, Range 19E, |
| GSRB&M, Graham County, Arizona. |
| This claim is 1500 feet in length and 600 feet in width. |
| This Notice of Location is posted on the center line of the claim. |
| The claim runs from the location monument on which this notice is posted 750 feet in a E'ly |
| direction to the East end line and 750 feet in a W'ly direction to the West end line. The claim |
| boundaries are marked by six monuments, one at each corner and one at the center of each end line. The |
| location monument on which this notice is posted is situated within Section, Township 8S, |
| Range 19E, GSRB&M, Graham County, Arizona, and is approximately 3,900 feet North and |
| 6,750 feet East from the SE corner of Section 1, Township 8S, Range 18E, GSRB&M, Pinal |
| County, Arizona. |
| The undersigned claims the ground as depicted on the map which is attached to a copy of this |
| Notice of Location filed in the office of the County Recorder, Graham County, Safford, Arizona. |
| The claim has been monumented in accordance with State and Federal law. Corner and location |
| monuments are substantial posts projecting at least four feet above the ground. |
| Located, dated, and posted on the ground this 215T day of FEBRUARY, 2008. |
| Millrock Alaska LLC (Owner) |
| |

(Agent)

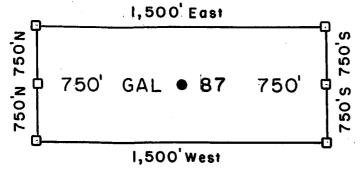
Minex Exploration



GAL 23-137 Lode Claims - Located February 21,2008

All GAL Location Monuments are tied to the SE Corner of Section I, T. 8 S-R 18 E, G & SRM, Pinal County, AZ.

All GAL Lode Claims are 600' X 1,500' except GAL 80,81, 114 and 115, which are 300' X 1,500'.



Millrock Alaska LLC
III West 16th Avenue
Bristol Bay Building, 3rd Floor
Anchorage, AK 99501

■ = Location Monument 28 STATE OF STATE SUBSTANTIAL POSTS, 4' ABOVE GROUND.

Attached To And Made A Part Of GAL 87 Location Notice Page 2 Of 2

| 100 | 100 | 100 | 100 | 100 | 100 | 100 | 100 | 100 | 100 | 100 | 100 | 100 | 100 | 100 | 100 | 100 | 100 | 100 | 100 | 100 | 100 | 100 | 100 | 100 | 100 | 100 | 100 | 100 | 100 | 100 | 100 | 100 | 100 | 100 | 100 | 100 | 100 | 100 | 100 | 100 | 100 | 100 | 100 | 100 | 100 | 100 | 100 | 100 | 100 | 100 | 100 | 100 | 100 | 100 | 100 | 100 | 100 | 100 | 100 | 100 | 100 | 100 | 100 | 100 | 100 | 100 | 100 | 100 | 100 | 100 | 100 | 100 | 100 | 100 | 100 | 100 | 100 | 100 | 100 | 100 | 100 | 100 | 100 | 100 | 100 | 100 | 100 | 100 | 100 | 100 | 100 | 100 | 100 | 100 | 100 | 100 | 100 | 100 | 100 | 100 | 100 | 100 | 100 | 100 | 100 | 100 | 100 | 100 | 100 | 100 | 100 | 100 | 100 | 100 | 100 | 100 | 100 | 100 | 100 | 100 | 100 | 100 | 100 | 100 | 100 | 100 | 100 | 100 | 100 | 100 | 100 | 100 | 100 | 100 | 100 | 100 | 100 | 100 | 100 | 100 | 100 | 100 | 100 | 100 | 100 | 100 | 100 | 100 | 100 | 100 | 100 | 100 | 100 | 100 | 100 | 100 | 100 | 100 | 100 | 100 | 100 | 100 | 100 | 100 | 100 | 100 | 100 | 100 | 100 | 100 | 100 | 100 | 100 | 100 | 100 | 100 | 100 | 100 | 100 | 100 | 100 | 100 | 100 | 100 | 100 | 100 | 100 | 100 | 100 | 100 | 100 | 100 | 100 | 100 | 100 | 100 | 100 | 100 | 100 | 100 | 100 | 100 | 100 | 100 | 100 | 100 | 100 | 100 | 100 | 100 | 100 | 100 | 100 | 100 | 100 | 100 | 100 | 100 | 100 | 100 | 100 | 100 | 100 | 100 | 100 | 100 | 100 | 100 | 100 | 100 | 100 | 100 | 100 | 100 | 100 | 100 | 100 | 100 | 100 | 100 | 100 | 100 | 100 | 100 | 100 | 100 | 100 | 100 | 100 | 100 | 100 | 100 | 100 | 100 | 100 | 100 | 100 | 100 | 100 | 100 | 100 | 100 | 100 | 100 | 100 | 100 | 100 | 100 | 100 | 100 | 100 | 100 | 100 | 100 | 100 | 100 | 100 | 100 | 100 | 100 | 100 | 100 | 100 | 100 | 100 | 100 | 100 | 100 | 100 | 100 | 100 | 100 | 100 | 100 | 100 | 100 | 100 | 100 | 100 | 100 | 100 | 100 | 100 | 100 | 100 | 100 | 100 | 100 | 100 | 100 | 100 | 100 | 100 | 100 | 100 | 100 | 100 | 100 | 100 | 100 | 100 | 100 | 100 | 100 | 100 | 100 | 100 | 100 | 100 | 100 | 100 | 100 | 100 | 100 | 100 | 100 | 100 | 100 | 100 | 100

2002-03479

STATE ORDER

Pase 1 of 2 Requested Bs: XPLORE, LLC Wends John, Graham Counts Recorder 04-25-2008 09:14 AM Recordins Fee \$13.00

ARIZONA NOTICE OF LOCATION (Lode Claim)

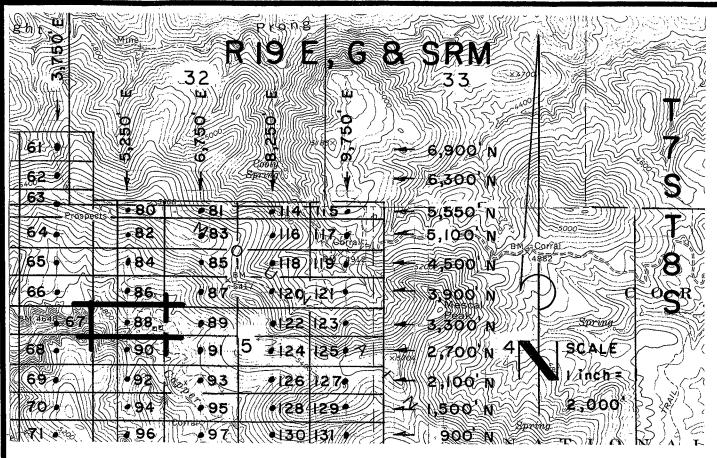
2000 APR 28 A 10: OH
PHOENIX, ARIZONA

| NOTICE IS HEREBY GIVEN THAT MILLROCK ALASKA LLC, whose mailing address is 111 West |
|---|
| 16 th Avenue, Bristol Bay Building, 3 rd Floor, Anchorage, AK 99501, by its undersigned agent, makes this |
| location of the GAL S lode mining claim, in the Unknown Mining District, Graham County |
| Arizona. |
| The general course of the claim is from East to West, and said claim is located within |
| , NE, NW, quarter(s) of Section(s) 6, 5, Township 8S, Range 19E |
| GSRB&M, Graham County, Arizona. |
| This claim is 1500 feet in length and 600 feet in width. |
| This Notice of Location is posted on the center line of the claim. |
| The claim runs from the location monument on which this notice is posted |
| direction to the East end line and |
| boundaries are marked by six monuments, one at each corner and one at the center of each end line. The |
| location monument on which this notice is posted is situated within Section |
| Range 19E, GSRB&M, Graham County, Arizona, and is approximately 3, 300 feet North and |
| 5, 750 feet East from the SE corner of Section 1, Township 8S, Range 18E, GSRB&M, Pinal |
| County, Arizona. |
| The undersigned claims the ground as depicted on the map which is attached to a copy of this |
| Notice of Location filed in the office of the County Recorder, Graham County, Safford, Arizona. |
| The claim has been monumented in accordance with State and Federal law. Corner and location |
| monuments are substantial posts projecting at least four feet above the ground. |
| Located, dated, and posted on the ground this 215T day of FEBRUARY 2008. |
| |
| Millrock Alaska LLC (Owner) |

Willifock Alaska LLC (Owner)

By (Agent)

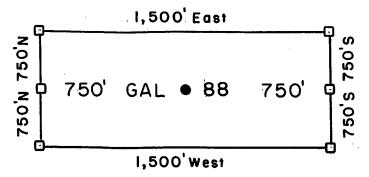
Minex Exploration



GAL 23-137 Lode Claims - Located February 21,2008

All GAL Location Monuments are tied to the SE Corner of Section I, T.8 S-R 18 E, G & SRM, Pinal County, AZ.

All GAL Lode Claims are 600' X 1,500' except GAL 80, 1, 14 and L15, which are 300' X 1,500'.



Millrock Alaska LLC III West 16th Avenue Bristol Bay Building, 3rd Floor Anchorage, AK 99501 ● = Location Monument RZON DO STORE STORE

ALL MONUMENTS ARE SUBSTAN-TIAL POSTS, 4' ABOVE GROUND.

Attached To And Made A Part Of GAL 88 Location Notice Page 2 Of 2

| 100 | 100 | 100 | 100 | 100 | 100 | 100 | 100 | 100 | 100 | 100 | 100 | 100 | 100 | 100 | 100 | 100 | 100 | 100 | 100 | 100 | 100 | 100 | 100 | 100 | 100 | 100 | 100 | 100 | 100 | 100 | 100 | 100 | 100 | 100 | 100 | 100 | 100 | 100 | 100 | 100 | 100 | 100 | 100 | 100 | 100 | 100 | 100 | 100 | 100 | 100 | 100 | 100 | 100 | 100 | 100 | 100 | 100 | 100 | 100 | 100 | 100 | 100 | 100 | 100 | 100 | 100 | 100 | 100 | 100 | 100 | 100 | 100 | 100 | 100 | 100 | 100 | 100 | 100 | 100 | 100 | 100 | 100 | 100 | 100 | 100 | 100 | 100 | 100 | 100 | 100 | 100 | 100 | 100 | 100 | 100 | 100 | 100 | 100 | 100 | 100 | 100 | 100 | 100 | 100 | 100 | 100 | 100 | 100 | 100 | 100 | 100 | 100 | 100 | 100 | 100 | 100 | 100 | 100 | 100 | 100 | 100 | 100 | 100 | 100 | 100 | 100 | 100 | 100 | 100 | 100 | 100 | 100 | 100 | 100 | 100 | 100 | 100 | 100 | 100 | 100 | 100 | 100 | 100 | 100 | 100 | 100 | 100 | 100 | 100 | 100 | 100 | 100 | 100 | 100 | 100 | 100 | 100 | 100 | 100 | 100 | 100 | 100 | 100 | 100 | 100 | 100 | 100 | 100 | 100 | 100 | 100 | 100 | 100 | 100 | 100 | 100 | 100 | 100 | 100 | 100 | 100 | 100 | 100 | 100 | 100 | 100 | 100 | 100 | 100 | 100 | 100 | 100 | 100 | 100 | 100 | 100 | 100 | 100 | 100 | 100 | 100 | 100 | 100 | 100 | 100 | 100 | 100 | 100 | 100 | 100 | 100 | 100 | 100 | 100 | 100 | 100 | 100 | 100 | 100 | 100 | 100 | 100 | 100 | 100 | 100 | 100 | 100 | 100 | 100 | 100 | 100 | 100 | 100 | 100 | 100 | 100 | 100 | 100 | 100 | 100 | 100 | 100 | 100 | 100 | 100 | 100 | 100 | 100 | 100 | 100 | 100 | 100 | 100 | 100 | 100 | 100 | 100 | 100 | 100 | 100 | 100 | 100 | 100 | 100 | 100 | 100 | 100 | 100 | 100 | 100 | 100 | 100 | 100 | 100 | 100 | 100 | 100 | 100 | 100 | 100 | 100 | 100 | 100 | 100 | 100 | 100 | 100 | 100 | 100 | 100 | 100 | 100 | 100 | 100 | 100 | 100 | 100 | 100 | 100 | 100 | 100 | 100 | 100 | 100 | 100 | 100 | 100 | 100 | 100 | 100 | 100 | 100 | 100 | 100 | 100 | 100 | 100 | 100 | 100 | 100 | 100 | 100 | 100 | 100 | 100 | 100 | 100 | 100 | 100 | 100 | 100 | 100 | 100 | 100 | 100 | 100 | 100 | 100 | 100 | 100

2008-03479 Page 1 of 2

Requested By: XPLORE, LLC Wends John, Graham Counts Recorder 04-25-2008 09:14 AM Recordins Fee \$13.00

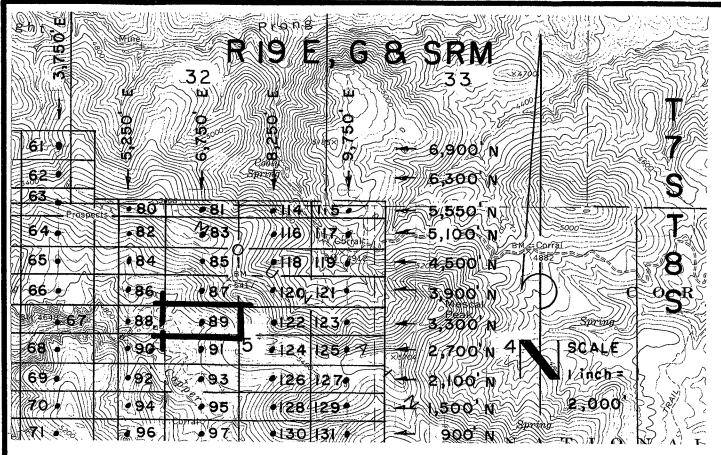


ARIZONA NOTICE OF LOCATION (Lode Claim)

PHOENIX, ARIZONA

| NOTICE IS HEREBY GIVEN THAT MILLROCK ALASKA LLC, whose mailing address is 111 West |
|---|
| 16 th Avenue, Bristol Bay Building, 3 rd Floor, Anchorage, AK 99501, by its undersigned agent, makes this |
| location of the GAL 89 lode mining claim, in the Unknown Mining District, Graham County, |
| Arizona. |
| The general course of the claim is from East to West, and said claim is located within, |
| ,, quarter(s) of Section(s), Township 8S, Range 19E, |
| GSRB&M, Graham County, Arizona. |
| This claim is 1500 feet in length and 600 feet in width. |
| This Notice of Location is posted on the center line of the claim. |
| The claim runs from the location monument on which this notice is posted 750 feet in a E'ly |
| direction to the East end line and 750 feet in a W'ly direction to the West end line. The claim |
| boundaries are marked by six monuments, one at each corner and one at the center of each end line. The |
| location monument on which this notice is posted is situated within Section, Township 8S, |
| Range 19E, GSRB&M, Graham County, Arizona, and is approximately 3,300 feet North and |
| <u> </u> |
| County, Arizona. |
| The undersigned claims the ground as depicted on the map which is attached to a copy of this |
| Notice of Location filed in the office of the County Recorder, Graham County, Safford, Arizona. |
| The claim has been monumented in accordance with State and Federal law. Corner and location |
| monuments are substantial posts projecting at least four feet above the ground. |
| Located, dated, and posted on the ground this 215° day of FEBRUARY, 2008. |
| |
| Millrock Alaska LLC (Owner) |
| M = M = M = M = M = M = M = M = M = M = |
| By(Agent) |

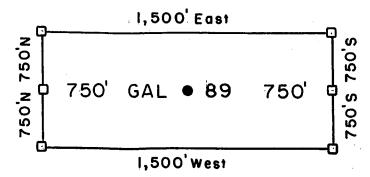
Minex Exploration



GAL 23-137 Lode Claims - Located February 21,2008

All GAL Location Monuments are tied to the SE Corner of Section I, T.8 S-R I8 E, G & SRM, Pinal County, AZ.

All GAL Lode Claims are 600' X 1,500' except GAL 80,81, 114 and 115, which are 300' X 1,500'.



Millrock Alaska LLC III West 16th Avenue Bristol Bay Building, 3rd Floor Anchorage, AK 99501 ■ = Location Monument 28 NOTE OF STANDARD OF SUBSTANTIAL POSTS, 4' ABOVE GROUND.

Attached To And Made A Part Of GAL 89 Location Notice Page 2 Of 2



2008-13480
Pase 1 of 2
Requested By: XPLORE, LLC
Wendy John, Graham County Recorder
04-25-2008 09:14 AM Recording Fee \$13.00

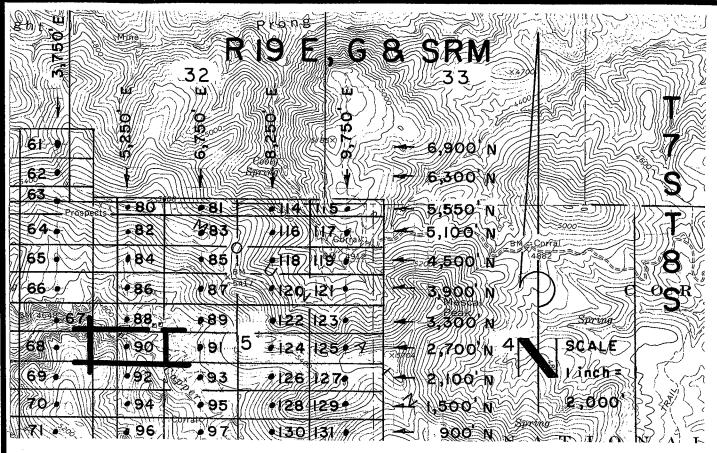


ARIZONA NOTICE OF LOCATION (Lode Claim)

SILM AZ STATE OFFI

2000 APR 28 A 10: C
PHOENIX, ARIZONA

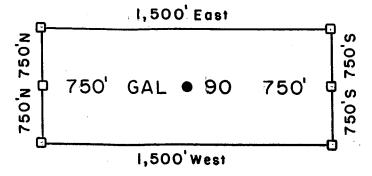
| NOTICE IS HEREBY GIVEN THAT MILLROCK ALASKA LLC, whose mailing address is 111 West |
|---|
| 16 th Avenue, Bristol Bay Building, 3 rd Floor, Anchorage, AK 99501, by its undersigned agent, makes this |
| location of the GAL lode mining claim, in the Unknown Mining District, Graham County, |
| Arizona. |
| The general course of the claim is from East to West, and said claim is located within, |
| NE45ENW45W quarter(s) of Section(s) 6,5, Township 8S, Range 19E, |
| GSRB&M, Graham County, Arizona. |
| This claim is 1500 feet in length and 600 feet in width. |
| This Notice of Location is posted on the center line of the claim. |
| The claim runs from the location monument on which this notice is posted |
| direction to the East end line and 750 feet in a W'ly direction to the West end line. The claim |
| boundaries are marked by six monuments, one at each corner and one at the center of each end line. The |
| location monument on which this notice is posted is situated within Section, Township 8S, |
| Range 19E, GSRB&M, Graham County, Arizona, and is approximately 2, 700 feet North and |
| 5,250 feet East from the SE corner of Section 1, Township 8S, Range 18E, GSRB&M, Pinal |
| County, Arizona. |
| The undersigned claims the ground as depicted on the map which is attached to a copy of this |
| Notice of Location filed in the office of the County Recorder, Graham County, Safford, Arizona. |
| The claim has been monumented in accordance with State and Federal law. Corner and location |
| monuments are substantial posts projecting at least four feet above the ground. |
| Located, dated, and posted on the ground this 215T day of FEBRUARY, 2008. |
| |
| Millrock Alaska LLC (Owner) |
| |
| By(Agent) |
| Minex Exploration |



GAL 23-137 Lode Claims - Located February 21,2008

All GAL Location Monuments are tied to the SE Corner of Section I, T.8 S-R 18 E, G & SRM, Pinal County, AZ.

All GAL Lode Claims are 600' X 1,500' except GAL 80, \$1,414 and \$15, which are 300' X 1,500'.



Millrock Alaska LLC III West 16th Avenue Bristol Bay Building, 3rd Floor Anchorage, AK 99501 ● = Location Monument ATE OF ATE OF

ALL MONUMENTS ARE SUBSTAN-TIAL POSTS, 4' ABOVE GROUND.

Attached To And Made A Part Of GAL 90 Location Notice Page 2 Of 2



2008-03481

Pase 1 of 2
Requested By: XPLORE, LLC
Wendy John, Graham County Recorder
04-25-2008 09:14 AM Recordins Fee \$13.00

D.L.M. AZ STATE OFFICE

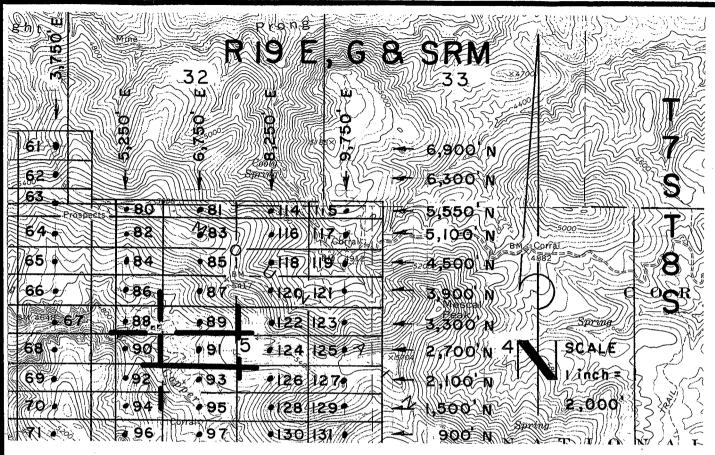
2008 APR 28 A 10: OU

PHOENIX, ARIZONA

ARIZONA NOTICE OF LOCATION (Lode Claim)

NOTICE IS HEREBY GIVEN THAT MILLROCK ALASKA LLC, whose mailing address is 111 West

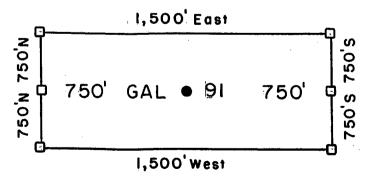
| 16 th Avenue, Bristol Bay Building, 3 rd Floor, Anchorage, AK 99501, by its undersigned agent, makes this |
|---|
| location of the GAL lode mining claim, in the Unknown Mining District, Graham County, |
| Arizona. |
| The general course of the claim is from East to West, and said claim is located within, |
| , Nu45w, quarter(s) of Section(s) 5 , Township 8S, Range 19E, |
| GSRB&M, Graham County, Arizona. |
| This claim is 1500 feet in length and 600 feet in width. |
| This Notice of Location is posted on the center line of the claim. |
| The claim runs from the location monument on which this notice is posted 750 feet in a E'ly |
| direction to the East end line and 750 feet in a W'ly direction to the West end line. The claim |
| boundaries are marked by six monuments, one at each corner and one at the center of each end line. The |
| location monument on which this notice is posted is situated within Section, Township 8S, |
| Range 19E, GSRB&M, Graham County, Arizona, and is approximately Z, 700 feet North and |
| 6,750 feet East from the SE corner of Section 1, Township 8S, Range 18E, GSRB&M, Pinal |
| County, Arizona. |
| The undersigned claims the ground as depicted on the map which is attached to a copy of this |
| Notice of Location filed in the office of the County Recorder, Graham County, Safford, Arizona. |
| The claim has been monumented in accordance with State and Federal law. Corner and location |
| monuments are substantial posts projecting at least four feet above the ground. |
| Located, dated, and posted on the ground this 2 5T day of FERRUARY, 2008. |
| |
| By |



GAL 23-137 Lode Claims - Located February 21,2008

All GAL Location Monuments are tied to the SE Corner of Section I, T. 8 S-R 18 E, G & SRM, Pinal County, AZ.

All GAL Lode Claims are 600' X 1,500' except GAL 80, 61, 114 and L15, which are 300' X 1,500'.



Millrock Alaska LLC III West 16th Avenue Bristol Bay Building, 3rd Floor Anchorage, AK 99501

- = Location Monument
- □ = Claim Corner/End Center

 Monument

ALL MONUMENTS ARE SUBSTAN-TIAL POSTS, 4' ABOVE GROUND.

Attached To And Made A Part Of GAL 91 Location Notice Page 2 Of 2

| Company | Comp

2008-03482

Pase 1 of 2 Requested By: XPLORE, LLC Wendy John, Graham County Recorder 04-25-2008 09:14 AM Recording Fee \$13.00

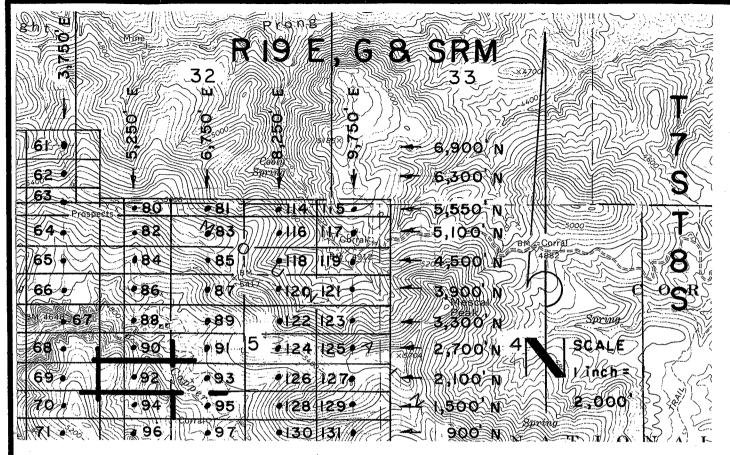


ARIZONA NOTICE OF LOCATION (Lode Claim)

3.L.M. AZ STATE OFF

2008 APR 28 A 10:
PHOENIX, ARIZONA

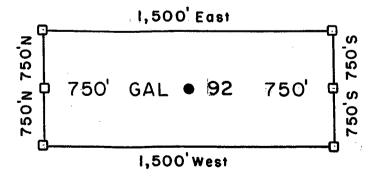
| NOTICE IS HEREBY GIVEN THAT MILLROCK ALASKA LLC, whose mailing address is 111 West |
|---|
| 16 th Avenue, Bristol Bay Building, 3 rd Floor, Anchorage, AK 99501, by its undersigned agent, makes this |
| location of the GAL lode mining claim, in the Unknown Mining District, Graham County, |
| Arizona. |
| The general course of the claim is from East to West, and said claim is located within, |
| , <u>5E</u> , <u>5</u> w, quarter(s) of Section(s) <u>6</u> , <u>5</u> , Township 8S, Range 19E, |
| GSRB&M, Graham County, Arizona. |
| This claim is 1500 feet in length and 600 feet in width. |
| This Notice of Location is posted on the center line of the claim. |
| The claim runs from the location monument on which this notice is posted |
| direction to the East end line and 750 feet in a W'ly direction to the West end line. The claim |
| boundaries are marked by six monuments, one at each corner and one at the center of each end line. The |
| location monument on which this notice is posted is situated within Section, Township 8S, |
| Range 19E, GSRB&M, Graham County, Arizona, and is approximately 2,/00 feet North and |
| 5,250 feet East from the SE corner of Section 1, Township 8S, Range 18E, GSRB&M, Pinal |
| County, Arizona. |
| The undersigned claims the ground as depicted on the map which is attached to a copy of this |
| Notice of Location filed in the office of the County Recorder, Graham County, Safford, Arizona. |
| The claim has been monumented in accordance with State and Federal law. Corner and location |
| monuments are substantial posts projecting at least four feet above the ground. |
| Located, dated, and posted on the ground this 215T day of FEBRUARY, 2008. |
| |
| Millrock Alaska LLC (Owner) |
| \mathcal{N} |
| By(Agent) |
| Minex Exploration |



GAL 23-137 Lode Claims - Located February 21,2008

All GAL Location Monuments are tied to the SE Corner of Section I, T.8 S-R 18 E, G & SRM, Pinal County, AZ.

All GAL Lode Claims are 600' X 1,500' except GAL 80,81, 114 and 115, which are 300' X 1,500'.



Millrock Alaska LLC III West 16th Avenue Bristol Bay Building, 3rd Floor Anchorage, AK 99501 ■ = Location Monument 28 STATE

= Claim Corner/End Center

Monument 3 STATE

ALL MONUMENTS ARE SUBSTAN
TIAL POSTS, 4' ABOVE GROUND.

Attached To And Made A Part Of GAL 92 Location Notice Page 2 Of 2

2008-03483
Page 1 of 2
Requested By: XPLORE, LLC
Wendy John, Graham County Recorder
04-25-2008 09:14 AM Recording Fee \$13.00



ARIZONA NOTICE OF LOCATION (Lode Claim)

B.L.M. AZ STATE OFFI

2000 APR 28 A IO: 0

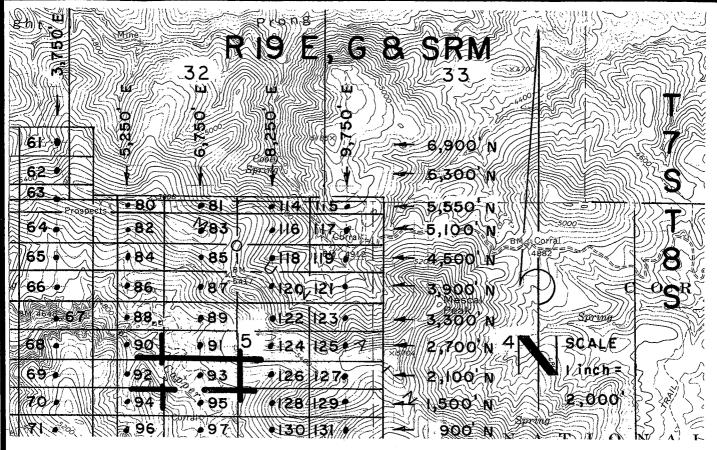
PHOENIX, ARIZONA

•

(Agent)

| NOTICE IS HEREBY GIVEN THAT MILLROCK ALASKA LLC, whose mailing address is 111 West |
|--|
| 16 th Avenue, Bristol Bay Building, 3 rd Floor, Anchorage, AK 99501, by its undersigned agent, makes this |
| location of the GAL lode mining claim, in the Unknown Mining District, Graham County, |
| Arizona. |
| The general course of the claim is from East to West, and said claim is located within,,,, quarter(s) of Section(s), Township 8S, Range 19E, |
| GSRB&M, Graham County, Arizona. |
| This claim is 1500 feet in length and 600 feet in width. |
| This Notice of Location is posted on the center line of the claim. |
| The claim runs from the location monument on which this notice is posted 750 feet in a E'ly |
| direction to the East end line and 750 feet in a W'ly direction to the West end line. The claim |
| boundaries are marked by six monuments, one at each corner and one at the center of each end line. The |
| location monument on which this notice is posted is situated within Section, Township 8S, |
| Range 19E, GSRB&M, Graham County, Arizona, and is approximately 2,100 feet North and |
| 6,750 feet East from the SE corner of Section 1, Township 8S, Range 18E, GSRB&M, Pinal |
| County, Arizona. |
| The undersigned claims the ground as depicted on the map which is attached to a copy of this |
| Notice of Location filed in the office of the County Recorder, Graham County, Safford, Arizona. |
| The claim has been monumented in accordance with State and Federal law. Corner and location |
| monuments are substantial posts projecting at least four feet above the ground. |
| Located, dated, and posted on the ground this day of _FEBRUARY_, 2008. |
| Millrock Alaşka LLC (Owner) |
| |

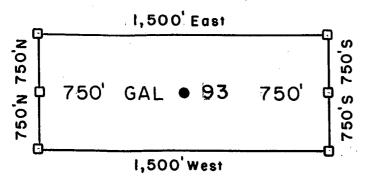
Minex/Exploration



GAL 23-137 Lode Claims - Located February 21,2008

All GAL Location Monuments are tied to the SE Corner of Section I, T.8 S-R I8 E, G & SRM, Pinal County, AZ.

All GAL Lode Claims are 600' X 1,500' except GAL 80, 81, 114 and L15, which are 300' X 1,500'.



Millrock Alaska LLC
III West 16th Avenue
Bristol Bay Building, 3rd Floor
Anchorage, AK 99501

■ = Location Monument & TATE OFFICE OFFICE

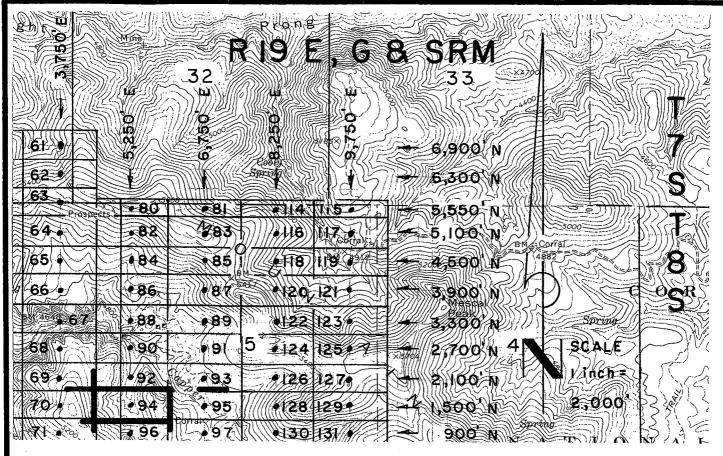
Attached To And Made A Part Of GAL 93 Location Notice Page 2 Of 2

2008-U3484
Page 1 of 2
Requested By: XPLORE, LLC Wendy John, Graham County Recorder 04-25-2008 09:14 AM Recording Fee \$13.00



ARIZONA NOTICE OF LOCATION (Lode Claim)

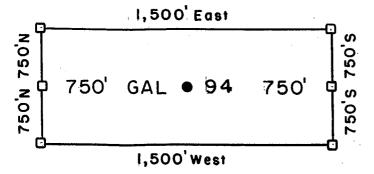
| NOTICE IS HEREBY GIVEN THAT MILLROCK ALASKA LLC, whose mailing address is 111 West |
|---|
| 16 th Avenue, Bristol Bay Building, 3 rd Floor, Anchorage, AK 99501, by its undersigned agent, makes this |
| location of the GAL lode mining claim, in the Unknown Mining District, Graham County, |
| Arizona. |
| The general course of the claim is from East to West, and said claim is located within, |
| , <u>5E</u> , <u>5</u> w, quarter(s) of Section(s) <u>6</u> , <u>5</u> , Township 8S, Range 19E, |
| GSRB&M, Graham County, Arizona. |
| This claim is 1500 feet in length and 600 feet in width. |
| This Notice of Location is posted on the center line of the claim. |
| The claim runs from the location monument on which this notice is posted 750 feet in a E'ly |
| direction to the East end line and 750 feet in a W'ly direction to the West end line. The claim |
| boundaries are marked by six monuments, one at each corner and one at the center of each end line. The |
| location monument on which this notice is posted is situated within Section, Township 8S, |
| Range 19E, GSRB&M, Graham County, Arizona, and is approximately feet North and |
| 5, 250 feet East from the SE corner of Section 1, Township 8S, Range 18E, GSRB&M, Pinal |
| County, Arizona. |
| The undersigned claims the ground as depicted on the map which is attached to a copy of this |
| Notice of Location filed in the office of the County Recorder, Graham County, Safford, Arizona. |
| The claim has been monumented in accordance with State and Federal law. Corner and location |
| monuments are substantial posts projecting at least four feet above the ground. |
| Located, dated, and posted on the ground this day ofFEBRUARY_, 2008. |
| |
| Millrock Alaşka LLC (Owner) |
| $\mathcal{U} = \mathcal{U}$ |
| By(Agent) |
| Mine Exploration |



GAL 23-137 Lode Claims - Located February 21,2008

All GAL Location Monuments are tied to the SE Corner of Section I, I.8 S-R 18 E, G & SRM, Pinal County, AZ.

All GAL Lode Claims are 600' X 1,500' except GAL 80, 81, 144 and 115, which are 300' X 1,500'.



Millrock Alaska LLC
III West 16th Avenue
Bristol Bay Building, 3rd Floor
Anchorage, AK 99501

> Attached To And Made A Part Of GAL 94 Location Notice Page 2 Of 2

| 100 | 100 | 100 | 100 | 100 | 100 | 100 | 100 | 100 | 100 | 100 | 100 | 100 | 100 | 100 | 100 | 100 | 100 | 100 | 100 | 100 | 100 | 100 | 100 | 100 | 100 | 100 | 100 | 100 | 100 | 100 | 100 | 100 | 100 | 100 | 100 | 100 | 100 | 100 | 100 | 100 | 100 | 100 | 100 | 100 | 100 | 100 | 100 | 100 | 100 | 100 | 100 | 100 | 100 | 100 | 100 | 100 | 100 | 100 | 100 | 100 | 100 | 100 | 100 | 100 | 100 | 100 | 100 | 100 | 100 | 100 | 100 | 100 | 100 | 100 | 100 | 100 | 100 | 100 | 100 | 100 | 100 | 100 | 100 | 100 | 100 | 100 | 100 | 100 | 100 | 100 | 100 | 100 | 100 | 100 | 100 | 100 | 100 | 100 | 100 | 100 | 100 | 100 | 100 | 100 | 100 | 100 | 100 | 100 | 100 | 100 | 100 | 100 | 100 | 100 | 100 | 100 | 100 | 100 | 100 | 100 | 100 | 100 | 100 | 100 | 100 | 100 | 100 | 100 | 100 | 100 | 100 | 100 | 100 | 100 | 100 | 100 | 100 | 100 | 100 | 100 | 100 | 100 | 100 | 100 | 100 | 100 | 100 | 100 | 100 | 100 | 100 | 100 | 100 | 100 | 100 | 100 | 100 | 100 | 100 | 100 | 100 | 100 | 100 | 100 | 100 | 100 | 100 | 100 | 100 | 100 | 100 | 100 | 100 | 100 | 100 | 100 | 100 | 100 | 100 | 100 | 100 | 100 | 100 | 100 | 100 | 100 | 100 | 100 | 100 | 100 | 100 | 100 | 100 | 100 | 100 | 100 | 100 | 100 | 100 | 100 | 100 | 100 | 100 | 100 | 100 | 100 | 100 | 100 | 100 | 100 | 100 | 100 | 100 | 100 | 100 | 100 | 100 | 100 | 100 | 100 | 100 | 100 | 100 | 100 | 100 | 100 | 100 | 100 | 100 | 100 | 100 | 100 | 100 | 100 | 100 | 100 | 100 | 100 | 100 | 100 | 100 | 100 | 100 | 100 | 100 | 100 | 100 | 100 | 100 | 100 | 100 | 100 | 100 | 100 | 100 | 100 | 100 | 100 | 100 | 100 | 100 | 100 | 100 | 100 | 100 | 100 | 100 | 100 | 100 | 100 | 100 | 100 | 100 | 100 | 100 | 100 | 100 | 100 | 100 | 100 | 100 | 100 | 100 | 100 | 100 | 100 | 100 | 100 | 100 | 100 | 100 | 100 | 100 | 100 | 100 | 100 | 100 | 100 | 100 | 100 | 100 | 100 | 100 | 100 | 100 | 100 | 100 | 100 | 100 | 100 | 100 | 100 | 100 | 100 | 100 | 100 | 100 | 100 | 100 | 100 | 100 | 100 | 100 | 100 | 100 | 100 | 100 | 100 | 100 | 100 | 100 | 100 | 100 | 100 | 100 | 100 | 100 | 100 | 100 | 100

2008-03485 Page 1 of 2

Page 1 of 2 Requested By: XPLORE, LLC Wendy John, Graham County Recorder 04-25-2008 09:14 AM Recording Fee \$13.00

ARIZONA NOTICE OF LOCATION (Lode Claim)

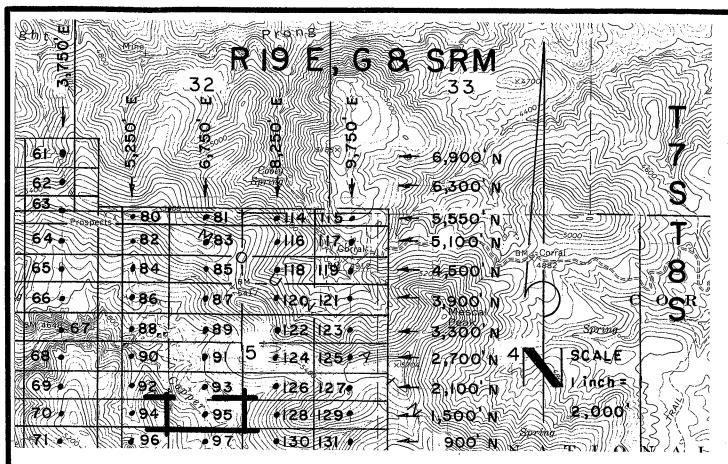
RECEIVED
RESERVED
RECEIVED
REC

| NOTICE IS HEREBY GIVEN THAT MILLROCK ALASKA LLC, whose mailing address is 111 West |
|---|
| 16 th Avenue, Bristol Bay Building, 3 rd Floor, Anchorage, AK 99501, by its undersigned agent, makes this |
| location of the GAL lode mining claim, in the Unknown Mining District, Graham County |
| Arizona. |
| The general course of the claim is from East to West, and said claim is located within |
| ,,, quarter(s) of Section(s), Township 8S, Range 19E |
| GSRB&M, Graham County, Arizona. |
| This claim is 1500 feet in length and 600 feet in width. |
| This Notice of Location is posted on the center line of the claim. |
| The claim runs from the location monument on which this notice is posted 750 feet in a E'l |
| direction to the East end line and 750 feet in a W'ly direction to the West end line. The claim |
| boundaries are marked by six monuments, one at each corner and one at the center of each end line. The |
| location monument on which this notice is posted is situated within Section, Township 8S, |
| Range 19E, GSRB&M, Graham County, Arizona, and is approximately 1,500 feet North and |
| 6,750 feet East from the SE corner of Section 1, Township 8S, Range 18E, GSRB&M, Pinal |
| County, Arizona. |
| The undersigned claims the ground as depicted on the map which is attached to a copy of this |
| Notice of Location filed in the office of the County Recorder, Graham County, Safford, Arizona. |
| The claim has been monumented in accordance with State and Federal law. Corner and location |
| monuments are substantial posts projecting at least four feet above the ground. |
| Located, dated, and posted on the ground this 2157 day of FEBRUARY, 2008. |
| |
| |

Millrock Alaska LLC (Owner)

Minex Exploration

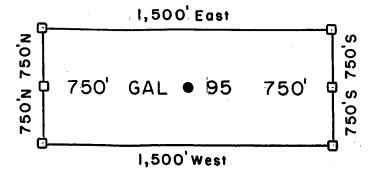
_(Agent)



GAL 23-137 Lode Claims - Located February 21,2008

All GAL Location Monuments are tied to the SE Corner of Section I, T 8 S-R 18 E, G & SRM, Pinal County, AZ.

All GAL Lode Claims are 600' X 1,500' except GAL 80, 81, 144 and 115, which are 300' X 1,500'.



Millrock Alaska LLC
III West 16th Avenue
Bristol Bay Building, 3rd Floor
Anchorage, AK 99501

Monument

ALL MONUMENTS ARE SUBSTAN-TIAL POSTS, 4' ABOVE GROUND.

Attached To And Made A Part Of GAL 95 Location Notice Page 2 Of 2

RECORDER

2008-03486 Page 1 of 2 Requested By: XPLORE, LLC Wends John, Graham Counts Recorder 04-25-2008 09:14 AM Recordins Fee \$13.00

ARIZONA NOTICE OF LOCATION (Lode Claim)

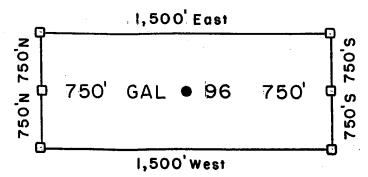
| NOTICE IS HEREBY GIVEN THAT MILLROCK ALASKA LLC, whose mailing address is 111 West |
|---|
| 16 th Avenue, Bristol Bay Building, 3 rd Floor, Anchorage, AK 99501, by its undersigned agent, makes this |
| location of the GAL 96 lode mining claim, in the Unknown Mining District, Graham County, |
| Arizona. |
| The general course of the claim is from East to West, and said claim is located within, |
| GSRB&M, Graham County, Arizona. |
| This claim is 1500 feet in length and 600 feet in width. |
| This Notice of Location is posted on the center line of the claim. |
| The claim runs from the location monument on which this notice is posted |
| direction to the East end line and 750 feet in a W'ly direction to the West end line. The claim |
| boundaries are marked by six monuments, one at each corner and one at the center of each end line. The |
| location monument on which this notice is posted is situated within Section, Township 8S, |
| Range 19E, GSRB&M, Graham County, Arizona, and is approximately feet North and |
| 3,250 feet East from the SE corner of Section 1, Township 8S, Range 18E, GSRB&M, Pinal |
| County, Arizona. |
| The undersigned claims the ground as depicted on the map which is attached to a copy of this |
| Notice of Location filed in the office of the County Recorder, Graham County, Safford, Arizona. |
| The claim has been monumented in accordance with State and Federal law. Corner and location |
| monuments are substantial posts projecting at least four feet above the ground. |
| Located, dated, and posted on the ground this 2 5T day of FEBRUARY, 2008. |
| Millrock Alaska LLC (Owner) |
| By(Agent) Minex Exploration |

| 1,500 | WATER TO THE PARTY OF THE PARTY | | 3 4.5 | | | 112943 | ` ? '95}\/(((|
|--------------|--|-----------|---|---------------------|------------|--|---------------------------------------|
| 900 | N | 6/16/18/2 | 434 | 44 Spring | 1000 | 96 | 97 |
| 300 | N | Ruins | 45 | 46 | 72. | 98 | •99 |
| 300 | | BM/424520 | 47 | 48 | C5288 | 100 | 101 13 |
| 900 | | 15 22 | 49 | 50 | 74 | •105 | •103 3 |
| 1500 4017 | 511/2 DINK | | 5 | 52 | 75 | 104 | • 105 13 |
| 2,100 | | 2510 W | 53 | 54. 56.7 | 76 9 anyon | The state of the s | 107 113 |
| 3,300 | | | 155 | 58 | 78 | #10#1 | 8 601 |
| 3,900 | THE DESIGNATION OF THE PROPERTY OF THE PROPERT | 1/2/ | 57 | 60• | 79 | | 3 |
| | | | | | | | |
| | ALE | | 2798 S. 13 10 O. 15 | 23.00 .00 .00 | 250 | 250 E | 65,50 |
| RIBE | , 68 S | RM> | R | 19 E, | G 8 | RM | · · · · · · · · · · · · · · · · · · · |
| | _ | | | | | | |

Graham County, AZ

All GAL Location Monuments are tied to the SE Corner of Section I, T 8 S-R 18 E, G & SRM, Pinal County, AZ.

All GAL Lode Claims are 600' X 1,500' except GAL 80,81,114 and L15, which are 300' X 1,500'.



Millrock Alaska LLC III West 16th Avenue Bristol Bay Building, 3rd Floor Anchorage, AK 99501 ● = Location Monument STATE

■ = Claim Corner/End Center:

Monument STATE

On the state of the

ALL MONUMENTS ARE SUBSTAN-TIAL POSTS, 4' ABOVE GROUND.

Attached To And Made A Part Of GAL 96 Location Notice Page 2 Of 2

2008-03487 Page 1 of 2

Requested By: XPLORE, LLC

Wendy John, Graham County Recorder 04-25-2008 09:14 AM Recording Fee \$13.00



ARIZONA NOTICE OF LOCATION (Lode Claim)

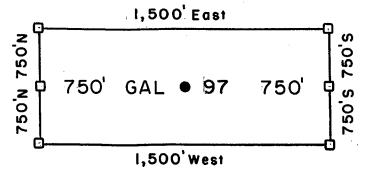
| NOTICE IS HEREBY GIVEN THAT MILLROCK ALASKA LLC, whose mailing address is 111 West |
|---|
| 16 th Avenue, Bristol Bay Building, 3 rd Floor, Anchorage, AK 99501, by its undersigned agent, makes this |
| location of the GAL 97 lode mining claim, in the Unknown Mining District, Graham County, |
| Arizona. |
| The general course of the claim is from East to West, and said claim is located within, |
| ,, 5ω, quarter(s) of Section(s) 5, Township 8S, Range 19E, |
| GSRB&M, Graham County, Arizona. |
| This claim is 1500 feet in length and 600 feet in width. |
| This Notice of Location is posted on the center line of the claim. |
| The claim runs from the location monument on which this notice is posted 750 feet in a E'ly |
| direction to the East end line and 750 feet in a W'ly direction to the West end line. The claim |
| boundaries are marked by six monuments, one at each corner and one at the center of each end line. The |
| location monument on which this notice is posted is situated within Section, Township 8S, |
| Range 19E, GSRB&M, Graham County, Arizona, and is approximately feet North and |
| 6, 750 feet East from the SE corner of Section 1, Township 8S, Range 18E, GSRB&M, Pinal |
| County, Arizona. |
| The undersigned claims the ground as depicted on the map which is attached to a copy of this |
| Notice of Location filed in the office of the County Recorder, Graham County, Safford, Arizona. |
| The claim has been monumented in accordance with State and Federal law. Corner and location |
| monuments are substantial posts projecting at least four feet above the ground. |
| Located, dated, and posted on the ground this 215T day of FEBRUARY, 2008. |
| |
| Millrock Alaşka LLC (Owner) |
| \mathcal{M} |
| By(Agent) |
| Minex Exploration / |

| 1,500 N | 130 (14) 34 (14) | | (1494 157 95 NUM |
|-------------|---|---|-------------------------|
| 900' N | 15.1/6 | 5pring | 96 97 |
| 300 N | Ruins 18 | 464 772 | 98 99 |
| 300'8 | ree (19 BM/424520) 47 | 73 05288 | 100 101 13 |
| 900 5 | 22 49 | 50 74 9 | •102 |
| 300 3 | \$ 15 M | 53. | 104 1185 3 |
| 2,100 \$ | | 54. 76.9 | Control Cold (Michigan) |
| 2,700 \$ | 2 0 0 0 0 0 0 0 0 0 0 0 0 0 0 0 0 0 0 0 | 56.7 | 8 601 |
| 3,300 s | 570 | 78 | 10-11 |
| 3,900 \$ | 59 ♦ | 60•. 79 • s | 13. |
| | | | |
| SCALE | 4798 S.W.W | m | 20 20 20 |
| linch = | | 0 | 5,250° |
| 2,000 | 3317 <u>-</u> 317-21827- 1 919 //- | 5465 X 5000 | S S |
| R 18 E, 623 | SHM | 19 E, 6 8 | SKWIN |

Graham County, AZ

All GAL Location Monuments are tied to the SE Corner of Section I, T.8 S-R 18 E, G & SRM, Pinal County, AZ.

All GAL Lode Claims are 600' X 1,500' except GAL BO B 1, 14 and U5, which are 300' X 1,500'.




Millrock Alaska LLC III West 16th Avenue Bristol Bay Building, 3rd Floor Anchorage, AK 99501 ■ = Location Monument = = = Claim Corner/End Center

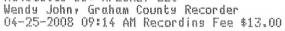
Monument

ALL MONUMENTS ARE SUBSTAN-TIAL POSTS, 4' ABOVE GROUND.

Attached To And Made A Part Of GAL 97 Location Notice Page 2 Of 2

2008-03488 Page 1 of 2 Requested By: XPLORE, LLC







PHOENIX, ARIZONA

ARIZONA NOTICE OF LOCATION (Lode Claim)

NOTICE IS HEREBY GIVEN THAT MILLROCK ALASKA LLC, whose mailing address is 111 West

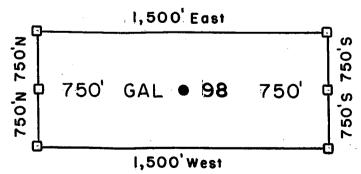
| 16 th Avenue, Bristol Bay Building, 3 rd Floor, Anchorage, AK 99501, by its undersigned agent, makes this |
|---|
| location of the GAL98 lode mining claim, in the Unknown Mining District, Graham County, |
| Arizona. |
| The general course of the claim is from East to West, and said claim is located within, |
| , <u>5E</u> , <u>5</u> w, quarter(s) of Section(s) <u>6</u> , <u>5</u> , Township 8S, Range 19E, |
| GSRB&M, Graham County, Arizona. |
| This claim is 1500 feet in length and 600 feet in width. |
| This Notice of Location is posted on the center line of the claim. |
| The claim runs from the location monument on which this notice is posted 750 feet in a E'ly |
| direction to the East end line and 750 feet in a W'ly direction to the West end line. The claim |
| boundaries are marked by six monuments, one at each corner and one at the center of each end line. The |
| location monument on which this notice is posted is situated within Section, Township 8S, |
| Range 19E, GSRB&M, Graham County, Arizona, and is approximately 300 feet North and |
| 5,250 feet East from the SE corner of Section 1, Township 8S, Range 18E, GSRB&M, Pinal |
| County, Arizona. |
| The undersigned claims the ground as depicted on the map which is attached to a copy of this |
| Notice of Location filed in the office of the County Recorder, Graham County, Safford, Arizona. |
| The claim has been monumented in accordance with State and Federal law. Corner and location |
| monuments are substantial posts projecting at least four feet above the ground. |
| Located, dated, and posted on the ground this 215T day of FEBRUARY, 2008. |
| |
| Millrock Alaska LLC (Owner) |
| \mathcal{M} |
| By(Agent) |
| Minex ⊭xploration ′ |

| 1,500 N | 13. | 345 | | 16970 ONU | (1) OPT 36 | an` •?95 ₩((((|
|-----------|------------------|---------------------------|-----------|-----------|--------------|-----------------------|
| 900 N | 15 · 16 | 43 | 44 Spring | 1000 | 96 | 97 |
| 300 N | Rums | 45 | 46 | 72 · | 98 | •99 |
| 300 \$ | ree 19 8 4245 20 | | 48 | 3.0 | (00 | *101 134 |
| 900 5 | 214 22 | 49. | 50 | 74 | •102 •104 | • 105 +3 |
| | | 2/1/2/3 | 540 | 76 9 any | | • 105 431 • 107 13 |
| 2,700 | 2 0 | 155 | 56.7 | 77.0 | HOS. | NO9 8 |
| 3,300 s | | 57 | 58 | 78 | | |
| 3,900'\$ | | 59 | 60• | 79 | / • il2 ii | 3 |
| | | | | | | |
| SCALE | | ⁴⁷⁹⁸ S ш 19 | 250 E | 56 So. | 20 | 65/20 E |
| 2,000 | | 00 | 5465 X | | 2000 | S |
| 3R 8 E, 6 | B/SRM> | R | 19 E | , G 8 | SRM | |

Graham County, AZ

All GAL Location Monuments are tied to the SE Corner of Section I, T.8 S-R 18 E, G & SRM, Pinal County, AZ.

All GAL Lode Claims are 600' X 1,500' except GAL 8 , 8 14 and U5, which are 300' X 1,500'.



Millrock Alaska LLC III West 16th Avenue Bristol Bay Building, 3rd Floor Anchorage, AK 99501 ● = Location Monume

□ = Claim Corner/End Center □

Monument

ALL MONUMENTS ARE SUBSTAN-TIAL POSTS, 4' ABOVE GROUND.

Attached To And Made A Part Of GAL 98 Location Notice Page 2 Of 2

(Agent)

2008-03489
Pase 1 of 2
Requested By: XPLORE, LLC
Wendy John, Graham County Recorder
04-25-2008 09:14 AM Recording Fee \$13.00



ARIZONA NOTICE OF LOCATION (Lode Claim)

2000 APR 28 A 10: 05
PHOENIX, ARIZONA

| NOTICE IS HEREBY GIVEN THAT MILLROCK ALASKA LLC, whose mailing address is 111 West |
|---|
| 16 th Avenue, Bristol Bay Building, 3 rd Floor, Anchorage, AK 99501, by its undersigned agent, makes this |
| location of the GAL lode mining claim, in the Unknown Mining District, Graham County, |
| Arizona. |
| The general course of the claim is from East to West, and said claim is located within |
| ,,,, quarter(s) of Section(s), Township 8S, Range 19E, |
| GSRB&M, Graham County, Arizona. |
| This claim is 1500 feet in length and 600 feet in width. |
| This Notice of Location is posted on the center line of the claim. |
| The claim runs from the location monument on which this notice is posted 750 feet in a E'ly |
| direction to the East end line and 750 feet in a W'ly direction to the West end line. The claim |
| boundaries are marked by six monuments, one at each corner and one at the center of each end line. The |
| location monument on which this notice is posted is situated within Section, Township 8S, |
| Range 19E, GSRB&M, Graham County, Arizona, and is approximately 300 feet North and |
| 6,750 feet East from the SE corner of Section 1, Township 8S, Range 18E, GSRB&M, Pinal |
| County, Arizona. |
| The undersigned claims the ground as depicted on the map which is attached to a copy of this |
| Notice of Location filed in the office of the County Recorder, Graham County, Safford, Arizona. |
| The claim has been monumented in accordance with State and Federal law. Corner and location |
| monuments are substantial posts projecting at least four feet above the ground. |
| Located, dated, and posted on the ground this $215T$ day of FEBRUARY, 2008. |
| Millrock Alaska LLC (Owner) |
| |

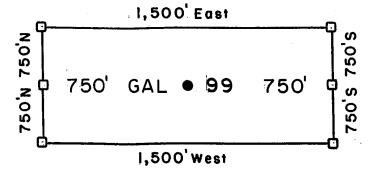
Minex Exploration

| 1,500 W | 13. | | 42 | MESONUL | 12943 |) • 95 ///((|
|------------|--------------------|------------------------|-----------|---------|-----------|---------------------|
| 900' N | 15 16 | 43.4 | 44 Spring | 1000 | 96 | 97 |
| 300 N | Ruins | 45 | 46 | 72 | 98 | 99 |
| 300 s | Oree 1 9 BM 424520 | 47.0 | 48 | 7.3 | (000 | 101 13 |
| 900 5 | 214 22 | 49. | 50 | 74 | 102 | • 103 13 |
| 500 3 | | 51 | 52 | 75 | • loa | •105 13 |
| 2.100'5 | | 600 | 5 | 76 9 ny | | 107 13 |
| 2,700 5 | 2 0 0 | -55 | 56.7 | 77 | 108 | 109 8 |
| 3,300 s | F2016016 | 5 7 | 58 | 78 | - LIO III | 8 |
| 3,900 3 | | 59 • | 60• | 79 | [-112][] | 3. [3] |
| | | | | 2/1 | | |
| SCALE | | 4798 S' ш 79 | u u | u V | W - | Life to the second |
| linch = | | 0 | 200 | 000 | 250 E | 8 |
| 2,000 | | 8 | 5465 X | | | ` \$\\$` |
| 3R 8 E, 69 | B/SRM> | K | ID E | , G 8 | | |

Graham County, AZ

All GAL Location Monuments are tied to the SE Corner of Section I, T.8 S-R 18 E, G & SRM, Pinal County, AZ.

All GAL Lode Claims are 600' X 1,500' except GAL 80, 81, 114 and L15, which are 300' X 1,500'.



Millrock Alaska LLC III West 16th Avenue Bristol Bay Building, 3rd Floor Anchorage, AK 99501

- - Monument

ALL MONUMENTS ARE SUBSTAN-TIAL POSTS, 4' ABOVE GROUND.

Attached To And Made A Part Of GAL 99 Location Notice Page 2 Of 2

2008-03490

Pase 1 of 2 Requested Bs: XPLORE, LLC Wends John, Graham Counts Recorder 04-25-2008 09:14 AM Recordins Fee \$13.00



ARIZONA NOTICE OF LOCATION (Lode Claim)

2008 APR 28 A 10: 06
PHOENIX, ARIZONA

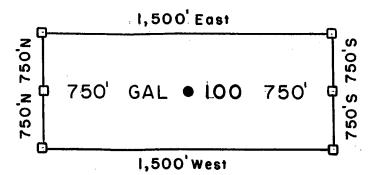
| NOTICE IS HEREBY GIVEN THAT MILLROCK ALASKA LLC, whose mailing address is 111 West |
|---|
| 16 th Avenue, Bristol Bay Building, 3 rd Floor, Anchorage, AK 99501, by its undersigned agent, makes this |
| location of the GAL/OO lode mining claim, in the Unknown Mining District, Graham County |
| Arizona. |
| The general course of the claim is from East to West, and said claim is located within |
| , NE, NW, quarter(s) of Section(s) 7.8, Township 8S, Range 19E |
| GSRB&M, Graham County, Arizona. |
| This claim is 1500 feet in length and 600 feet in width. |
| This Notice of Location is posted on the center line of the claim. |
| The claim runs from the location monument on which this notice is posted 750 feet in a E'ly |
| direction to the East end line and 750 feet in a W'ly direction to the West end line. The claim |
| boundaries are marked by six monuments, one at each corner and one at the center of each end line. The |
| location monument on which this notice is posted is situated within Section, Township 8S, |
| Range 19E, GSRB&M, Graham County, Arizona, and is approximately 300 feet South and |
| 5,250 feet East from the SE corner of Section 1, Township 8S, Range 18E, GSRB&M, Pinal |
| County, Arizona. |
| The undersigned claims the ground as depicted on the map which is attached to a copy of this |
| Notice of Location filed in the office of the County Recorder, Graham County, Safford, Arizona. |
| The claim has been monumented in accordance with State and Federal law. Corner and location |
| monuments are substantial posts projecting at least four feet above the ground. |
| Located, dated, and posted on the ground this 215T day of FEBRUARY, 2008. |
| |
| Millrock Alaska LLC (Owner) |
| A = A |
| By(Agent) |
| Minex Exploration |

| ie i | OO //N | | 130 | 14 S | | #2.*\(\(\) | | W 94 | ລ `?`95 ∦((((|
|----------|---------------|---------------|-----------|-----------|----------------|---------------|--|----------|----------------------|
| | 00 N | | 15. | 6 | 434 | 44 Spring | 1 2 60 | 96 | 97 |
| 三 | OØ N | | | Ruins 18 | 45 | 46. | 72. | 98 | 99 |
| 3 | 00' 8 | | greek 19. | BM 424520 | 147 | 48 | 73 05288 | •000 | *101 134 |
| | 00' S | | 21- | \$ 22 | 49 | 50 | 74 | 105 | • 03 3 |
| | 00 s | | 60 | | 5.50 | 52 | 75. | 104 | •105 3 |
| 2 | 100' S | To the second | | | 4800 | 5 | 76 9 a n | on • 106 | 107 13 |
| 400 | 700 s | | 12 2 | | -155 | 56.7 | | •168 | 109 B |
| 3, | 300' s | | | | 5.7° | 58 | 78 | 10 | |
| K) a | 900' \$ | | A SAMONIE | | 59 • | 60• | 79 | •112 | 13 • 7 |
| | | | | | | | The state of the s | 7115 | |
| | SCAL Linct | 生くの思 | | 4 | 4798 S wing | 25 25 0 | 90.0 | 250 E | 99 69 |
| | 2,00 | 9 | SR | M | | | C Q | Vendo | S |
| 77.14 | - | | | MYI | | | , GA | | |

Graham County, AZ

All GAL Location Monuments are tied to the SE Corner of Section I, T. 8 S-R 18 E, G & SRM, Pinal County, AZ.

All GAL Lode Claims are 600' X 1,500' except GAL 80,81,114 and 115, which are 300' X 1,500'.



Millrock Alaska LLC III West 16th Avenue Bristol Bay Building, 3rd Floor Anchorage, AK 99501 ■ = Location Monument 22 STATE

□ = Claim Corner/End Center

Monument

ALL MONUMENTS ARE SUBSTAN
TIAL POSTS, 4' ABOVE GROUND.

Attached To And Made A Part Of GAL IOO Location Notice Page 2 Of 2

2008-03491 Pase 1 of 2 Requested By: XPLORE, LLC Wendy John, Graham County Recorder 04-25-2008 09:14 AM Recording Fee \$13.00





ARIZONA NOTICE OF LOCATION (Lode Claim)

PHOENIX, ARIZONA

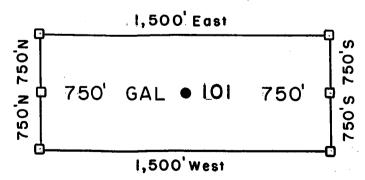
| NOTICE IS HEREBY GIVEN THAT MILLROCK ALASKA LLC, whose mailing address is 111 west |
|---|
| 16 th Avenue, Bristol Bay Building, 3 rd Floor, Anchorage, AK 99501, by its undersigned agent, makes this |
| location of the GAL/O/lode mining claim, in the Unknown Mining District, Graham County |
| Arizona. |
| The general course of the claim is from East to West, and said claim is located within,,, quarter(s) of Section(s), Township 8S, Range 19E, |
| GSRB&M, Graham County, Arizona. |
| This claim is 1500 feet in length and 600 feet in width. |
| This Notice of Location is posted on the center line of the claim. |
| The claim runs from the location monument on which this notice is posted $\frac{750}{}$ feet in a E'ly |
| direction to the East end line and 750 feet in a W'ly direction to the West end line. The claim |
| boundaries are marked by six monuments, one at each corner and one at the center of each end line. The |
| location monument on which this notice is posted is situated within Section, Township 8S, |
| Range 19E, GSRB&M, Graham County, Arizona, and is approximately 300 feet South and 6,750 feet East from the SE corner of Section 1, Township 8S, Range 18E, GSRB&M, Pinal |
| County, Arizona. |
| The undersigned claims the ground as depicted on the map which is attached to a copy of this |
| Notice of Location filed in the office of the County Recorder, Graham County, Safford, Arizona. |
| The claim has been monumented in accordance with State and Federal law. Corner and location |
| monuments are substantial posts projecting at least four feet above the ground. |
| Located, dated, and posted on the ground this 215T day of FEBRUARY, 2008. |
| |
| Millrock Alaska LLC (Owner) |
| By(Agent) |
| Minex Exploration/ |

| 1,500 N | 30 19 | 345 | | 1797 ONU | (1.94) | 5) * 95 W//((|
|----------|---------------------|--------------|-----------|-----------------------|--------|--|
| 900' N | 15 N6 | 434 | 44 Spring | A 1.00 | 96 | 97 |
| 300 N | Ruins | 8 45 | 46. | 72. | 98 | 99 |
| 300'8 | Creek 19 8 BM 42452 | 0 47 | 48• | 73 05288 | 000 | *101 13 |
| 900 8 | 21-11- 22 | 49. | 50 | 74 | 102 | 03 3 |
| 1.500 S | | 8 9 5 1 | 52 | 75 | MOA | 105 13 |
| 2,100 3 | | 153 | 5 A • | 76 9 any | • 106 | 107 13 |
| 2,700 \$ | 000 | 55 | 56.7 | 77: | 108 | 8 eor en |
| 3,300 s | | 5 7 × 520 | 58 | 78 | 101 | |
| 3,900 8 | | > 59 ♦ | 60• | 79 | -112 | 13 7 |
| Some | | | | Park. | | The state of the s |
| SCALE | | 4798 S шу | 250 E | .00 00 00 00 | 20 | E 20 |
| 2,000 | | 000 | 5465 X | 10 | 10 Co | |
| R 18 E, | 8 SRM | R | 19 E, | G 8 | SRM | |

Graham County, AZ

All GAL Location Monuments are tied to the SE Corner of Section 1, T. 8 S-R 18 E, G & SRM, Pinal County, AZ.

All GAL Lode Claims are $600' \times 1,500' \text{ except GAL } 80,81,114 \text{ and } 15, \text{ which are } 300' \times 1,500'.$



Millrock Alaska LLC III West 16th Avenue Bristol Bay Building, 3rd Floor Anchorage, AK 99501 ■ = Location Monument APRINGERING AZ STATE OF STATE OF BESTANTIAL POSTS, 4' ABOVE GROUND.

Attached To And Made A Part Of GAL IOI Location Notice Page 2 Of 2

(Agent)

2008-03492 Page 1 of 2 Requested By: XPLORE, LLC

Wends John, Graham Counts Recorder 04-25-2008 09:14 AM Recordins Fee \$13.00



ARIZONA NOTICE OF LOCATION (Lode Claim)

000

| NOTICE IS HEREBY GIVEN THAT MILLROCK ALASKA LLC, whose mailing address is 111 West |
|---|
| 16 th Avenue, Bristol Bay Building, 3 rd Floor, Anchorage, AK 99501, by its undersigned agent, makes this |
| location of the GAL / OZ lode mining claim, in the Unknown Mining District, Graham County, |
| Arizona. |
| The general course of the claim is from East to West, and said claim is located within,,,, quarter(s) of Section(s),, Township 8S, Range 19E, |
| GSRB&M, Graham County, Arizona. |
| This claim is 1500 feet in length and 600 feet in width. |
| This Notice of Location is posted on the center line of the claim. |
| The claim runs from the location monument on which this notice is posted 750 feet in a E'ly |
| direction to the East end line and 750 feet in a W'ly direction to the West end line. The claim |
| boundaries are marked by six monuments, one at each corner and one at the center of each end line. The |
| location monument on which this notice is posted is situated within Section, Township 8S, |
| Range 19E, GSRB&M, Graham County, Arizona, and is approximately 900 feet South and |
| 5,750 feet East from the SE corner of Section 1, Township 8S, Range 18E, GSRB&M, Pinal |
| County, Arizona. |
| The undersigned claims the ground as depicted on the map which is attached to a copy of this |
| Notice of Location filed in the office of the County Recorder, Graham County, Safford, Arizona. |
| The claim has been monumented in accordance with State and Federal law. Corner and location |
| monuments are substantial posts projecting at least four feet above the ground. |
| Located, dated, and posted on the ground this 215T day of FEBRUARY, 2008. |
| |
| Millrock Alaska LLC (Owner) |
| |

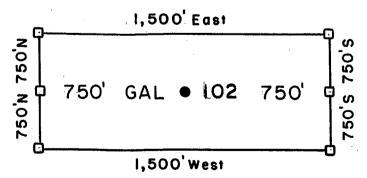
Minex/Exploration

| 1,500 W | 130/1/19 | 355 MANN | | 17797 ONU | (12 94) | |
|-----------------|---------------------|-----------------------|----------------|--|-------------------|---------|
| 900 N | 15 - V6 | 43 | 44 Spring | 100 | 96 | 97 |
| 300 N | Rums | 45 | 46. | 72 | 98 | 199 |
| 300' s | Creek 19. BM 424 20 | 747 | 48• | 73 5288 | 000 | 101 134 |
| 900 | 21- 22 | 49 | 50 | 74 | 102 | • 03 13 |
| 500 3 | | 505 | 52 | 75 | -10A | 105 13 |
| 2,100' \$ | | 53 | 5 | 76 9 any | • 106 | 107 113 |
| 2,700 \$ | 12 016 | | 7 | | 108 | 109 8 |
| 5,300 s | 22016 | 5 7 | 58 | 78 | 10-1 | 8 |
| 3,900'\$ | | 59 | 60• | 79. | -112 | 3 |
| | | | | The state of the s | | |
| SCALE | | 4798 S L 29 | u | m V | 250 E | |
| Linch = | | | 25 25 25 | 09 | The second second | 6,750 |
| 2,000 R 18 F | 8 SRM | | 5465 X | 60 | e Ba | S S |
| TO LINE | | 過人「「 | | , OF O | | |

Graham County, AZ

All GAL Location Monuments are tied to the SE Corner of Section I, T. 8 S-R 18 E, G & SRM, Pinal County, AZ.

All GAL Lode Claims are 600' X 1,500' except GAL 80,81,114 and L15, which are 300' X 1,500'.



Millrock Alaska LLC III West 16th Avenue Bristol Bay Building, 3rd Floor Anchorage, AK 99501 ● = Location Monument AZ STEEL AZ STEE

Attached To And Made A Part Of GAL 102 Location Notice Page 2 Of 2

(Agent)

2008-03493
Pase 1 of 2
Requested By: XPLORE, LLC
Wendy John, Graham County Recorder
04-25-2008 09:14 AM Recording Fee \$13.00



ARIZONA NOTICE OF LOCATION (Lode Claim)

2008 APR 28 A 10: 08
PHOENIX, ARIZONA

| NOTICE IS HEREBY GIVEN THAT MILLROCK ALASKA LLC, whose mailing address is 111 West |
|---|
| 16 th Avenue, Bristol Bay Building, 3 rd Floor, Anchorage, AK 99501, by its undersigned agent, makes this |
| location of the GAL lode mining claim, in the Unknown Mining District, Graham County, |
| Arizona. |
| The general course of the claim is from East to West, and said claim is located within, |
| ,, quarter(s) of Section(s), Township 8S, Range 19E, |
| GSRB&M, Graham County, Arizona. |
| This claim is 1500 feet in length and 600 feet in width. |
| This Notice of Location is posted on the center line of the claim. |
| The claim runs from the location monument on which this notice is posted 750 feet in a E'ly |
| direction to the East end line and 750 feet in a W'ly direction to the West end line. The claim |
| boundaries are marked by six monuments, one at each corner and one at the center of each end line. The |
| location monument on which this notice is posted is situated within Section, Township 8S, |
| Range 19E, GSRB&M, Graham County, Arizona, and is approximately 900 feet South and |
| 6,750 feet East from the SE corner of Section 1, Township 8S, Range 18E, GSRB&M, Pinal |
| County, Arizona. |
| The undersigned claims the ground as depicted on the map which is attached to a copy of this |
| Notice of Location filed in the office of the County Recorder, Graham County, Safford, Arizona. |
| The claim has been monumented in accordance with State and Federal law. Corner and location |
| monuments are substantial posts projecting at least four feet above the ground. |
| Located, dated, and posted on the ground this 215T day of FEBRUARY, 2008. |
| |
| Millrock Alaska LLC (Owner) |

Ву

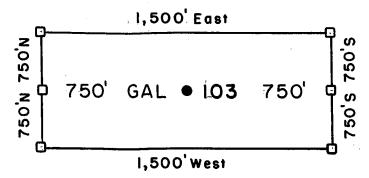
Minex Exploration

| 1,500 | N 13. | | 35500000 | 32 | REPROJUK | 51943 | |
|---------------|---|------------|--|-------------|--|---------|-------------|
| 900 | N - 5 | 6/16 | 434 | 44 Spring | 7000 | 96 | 97 |
| 300 | N. S. | Ruins | 45 | 46 | 72 • | 98 | e 99 |
| 300 | S Oreel 19. | XBM 424520 | 47 0 | 48 | 73 | ·000 | 101 134 |
| 900 | 5 | 22 | 49. | 50 • | 74 | 102 | 03 3 |
| M. 100 | | | 5.5 | 52 | 75 | 104 | · 105 131 |
| 2,100 | | M OCE | 53 | 3 | 76 9 anyo | n • 106 | 107 13 |
| 400 2,700 | 12 | | 755 | 7 | 273 | •108 | 109 8 |
| 3,900 | S (150) | | 57 520 | 58 • 60• | 78 • | -112 11 | 3 |
| | | | | | The state of the s | | |
| SCA I m | 名形/ / C2/月日 日からつか。 | | \$ 1 10 0 0 0 0 0 0 0 0 0 0 0 0 0 0 0 0 0 | 250°. | 909 | 250 E | 6,750 E |
| 2,0 R 18 E | , G & SE | M | ® R | 19 E, | | SRM | |

Graham County, AZ

All GAL Location Monuments are tied to the SE Corner of Section 1, T.8 S-R 18 E, G & SRM, Pinal County, AZ.

All GAL Lode Claims are 600' X 1,500' except GAL 80,81,114 and 115, which are 300' X 1,500'.



Millrock Alaska LLC III West 16th Avenue Bristol Bay Building, 3rd Floor Anchorage, AK 99501 ■ = Location Monument AZSTATE OFF AZSTATE OFF BUBSTANTIAL POSTS, 4' ABOVE GROUND.

Attached To And Made A Part Of GAL 103 Location Notice Page 2 Of 2

(Agent)

2008-03494
Pase 1 of 2
Requested By: XPLORE, LLC
Wendy John, Graham County Recorder
04-25-2008 09:14 AM Recording Fee \$13.00



ARIZONA NOTICE OF LOCATION (Lode Claim)

2008 APR 28 A 10: 08
PHOENIX, ARIZONA

| NOTICE IS HEREBY GIVEN THAT MILLROCK ALASKA LLC, whose mailing address is 111 West |
|---|
| 16 th Avenue, Bristol Bay Building, 3 rd Floor, Anchorage, AK 99501, by its undersigned agent, makes this |
| location of the GAL 104 lode mining claim, in the Unknown Mining District, Graham County, |
| Arizona. |
| The general course of the claim is from East to West, and said claim is located within,,,, quarter(s) of Section(s),, Township 8S, Range 19E, |
| GSRB&M, Graham County, Arizona. |
| This claim is 1500 feet in length and 600 feet in width. |
| This Notice of Location is posted on the center line of the claim. |
| The claim runs from the location monument on which this notice is posted |
| direction to the East end line and 750 feet in a W'ly direction to the West end line. The claim |
| boundaries are marked by six monuments, one at each corner and one at the center of each end line. The |
| location monument on which this notice is posted is situated within Section, Township 8S, |
| Range 19E, GSRB&M, Graham County, Arizona, and is approximately <u>1500</u> feet South and |
| 5, 250 feet East from the SE corner of Section 1, Township 8S, Range 18E, GSRB&M, Pinal |
| County, Arizona. |
| The undersigned claims the ground as depicted on the map which is attached to a copy of this |
| Notice of Location filed in the office of the County Recorder, Graham County, Safford, Arizona. |
| The claim has been monumented in accordance with State and Federal law. Corner and location |
| monuments are substantial posts projecting at least four feet above the ground. |
| Located, dated, and posted on the ground this 215T day of FEBRUARY, 2008. |
| Millrock Alaska LLC (Owner) |

By

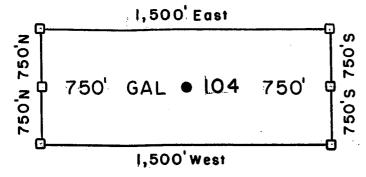
Minex Exploration

| 96 97 130 31 900 NO A L |
|--|
| 72 98 99 32 33 |
| 73.00 100 139 300'S |
| 74 102 03 35 0 900'S |
| ■ ビントはパイン ががたけし (単元・オンラックに20mのほうと) マニニンははニントス (名) はまけた ジェルス (ス) (20m) フェー・コントス (ス) (20m) フェーン・ストス (20m) フェーン |
| 75 - 106 - 107 37 - 2,100'S |
| 2,700 6 9 |
| |
| |
| TO SOLVE CONTROLLED TO THE CON |
| TO THE MENT OF THE MENT OF THE PARTY OF THE |
| SCALE. |
| |
| R 19 E, G & SRM 2,000 |
| |

GAL 23-137 Lode Claims - Located February 21,2008

All GAL Location Monuments are tied to the SE Corner of Section I, T. 8 S-R 18 E, G & SRM, Pinal County, AZ.

All GAL Lode Claims are 600' X 1,500' except GAL 80,81,114 and L15, which are 300' X 1,500'.



Millrock Alaska LLC
III West 16th Avenue
Bristol Bay Building, 3rd Floor
Anchorage, AK 99501

- = Location Monument
- ☐ = Claim Corner/End Center

Monument

TIAL POSTS, 4' ABOVE GROUND.

Attached To And Made A Part Of GAL 104 Location Notice Page 2 Of 2

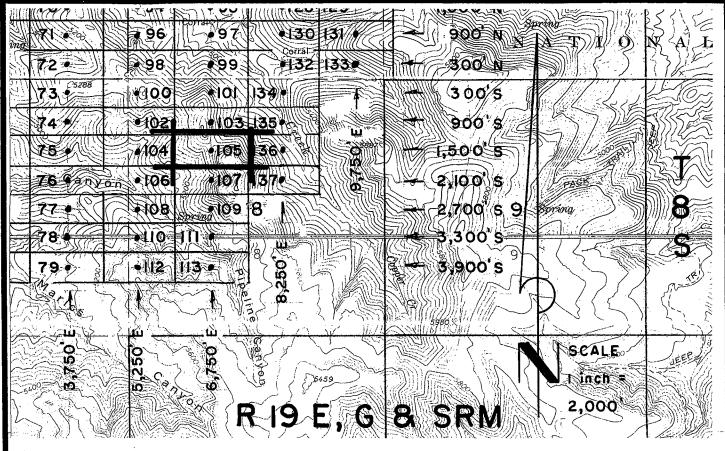
2008-03495 Pase 1 of 2 Requested By: XPLORE, LLC Wendy John, Graham County Recorder 04-25-2008 09:14 AM Recording Fee \$13.00



ARIZONA NOTICE OF LOCATION (Lode Claim)

| NOTICE IS HEREBY GIVEN THAT MILLROCK ALASKA LLC, whose mailing address is 111 West |
|---|
| 16 th Avenue, Bristol Bay Building, 3 rd Floor, Anchorage, AK 99501, by its undersigned agent, makes this |
| location of the GAL 105 lode mining claim, in the Unknown Mining District, Graham County, |
| Arizona. |
| The general course of the claim is from East to West, and said claim is located within |
| ,,,, quarter(s) of Section(s), Township 8S, Range 19E, |
| GSRB&M, Graham County, Arizona. |
| This claim is 1500 feet in length and 600 feet in width. |
| This Notice of Location is posted on the center line of the claim. |
| The claim runs from the location monument on which this notice is posted 750 feet in a E'ly |
| direction to the East end line and 750 feet in a W'ly direction to the West end line. The claim |
| boundaries are marked by six monuments, one at each corner and one at the center of each end line. The |
| location monument on which this notice is posted is situated within Section, Township 8S, |
| Range 19E, GSRB&M, Graham County, Arizona, and is approximately 1,500 feet South and |
| 6750 feet East from the SE corner of Section 1, Township 8S, Range 18E, GSRB&M, Pinal |
| County, Arizona. |
| The undersigned claims the ground as depicted on the map which is attached to a copy of this |
| Notice of Location filed in the office of the County Recorder, Graham County, Safford, Arizona. |
| The claim has been monumented in accordance with State and Federal law. Corner and location |
| monuments are substantial posts projecting at least four feet above the ground. |
| Located, dated, and posted on the ground this |
| Millrook Alanka I I C (Ouman) |
| Millrock Alaska LLC (Owner) |
| |
| By(Agent) |

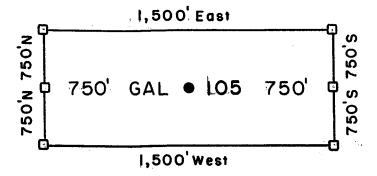
Minex Exploration



GAL 23-137 Lode Claims - Located February 21,2008

All GAL Location Monuments are tied to the SE Corner of Section I, T. 8 S-R 18 E, G & SRM, Pinal County, AZ.

All GAL Lode Claims are 600' X 1,500' except GAL 80 815 114 and 115, which are 300' X 1,500'.



Millrock Alaska LLC
III West 16th Avenue
Bristol Bay Building, 3rd Floor
Anchorage, AK 99501

■ = Location Monument

□ = Claim Corner Ænd Center

Monument

ALL MONUMENTS ARE SUBSTAN
TIAL POSTS, 4' ABOVE GROUND.

Attached To And Made A Part Of GAL 105 Location Notice Page 2 Of 2

manus manus

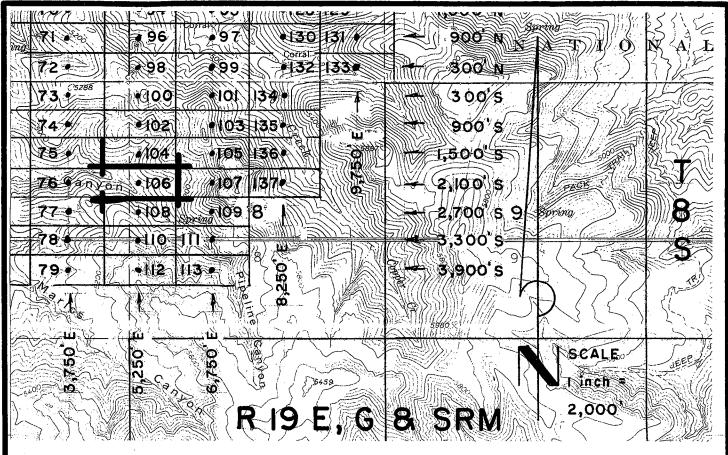
2008-03496
Pase 1 of 2
Requested By: XPLORE, LLC
Wendy John, Graham County Recorder
04-25-2008 09:14 AM Recording Fee \$13.00



2000 APR 28 A 10: 09
PHOENIX, ARIZONA

ARIZONA NOTICE OF LOCATION (Lode Claim)

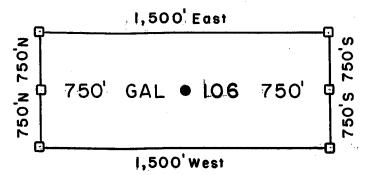
| NOTICE IS HEREBY GIVEN THAT MILLROCK ALASKA LLC, whose mailing address is 111 West |
|---|
| 16 th Avenue, Bristol Bay Building, 3 rd Floor, Anchorage, AK 99501, by its undersigned agent, makes this |
| location of the GAL lode mining claim, in the Unknown Mining District, Graham County, |
| Arizona. |
| The general course of the claim is from East to West, and said claim is located within, |
| , NE, Nw, quarter(s) of Section(s) 7,8, Township 8S, Range 19E, |
| GSRB&M, Graham County, Arizona. |
| This claim is 1500 feet in length and 600 feet in width. |
| This Notice of Location is posted on the center line of the claim. |
| The claim runs from the location monument on which this notice is posted feet in a E'ly |
| direction to the East end line and 750 feet in a W'ly direction to the West end line. The claim |
| boundaries are marked by six monuments, one at each corner and one at the center of each end line. The |
| location monument on which this notice is posted is situated within Section, Township 8S, |
| Range 19E, GSRB&M, Graham County, Arizona, and is approximately Z/OO feet South and |
| 5,250 feet East from the SE corner of Section 1, Township 8S, Range 18E, GSRB&M, Pinal |
| County, Arizona. |
| The undersigned claims the ground as depicted on the map which is attached to a copy of this |
| Notice of Location filed in the office of the County Recorder, Graham County, Safford, Arizona. |
| The claim has been monumented in accordance with State and Federal law. Corner and location |
| monuments are substantial posts projecting at least four feet above the ground. |
| Located, dated, and posted on the ground this215T day of _FEBRUARY, 2008. |
| |
| Millrock Alaşka LLC (Owner) |
| M = 1 |
| By(Agent) |
| Minex Exploration / |
| |



GAL 23-137 Lode Claims - Located February 21,2008

All GAL Location Monuments are tied to the SE Corner of Section I, T.8 S-R I8 E, G & SRM, Pinal County, AZ.

All GAL Lode Claims are 600' X 1,500' except GAL 80,81,114 and L15, which are 300' X 1,500'.



Millrock Alaska LLC
III West 16th Avenue
Bristol Bay Building, 3rd Floor
Anchorage, AK 99501

■ = Location Monument

AZSTATE

AZSTATE

ALL MONUMENTS ARE SUBSTAN
TIAL POSTS, 4' ABOVE GROUND.

Attached To And Made A Part Of GAL 106 Location Notice Page 2 Of 2

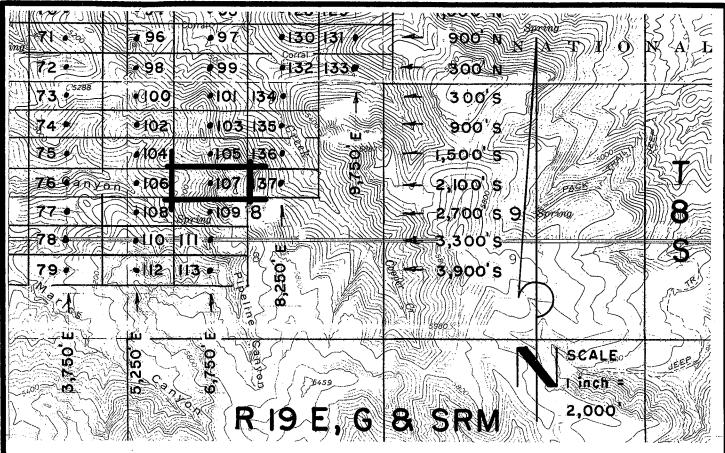


2008-03497 Page 1 of 2 Requested By: XPLORE, LLC Wendy John, Graham County Recorder 04-25-2008 09:14 AM Recording Fee \$13.00



ARIZONA NOTICE OF LOCATION (Lode Claim)

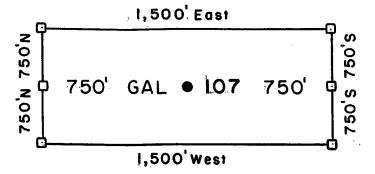
| NOTICE IS HEREBY GIVEN THAT MILLROCK ALASKA LLC, whose mailing address is 111 West |
|--|
| 16 th Avenue, Bristol Bay Building, 3 rd Floor, Anchorage, AK 99501, by its undersigned agent, makes this |
| location of the GAL lode mining claim, in the Unknown Mining District, Graham County, |
| Arizona. |
| The general course of the claim is from East to West, and said claim is located within,,,, quarter(s) of Section(s), Township 8S, Range 19E, |
| GSRB&M, Graham County, Arizona. |
| This claim is 1500 feet in length and 600 feet in width. |
| This Notice of Location is posted on the center line of the claim. |
| The claim runs from the location monument on which this notice is posted 750 feet in a E'ly |
| direction to the East end line and 750 feet in a W'ly direction to the West end line. The claim |
| boundaries are marked by six monuments, one at each corner and one at the center of each end line. The |
| location monument on which this notice is posted is situated within Section, Township 8S, |
| Range 19E, GSRB&M, Graham County, Arizona, and is approximately Z,/OO feet South and |
| 6,750 feet East from the SE corner of Section 1, Township 8S, Range 18E, GSRB&M, Pinal |
| County, Arizona. |
| The undersigned claims the ground as depicted on the map which is attached to a copy of this |
| Notice of Location filed in the office of the County Recorder, Graham County, Safford, Arizona. |
| The claim has been monumented in accordance with State and Federal law. Corner and location |
| monuments are substantial posts projecting at least four feet above the ground. |
| Located, dated, and posted on the ground this215T day of _FEBRUARY, 2008. |
| |
| Millrock Alaska LLC (Owner) |
| By(Agent) Minex Exploration |
| J |



GAL 23-137 Lode Claims - Located February 21,2008

All GAL Location Monuments are tied to the SE Corner of Section I, I 8 S-R 18 E, G & SRM, Pinal County, AZ.

All GAL Lode Claims are 600' X 1,500' except GAL 80,81,114 and U5, which are 300' X 1,500'.



Millrock Alaska LLC
III West 16th Avenue
Bristol Bay Building, 3rd Floor
Anchorage, AK 99501

■ = Location Monument 28 RECEIVED

AZ STATE OF THE OF THE

Attached To And Made A Part Of GAL 107 Location Notice Page 2 Of 2

2008-13498
Pase 1 of 2
Requested By: XPLORE, LLC
Wendy John, Graham County Recorder
04-25-2008 09:14 AM Recording Fee \$13.00



ARIZONA NOTICE OF LOCATION (Lode Claim)

RECEIVED
S.L.M. AZ STATE OFFICE

2000 APR 28 A 10: 09

PHOENIX, ARIZONA

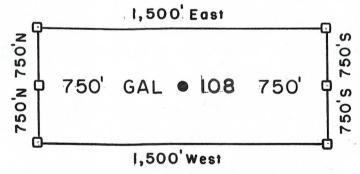
| NOTICE IS HEREBY GIVEN THAT MILLROCK ALASKA LLC, whose mailing address is 111 West |
|---|
| 16 th Avenue, Bristol Bay Building, 3 rd Floor, Anchorage, AK 99501, by its undersigned agent, makes this |
| location of the GAL lode mining claim, in the Unknown Mining District, Graham County, |
| Arizona. |
| The general course of the claim is from East to West, and said claim is located within, |
| , NE\$5E, NW\$5Wquarter(s) of Section(s) 7,8, Township 8S, Range 19E, |
| GSRB&M, Graham County, Arizona. |
| This claim is 1500 feet in length and 600 feet in width. |
| This Notice of Location is posted on the center line of the claim. |
| The claim runs from the location monument on which this notice is posted 750 feet in a E'ly |
| direction to the East end line and 750 feet in a W'ly direction to the West end line. The claim |
| boundaries are marked by six monuments, one at each corner and one at the center of each end line. The |
| location monument on which this notice is posted is situated within Section, Township 8S, |
| Range 19E, GSRB&M, Graham County, Arizona, and is approximately 2, 700 feet South and |
| 5, 750 feet East from the SE corner of Section 1, Township 8S, Range 18E, GSRB&M, Pinal |
| County, Arizona. |
| The undersigned claims the ground as depicted on the map which is attached to a copy of this |
| Notice of Location filed in the office of the County Recorder, Graham County, Safford, Arizona. |
| The claim has been monumented in accordance with State and Federal law. Corner and location |
| monuments are substantial posts projecting at least four feet above the ground. |
| Located, dated, and posted on the ground this 215T day of FEBRUARY, 2008. |
| |
| Millrock Alaska LLC (Owner) |
| \mathcal{M} |
| By(Agent) |
| Minex Exploration |

| MUNICOSTA LIMASIA | TOME AND IT AND INCOME THE TOTAL OF THE PROPERTY OF THE PROPER |
|------------------------------|--|
| ing 71 300 | 96 97 130 131 900 N A L |
| 72. | 98 99 132 1330 300 N |
| 73 | *100 101 134 300'S |
| 74 | •102 •103 35• 900'S |
| 75 | •104 •105 36• C |
| 76 9 anyon | 104 105 136 0 1,500'S 107 137 0 2,100'S |
| | 2,700 S 9 Spring 8 |
| 78 | 3,300'\$ |
| 79 | •112 113 • 99 3,900's |
| | |
| , in , | 10 10 10 10 10 10 10 10 10 10 10 10 10 1 |
| , <u>7</u> 20 | SCALE SCALE INCH TO SCALE SCAL |
| 5400 | |
| | R 19 E, G & SRM 2,000 |
| F - 1081, 1968,7 1 5 500.17. | Month of the state |

GAL 23-137 Lode Claims - Located February 21,2008

All GAL Location Monuments are tied to the SE Corner of Section I, T. 8 S-R 18 E, G & SRM, Pinal County, AZ.

All GAL Lode Claims are 600' X 1,500' except GAL 80,81, 144 and 115, which are 300' X 1,500'.



Millrock Alaska LLC III West 16th Avenue Bristol Bay Building, 3rd Floor Anchorage, AK 99501 ■ = Location Monument > All | Center | Center | Monument

ALL MONUMENTS ARE SUBSTAN-TIAL POSTS, 4' ABOVE GROUND.

Attached To And Made A Part Of GAL 108 Location Notice Page 2 Of 2

2008-03499
Pase 1 of 2
Requested By: XPLORE, LLC
Wendy John, Graham County Recorder
04-25-2008 09:14 AM Recording Fee \$13.00



ARIZONA NOTICE OF LOCATION (Lode Claim)

2008 APR 28 A 10: 09
PHOENIX, ARIZONA

| NOTICE IS HEREBY GIVEN THAT MILLROCK ALASKA LLC, whose mailing address is 111 West |
|---|
| 16 th Avenue, Bristol Bay Building, 3 rd Floor, Anchorage, AK 99501, by its undersigned agent, makes this |
| location of the GAL/O 9 lode mining claim, in the Unknown Mining District, Graham County |
| Arizona. |
| The general course of the claim is from East to West, and said claim is located within |
| ,, Nω≰5ω, quarter(s) of Section(s), Township 8S, Range 19E, |
| GSRB&M, Graham County, Arizona. |
| This claim is 1500 feet in length and 600 feet in width. |
| This Notice of Location is posted on the center line of the claim. |
| The claim runs from the location monument on which this notice is posted $\frac{750}{}$ feet in a E'ly |
| direction to the East end line and 750 feet in a W'ly direction to the West end line. The claim |
| boundaries are marked by six monuments, one at each corner and one at the center of each end line. The |
| location monument on which this notice is posted is situated within Section, Township 8S, |
| Range 19E, GSRB&M, Graham County, Arizona, and is approximately Z, 700 feet South and |
| 6,750 feet East from the SE corner of Section 1, Township 8S, Range 18E, GSRB&M, Pinal |
| County, Arizona. |
| The undersigned claims the ground as depicted on the map which is attached to a copy of this |
| Notice of Location filed in the office of the County Recorder, Graham County, Safford, Arizona. |
| The claim has been monumented in accordance with State and Federal law. Corner and location |
| monuments are substantial posts projecting at least four feet above the ground. |
| Located, dated, and posted on the ground this 21 ST day of FEBRUARY, 2008. |
| |

Millrock Alaska LLC (Owner)

Minex Exploration

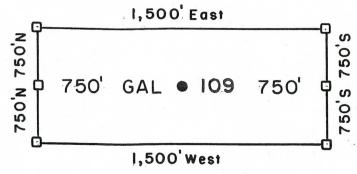
_(Agent)

| HUNGOY THE WINGS IN | EIMTE (KOO) T. VO HILLIHITAN | VIII I | WAS CALLED TO THE PARTY OF THE | |
|---------------------|------------------------------|--------------|---|---------------|
| ing 71 200 | 96 97 | 30 31 | 900'N Sprin | |
| 72 | 98 99 | 32 133 | 300 N | 新学子 沿建 |
| | 000 101 134 | | 300'5 | |
| 74* | 102 103 350 | | 900's | |
| | 104 •185 136• | | 1,500'5 | |
| | 106 300 107 1370 | | 2,100,2 | PACK |
| | 108 spring 8 8 | | 2,700°s 9 | ina |
| | 110. 111 | | 3,300's | 8 |
| 79 | 112 113 • 000 | | 3,900's | T. T. |
| LVON MAN 2 3 1 | Was In | | 5980 8 | |
| | 500 | | | SCALE |
| 60 60 E | Co. 25. | 56459 | | inch = |
| | R 19 | E.G. | SRM | 2,000 |
| | | | | 1 |

GAL 23-137 Lode Claims - Located February 21, 2008

All GAL Location Monuments are tied to the SE Corner of Section I, T. 8 S-R 18 E, G & SRM, Pinal County, AZ.

All GAL Lode Claims are 600' X 1,500' except GAL 80,81,114 and U5, which are 300' X 1,500'.



Millrock Alaska LLC III West 16th Avenue Bristol Bay Building, 3rd Floor Anchorage, AK 99501 ● = Location Monument

AZ STATE OF END

Monument

ALL MONUMENT'S ARE SUBSTAN
TIAL POSTS, 4' ABOVE GROUND.

Attached To And Made A Part Of GAL 109 Location Notice Page 2 Of 2

2008-03500 Pase 1 of 2 Requested By: XPLORE, LLC Wendy John, Graham County Recorder 04-25-2008 09:14 AM Recordins Fee \$13.00



ARIZONA NOTICE OF LOCATION (Lode Claim)

B.L.M. AZ STATE OFF

2008 APR 28 A 10:

PHOENIX, ARIZONA

| NOTICE IS HEREBY GIVEN THAT MILLROCK ALASKA LLC, whose mailing address is 111 West |
|---|
| 16 th Avenue, Bristol Bay Building, 3 rd Floor, Anchorage, AK 99501, by its undersigned agent, makes this |
| location of the GAL lode mining claim, in the Unknown Mining District, Graham County, |
| Arizona. |
| The general course of the claim is from East to West, and said claim is located within, |
| , <u>5E</u> , <u>5</u> w, quarter(s) of Section(s) <u>7,8</u> , Township 8S, Range 19E, |
| GSRB&M, Graham County, Arizona. |
| This claim is 1500 feet in length and 600 feet in width. |
| This Notice of Location is posted on the center line of the claim. |
| The claim runs from the location monument on which this notice is posted $\frac{750}{}$ feet in a E'ly |
| direction to the East end line and 750 feet in a W'ly direction to the West end line. The claim |
| boundaries are marked by six monuments, one at each corner and one at the center of each end line. The |
| location monument on which this notice is posted is situated within Section, Township 8S, |
| Range 19E, GSRB&M, Graham County, Arizona, and is approximately 3, 300 feet South and |
| 5,250 feet East from the SE corner of Section 1, Township 8S, Range 18E, GSRB&M, Pinal |
| County, Arizona. |
| The undersigned claims the ground as depicted on the map which is attached to a copy of this |
| Notice of Location filed in the office of the County Recorder, Graham County, Safford, Arizona. |
| The claim has been monumented in accordance with State and Federal law. Corner and location |
| monuments are substantial posts projecting at least four feet above the ground. |
| Located, dated, and posted on the ground this21 5T day ofFEBRUARY 2008. |
| |
| Millrock Alaska LLC (Owner) |
| |
| By (Agent) |

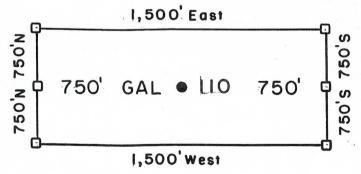
Minex Exploration (

| WINGOVO WINDS VEYT SE | | THE WASHINGTON | NEW CALL |
|--|--|--|----------|
| 96 P | 97 130 3 | 900'N S | TO BAE |
| 72. | 99 • 32 133 | 300 N | |
| 73.9 | *101 13** | 300'5 | |
| 74 | 03 35 | 900'5 | |
| 75. | Will Blink | 1,500 S | |
| 76 9 anyon • 106 | 105 136 C | 2,100'5 | PAGE |
| 77.008 | 8 eo. | 2,700°s 9 | pring 8 |
| 78 | | 3,300°s | |
| 79 | 8,250 | 3,900's | Te) |
| Mary Comments | 6 6 | A STATE OF THE STA | |
| | in The Contract of the Contrac | 5960 | |
| 250 | 09 6459 | | SCALE |
| n Co | 6459 | | Vinch = |
| | R 19 E, G | 8 SRM | 2,000 |
| The state of the s | | | a / / / |

GAL 23-137 Lode Claims - Located February 21,2008

All GAL Location Monuments are tied to the SE Corner of Section I, T. 8 S-R 18 E, G & SRM, Pinal County, AZ.

All GAL Lode Claims are 600' X 1,500' except GAL 80,81,114 and U5, which are 300' X 1,500'.



Millrock Alaska LLC
III West 16th Avenue
Bristol Bay Building, 3rd Floor
Anchorage, AK 99501

■ = Location Monument 28 ZSTATE OF TALE OF THE OFFI ALL MONUMENTS ARE SUBSTANTIAL POSTS, 4' ABOVE GROUND.

Attached To And
Made A Part Of
GAL Location Notice
Page 2 Of 2

(Agent)

2008-03501 Pase 1 of 2 Requested By: XPLORE, LLC Wendy John, Graham County Recorder 04-25-2008 09:14 AM Recordins Fee \$13.00



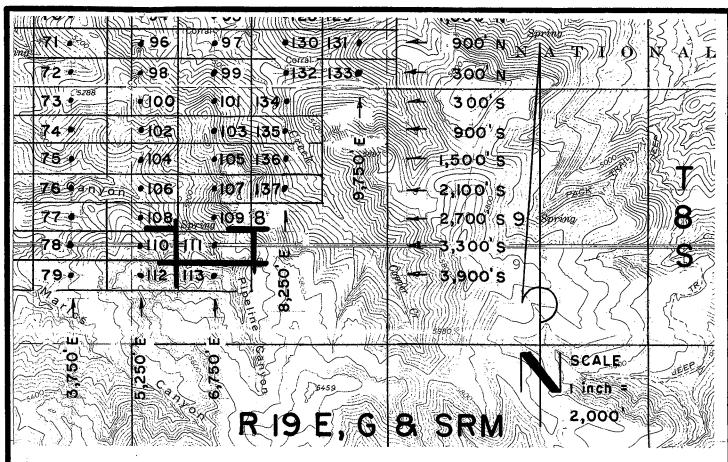
ARIZONA NOTICE OF LOCATION (Lode Claim)

PHOENIX, ARIZONA

| NOTICE IS HEREBY GIVEN THAT MILLROCK ALASKA LLC, whose mailing address is 111 West |
|---|
| 16 th Avenue, Bristol Bay Building, 3 rd Floor, Anchorage, AK 99501, by its undersigned agent, makes this |
| location of the GAL/ / lode mining claim, in the Unknown Mining District, Graham County, |
| Arizona. |
| The general course of the claim is from East to West, and said claim is located within, |
| ,, <u>5</u> quarter(s) of Section(s) <u>8</u> , Township 8S, Range 19E, |
| GSRB&M, Graham County, Arizona. |
| This claim is 1500 feet in length and 600 feet in width. |
| This Notice of Location is posted on the center line of the claim. |
| The claim runs from the location monument on which this notice is posted 750 feet in a E'ly |
| direction to the East end line and 750 feet in a W'ly direction to the West end line. The claim |
| boundaries are marked by six monuments, one at each corner and one at the center of each end line. The |
| location monument on which this notice is posted is situated within Section, Township 8S, |
| Range 19E, GSRB&M, Graham County, Arizona, and is approximately 3, 300 feet South and |
| <u>る, 75の</u> feet East from the SE corner of Section 1, Township 8S, Range 18E, GSRB&M, Pinal |
| County, Arizona. |
| The undersigned claims the ground as depicted on the map which is attached to a copy of this |
| Notice of Location filed in the office of the County Recorder, Graham County, Safford, Arizona. |
| The claim has been monumented in accordance with State and Federal law. Corner and location |
| monuments are substantial posts projecting at least four feet above the ground. |
| Located, dated, and posted on the ground this21 st day of _FEBRUARY, 2008. |
| Millrock Alaska LLC (Owner) |

Ву

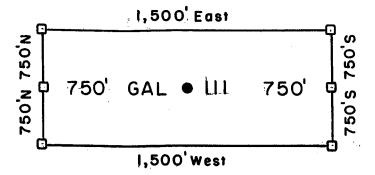
Minex Exploration



GAL 23-137 Lode Claims - Located February 21,2008

All GAL Location Monuments are tied to the SE Corner of Section I, T. 8 S-R 18 E, G & SRM, Pinal County, AZ.

All GAL Lode Claims are 600' X 1,500' except GAL 80,81,114 and LL5, which are 300' X 1,500'.



Millrock Alaska LLC
III West 16th Avenue
Bristol Bay Building, 3rd Floor
Anchorage, AK 99501

● = Location Monument AZ STATE OF AZ STATE OF SUBSTANTIAL POSTS, 4 ABOVE GROUND.

Attached To And
Made A Part Of
GAL III Location Notice
Page 2 Of 2

2008-03502
Pase 1 of 2
Requested By: XPLORE, LLC
Wendy John, Graham County Recorder
04-25-2008 09:14 AM Recording Fee \$13.00



ARIZONA NOTICE OF LOCATION (Lode Claim)

3.L.M. AZ STATE OFFICE

2000 APR 28 A 10: 09

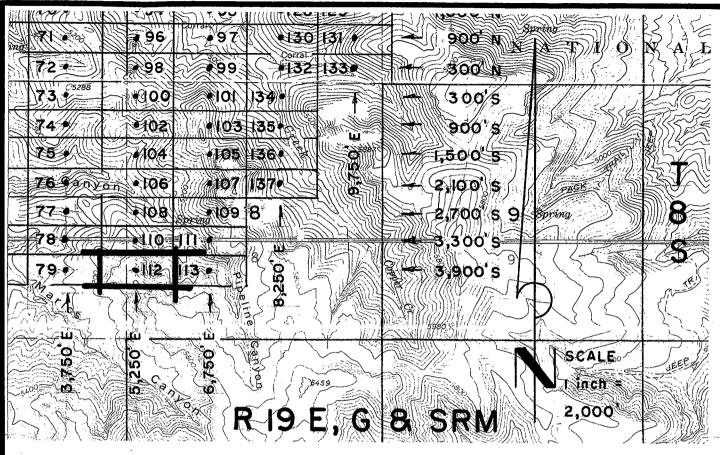
PHOENIX. ARIZONA

| NOTICE IS HEREBY GIVEN THAT MILLROCK ALASKA LLC, whose mailing address is 111 West |
|---|
| 16 th Avenue, Bristol Bay Building, 3 rd Floor, Anchorage, AK 99501, by its undersigned agent, makes this |
| location of the GAL //Z lode mining claim, in the Unknown Mining District, Graham County, |
| Arizona. |
| The general course of the claim is from East to West, and said claim is located within, |
| , <u>5E</u> , <u>5</u> , quarter(s) of Section(s) <u>7,8</u> , Township 8S, Range 19E, |
| GSRB&M, Graham County, Arizona. |
| This claim is 1500 feet in length and 600 feet in width. |
| This Notice of Location is posted on the center line of the claim. |
| The claim runs from the location monument on which this notice is posted 750 feet in a E'ly |
| direction to the East end line and 750 feet in a W'ly direction to the West end line. The claim |
| boundaries are marked by six monuments, one at each corner and one at the center of each end line. The |
| location monument on which this notice is posted is situated within Section, Township 8S, |
| Range 19E, GSRB&M, Graham County, Arizona, and is approximately 3, 900 feet South and |
| 5, 250 feet East from the SE corner of Section 1, Township 8S, Range 18E, GSRB&M, Pinal |
| County, Arizona. |
| The undersigned claims the ground as depicted on the map which is attached to a copy of this |
| Notice of Location filed in the office of the County Recorder, Graham County, Safford, Arizona. |
| The claim has been monumented in accordance with State and Federal law. Corner and location |
| monuments are substantial posts projecting at least four feet above the ground. |
| Located, dated, and posted on the ground this day of _FEBRUARY, 2008. |
| |

Millrock Alaska LLC (Owner)

Minex Exploration

(Agent)

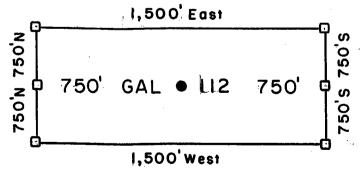


GAL 23-137 Lode Claims - Located February 21,2008

All GAL Location Monuments are tied to the SE Corner of Section I,

T.8 S-R 18 E, G & SRM, Pinal County, AZ.

All GAL Lode Claims are 600' X 1,500' except GAL \$\vec{\mathbellet}{\mathbellet}\$, which are 300' X 1,500'.



Millrock Alaska LLC III West 16th Avenue Bristol Bay Building, 3rd Floor Anchorage, AK 99501

Monument

ALL MONUMENTS ARE SUBSTAN-TIAL POSTS, 4' ABOVE GROUND.

Attached To And
Made A Part Of
GAL II2 Location Notice
Page 2 Of 2

2008-03503
Pase 1 of 2
Requested By: XPLORE, LLC
Wendy John, Graham County Recorder
04-25-2008 09:14 AM Recording Fee \$13.00



B.L.M. AZ STATE OFFICE

2000 APR 28 A 10: 10

PHOENIX, ARIZONA

ARIZONA NOTICE OF LOCATION (Lode Claim)

NOTICE IS HEREBY GIVEN THAT MILLROCK ALASKA LLC, whose mailing address is 111 West

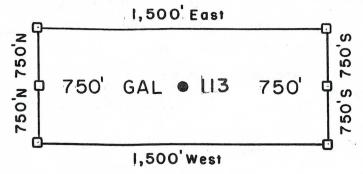
| 16 th Avenue, Bristol Bay Building, 3 rd Floor, Anchorage, AK 99501, by its undersigned agent, makes this |
|--|
| location of the GAL/3 lode mining claim, in the Unknown Mining District, Graham County, |
| Arizona. |
| The general course of the claim is from East to West, and said claim is located within, |
| ,, <u>5</u> w, quarter(s) of Section(s) <u>8</u> , Township 8S, Range 19E, |
| GSRB&M, Graham County, Arizona. |
| This claim is 1500 feet in length and 600 feet in width. |
| This Notice of Location is posted on the center line of the claim. |
| The claim runs from the location monument on which this notice is posted 750 feet in a E'ly |
| direction to the East end line and 750 feet in a W'ly direction to the West end line. The claim |
| boundaries are marked by six monuments, one at each corner and one at the center of each end line. The |
| location monument on which this notice is posted is situated within Section, Township 8S, |
| Range 19E, GSRB&M, Graham County, Arizona, and is approximately 3, 900 feet South and 6,750 feet East from the SE corner of Section 1, Township 8S, Range 18E, GSRB&M, Pinal |
| County, Arizona. |
| The undersigned claims the ground as depicted on the map which is attached to a copy of this |
| Notice of Location filed in the office of the County Recorder, Graham County, Safford, Arizona. |
| The claim has been monumented in accordance with State and Federal law. Corner and location |
| monuments are substantial posts projecting at least four feet above the ground. |
| Located, dated, and posted on the ground this day ofFEBRUARY_, 2008. |
| |
| Millrock Alaska LLC (Owner) |
| By(Agent) Minex Exploration |

| | MORE VIIIAS | | William Committee | | | Spring SA |
|------|--------------|---|-------------------|----------|---------|---|
| ing | A Second | 96 97 | 130 | 131 | 900 N | TO NAL |
| S | 72. | 98 99 | 132 | 133 | 300 N | |
| | 73 05288 | *IOI *IOI | 134 | | 300'5 | |
| | 74 | 102 | 35 | Hara San | 900's | |
| | 75 | •10A •105 | 1364 | Trans. | 1,500'5 | |
| | 76 Ganyo | 106 107 | 1372 | 9,750 | 2,100'5 | PACK |
| | 77. | •108 Spring | 8 | | 2,700°s | 9 Spring 8 |
| | 78 | lo III | | | 3,300 s | 9 / Z = 3 - 3 - 3 - 3 - 3 - 3 - 3 - 3 - 3 - 3 |
| 1 | 79 | 1-112 113 - | 20 C/ (- ~) | | 3,900's | 9 |
| | 304 | | 8,250 | | | D > > > |
| 12/2 | | | 30 | | 5980 | |
| | 3 | 1 2 20 11 11 11 11 11 11 11 11 11 11 11 11 11 | Can Sign | | | SCALE |
| | 00 20 | 5,250 | 130 | 459 | | inch = |
| | Sept 1 | | 7 19 F | - G | 8 SRM | 2,000 |
| 1 | 3)(// | | | 7 % | | |

GAL 23-137 Lode Claims - Located February 21,2008

All GAL Location Monuments are tied to the SE Corner of Section I, T. 8 S-R 18 E, G & SRM, Pinal County, AZ.

All GAL Lode Claims are 600' X 1,500' except GAL 80,81,114 and 115, which are 300' X 1,500'.



Millrock Alaska LLC

III West 16th Avenue

Bristol Bay Building, 3rd Floor
Anchorage, AK 99501

● = Location Monument 28 ZSTATE 28 TALE MONUMENTS ARE SUBSTANTIAL POSTS, 4' ABOVE GROUND.

Attached To And Made A Part Of GAL 113 Location Notice Page 2 Of 2

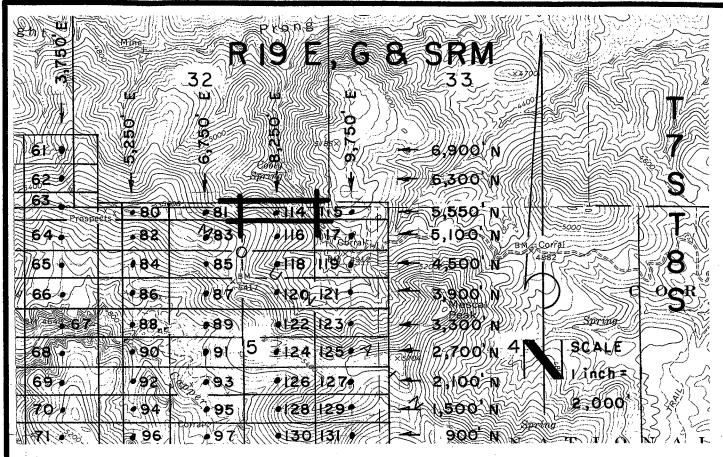
2008-03504
Page 1 of 2
Requested By: XPLORE, LLC
Wendy John, Graham County Recorder
04-25-2008 09:14 AM Recording Fee \$13.00



PHOENIX, ARIZONA

ARIZONA NOTICE OF LOCATION (Lode Claim)

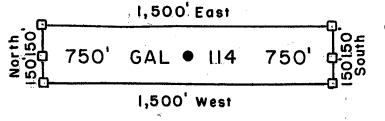
| NOTICE IS HEREBY GIVEN THAT MILLROCK ALASKA LLC, whose mailing address is 111 West |
|---|
| 16 th Avenue, Bristol Bay Building, 3 rd Floor, Anchorage, AK 99501, by its undersigned agent, makes this |
| location of the GAL/ Ide mining claim, in the Unknown Mining District, Graham County, |
| Arizona. |
| The general course of the claim is from East to West, and said claim is located within, |
| GSRB&M, Graham County, Arizona. |
| This claim is 1500 feet in length and 300 feet in width. |
| This Notice of Location is posted on the center line of the claim. |
| The claim runs from the location monument on which this notice is posted 750 feet in a E'ly |
| direction to the East end line and 750 feet in a W'ly direction to the West end line. The claim |
| boundaries are marked by six monuments, one at each corner and one at the center of each end line. The |
| location monument on which this notice is posted is situated within Section, Township 8S, |
| Range 19E, GSRB&M, Graham County, Arizona, and is approximately 5,555 feet North and |
| 8,250 feet East from the SE corner of Section 1, Township 8S, Range 18E, GSRB&M, Pinal |
| County, Arizona. |
| The undersigned claims the ground as depicted on the map which is attached to a copy of this |
| Notice of Location filed in the office of the County Recorder, Graham County, Safford, Arizona. |
| The claim has been monumented in accordance with State and Federal law. Corner and location |
| monuments are substantial posts projecting at least four feet above the ground. |
| Located, dated, and posted on the ground this day of day of FEBRUARY, 2008. |
| Millrock Alaska LLC (Owner) By(Agent) |
| Minex Exploration / |



GAL 23-137 Lode Claims - Located February 21,2008

All GAL Location Monuments are tied to the SE Corner of Section I, T. 8 S-R 18 E, G & SRM, Pinal County, AZ.

All GAL Lode Claims are 600' X 1,500' except GAL 80 81,414 and 115, which are 300' X 1,500'.



● = Location Monument>

☐ = Claim Corner/End Genter

ALL MONUMENTS ARE SUBSTAN-TIAL POSTS, 4' ABOVE GROUND.

Millrock Alaska LLC

III West 16th Avenue

Bristol Bay Building, 3rd Floor
Anchorage, AK 99501

Attached To And Made A Part Of GAL 114 Location Notice Page 2 Of 2

2008-03505
Pase 1 of 2
Requested By: XPLORE, LLC
Wendy John, Graham County Recorder
04-25-2008 09:14 AM Recording Fee \$13.00



ARIZONA NOTICE OF LOCATION (Lode Claim)

B.L.M. AZ STATE OFFI

2000 APR 28 A IO:
PHOENIX, ARIZONA

| NOTICE IS HEREBY GIVEN THAT MILLROCK ALASKA LLC, whose mailing address is 111 West |
|--|
| 16 th Avenue, Bristol Bay Building, 3 rd Floor, Anchorage, AK 99501, by its undersigned agent, makes this |
| location of the GAL lode mining claim, in the Unknown Mining District, Graham County |
| Arizona. |
| The general course of the claim is from East to West, and said claim is located within 5 E 5 , 4 , NE, quarter(s) of Section(s) 5 , 4 , Township 8S, Range 19E |
| GSRB&M, Graham County, Arizona. |
| This claim is 1500 feet in length and 300 feet in width. |
| This Notice of Location is posted on the center line of the claim. |
| The claim runs from the location monument on which this notice is posted |
| direction to the East end line and 750 feet in a W'ly direction to the West end line. The claim |
| boundaries are marked by six monuments, one at each corner and one at the center of each end line. The |
| location monument on which this notice is posted is situated within Section, Township 8S, |
| Range 19E, GSRB&M, Graham County, Arizona, and is approximately 5550 feet North and |
| 9,750 feet East from the SE corner of Section 1, Township 8S, Range 18E, GSRB&M, Pinal |
| County, Arizona. |
| The undersigned claims the ground as depicted on the map which is attached to a copy of this |
| Notice of Location filed in the office of the County Recorder, Graham County, Safford, Arizona. |
| The claim has been monumented in accordance with State and Federal law. Corner and location |
| monuments are substantial posts projecting at least four feet above the ground. |
| Located, dated, and posted on the ground thisZ15T day of _FEBRUARY_, 2008. |

Millrock Alaska LLC (Owner)

Minex/Exploration

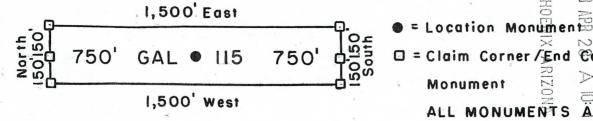
(Agent)

| 8 1 1 1 1 1 1 1 1 1 1 1 1 1 1 1 1 1 1 1 | Mine | RISE (| 8 SRM |
|---|------------|--------------------------------|--|
| | 32 | | 33 |
| 161 | 6 | | 6,900 N |
| 62.9 | | Coolings Springs | 6,300 % |
| Prospect | 3 Comments | 83 14 715 | 5,100 N BM Corral |
| 65 | | 85 • 18 19 • | 8 3 500 N |
| 66 • SM 464 • 67 | | 89 122 1236 | 3,900 N Spring |
| 68 • | | 9 5 124 25 | |
| 69 • 70 • | 92 | 93 • 126 127• 95 • 128 129• | 2,000 12 12 1000 13 15 15 15 15 15 15 15 15 15 15 15 15 15 |
| - AMA TORGO M | 96 | 97 | 900 N |

GAL 23-137 Lode Claims - Located February 21,2008

All GAL Location Monuments are tied to the SE Corner of Section I, T. 8 S-R 18 E, G & SRM, Pinal County, AZ.

All GAL Lode Claims are 600' X 1,500' except GAL 80,81,114 and L15, which are 300' x 1,500'.



= Claim Corner/End Center Monument ALL MONUMENTS ARE SUBSTAN-

TIAL POSTS, 4' ABOVE GROUND.

Millrock Alaska LLC III West 16th Avenue Bristol Bay Building, 3rd Floor Anchorage, AK 99501

Attached To And Made A Part Of GAL 115 Location Notice Page 2 Of 2

(Agent)

2008-03506
Pase 1 of 2
Requested Bs: XPLORE, LLC
Wends John, Graham Counts Recorder
04-25-2008 09:14 AM Recordins Fee \$13.00



ARIZONA NOTICE OF LOCATION (Lode Claim)

B.L.M. AZ STATE OFFICE

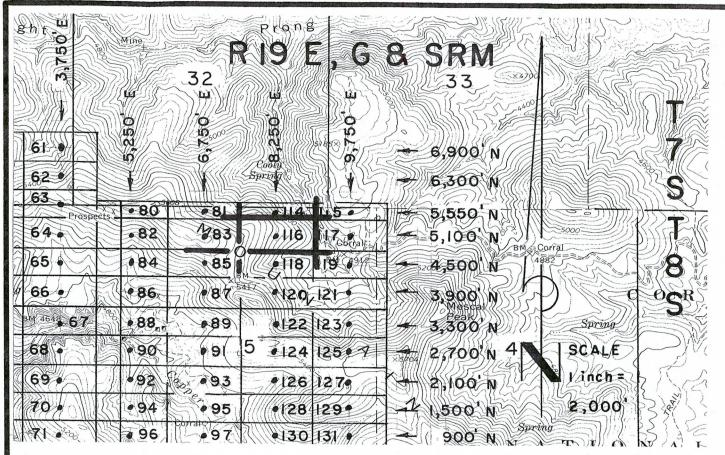
2000 APR 28 A IO: I C

PHOENIX, ARIZONA

| NOTICE IS HEREBY GIVEN THAT MILLROCK ALASKA LLC, whose mailing address is 111 West |
|---|
| 16 th Avenue, Bristol Bay Building, 3 rd Floor, Anchorage, AK 99501, by its undersigned agent, makes this |
| location of the GAL lode mining claim, in the Unknown Mining District, Graham County |
| Arizona. |
| The general course of the claim is from East to West, and said claim is located within |
| ,, NwfNE, quarter(s) of Section(s), Township 8S, Range 19E |
| GSRB&M, Graham County, Arizona. |
| This claim is 1500 feet in length and 600 feet in width. |
| This Notice of Location is posted on the center line of the claim. |
| The claim runs from the location monument on which this notice is posted 750 feet in a E'l |
| direction to the East end line and 750 feet in a W'ly direction to the West end line. The claim |
| boundaries are marked by six monuments, one at each corner and one at the center of each end line. The |
| location monument on which this notice is posted is situated within Section, Township 8S, |
| Range 19E, GSRB&M, Graham County, Arizona, and is approximately 5,100 feet North and |
| 8,750 feet East from the SE corner of Section 1, Township 8S, Range 18E, GSRB&M, Pinal |
| County, Arizona. |
| The undersigned claims the ground as depicted on the map which is attached to a copy of this |
| Notice of Location filed in the office of the County Recorder, Graham County, Safford, Arizona. |
| The claim has been monumented in accordance with State and Federal law. Corner and location |
| monuments are substantial posts projecting at least four feet above the ground. |
| Located, dated, and posted on the ground this2lsT day of _FEBRUARY, 2008. |
| Millrock Alaska LLC (Owner) |
| M |

Ву

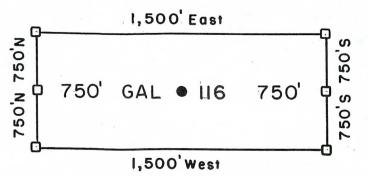
Minex Exploration



GAL 23-137 Lode Claims - Located February 21, 2008

All GAL Location Monuments are tied to the SE Corner of Section I, T. 8 S-R 18 E, G & SRM, Pinal County, AZ.

All GAL Lode Claims are 600' X 1,500' except GAL 80,81,14 and U5, which are 300' X 1,500'.



Millrock Alaska LLC

III West 16th Avenue

Bristol Bay Building, 3rd Floor
Anchorage, AK 99501

● = Location Monument >
□ = Claim Corner/End Center

Monument

ALL MONUMENTS ARE SUBSTAN-TIAL POSTS, 4' ABOVE GROUND.

Attached To And Made A Part Of GAL 116 Location Notice Page 2 Of 2

1990 | ### 1990 | ### 1990 | ### 1990 | ### 1990 | ### 1990 | ### 1990 | ### 1990 | ### 1990 | ### 1990 | ### 1990 | ### 1990 | ### 1990 | ### 1990 | ### 1990 | ### 1990 | ### 1990 | ### 1990 | ### 1990 | ### 1990 | ### 1990 | ### 1990 | ### 1990 | ### 1990 | ### 1990 | ### 1990 | ### 1990 | ### 1990 | ### 1990 | ### 1990 | ### 1990 | ### 1990 | ### 1990 | ### 1990 | ### 1990 | ### 1990 | ### 1990 | ### 1990 | ### 1990 | ### 1990 | ### 1990 | ### 1990 | ### 1990 | ### 1990 | ### 1990 | ### 1990 | ### 1990 | ### 1990 | ### 1990 | ### 1990 | ### 1990 | ### 1990 | ### 1990 | ### 1990 | ### 1990 | ### 1990 | ### 1990 | ### 1990 | ### 1990 | ### 1990 | ### 1990 | ### 1990 | ### 1990 | ### 1990 | ### 1990 | ### 1990 | ### 1990 | ### 1990 | ### 1990 | ### 1990 | ### 1990 | ### 1990 | ### 1990 | ### 1990 | ### 1990 | ### 1990 | ### 1990 | ### 1990 | ### 1990 | ### 1990 | ### 1990 | ### 1990 | ### 1990 | ### 1990 | ### 1990 | ### 1990 | ### 1990 | ### 1990 | ### 1990 | ### 1990 | ### 1990 | ### 1990 | ### 1990 | ### 1990 | ### 1990 | ### 1990 | ### 1990 | ### 1990 | ### 1990 | ### 1990 | ### 1990 | ### 1990 | ### 1990 | ### 1990 | ### 1990 | ### 1990 | ### 1990 | ### 1990 | ### 1990 | ### 1990 | ### 1990 | ### 1990 | ### 1990 | ### 1990 | ### 1990 | ### 1990 | ### 1990 | ### 1990 | ### 1990 | ### 1990 | ### 1990 | ### 1990 | ### 1990 | ### 1990 | ### 1990 | ### 1990 | ### 1990 | ### 1990 | ### 1990 | ### 1990 | ### 1990 | ### 1990 | ### 1990 | ### 1990 | ### 1990 | ### 1990 | ### 1990 | ### 1990 | ### 1990 | ### 1990 | ### 1990 | ### 1990 | ### 1990 | ### 1990 | ### 1990 | ### 1990 | ### 1990 | ### 1990 | ### 1990 | ### 1990 | ### 1990 | ### 1990 | ### 1990 | ### 1990 | ### 1990 | ### 1990 | ### 1990 | ### 1990 | ### 1990 | ### 1990 | ### 1990 | ### 1990 | ### 1990 | ### 1990 | ### 1990 | ### 1990 | ### 1990 | ### 1990 | ### 1990 | ### 1990 | ### 1990 | ### 1990 | ### 1990 | ### 1990 | ### 1990 | ### 1990 | ### 1990 | ### 1990 | ### 1990 | ### 1990 | ### 1990 | ### 1990 | ### 1990 | ### 1990 | ### 1990 | ### 1990 |

2008-03507

Page 1 of 2

Requested By: XPLORE, LLC

Wends John: Graham Counts Recorder 04-25-2008 09:14 AM Recordins Fee \$13.00

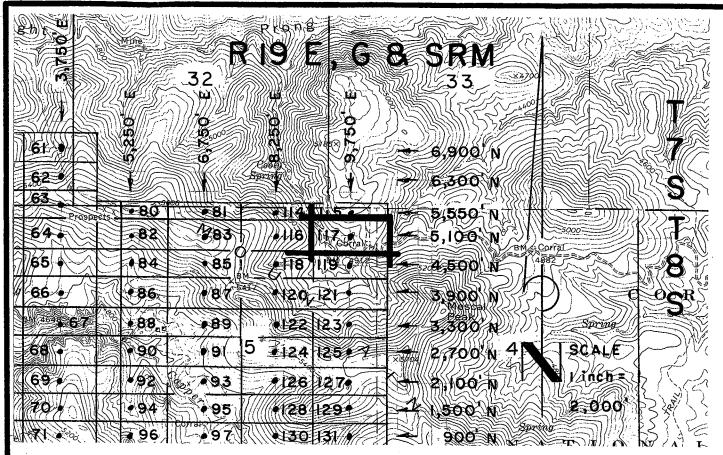


2008 APR 28 A 10: 11
PHOENIX, ARIZONA

ARIZONA NOTICE OF LOCATION (Lode Claim)

NOTICE IS HEREBY GIVEN THAT MILLROCK ALASKA LLC, whose mailing address is 111 West

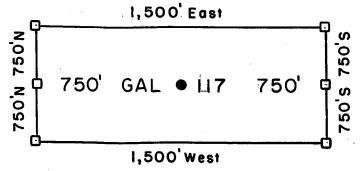
| 16 th Avenue, Bristol Bay Building, 3 rd Floor, Anchorage, AK 99501, by its undersigned agent, makes this |
|---|
| location of the GAL //7 lode mining claim, in the Unknown Mining District, Graham County, |
| Arizona. |
| The general course of the claim is from East to West, and said claim is located within,,, quarter(s) of Section(s),, Township 8S, Range 19E, |
| GSRB&M, Graham County, Arizona. |
| This claim is 1500 feet in length and 600 feet in width. |
| This Notice of Location is posted on the center line of the claim. |
| The claim runs from the location monument on which this notice is posted |
| direction to the East end line and 750 feet in a W'ly direction to the West end line. The claim |
| boundaries are marked by six monuments, one at each corner and one at the center of each end line. The |
| location monument on which this notice is posted is situated within Section, Township 8S, |
| Range 19E, GSRB&M, Graham County, Arizona, and is approximately 5,/00 feet North and 9,750 feet East from the SE corner of Section 1, Township 8S, Range 18E, GSRB&M, Pinal |
| County, Arizona. |
| The undersigned claims the ground as depicted on the map which is attached to a copy of this |
| Notice of Location filed in the office of the County Recorder, Graham County, Safford, Arizona. |
| The claim has been monumented in accordance with State and Federal law. Corner and location |
| monuments are substantial posts projecting at least four feet above the ground. |
| Located, dated, and posted on the ground this 21 ST day of FEBRUARY, 2008. |
| Millrock Alaska LLC (Owner) By(Agent) Minex ⊭xploration |



GAL 23-137 Lode Claims - Located February 21,2008

All GAL Location Monuments are tied to the SE Corner of Section I, T. 8 S-R 18 E, G & SRM, Pinal County, AZ.

All GAL Lode Claims are 600' X 1,500' except GAL 80 1,14 and Ц5, which are 300' X 1,500'.



Millrock Alaska LLC III West 16th Avenue Bristol Bay Building, 3rd Floor Anchorage, AK 99501 ● = Location Monument ATE OFFICE

Monument

ALL MONUMENTS ARE SUBSTAN-TIAL POSTS, 4' ABOVE GROUND.

Attached To And Made A Part Of GAL 117 Location Notice Page 2 Of 2

2008-03508
Pase 1 of 2
Requested By: XPLORE, LLC
Wendy John, Graham County Recorder
04-25-2008 09:14 AM Recording Fee \$13.00



ARIZONA NOTICE OF LOCATION (Lode Claim)

B.L.M. AZ STATE OFFICE

2008 APR 28 A 10: 1 I

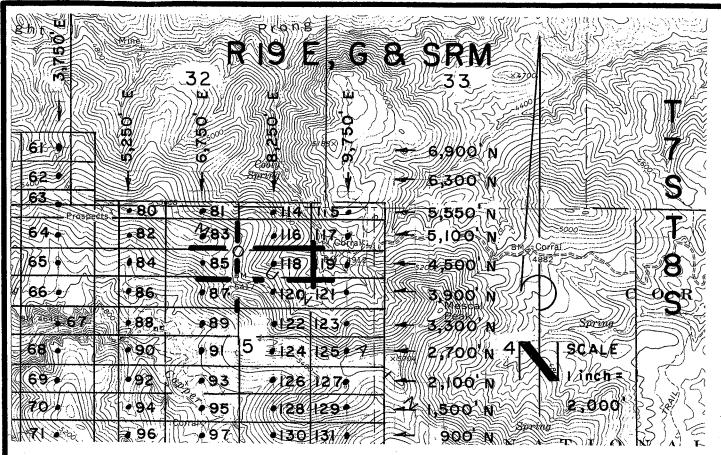
PHOENIX, ARIZONA

| NOTICE IS HEREBY GIVEN THAT MILLROCK ALASKA LLC, whose mailing address is 111 West |
|---|
| 16 th Avenue, Bristol Bay Building, 3 rd Floor, Anchorage, AK 99501, by its undersigned agent, makes this |
| location of the GAL / /8 lode mining claim, in the Unknown Mining District, Graham County |
| Arizona. |
| The general course of the claim is from East to West, and said claim is located within |
| ,, NwtNE, quarter(s) of Section(s), Township 8S, Range 19E |
| GSRB&M, Graham County, Arizona. |
| This claim is 1500 feet in length and 600 feet in width. |
| This Notice of Location is posted on the center line of the claim. |
| The claim runs from the location monument on which this notice is posted 750 feet in a E'l |
| direction to the East end line and 750 feet in a W'ly direction to the West end line. The claim |
| boundaries are marked by six monuments, one at each corner and one at the center of each end line. The |
| location monument on which this notice is posted is situated within Section, Township 8S, |
| Range 19E, GSRB&M, Graham County, Arizona, and is approximately 4,500 feet North and |
| 8,250 feet East from the SE corner of Section 1, Township 8S, Range 18E, GSRB&M, Pinal |
| County, Arizona. |
| The undersigned claims the ground as depicted on the map which is attached to a copy of this |
| Notice of Location filed in the office of the County Recorder, Graham County, Safford, Arizona. |
| The claim has been monumented in accordance with State and Federal law. Corner and location |
| monuments are substantial posts projecting at least four feet above the ground. |
| Located, dated, and posted on the ground this $215T$ day of FEBRUARY, 2008. |
| |
| Million als Alexander 14 O (O |

Millrock Alaska LLC (Owner)

By _____(Agent)

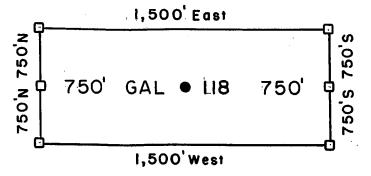
Minex Exploration



GAL 23-137 Lode Claims - Located February 21,2008

All GAL Location Monuments are tied to the SE Corner of Section I, T. 8 S-R 18 E, G & SRM, Pinal County, AZ.

All GAL Lode Claims are 600' X 1,500' except GAL 80, 81, 114 and 115, which are 300' X 1,500'.



Millrock Alaska LLC
III West 16th Avenue
Bristol Bay Building, 3rd Floor
Anchorage, AK 99501

● = Location Monument 28 STATE OF STAT

Attached To And Made A Part Of GAL II8 Location Notice Page 2 Of 2

1 188111 84111 8 1411 1488 1111 1181 1181 1181

2008-03509

Pase 1 of 2 Requested By: XPLORE, LLC Wendy John, Graham County Recorder 04-25-2008 09:14 AM Recording Fee \$13.00



ARIZONA NOTICE OF LOCATION (Lode Claim)

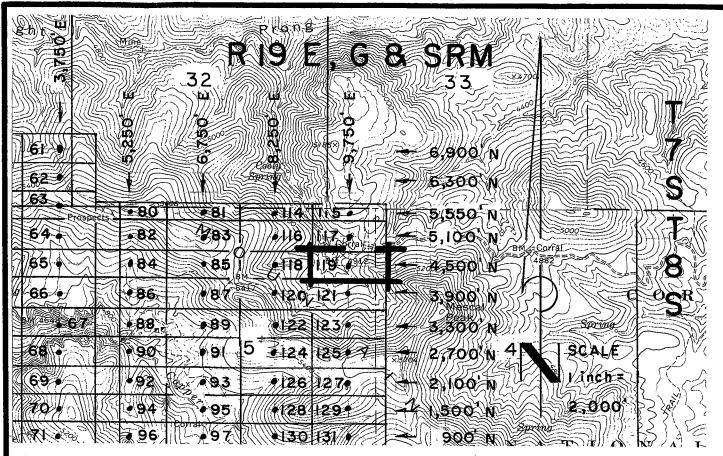
8.L.M. AZ STATE OFFI

2008 APR 28 A 10:
PHOENIX, ARIZONA

Minex Exploration

Millrock Alaska LLC (Owner)

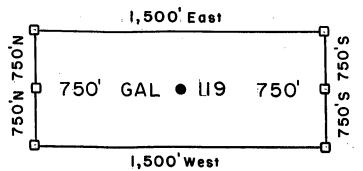
_(Agent)



GAL 23-137 Lode Claims - Located February 21,2008

All GAL Location Monuments are tied to the SE Corner of Section I, T.8 S-R I8 E, G & SRM, Pinal County, AZ.

All GAL Lode Claims are 600' X 1,500' except GAL 80 81,914 and U5, which are 300' X 1,500'.



Millrock Alaska LLC
III West 16th Avenue
Bristol Bay Building, 3rd Floor
Anchorage, AK 99501

■ = Location Monument 28 STATED STATED WARRENCE CENTER CONTROLL C

Attached To And Made A Part Of GAL 119 Location Notice Page 2 Of 2 RECORDER

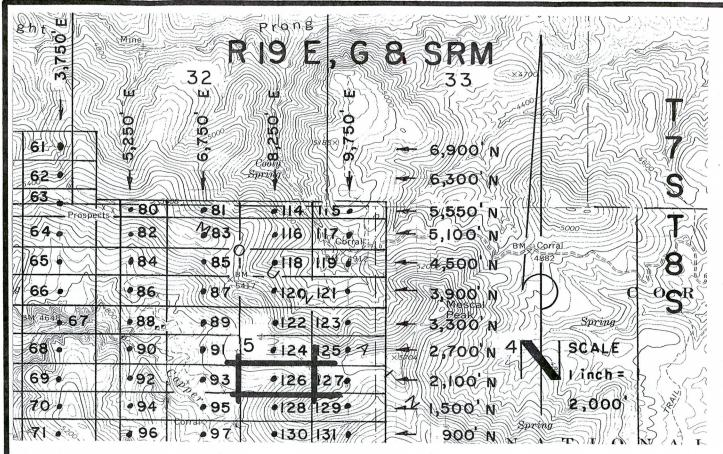
2008-03516
Pase 1 of 2
Requested By: XPLORE, LLC
Wendy John, Graham County Recorder
04-25-2008 09:14 AM Recording Fee \$13.00

ARIZONA NOTICE OF LOCATION (Lode Claim)

| NOTICE IS HEREBY GIVEN THAT MILLROCK ALASKA LLC, whose mailing address is 111 West |
|---|
| 16 th Avenue, Bristol Bay Building, 3 rd Floor, Anchorage, AK 99501, by its undersigned agent, makes this |
| location of the GAL /2 lode mining claim, in the Unknown Mining District, Graham County |
| Arizona. |
| The general course of the claim is from East to West, and said claim is located within |
| ,, 5w \$ 5 E, quarter(s) of Section(s)5, Township 8S, Range 19E, |
| GSRB&M, Graham County, Arizona. |
| This claim is 1500 feet in length and 600 feet in width. |
| This Notice of Location is posted on the center line of the claim. |
| The claim runs from the location monument on which this notice is posted 750 feet in a E'ly |
| direction to the East end line and 750 feet in a W'ly direction to the West end line. The claim |
| boundaries are marked by six monuments, one at each corner and one at the center of each end line. The |
| location monument on which this notice is posted is situated within Section, Township 8S, |
| Range 19E, GSRB&M, Graham County, Arizona, and is approximately Z/OO feet North and |
| 8,250 feet East from the SE corner of Section 1, Township 8S, Range 18E, GSRB&M, Pinal |
| County, Arizona. |
| The undersigned claims the ground as depicted on the map which is attached to a copy of this |
| Notice of Location filed in the office of the County Recorder, Graham County, Safford, Arizona. |
| The claim has been monumented in accordance with State and Federal law. Corner and location |
| monuments are substantial posts projecting at least four feet above the ground. |
| Located, dated, and posted on the ground this 21 ^{5T} day of FEBRUARY, 2008. |
| Millrock Alaska LLC (Owner) |

(Agent)

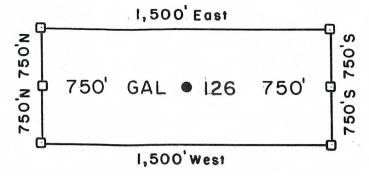
Minex Exploration



GAL 23-137 Lode Claims - Located February 21,2008

All GAL Location Monuments are tied to the SE Corner of Section I, T 8 S-R 18 E, G & SRM, Pinal County, AZ.

All GAL Lode Claims are 600' X 1,500' except GAL 80 8 8 44 and U5, which are 300' X 1,500'.



Millrock Alaska LLC III West 16th Avenue Bristol Bay Building, 3rd Floor Anchorage, AK 99501 = Claim Corner/End Center

Monument

ALL MONUMENTS ARE SUBSTAN-TIAL POSTS, 4' ABOVE GROUND.

Attached To And Made A Part Of GAL 126 Location Notice Page 2 Of 2

(Agent)

2008-03510 Pase 1 of 2 Requested By: XPLORE, LLC Wendy John, Graham County Recorder 04-25-2008 09:14 AM Recordins Fee \$13.00



ARIZONA NOTICE OF LOCATION (Lode Claim)

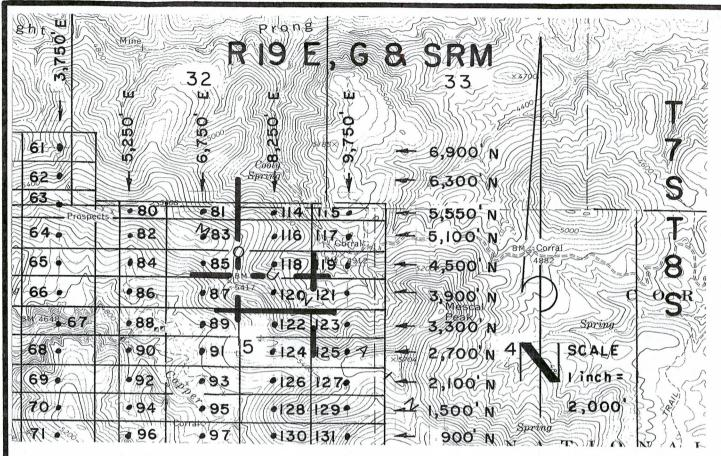
B.L.M. AZSTATE OFFICE

2008 APR 28 A 10: 11

PHOENIX, ARIZONA

| NOTICE IS HEREBY GIVEN THAT MILLROCK ALASKA LLC, whose mailing address is 111 West |
|---|
| 16 th Avenue, Bristol Bay Building, 3 rd Floor, Anchorage, AK 99501, by its undersigned agent, makes this |
| location of the GAL /20 lode mining claim, in the Unknown Mining District, Graham County, |
| Arizona. |
| The general course of the claim is from East to West, and said claim is located within, |
| ,, Nwinter(s) of Section(s), Township 8S, Range 19E, |
| GSRB&M, Graham County, Arizona. |
| This claim is 1500 feet in length and 600 feet in width. |
| This Notice of Location is posted on the center line of the claim. |
| The claim runs from the location monument on which this notice is posted 750 feet in a E'ly |
| direction to the East end line and 750 feet in a W'ly direction to the West end line. The claim |
| boundaries are marked by six monuments, one at each corner and one at the center of each end line. The |
| location monument on which this notice is posted is situated within Section |
| Range 19E, GSRB&M, Graham County, Arizona, and is approximately 3, 900 feet North and |
| 8,250 feet East from the SE corner of Section 1, Township 8S, Range 18E, GSRB&M, Pinal |
| County, Arizona. |
| The undersigned claims the ground as depicted on the map which is attached to a copy of this |
| Notice of Location filed in the office of the County Recorder, Graham County, Safford, Arizona. |
| The claim has been monumented in accordance with State and Federal law. Corner and location |
| monuments are substantial posts projecting at least four feet above the ground. |
| Located, dated, and posted on the ground this2 ST day of FEBRUARY_, 2008. |
| Millrock Alaska LLC (Owner) |

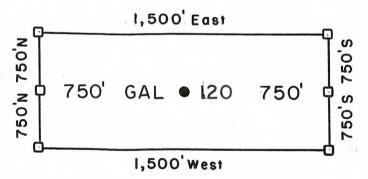
Minex Exploration



GAL 23-137 Lode Claims - Located February 21,2008

All GAL Location Monuments are tied to the SE Corner of Section I, T. 8 S-R 18 E, G & SRM, Pinal County, AZ.

All GAL Lode Claims are 600' X 1,500' except GAL 80,81,114 and 115, which are 300' X 1,500'. □ □ □ □



Millrock Alaska LLC
III West 16th Avenue
Bristol Bay Building, 3rd Floor
Anchorage, AK 99501

■ = Location Monument 28 STATE

□ = Claim Corner/End Genter 0 FT

Monument □ FT

ALL MONUMENTS ARE SUBSTAN
TIAL POSTS, 4' ABOVE GROUND.

Attached To And Made A Part Of GAL 120 Location Notice Page 2 Of 2



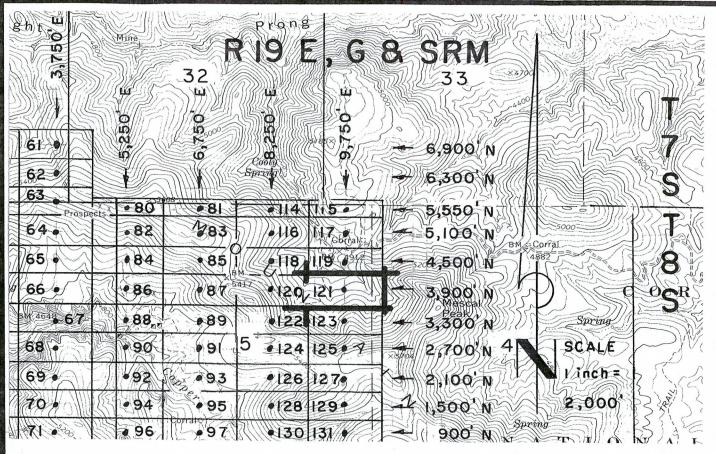
2008-03511
Page 1 of 2
Requested By: XPLORE, LLC
Wendy John, Graham County Recorder
04-25-2008 09:14 AM Recording Fee \$13.00



PHOENIX, ARIZONA

ARIZONA NOTICE OF LOCATION (Lode Claim)

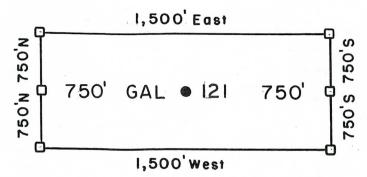
| NOTICE IS HEREBY GIVEN THAT MILLROCK ALASKA LLC, whose mailing address is 111 West |
|---|
| 16 th Avenue, Bristol Bay Building, 3 rd Floor, Anchorage, AK 99501, by its undersigned agent, makes this |
| location of the GAL / Z / lode mining claim, in the Unknown Mining District, Graham County, |
| Arizona. |
| The general course of the claim is from East to West, and said claim is located within |
| , NE, Nw, quarter(s) of Section(s) 5,4, Township 8S, Range 19E, |
| GSRB&M, Graham County, Arizona. |
| This claim is 1500 feet in length and 600 feet in width. |
| This Notice of Location is posted on the center line of the claim. |
| The claim runs from the location monument on which this notice is posted 750 feet in a E'ly |
| direction to the East end line and 750 feet in a W'ly direction to the West end line. The claim |
| boundaries are marked by six monuments, one at each corner and one at the center of each end line. The |
| location monument on which this notice is posted is situated within Section, Township 8S, |
| Range 19E, GSRB&M, Graham County, Arizona, and is approximately 3,900 feet North and |
| 9,750 feet East from the SE corner of Section 1, Township 8S, Range 18E, GSRB&M, Pinal |
| County, Arizona. |
| The undersigned claims the ground as depicted on the map which is attached to a copy of this |
| Notice of Location filed in the office of the County Recorder, Graham County, Safford, Arizona. |
| The claim has been monumented in accordance with State and Federal law. Corner and location |
| monuments are substantial posts projecting at least four feet above the ground. |
| Located, dated, and posted on the ground this 25^{57} day of FEBRVARY, 2008. |
| |
| Millrock Alaska LLC (Owner) |
| 4 //- |
| By(Agent) |
| Min∉x Exploration |
| · · |



GAL 23-137 Lode Claims - Located February 21,2008

All GAL Location Monuments are tied to the SE Corner of Section I, T. 8 S-R 18 E, G & SRM, Pinal County, AZ.

All GAL Lode Claims are 600' X 1,500' except GAL 80,81,714 and 115, which are 300' X 1,500'.



Millrock Alaska LLC III West 16th Avenue Bristol Bay Building, 3rd Floor Anchorage, AK 99501 ■ = Location Monument 20 STATED

Claim Corner/End CenterOFFICE

Monument 12 ALL MONUMENTS ARE SUBSTAN
TIAL POSTS, 4' ABOVE GROUND.

Attached To And Made A Part Of GAL I2I Location Notice Page 2 Of 2

2008-03512

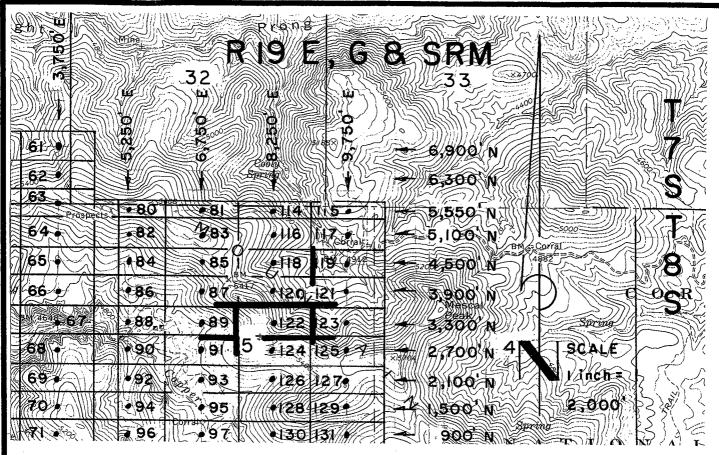
Page 1 of 2 Requested By: XPLORE, LLC Wendy John, Graham County Recorder 04-25-2008 09:14 AM Recording Fee \$13.00



2000 APR 28 A 10: 12
PHOENIX, ARIZONA

ARIZONA NOTICE OF LOCATION (Lode Claim)

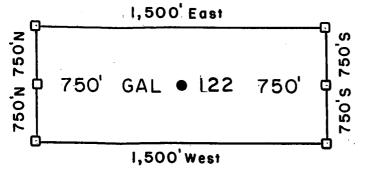
| NOTICE IS HEREBY GIVEN THAT MILLROCK ALASKA LLC, whose mailing address is 111 West |
|---|
| 16 th Avenue, Bristol Bay Building, 3 rd Floor, Anchorage, AK 99501, by its undersigned agent, makes this |
| location of the GAL / Z lode mining claim, in the Unknown Mining District, Graham County, |
| Arizona. |
| The general course of the claim is from East to West, and said claim is located within, |
| ,, NwtNE, quarter(s) of Section(s), Township 8S, Range 19E, |
| GSRB&M, Graham County, Arizona. |
| This claim is 1500 feet in length and 600 feet in width. |
| This Notice of Location is posted on the center line of the claim. |
| The claim runs from the location monument on which this notice is posted 750 feet in a E'ly |
| direction to the East end line and 750 feet in a W'ly direction to the West end line. The claim |
| boundaries are marked by six monuments, one at each corner and one at the center of each end line. The |
| location monument on which this notice is posted is situated within Section, Township 8S, |
| Range 19E, GSRB&M, Graham County, Arizona, and is approximately 3,300 feet North and |
| 8,250 feet East from the SE corner of Section 1, Township 8S, Range 18E, GSRB&M, Pinal |
| County, Arizona. |
| The undersigned claims the ground as depicted on the map which is attached to a copy of this |
| Notice of Location filed in the office of the County Recorder, Graham County, Safford, Arizona. |
| The claim has been monumented in accordance with State and Federal law. Corner and location |
| monuments are substantial posts projecting at least four feet above the ground. |
| Located, dated, and posted on the ground this $215T$ day of FEBRUARY, 2008. |
| |
| Millrock Alaşka LLC (Owner) |
| 11 - |
| By(Agent) |
| Minex Exploration |



GAL 23-137 Lode Claims - Located February 21,2008

All GAL Location Monuments are tied to the SE Corner of Section I, T. 8 S-R 18 E, G & SRM, Pinal County, AZ.

All GAL Lode Claims are 600' X 1,500' except GAL 80,81,714 and U5, which are 300' X 1,500'.



Millrock Alaska LLC
III West 16th Avenue
Bristol Bay Building, 3rd Floor
Anchorage, AK 99501

● = Location Monument STATED

Attached To And Made A Part Of GAL 122 Location Notice Page 2 Of 2

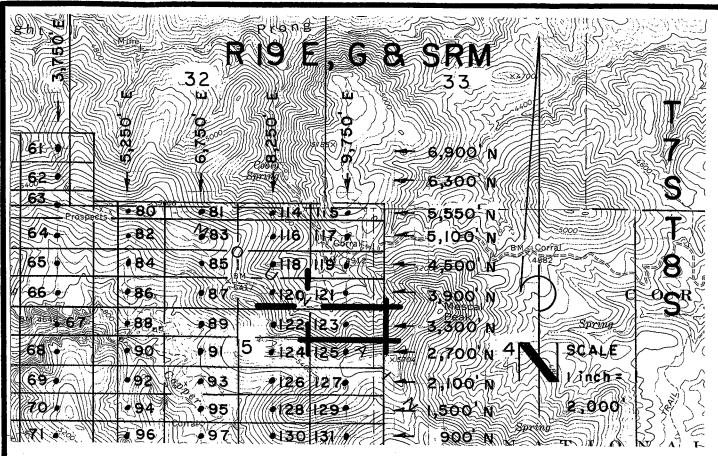
2008-U3513
Pase 1 of 2
Requested By: XPLORE, LLC
Wendy John, Graham County Recorder
04-25-2008 09:14 AM Recordins Fee \$13.00



ARIZONA NOTICE OF LOCATION (Lode Claim)

PHOENIX, ARIZONA

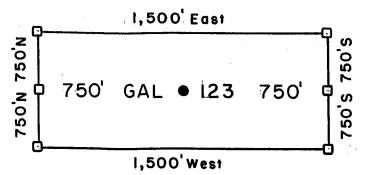
| NOTICE IS HEREBY GIVEN THAT MILLROCK ALASKA LLC, whose mailing address is 111 West |
|---|
| 16 th Avenue, Bristol Bay Building, 3 rd Floor, Anchorage, AK 99501, by its undersigned agent, makes this |
| location of the GAL /2,3 lode mining claim, in the Unknown Mining District, Graham County, |
| Arizona. |
| The general course of the claim is from East to West, and said claim is located within, |
| , NE , NW , quarter(s) of Section(s) 5, 4 , Township 8S, Range 19E, |
| GSRB&M, Graham County, Arizona. |
| This claim is 1500 feet in length and 600 feet in width. |
| This Notice of Location is posted on the center line of the claim. |
| The claim runs from the location monument on which this notice is posted 750 feet in a E'ly |
| direction to the East end line and 750 feet in a W'ly direction to the West end line. The claim |
| boundaries are marked by six monuments, one at each corner and one at the center of each end line. The |
| location monument on which this notice is posted is situated within Section, Township 8S, |
| Range 19E, GSRB&M, Graham County, Arizona, and is approximately 3,300 feet North and |
| 9,750 feet East from the SE corner of Section 1, Township 8S, Range 18E, GSRB&M, Pinal |
| County, Arizona. |
| The undersigned claims the ground as depicted on the map which is attached to a copy of this |
| Notice of Location filed in the office of the County Recorder, Graham County, Safford, Arizona. |
| The claim has been monumented in accordance with State and Federal law. Corner and location |
| monuments are substantial posts projecting at least four feet above the ground. |
| Located, dated, and posted on the ground this 21^{57} day of FERNARY, 2008. |
| |
| Millrock Alaska LLC (Owner) |
| |
| By(Agent) |
| Minex/Exploration / |



GAL 23-137 Lode Claims - Located February 21,2008

All GAL Location Monuments are tied to the SE Corner of Section I, T. 8 S-R 18 E, G & SRM, Pinal County, AZ.

All GAL Lode Claims are 600' X 1,500' except GAL 80,81, 14 and Ц5, which are 300' X 1,500'.



Millrock Alaska LLC
III West 16th Avenue
Bristol Bay Building, 3rd Floor
Anchorage, AK 99501

> ALL MONUMENTS ARE SUBSTAN-TIAL POSTS, 4' ABOVE GROUND.

Attached To And Made A Part Of GAL 123 Location Notice Page 2 Of 2

(Agent)

2008-03514
Pase 1 of 2
Requested By: XPLORE, LLC
Wendy John, Graham County Recorder
04-25-2008 09:14 AM Recordins Fee \$13.00

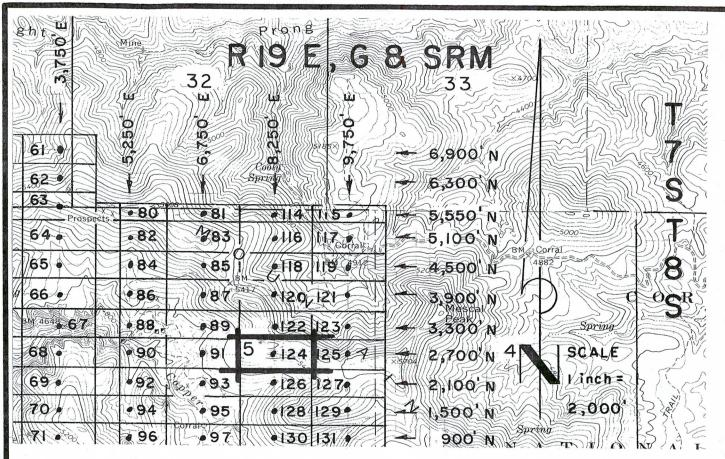


ARIZONA NOTICE OF LOCATION (Lode Claim)

2008 APR 28 A IO: 12
PHOENIX, ARIZONA

| NOTICE IS HEREBY GIVEN THAT MILLROCK ALASKA LLC, whose mailing address is 111 West |
|--|
| 16 th Avenue, Bristol Bay Building, 3 rd Floor, Anchorage, AK 99501, by its undersigned agent, makes this |
| location of the GAL lode mining claim, in the Unknown Mining District, Graham County, |
| Arizona. |
| The general course of the claim is from East to West, and said claim is located within, んど, んど, んど, んど, ろど, ちんち, quarter(s) of Section(s), Township 8S, Range 19E, |
| GSRB&M, Graham County, Arizona. |
| This claim is 1500 feet in length and 600 feet in width. |
| This Notice of Location is posted on the center line of the claim. |
| The claim runs from the location monument on which this notice is posted $\frac{750}{}$ feet in a E'ly |
| direction to the East end line and 750 feet in a W'ly direction to the West end line. The claim |
| boundaries are marked by six monuments, one at each corner and one at the center of each end line. The |
| location monument on which this notice is posted is situated within Section, Township 8S, |
| Range 19E, GSRB&M, Graham County, Arizona, and is approximately <u>Z,700</u> feet North and |
| 8,250 feet East from the SE corner of Section 1, Township 8S, Range 18E, GSRB&M, Pinal |
| County, Arizona. |
| The undersigned claims the ground as depicted on the map which is attached to a copy of this |
| Notice of Location filed in the office of the County Recorder, Graham County, Safford, Arizona. |
| The claim has been monumented in accordance with State and Federal law. Corner and location |
| monuments are substantial posts projecting at least four feet above the ground. |
| Located, dated, and posted on the ground this 2157 day of FEBRUARY, 2008. |
| Millrock Alaska LLC (Owner) |
| |

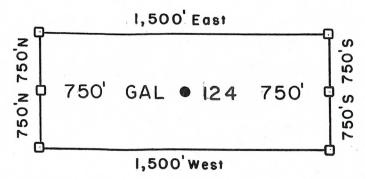
Minex ∉xploration /



GAL 23-137 Lode Claims - Located February 21,2008

All GAL Location Monuments are tied to the SE Corner of Section I, T. 8 S-R 18 E, G & SRM, Pinal County, AZ.

All GAL Lode Claims are 600' X 1,500' except GAL 80 81,114 and 115, which are 300' X 1,500'.



Millrock Alaska LLC III West 16th Avenue Bristol Bay Building, 3rd Floor Anchorage, AK 99501

- = Location Monument[©]
- □ = Claim Corner/End Center

 Monument

 ALL MONUMENTS ARE SUBSTAN-

TIAL POSTS, 4' ABOVE GROUND.

Attached To And Made A Part Of GAL 124 Location Notice Page 2 Of 2



2008-13515
Pase 1 of 2
Requested By: XPLORE, LLC
Wendy John, Graham County Recorder
04-25-2008 09:14 AM Recording Fee \$13.00



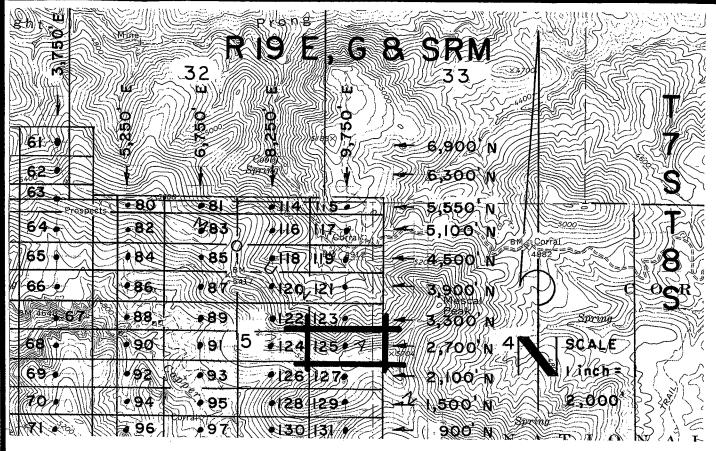
ARIZONA NOTICE OF LOCATION (Lode Claim)

B.L.M. AZ STATE OFFICE

2008 APR 28 A 10: 12

PHOENIX, ARIZONA

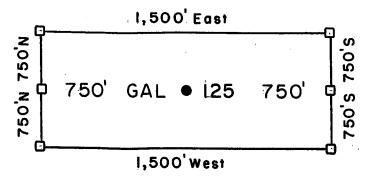
| NOTICE IS HEREBY GIVEN THAT MILLROCK ALASKA LLC, whose mailing address is 111 West |
|---|
| 16 th Avenue, Bristol Bay Building, 3 rd Floor, Anchorage, AK 99501, by its undersigned agent, makes this |
| location of the GAL/ Z 5 lode mining claim, in the Unknown Mining District, Graham County, |
| Arizona. |
| The general course of the claim is from East to West, and said claim is located within, |
| , NELSE, NWLSW, quarter(s) of Section(s) 5, 4, Township 8S, Range 19E, |
| GSRB&M, Graham County, Arizona. |
| This claim is 1500 feet in length and 600 feet in width. |
| This Notice of Location is posted on the center line of the claim. |
| The claim runs from the location monument on which this notice is posted 750 feet in a E'ly |
| direction to the East end line and 750 feet in a W'ly direction to the West end line. The claim |
| boundaries are marked by six monuments, one at each corner and one at the center of each end line. The |
| location monument on which this notice is posted is situated within Section, Township 8S, |
| Range 19E, GSRB&M, Graham County, Arizona, and is approximately 2,700 feet North and |
| 9,756 feet East from the SE corner of Section 1, Township 8S, Range 18E, GSRB&M, Pinal |
| County, Arizona. |
| The undersigned claims the ground as depicted on the map which is attached to a copy of this |
| Notice of Location filed in the office of the County Recorder, Graham County, Safford, Arizona. |
| The claim has been monumented in accordance with State and Federal law. Corner and location |
| monuments are substantial posts projecting at least four feet above the ground. |
| Located, dated, and posted on the ground this2 ^{5T} day of _FEBRUARY, 2008. |
| |
| Millrock Alaska LLC (Owner) |
| 1 1- |
| By(Agent) |
| Minex Exploration |



GAL 23-137 Lode Claims - Located February 21,2008

All GAL Location Monuments are tied to the SE Corner of Section I, T. 8 S-R I8 E, G & SRM, Pinal County, AZ.

All GAL Lode Claims are 600' X 1,500' except GAL 80 815 114 and 115, which are 300' X 1,500'.



Millrock Alaska LLC III West 16th Avenue Bristol Bay Building, 3rd Floor Anchorage, AK 99501 ■ = Location Monument

□ = Claim Corner/End Center

Monument

ALL MONUMENTS ARE SUBSTAN
TIAL POSTS, 4' ABOVE GROUND.

Attached To And Made A Part Of GAL 125 Location Notice Page 2 Of 2

(Agent)

2008-13517
Pase 1 of 2
Requested By: XPLORE, LLC
Wendy John, Graham County Recorder
04-25-2008 09:14 AM Recording Fee \$13.00



ARIZONA NOTICE OF LOCATION (Lode Claim)

2008 APR 28 A 10: I

| NOTICE IS HEREBY GIVEN THAT MILLROCK ALASKA LLC, whose mailing address is 111 West |
|---|
| 16 th Avenue, Bristol Bay Building, 3 rd Floor, Anchorage, AK 99501, by its undersigned agent, makes this |
| location of the GAL lode mining claim, in the Unknown Mining District, Graham County, |
| Arizona. |
| The general course of the claim is from East to West, and said claim is located within, |
| GSRB&M, Graham County, Arizona. |
| This claim is 1500 feet in length and 600 feet in width. |
| This Notice of Location is posted on the center line of the claim. |
| The claim runs from the location monument on which this notice is posted 750 feet in a E'ly |
| direction to the East end line and 750 feet in a W'ly direction to the West end line. The claim |
| boundaries are marked by six monuments, one at each corner and one at the center of each end line. The |
| location monument on which this notice is posted is situated within Section, Township 8S, |
| Range 19E, GSRB&M, Graham County, Arizona, and is approximately 2.100 feet North and |
| 9,750 feet East from the SE corner of Section 1, Township 8S, Range 18E, GSRB&M, Pinal |
| County, Arizona. |
| The undersigned claims the ground as depicted on the map which is attached to a copy of this |
| Notice of Location filed in the office of the County Recorder, Graham County, Safford, Arizona. |
| The claim has been monumented in accordance with State and Federal law. Corner and location |
| monuments are substantial posts projecting at least four feet above the ground. |
| Located, dated, and posted on the ground this 21^{57} day of FEBRUARY, 2008. |
| Millrock Alaska LLC (Owner) |

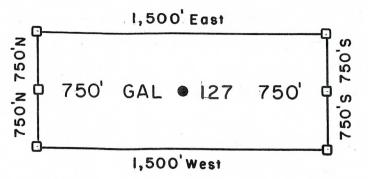
Minek Exploration

| | ンンルルト | | WIGOR Y MANDEN DOWN SONS AND |
|-----------------|--|-----------------------|--|
| gh io | Mine | Prong | |
| 25.00 | | 19 2,6 | 8 SRM |
| | 32 | | 33 |
| | | | |
| | 0 9 9 9 9 | | |
| 61 | 6 | 8 750 | 6,900 N |
| 62 • | | Spring | 6,300 W |
| 63 | -80 81 | | |
| Prospects | .82 //83 | | 5,550 N 5000 |
| 65 | THE POPULATION OF THE POPULATI | Cortalia Cortalia | BM Corral |
| | B. B. W. | FIS US | 5500 500 N 4882 |
| 66 | •86 | 4150 151 · | Second Constitution of the |
| BM 4548 67 | •88 | 122 123 | Spring |
| 68 • | 90 90 | 0 124 125 9 | 2700 N 4 SCALE |
| 69 | 92 6 93 | 126 1279 | |
| A Share And the | Pea X | dilling a significant | |
| | • 94 Former | •128 129 • | 1500 W 12500 S 1 2 2 2 2 2 2 2 2 2 2 2 2 2 2 2 2 2 2 |
| ALTO SO VIETO | 96 | 130 131 | 900000 |

GAL 23-137 Lode Claims - Located February 21,2008

All GAL Location Monuments are tied to the SE Corner of Section I, T. 8 S-R 18 E, G & SRM, Pinal County, AZ.

All GAL Lode Claims are 600' X 1,500' except GAL 80,81,114 and 115, which are 300' X 1,500'.



Millrock Alaska LLC III West 16th Avenue Bristol Bay Building, 3rd Floor Anchorage, AK 99501 ■ = Location Monument 288

□ = Claim Corner/End Center | End Center |

Attached To And Made A Part Of GAL 127 Location Notice Page 2 Of 2

2008-03518

Pase 1 of 2
Requested By: XPLORE, LLC
Wendy John, Graham County Recorder
04-25-2008 09:14 AM Recording Fee \$13.00



B.L.M. AZ STATE OFFICE

2000 APR 28 A 10: 13

PHOENIX, ARIZONA

ARIZONA NOTICE OF LOCATION (Lode Claim)

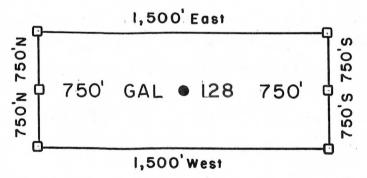
| NOTICE IS HEREBY GIVEN THAT MILLROCK ALASKA LLC, whose mailing address is 111 West |
|---|
| 16 th Avenue, Bristol Bay Building, 3 rd Floor, Anchorage, AK 99501, by its undersigned agent, makes this |
| location of the GAL /28 lode mining claim, in the Unknown Mining District, Graham County, |
| Arizona. |
| The general course of the claim is from East to West, and said claim is located within, |
| , <u>Sw\$5E</u> , quarter(s) of Section(s) <u>5</u> , Township 8S, Range 19E, |
| GSRB&M, Graham County, Arizona. |
| This claim is 1500 feet in length and 600 feet in width. |
| This Notice of Location is posted on the center line of the claim. |
| The claim runs from the location monument on which this notice is posted 750 feet in a E'ly |
| direction to the East end line and 750 feet in a W'ly direction to the West end line. The claim |
| boundaries are marked by six monuments, one at each corner and one at the center of each end line. The |
| location monument on which this notice is posted is situated within Section, Township 8S, |
| Range 19E, GSRB&M, Graham County, Arizona, and is approximately 1500 feet North and |
| 8,750 feet East from the SE corner of Section 1, Township 8S, Range 18E, GSRB&M, Pinal |
| County, Arizona. |
| The undersigned claims the ground as depicted on the map which is attached to a copy of this |
| Notice of Location filed in the office of the County Recorder, Graham County, Safford, Arizona. |
| The claim has been monumented in accordance with State and Federal law. Corner and location |
| monuments are substantial posts projecting at least four feet above the ground. |
| Located, dated, and posted on the ground this2l 5T day of _FEBRUARY, 2008. |
| |
| Millrock Alaska LLC (Owner) |
| |
| By(Agent) |
| Minex Exploration |

| 3,750'E | 1 | RISE, 6 | 8 SRM |
|-----------|-------------------|--------------|--|
| | 32 | 9.750 E | |
| 62 9 63 | | | 6,900 N 6,300 N S |
| Prospects | -80 81 -82 783 | 16 M Corraka | 5,100 N BM Corral |
| 65 | •84 •85 | 18 119 | 8 500 N |
| 66 • | •86 •88 •89 | 120 121 | 3 300 N Spring |
| 68 | 90 9 | 5 124 125 9 | 2,700 N 4 SCALE |
| 69 | 92 93 | 126 1279 | a loo in land in the land in t |
| TO O | 94 95 | 128 29 | 900 N Spring |

GAL 23-137 Lode Claims - Located February 21,2008

All GAL Location Monuments are tied to the SE Corner of Section I, T. 8 S-R 18 E, G & SRM, Pinal County, AZ.

All GAL Lode Claims are 600' X 1,500' except GAL 80, 81, 114 and 115, which are 300' X 1,500'.



Millrock Alaska LLC III West 16th Avenue Bristol Bay Building, 3rd Floor Anchorage, AK 99501 ■ = Location Monument © TYPE

□ = Claim Corner/End Center

Monument

ALL MONUMENTS ARE SUBSTAN
TIAL POSTS, 4' ABOVE GROUND.

Attached To And Made A Part Of GAL 128 Location Notice Page 2 Of 2

(Agent)

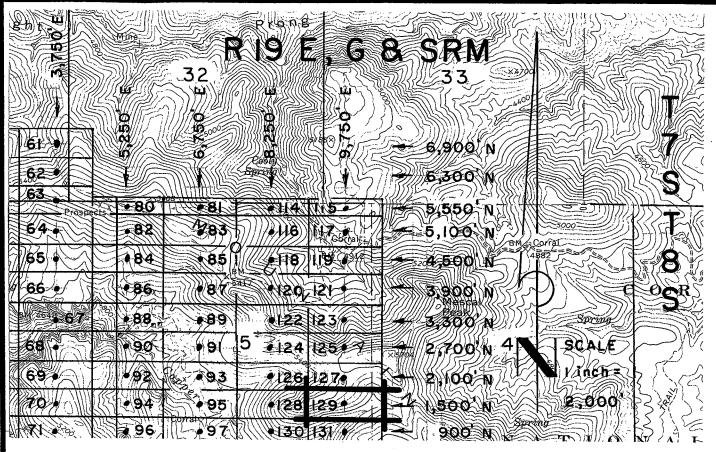
2008-03519 Page 1 of 2 Requested By: XPLORE, LLC Wendy John, Graham County Recorder 04-25-2008 09:14 AM Recording Fee \$13.00



ARIZONA NOTICE OF LOCATION (Lode Claim)

| NOTICE IS HEREBY GIVEN THAT MILLROCK ALASKA LLC, whose mailing address is 111 West |
|---|
| 16 th Avenue, Bristol Bay Building, 3 rd Floor, Anchorage, AK 99501, by its undersigned agent, makes this |
| location of the GAL /29 lode mining claim, in the Unknown Mining District, Graham County, |
| Arizona. |
| The general course of the claim is from East to West, and said claim is located within |
| , <u>5E</u> , <u>5</u> w, quarter(s) of Section(s) <u>5</u> , <u>4</u> , Township 8S, Range 19E, |
| GSRB&M, Graham County, Arizona. |
| This claim is 1500 feet in length and 600 feet in width. |
| This Notice of Location is posted on the center line of the claim. |
| The claim runs from the location monument on which this notice is posted 750 feet in a E'ly |
| direction to the East end line and 750 feet in a W'ly direction to the West end line. The claim |
| boundaries are marked by six monuments, one at each corner and one at the center of each end line. The |
| location monument on which this notice is posted is situated within Section, Township 8S, |
| Range 19E, GSRB&M, Graham County, Arizona, and is approximately 1500 feet North and |
| 9,750 feet East from the SE corner of Section 1, Township 8S, Range 18E, GSRB&M, Pinal |
| County, Arizona. |
| The undersigned claims the ground as depicted on the map which is attached to a copy of this |
| Notice of Location filed in the office of the County Recorder, Graham County, Safford, Arizona. |
| The claim has been monumented in accordance with State and Federal law. Corner and location |
| monuments are substantial posts projecting at least four feet above the ground. |
| Located, dated, and posted on the ground this day of FEBRUARY, 2008. |
| Millrock Alaska I I C (Owner) |
| Millrock Alaska LLC (Owner) |
| |

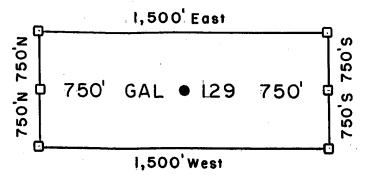
Minex Exploration



GAL 23-137 Lode Claims - Located February 21,2008

All GAL Location Monuments are tied to the SE Corner of Section I, T. 8 S-R 18 E, G & SRM, Pinal County, AZ.

All GAL Lode Claims are 600' X 1,500' except GAL 80 1,414 and Ц5, which are 300' X 1,500'.



Millrock Alaska LLC III West 16th Avenue Bristol Bay Building, 3rd Floor Anchorage, AK 99501

ALL MONUMENTS ARE SUBSTAN-TIAL POSTS, 4' ABOVE GROUND.

Attached To And Made A Part Of GAL 129 Location Notice Page 2 Of 2

2008-05520
Pase 1 of 2
Requested By: XPLORE, LLC
Wendy John, Graham County Recorder
04-25-2008 09:14 AM Recording Fee \$13.00



ARIZONA NOTICE OF LOCATION (Lode Claim)

PHOENIX, ARIZONA

| NOTICE IS HEREBY GIVEN THAT MILLROCK ALASKA LLC, whose mailing address is 111 West |
|---|
| 16 th Avenue, Bristol Bay Building, 3 rd Floor, Anchorage, AK 99501, by its undersigned agent, makes this |
| location of the GAL lode mining claim, in the Unknown Mining District, Graham County, |
| Arizona. |
| The general course of the claim is from East to West, and said claim is located within |
| ,, <u>5\omega \delta 5E</u> , quarter(s) of Section(s)5, Township 8S, Range 19E, |
| GSRB&M, Graham County, Arizona. |
| This claim is 1500 feet in length and 600 feet in width. |
| This Notice of Location is posted on the center line of the claim. |
| The claim runs from the location monument on which this notice is posted feet in a E'ly |
| direction to the East end line and 750 feet in a W'ly direction to the West end line. The claim |
| boundaries are marked by six monuments, one at each corner and one at the center of each end line. The |
| location monument on which this notice is posted is situated within Section, Township 8S, |
| Range 19E, GSRB&M, Graham County, Arizona, and is approximately feet North and |
| 8,250 feet East from the SE corner of Section 1, Township 8S, Range 18E, GSRB&M, Pinal |
| County, Arizona. |
| The undersigned claims the ground as depicted on the map which is attached to a copy of this |
| Notice of Location filed in the office of the County Recorder, Graham County, Safford, Arizona. |
| The claim has been monumented in accordance with State and Federal law. Corner and location |
| monuments are substantial posts projecting at least four feet above the ground. |
| Located, dated, and posted on the ground this day ofFEBRUARY_, 2008. |
| Millrock Alaska LLC (Owner) |
| |

By

Minex/Exploration

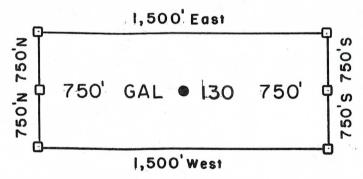
(Agent)

| 96 97 130 31 900 N A L |
|--|
| 72 98 99 132 133 300 N |
| 73.5888 300'5 |
| 74 102 103 35 |
| |
| 75 • 104 • 105 136 • 1,500'S 76 • 107 137 • 2,100'S |
| 77 108 min 89 8 2,700 5 9 Soring |
| 78 - 10 11 - 3,300'S |
| 79. 3. 10 12 113. 10 12 13. 1900's |
| 13 5 5 5 5 5 5 5 5 5 5 5 5 5 5 5 5 5 5 5 |
| |
| SCALE JEEP JEEP JEEP JEEP JEEP JEEP JEEP JE |
| R 19 E, G & SRM 2,000 |
| TO THE STATE OF THE PROPERTY O |

GAL 23-137 Lode Claims - Located February 21,2008

All GAL Location Monuments are tied to the SE Corner of Section I, T. 8 S-R 18 E, G & SRM, Pinal County, AZ.

All GAL Lode Claims are 600' X 1,500' except GAL 80,81,114 and 115, which are 300' X 1,500'.



Millrock Alaska LLC III West 16th Avenue Bristol Bay Building, 3rd Floor Anchorage, AK 99501 D = Location Monument 28 STATE OF STATE

Attached To And Made A Part Of GAL 130 Location Notice Page 2 Of 2

2008 J3521 Pase 1 of 2 Requested By: XPLORE, LLC Wendy John, Graham County Recorder 04-25-2008 09:14 AM Recording Fee \$13.00



ARIZONA NOTICE OF LOCATION (Lode Claim)

D

| Prop. |
|---|
| NOTICE IS HEREBY GIVEN THAT MILLROCK ALASKA LLC, whose mailing address is 111 West |
| 16 th Avenue, Bristol Bay Building, 3 rd Floor, Anchorage, AK 99501, by its undersigned agent, makes this |
| location of the GAL/3 / lode mining claim, in the Unknown Mining District, Graham County, |
| Arizona. |
| The general course of the claim is from East to West, and said claim is located within, |
| , <u>5E</u> , <u>5</u> w, quarter(s) of Section(s) <u>5</u> , 4, Township 8S, Range 19E, |
| GSRB&M, Graham County, Arizona. |
| This claim is 1500 feet in length and 600 feet in width. |
| This Notice of Location is posted on the center line of the claim. |
| The claim runs from the location monument on which this notice is posted 750 feet in a E'ly |
| direction to the East end line and feet in a W'ly direction to the West end line. The claim |
| boundaries are marked by six monuments, one at each corner and one at the center of each end line. The |
| location monument on which this notice is posted is situated within Section, Township 8S, |
| Range 19E, GSRB&M, Graham County, Arizona, and is approximately 900 feet North and |
| 9,750 feet East from the SE corner of Section 1, Township 8S, Range 18E, GSRB&M, Pinal |
| County, Arizona. |
| The undersigned claims the ground as depicted on the map which is attached to a copy of this |
| Notice of Location filed in the office of the County Recorder, Graham County, Safford, Arizona. |
| The claim has been monumented in accordance with State and Federal law. Corner and location |
| monuments are substantial posts projecting at least four feet above the ground. |
| Located, dated, and posted on the ground this215T day of _FEBRUARY_, 2008. |
| Millrock Alaska LLC (Owner) |

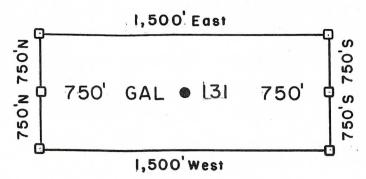
Ву Minex Exploration (Agent)

| AND MODELLE AND A STATE OF A LEVY | |
|-----------------------------------|---|
| 96 97 | 900 M N A L |
| 72 98 99 | |
| 73. | 300'5 |
| 74 102 103 | 3 35 |
| 75 - 10A - 105 | 5 1364 \$ 1,500'S |
| 76 9 anyon • 106 0 • 107 | |
| 77 • 108 pring | 9 8 1 2,700 s 9 Foring |
| 78 | 3,300's |
| 79. | 3,900's |
| | |
| | |
| 5,750 | SCALE JEEP JEEP JEEP JEEP JEEP JEEP JEEP JE |
| 10 83 | |
| | R 19 E, G & SRM 2,000 |
| | |

GAL 23-137 Lode Claims - Located February 21,2008

All GAL Location Monuments are tied to the SE Corner of Section I, T. 8 S-R 18 E, G & SRM, Pinal County, AZ.

All GAL Lode Claims are 600' X 1,500' except GAL 80 81,114 and U5, which are 300' X 1,500'.



Millrock Alaska LLC III West 16th Avenue Bristol Bay Building, 3rd Floor Anchorage, AK 99501 ■ = Location Monuments

□ = Claim Corner/End Center

Monument

ALL MONUMENTS ARE SUBSTAN
TIAL POSTS, 4' ABOVE GROUND.

Attached To And Made A Part Of GAL 131 Location Notice Page 2 Of 2

2008 | 3522 Pase 1 of 2 Requested By: XPLORE, LLC Wendy John, Graham County Recorder 04-25-2008 09:14 AM Recording Fee \$13.00



ARIZONA NOTICE OF LOCATION (Lode Claim)

B.L.M. AZ STATE OFFICE

2000 APR 28 A IO: 13

PHOENIX, ARIZONA

NOTICE IS HEREBY GIVEN THAT MILLROCK ALASKA LLC, whose mailing address is 111 West 16th Avenue, Bristol Bay Building, 3rd Floor, Anchorage, AK 99501, by its undersigned agent, makes this location of the GAL /3 Z lode mining claim, in the Unknown Mining District, Graham County, Arizona. The general course of the claim is from East to West, and said claim is located within 5w45E, quarter(s) of Section(s) ____5__, Township 8S, Range 19E, GSRB&M, Graham County, Arizona. This claim is 1500 feet in length and 600 feet in width. This Notice of Location is posted on the center line of the claim. The claim runs from the location monument on which this notice is posted 750 feet in a E'ly direction to the East end line and 750 feet in a W'ly direction to the West end line. The claim boundaries are marked by six monuments, one at each corner and one at the center of each end line. The location monument on which this notice is posted is situated within Section 5. Township 8S. Range 19E, GSRB&M, Graham County, Arizona, and is approximately 300 feet North and 8, 250 feet East from the SE corner of Section 1, Township 8S, Range 18E, GSRB&M, Pinal County, Arizona. The undersigned claims the ground as depicted on the map which is attached to a copy of this Notice of Location filed in the office of the County Recorder, Graham County, Safford, Arizona. The claim has been monumented in accordance with State and Federal law. Corner and location monuments are substantial posts projecting at least four feet above the ground. Located, dated, and posted on the ground this 21 5T day of FEBRUARY, 2008.

Millrock Alaska LLC (Owner)

Minex Exploration

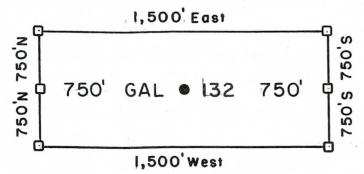
(Agent)

| 96 97 | Sarring Sarrin |
|---|--|
| ind | |
| 72 98 99 | |
| 73.000000000000000000000000000000000000 | 300'5 |
| 74 % 102 03 | 3 35 · 900's |
| 75 4 4104 4105 | |
| 76 9 anyon • 106 8 • 107 | 1,500 S 1,500 S 2,100 S |
| 77.008 709 | |
| 78 | 3,300°s |
| 79. | 3.900's |
| | |
| ENDER LANGUE | |
| 750 E | SCALE |
| 5,750 | SCALE JEEP JEEP JEEP JEEP JEEP JEEP JEEP JE |
| | |
| | R 19 E, G & SRM 2,000 |
| | Complement of the control of the con |

GAL 23-137 Lode Claims - Located February 21,2008

All GAL Location Monuments are tied to the SE Corner of Section I,
T. 8 S-R 18 E, G & SRM, Pinal County, AZ.

All GAL Lode Claims are 600' X 1,500' except GAL 80, 14 and L15, which are 300' X 1,500'.



Millrock Alaska LLC III West 16th Avenue Bristol Bay Building, 3rd Floor Anchorage, AK 99501

- □ = Claim Corner/End Center

Monument

ALL MONUMENTS ARE SUBSTAN-TIAL POSTS, 4' ABOVE GROUND.

Attached To And Made A Part Of GAL 132 Location Notice Page 2 Of 2

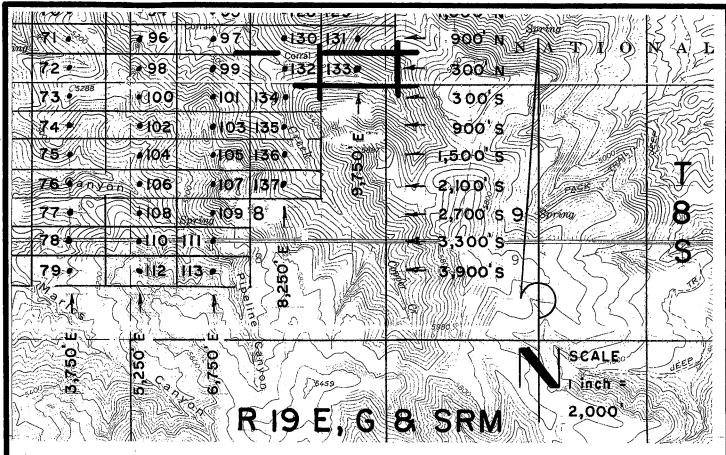
2008-U3523 Page 1 of 2 Requested By: XPLORE, LLC Wendy John, Graham County Recorder 04-25-2008 09:14 AM Recording Fee \$13.00



ARIZONA NOTICE OF LOCATION (Lode Claim)

2008 APR 28 A .: 13
PHOENIX, ARIZONA

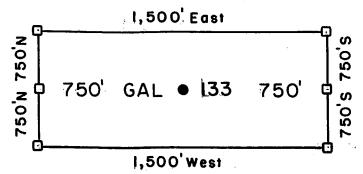
| NOTICE IS HEREBY GIVEN THAT MILLROCK ALASKA LLC, whose mailing address is 111 West |
|---|
| 16 th Avenue, Bristol Bay Building, 3 rd Floor, Anchorage, AK 99501, by its undersigned agent, makes this |
| location of the GAL/33 lode mining claim, in the Unknown Mining District, Graham County, |
| Arizona. |
| The general course of the claim is from East to West, and said claim is located within, |
| , 5E, 5w, quarter(s) of Section(s) 5, 4, Township 8S, Range 19E, |
| GSRB&M, Graham County, Arizona. |
| This claim is 1500 feet in length and 600 feet in width. |
| This Notice of Location is posted on the center line of the claim. |
| The claim runs from the location monument on which this notice is posted 750 feet in a E'ly |
| direction to the East end line and 750 feet in a W'ly direction to the West end line. The claim |
| boundaries are marked by six monuments, one at each corner and one at the center of each end line. The |
| location monument on which this notice is posted is situated within Section, Township 8S, |
| Range 19E, GSRB&M, Graham County, Arizona, and is approximately 300 feet North and |
| 9,750 feet East from the SE corner of Section 1, Township 8S, Range 18E, GSRB&M, Pinal |
| County, Arizona. |
| The undersigned claims the ground as depicted on the map which is attached to a copy of this |
| Notice of Location filed in the office of the County Recorder, Graham County, Safford, Arizona. |
| The claim has been monumented in accordance with State and Federal law. Corner and location |
| monuments are substantial posts projecting at least four feet above the ground. |
| Located, dated, and posted on the ground this 21^{5T} day of FEBRVARY, 2008. |
| |
| Millrock Alaska LLC (Owner) |
| \mathcal{N} |
| By(Agent) |
| Minex Exploration |



GAL 23-137 Lode Claims - Located February 21,2008

All GAL Location Monuments are tied to the SE Corner of Section I, T. 8 S-R 18 E, G & SRM, Pinal County, AZ.

All GAL Lode Claims are 600' X 1,500' except GAL BO, BI, F14 and L15, which are 300' X 1,500'.



Millrock Alaska LLC
III West 16th Avenue
Bristol Bay Building, 3rd Floor
Anchorage, AK 99501

■ = Location Monument > TED OFFICE

■ = Claim Corner/End CenterICE

Monument

ALL MONUMENTS ARE SUBSTAN-TIAL POSTS, 4' ABOVE GROUND.

Attached To And Made A Part Of GAL 133 Location Notice Page 2 Of 2

2008-03524 Pase 1 of 2 Requested By: XPLORE, LLC Wendy John, Graham County Recorder 04-25-2008 09:14 AM Recording Fee \$13.00



ARIZONA NOTICE OF LOCATION (Lode Claim)

PHOENIX, ARIZONA

| NOTICE IS HEREBY GIVEN THAT MILLROCK ALASKA LLC, whose mailing address is 111 West |
|---|
| 16 th Avenue, Bristol Bay Building, 3 rd Floor, Anchorage, AK 99501, by its undersigned agent, makes this |
| location of the GAL/34 lode mining claim, in the Unknown Mining District, Graham County |
| Arizona. |
| The general course of the claim is from East to West, and said claim is located within |
| ,, Nw£NE, quarter(s) of Section(s), Township 8S, Range 19E. |
| GSRB&M, Graham County, Arizona. |
| This claim is 1500 feet in length and 600 feet in width. |
| This Notice of Location is posted on the center line of the claim. |
| The claim runs from the location monument on which this notice is posted 750 feet in a E'l |
| direction to the East end line and 750 feet in a W'ly direction to the West end line. The claim |
| boundaries are marked by six monuments, one at each corner and one at the center of each end line. The |
| location monument on which this notice is posted is situated within Section, Township 8S, |
| Range 19E, GSRB&M, Graham County, Arizona, and is approximatelyfeet_South and |
| 8, 250 feet East from the SE corner of Section 1, Township 8S, Range 18E, GSRB&M, Pinal |
| County, Arizona. |
| The undersigned claims the ground as depicted on the map which is attached to a copy of this |
| Notice of Location filed in the office of the County Recorder, Graham County, Safford, Arizona. |
| The claim has been monumented in accordance with State and Federal law. Corner and location |
| monuments are substantial posts projecting at least four feet above the ground. |
| Located, dated, and posted on the ground this 21^{5T} day of FEBRUARY, 2008. |
| Millrock Alaska LLC (Owner) |

Ву

Minex/Exploration

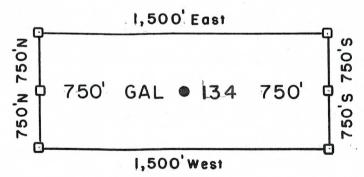
(Agent)

| WINDOWS ON THE STATE OF THE STA | |
|--|---|
| 96 | |
| 72 98 99 | 132 1330 300 N |
| 73 • 5288 | 300'5 |
| 74 102 03 | 3 35 900's |
| 75. | |
| 76 9 anyon • 106 8 107 | 1,500'S 2,100'S |
| 77 108 spring | |
| 78 | 3,300's |
| 79 • • 2 13 • | 3.900's |
| Contract of the second | |
| | |
| 3,750 E | SCALE. JEEP JEEP JINCH T |
| 200 P | |
| | R 19 E, G & SRM 2,000 |
| | アンノン、1.4mmを表現の変形が変形がある。 / 1.4mm/2 |

GAL 23-137 Lode Claims - Located February 21,2008

All GAL Location Monuments are tied to the SE Corner of Section I, T. 8 S-R 18 E, G & SRM, Pinal County, AZ.

All GAL Lode Claims are 600' X 1,500' except GAL \$0,\$1,\$14 and \$15, which are 300' X 1,500'.



Millrock Alaska LLC III West 16th Avenue Bristol Bay Building, 3rd Floor Anchorage, AK 99501 ● = Location Monument > 000 Center | Content | Content

Monument

ALL MONUMENTS ARE SUBSTAN-TIAL POSTS, 4' ABOVE GROUND.

Attached To And Made A Part Of GAL 134 Location Notice Page 2 Of 2

2008-U-525 Pase 1 of 2 Requested By: XPLORE, LLC Wendy John, Graham County Recorder 04-25-2008 09:14 AM Recordins Fee \$13.00



ARIZONA NOTICE OF LOCATION (Lode Claim)

PHOENIX, ARIZONA

| NOTICE IS HEREBY GIVEN THAT MILLROCK ALASKA LLC, whose mailing address is 111 West |
|---|
| 16 th Avenue, Bristol Bay Building, 3 rd Floor, Anchorage, AK 99501, by its undersigned agent, makes this |
| location of the GAL lode mining claim, in the Unknown Mining District, Graham County |
| Arizona. |
| The general course of the claim is from East to West, and said claim is located within |
| ,, NwtNF, quarter(s) of Section(s), Township 8S, Range 19E, |
| GSRB&M, Graham County, Arizona. |
| This claim is 1500 feet in length and 600 feet in width. |
| This Notice of Location is posted on the center line of the claim. |
| The claim runs from the location monument on which this notice is posted 750 feet in a E'ly |
| direction to the East end line and 750 feet in a W'ly direction to the West end line. The claim |
| boundaries are marked by six monuments, one at each corner and one at the center of each end line. The |
| location monument on which this notice is posted is situated within Section, Township 8S, |
| Range 19E, GSRB&M, Graham County, Arizona, and is approximately feet South and |
| 8,250 feet East from the SE corner of Section 1, Township 8S, Range 18E, GSRB&M, Pinal |
| County, Arizona. |
| The undersigned claims the ground as depicted on the map which is attached to a copy of this |
| Notice of Location filed in the office of the County Recorder, Graham County, Safford, Arizona. |
| The claim has been monumented in accordance with State and Federal law. Corner and location |
| monuments are substantial posts projecting at least four feet above the ground. |
| Located, dated, and posted on the ground this day of _FEBRUARY, 2008. |
| Millrock Alaska/LLC (Owner) |

By

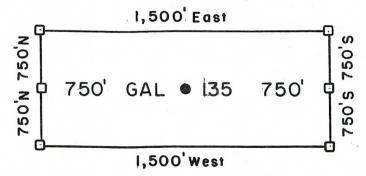
(Agent)

| MINORAL DINANCE TO SECONDINA | | | W 2 2 2 2 . |
|--|----------------------------|-------------------|-------------|
| ing 100 96 | 97 130 131 | 900 N D T T I O | NA L |
| 72. | 99 132 133 | 300 N | 13) |
| 73 9 000 | 101 139 | 300/5 | |
| 74 | 03 35 | 900'8 | |
| 75 | The transfer of the second | 1,500'5 | |
| 76 Ganyon • 106 | •105 136 · 6 | 2,100'S | |
| 77.008 | 9 8 eol junta | 2,700° 5 9 Spring | 8 |
| 78 | | 3,300'\$ | 3 |
| 79 • • 2 | | 3,900's | (A) |
| The state of the s | 26 | 1 | |
| in the second | | 5586 | |
| 20. | 09 L'9 6459 | SCALE | JEEP |
| B B C a b C a b c a b a b c a b c a b c a b c a b c a b c a b a b a b a b a b a b a b a a b a a b a a b a a b a a b a a b a a b a a b a a b a a b a a a a a a a a a a | 6459 | Vinch : | |
| | R 19 E, G | 8 SRM 2,000 | |
| | | 在多数形式以及多数形式 / | 1 12005 |

GAL 23-137 Lode Claims - Located February 21,2008

All GAL Location Monuments are tied to the SE Corner of Section I, T. 8 S-R 18 E, G & SRM, Pinal County, AZ.

All GAL Lode Claims are 600' X 1,500' except GAL 80,81,14 and L15, which are 300' X 1,500'.



Millrock Alaska LLC III West 16th Avenue Bristol Bay Building, 3rd Floor Anchorage, AK 99501 ■ = Location Monument ATE

■ = Claim Corner/End Center

Monument

ALL MONUMENTS ARE SUBSTAN-TIAL POSTS, 4' ABOVE GROUND.

Attached To And Made A Part Of GAL 135 Location Notice Page 2 Of 2

(Agent)

2008 3526
Pase 1 of 2
Pase 1 of 2
Requested By: XPLORE, LLC
Wendy John, Graham County Recorder
04-25-2008 09:14 AM Recording Fee \$13.00

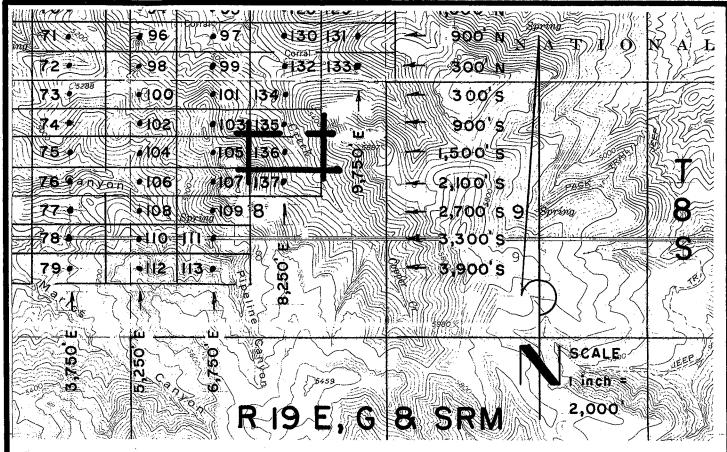


ARIZONA NOTICE OF LOCATION (Lode Claim)

2008 APR 28 A 10: 14
PHOENIX, ARIZONA

| NOTICE IS HEREBY GIVEN THAT MILLROCK ALASKA LLC, whose mailing address is 111 West |
|---|
| 16 th Avenue, Bristol Bay Building, 3 rd Floor, Anchorage, AK 99501, by its undersigned agent, makes this |
| location of the GAL lode mining claim, in the Unknown Mining District, Graham County, |
| Arizona. |
| The general course of the claim is from East to West, and said claim is located within, |
| ,, Nw FNF, quarter(s) of Section(s)8, Township 8S, Range 19E, |
| GSRB&M, Graham County, Arizona. |
| This claim is 1500 feet in length and 600 feet in width. |
| This Notice of Location is posted on the center line of the claim. |
| The claim runs from the location monument on which this notice is posted |
| direction to the East end line and feet in a W'ly direction to the West end line. The claim |
| boundaries are marked by six monuments, one at each corner and one at the center of each end line. The |
| location monument on which this notice is posted is situated within Section, Township 8S, |
| Range 19E, GSRB&M, Graham County, Arizona, and is approximately 1500 feet South and |
| 8,750 feet East from the SE corner of Section 1, Township 8S, Range 18E, GSRB&M, Pinal |
| County, Arizona. |
| The undersigned claims the ground as depicted on the map which is attached to a copy of this |
| Notice of Location filed in the office of the County Recorder, Graham County, Safford, Arizona. |
| The claim has been monumented in accordance with State and Federal law. Corner and location |
| monuments are substantial posts projecting at least four feet above the ground. |
| Located, dated, and posted on the ground this |
| Millrock Alaska LLC (Owner) |
| |

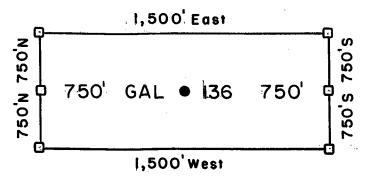
Minex Exploration



GAL 23-137 Lode Claims - Located February 21,2008

All GAL Location Monuments are tied to the SE Corner of Section I, T. 8 S-R 18 E, G & SRM, Pinal County, AZ.

All GAL Lode Claims are 600' X 1,500' except GAL 80,81,114 and U.5, which are 300' X 1,500'.



Millrock Alaska LLC III West 16th Avenue Bristol Bay Building, 3rd Floor Anchorage, AK 99501 ■ = Location Monument AZ STATE OFF AZ STATE OFF SUBSTANTIAL POSTS, 4' ABOVE GROUND.

Attached To And Made A Part Of GAL 136 Location Notice Page 2 Of 2

(Agent)

2008 3527
Pase 1 of 2
Requested By: XPLORE, LLC
Wendy John, Graham County Recorder
04-25-2008 09:14 AM Recording Fee \$13.00



ARIZONA NOTICE OF LOCATION (Lode Claim)

PHOENIX, ARIZONA

| NOTICE IS HEREBY GIVEN THAT MILLROCK ALASKA LLC, whose mailing address is 111 West |
|---|
| 16 th Avenue, Bristol Bay Building, 3 rd Floor, Anchorage, AK 99501, by its undersigned agent, makes this |
| location of the GAL lode mining claim, in the Unknown Mining District, Graham County, |
| Arizona. |
| The general course of the claim is from East to West, and said claim is located within, |
| , NwtNF, quarter(s) of Section(s) 8, Township 8S, Range 19E, |
| GSRB&M, Graham County, Arizona. |
| This claim is 1500 feet in length and 600 feet in width. |
| This Notice of Location is posted on the center line of the claim. |
| The claim runs from the location monument on which this notice is posted 750 feet in a E'ly |
| direction to the East end line and $\frac{7.50}{}$ feet in a W'ly direction to the West end line. The claim |
| boundaries are marked by six monuments, one at each corner and one at the center of each end line. The |
| location monument on which this notice is posted is situated within Section, Township 8S, |
| Range 19E, GSRB&M, Graham County, Arizona, and is approximately 2, 100 feet South and |
| 8, 250 feet East from the SE corner of Section 1, Township 8S, Range 18E, GSRB&M, Pinal |
| County, Arizona. |
| The undersigned claims the ground as depicted on the map which is attached to a copy of this |
| Notice of Location filed in the office of the County Recorder, Graham County, Safford, Arizona. |
| The claim has been monumented in accordance with State and Federal law. Corner and location |
| monuments are substantial posts projecting at least four feet above the ground. |
| Located, dated, and posted on the ground this day of day of 2008. |
| Millrock Alaska LLC (Owner) |
| |

By

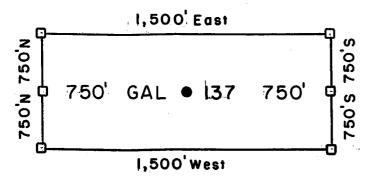
Minex Exploration

| WINDS AND TO THE STATE OF THE S |
|--|
| 96 977 30 37 |
| THE PARTY OF THE P |
| 300 |
| The state of the s |
| 300'5 |
| 74* 900'5 |
| |
| 15005 1500 1500 1500 1500 1500 1500 150 |
| |
| 2 100 S |
| 27700 5 9 Soing 8 |
| |
| 78 300 S |
| 79. |
| 79 - 12 13 - 3 900'S |
| 79. 112 113. 9900'S |
| |
| |
| |
| |
| SCALE STATE OF THE PARTY OF THE |
| |
| R 19 E, 6 8 SRM 2,000 |
| |
| |

GAL 23-137 Lode Claims - Located February 21,2008

All GAL Location Monuments are tied to the SE Corner of Section I, T. 8 S-R 18 E, G & SRM, Pinal County, AZ.

All GAL Lode Claims are 600' X 1,500' except GAL 80,81,414 and L15, which are 300' X 1,500'.



Millrock Alaska LLC III West 16th Avenue Bristol Bay Building, 3rd Floor Anchorage, AK 99501 ● = Location Monument 28 STATE OFFICE STATE OFFICE Monument ALL MONUMENTS ARE SUBSTANTIAL POSTS, 4' ABOVE GROUND.

Attached To And Made A Part Of GAL 137 Location Notice Page 2 Of 2



2008 J3228
Pase 1 of 2
Requested By: XPLORE, LLC
Wendy John, Graham County Recorder
04-25-2008 09:14 AM Recording Fee \$13.00

ARIZONA NOTICE OF LOCATION (Lode Claim)

PHOENIX, ARIZONA

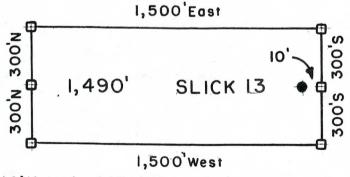
| NOTICE IS HEREBY GIVEN THAT MILLROCK ALASKA LLC, whose mailing address is 111 West |
|---|
| 16 th Avenue, Bristol Bay Building, 3 rd Floor, Anchorage, AK 99501, by its undersigned agent, makes this |
| location of the SLICK lode mining claim, in the Unknown Mining District, Graham |
| County, Arizona. |
| The general course of the claim is from East to West, and said claim is located within |
| , and said stating stated within,,,,, quarter(s) of Section(s), Township 8S, Range 28E, |
| GSRB&M, Graham County, Arizona. |
| This claim is 1500 feet in length and 600 feet in width. |
| This Notice of Location is posted on the center line of the claim. |
| The claim runs from the location monument on which this notice is posted/Ofeet in a E'ly |
| direction to the East end line and 1,490 feet in a W'ly direction to the West end line. The claim |
| boundaries are marked by six monuments, one at each corner and one at the center of each end line. The |
| location monument on which this notice is posted is situated within Section, Township 8S, |
| Range 28E, GSRB&M, Graham County, Arizona, and is approximately 6,300 feet. North and |
| 3,010 feet West from the NE corner of Section 32, Township 8S, Range 28E, GSRB&M, Graham |
| County, Arizona. |
| The undersigned claims the ground as depicted on the map which is attached to a copy of this |
| Notice of Location filed in the office of the County Recorder, Graham County, Safford, Arizona. |
| The claim has been monumented in accordance with State and Federal law. Corner and location |
| monuments are substantial posts projecting at least four feet above the ground. |
| Located, dated, and posted on the ground this lay of <u>FEBRUARY</u> , 2008. |
| |
| Millrock Alaska LLC _/ (Owner) |
| M / |
| By(Agent) |
| Minex Exploration |

| T | R 28 E | G 2 8 S | SRM WOOD OF THE PROPERTY OF TH | 2,990 E |
|-------------------------|-------------------------------|-------------------------------|--|--|
| S | 9,900'N 9,300'N 8,700'N | 5 6 | 35 36 38 39 40 | 74 • 75 76 • 77 78 • 79 |
| Stiek 1980 SCALE Linch= | 7,500'N 6,900'N | Wash 9 • 10 | 43 · 44 45 · 46 | 80 ₂₁ •81 82 • 83 84 • 85 |
| 2,000' 5,250'N — | 6,300'N 5,700'N 5,100'N | 13 • 14 15 • 16 17 • 18 | 47 • 48 % 49 • 50 51 • 52 | 86 • 87 88 • 89 90 • |
| 3246 | 4,500'N - 3,900'N - 3 | 21 • 22 |) E | - A |

SLICK 13-34, et al Lode Claims - Located February 14-18, 2008 Graham County, AZ

All SLICK Location Monuments are tied to the NE Corner of Section 32, T 8 S - R 28 E, G & SRM, Graham County, AZ.

All SLICK Claims are 600' X 1,500' except SLICK 51,52 and 90, which are 300' X 1,500'.



Millrock Alaska LLC III West 16th Avenue Bristol Bay Building, 3rd Floor Anchorage, AK 99501

- = Location Monument
- ## = Claim Corner/End Center Monument

 ALL MONUMENTS ARE SUBSTANTIAL

 POSTS, 4' ABOVE GROUND.

Attached To And 28 Z STATE OF A Made A Part Of A Notice Page 2 Of 2

2008-03229
Pase 1 of 2
Requested By: XPLORE, LLC
Wendy John, Graham County Recorder
04-25-2008 09:14 AM Recordins Fee \$13.00



ARIZONA NOTICE OF LOCATION (Lode Claim)

2008 APR 28 PHOENIX, ARIZONA D -0

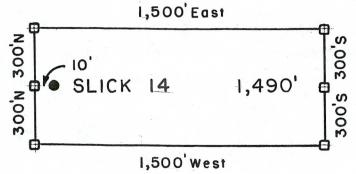
| NOTICE IS HEREBY GIVEN THAT MILLROCK ALASKA LLC, whose mailing address is 111 West |
|---|
| 16 th Avenue, Bristol Bay Building, 3 rd Floor, Anchorage, AK 99501, by its undersigned agent, makes this |
| location of the SLICK lode mining claim, in the Unknown Mining District, Graham |
| County, Arizona. |
| The general course of the claim is from East to West, and said claim is located within |
| , <u>, 5w45E</u> , quarter(s) of Section(s) <u></u> , Township 8S, Range 28E, |
| GSRB&M, Graham County, Arizona. |
| This claim is 1500 feet in length and 600 feet in width. |
| This Notice of Location is posted on the center line of the claim. |
| The claim runs from the location monument on which this notice is posted 1490 feet in a E'ly |
| direction to the East end line and feet in a W'ly direction to the West end line. The claim |
| boundaries are marked by six monuments, one at each corner and one at the center of each end line. The |
| location monument on which this notice is posted is situated within Section, Township 8S, |
| Range 28E, GSRB&M, Graham County, Arizona, and is approximately 6,300 feet North and |
| Z,990 feet West from the NE corner of Section 32, Township 8S, Range 28E, GSRB&M, Graham |
| County, Arizona. |
| The undersigned claims the ground as depicted on the map which is attached to a copy of this |
| Notice of Location filed in the office of the County Recorder, Graham County, Safford, Arizona. |
| The claim has been monumented in accordance with State and Federal law. Corner and location |
| monuments are substantial posts projecting at least four feet above the ground. |
| Located, dated, and posted on the ground this 8 TH day of <u>FEBRUARY</u> , 2008. |
| |
| Millrock Alaska LLC (Owner) |
| A It |
| By(Agent) |
| Minay Exploration |

| T | R 28 E | 6 8 5 | SRM WILL STATE OF THE STATE OF | 2,990' E |
|---------------------|-------------------------------|-------------------------------|---|---|
| 8 S | 9,900'N 9,300'N 8,700N | 5 6 | 35 - 36 37 - 38 39 (40 | 74 • 75 76 • 77 |
| Stick 19 60 SCALE | 6,900 N | 7 • 20 8 Wash 9 • 10 | 43 · 44 45 · 46 | 80 ₂ •81 82 •83 84 •85 |
| 2,000' 5,250'N — | 6,300'N 5,700'N 5,100'N | 13 • 14 15 • 16 17 • 18 | 47 • 48 28 49 • 50 51 • 52 | 86 • 87 88 • 89 90 • |
| 3246 | ₹3,900'N → | 21 • 22 | W C | . / |

SLICK 13-34, et al Lode Claims - Located February 14-18, 2008 Graham County, AZ

All SLICK Location Monuments are tied to the NE Corner of Section 32, T 8 S - R 28 E, G & SRM, Graham County, AZ.

All SLICK Claims are 600' X 1,500' except SLICK 51,52 and 90, which are 300' X 1,500'.



Millrock Alaska LLC III West 16th Avenue Bristol Bay Building, 3rd Floor Anchorage, AK 99501 = Location Monument

☐ = Claim Corner/End Center Monument
ALL MONUMENTS ARE SUBSTANTIAL
POSTS, 4' ABOVE GROUND.

Attached To And RECEIVED M. AZ STATE OF SLICK 14 Location Notice Page 2 Of 2



2008-03230 Page 1 of 2 Requested By: XPLORE, LLC Wends John, Graham Counts Recorder 04-25-2008 09:14 AM Recordins Fee \$13.00

ARIZONA NOTICE OF LOCATION (Lode Claim)

PHOENIX, ARIZONA 20 ٠.0

| NOTICE IS HEREBY GIVEN THAT MILLROCK ALASKA LLC, whose mailing address is 111 West |
|---|
| 16 th Avenue, Bristol Bay Building, 3 rd Floor, Anchorage, AK 99501, by its undersigned agent, makes this |
| location of the SLICKlode mining claim, in the Unknown Mining District, Graham |
| County, Arizona. |
| The general course of the claim is from East to West, and said claim is located within |
| ,, <u>5</u> w, quarter(s) of Section(s) <u>ZO</u> , Township 8S, Range 28E, |
| GSRB&M, Graham County, Arizona. |
| This claim is 1500 feet in length and 600 feet in width. |
| This Notice of Location is posted on the center line of the claim. |
| The claim runs from the location monument on which this notice is posted/O feet in a E'ly |
| direction to the East end line and $1,490$ feet in a W'ly direction to the West end line. The claim |
| boundaries are marked by six monuments, one at each corner and one at the center of each end line. The |
| location monument on which this notice is posted is situated within Section, Township 8S, |
| Range 28E, GSRB&M, Graham County, Arizona, and is approximately 5,700 feet North and |
| 3,010 feet West from the NE corner of Section 32, Township 8S, Range 28E, GSRB&M, Graham |
| County, Arizona. |
| The undersigned claims the ground as depicted on the map which is attached to a copy of this |
| Notice of Location filed in the office of the County Recorder, Graham County, Safford, Arizona. |
| The claim has been monumented in accordance with State and Federal law. Corner and location |
| monuments are substantial posts projecting at least four feet above the ground. |
| Located, dated, and posted on the ground this day ofFEBRUARY_, 2008. |
| |
| Millrock Alaska LLC (Owner) |
| M // |
| By(Agent) |

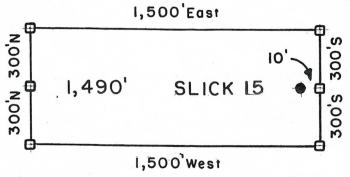
Minex Exploration

| T | R 28 E | 6 6 8 S | SRM NO O | 2 2 2 2 0 0 0 0 0 0 0 0 0 0 0 0 0 0 0 0 |
|---------------------|------------------------------|----------------------|--|--|
| S | 9,900'N 9,300'N 8,700N | 5 6 | 35 36 36 37 38 | 74 • 75 |
| Stick 19 SCALE | W-8 -100' N | 7 · 208 Wash 9 · 10 | 20 41 • 42 | 80 ₂₁ *8 ₁ 82 *8 ₃ |
| 2,000' 5,250'N — | 6,300'N 5,700'N | 13 • 14 | 45 • 46 ⁸ 47 • 48 8 49 • 50 | 84 • 85 86 • 87 88 • 89 |
| 3246 | 4,500'N | 1718 |).w |), E |

SLICK 13-34, et al Lode Claims - Located February 14-18, 2008 Graham County, AZ

All SLICK Location Monuments are tied to the NE Corner of Section 32, T 8 S - R 28 E, G & SRM, Graham County, AZ.

All SLICK Claims are 600' X 1,500' except SLICK 51,52 and 90, which are 300' X 1,500'.



Millrock Alaska LLC III West 16th Avenue Bristol Bay Building, 3rd Floor Anchorage, AK 99501

- = Location Monument
- E = Claim Corner/End Center Monument

 ALL MONUMENTS ARE SUBSTANTIAL

 POSTS, 4' ABOVE GROUND

Attached To And Per SLICK IS Location Notice Page 2 Of 2

2008-11231

Page 1 of 2

Requested By: XPLORE, LLC Wendy John, Graham County Recorder 04-25-2008 09:14 AM Recording Fee \$13.00



ARIZONA NOTICE OF LOCATION (Lode Claim)

PHOENIX, ARIZONA

| NOTICE IS HEREBY GIVEN THAT MILLROCK ALASKA LLC, whose mailing address is 111 West |
|---|
| 16 th Avenue, Bristol Bay Building, 3 rd Floor, Anchorage, AK 99501, by its undersigned agent, makes this |
| location of the SLICK lode mining claim, in the Unknown Mining District, Graham |
| County, Arizona. |
| The general course of the claim is from East to West, and said claim is located within |
| , <u>, 5w ¢ 5 F</u> , quarter(s) of Section(s) <u></u> , Township 8S, Range 28E |
| GSRB&M, Graham County, Arizona. |
| This claim is 1500 feet in length and 600 feet in width. |
| This Notice of Location is posted on the center line of the claim. |
| The claim runs from the location monument on which this notice is posted $1,490$ feet in a E'ly |
| direction to the East end line and feet in a W'ly direction to the West end line. The claim |
| boundaries are marked by six monuments, one at each corner and one at the center of each end line. The |
| location monument on which this notice is posted is situated within Section, Township 8S, |
| Range 28E, GSRB&M, Graham County, Arizona, and is approximately 5,700 feet North and |
| Z990 feet West from the NE corner of Section 32, Township 8S, Range 28E, GSRB&M, Graham |
| County, Arizona. |
| The undersigned claims the ground as depicted on the map which is attached to a copy of this |
| Notice of Location filed in the office of the County Recorder, Graham County, Safford, Arizona. |
| The claim has been monumented in accordance with State and Federal law. Corner and location |
| monuments are substantial posts projecting at least four feet above the ground. |
| Located, dated, and posted on the ground this 8 TH day of <u>FEBRUARY</u> , 2008. |
| Millrock Alaska LLG (Owner) |

Minex Exploration

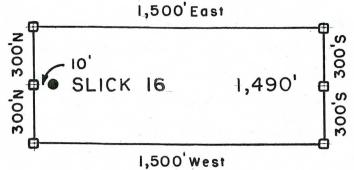
(Agent)

| TO | R 28 E | 6 8 S | RM JON OF | 2,090° E |
|----------------------------|-------------------------------|----------------------|---------------------------------|----------------------------------|
| 8 | 9,900'N | | 35 • 36 | 74 • 75 |
| Stiek 1980 | 8,700 N 8,100 N | 7 · 208 Wash 9 · 10 | 39 140 20 41 • 42 | 80 ₂₁ • 81 82 • 83 |
| SCALE Linch = 2,000' | 6,900'N - 6,300'N | 13 1-14 | 45 • 46 ⁸ 47 • 48 | 84 • 85 |
| 5,250 N — | 5,700'N 5,100'N 4,500'N | 17 .18 | 3½ 49 4 50 51 4 52 | 90 • |
| 324(3) | ₹3,900'N → | 21 - 22 | | |

SLICK 13-34, et al Lode Claims - Located February 14-18, 2008 Graham County, AZ

All SLICK Location Monuments are tied to the NE Corner of Section 32, T 8 S - R 28 E, G & SRM, Graham County, AZ.

All SLICK Claims are 600' X 1,500' except SLICK 51,52 and 90, which are 300' X 1,500'.



Millrock Alaska LLC III West 16th Avenue Bristol Bay Building, 3rd Floor Anchorage, AK 99501 = Location Monument

= Claim Corner/End Center Monument

ALL MONUMENTS ARE SUBSTANTIAL

POSTS, 4' ABOVE_GROUND. □

Attached To And & STATE OF STA

2008-13232
Pase 1 of 2
Requested By: XPLORE, LLC
Wendy John, Graham County Recorder
04-25-2008 09:14 AM Recording Fee \$13.00



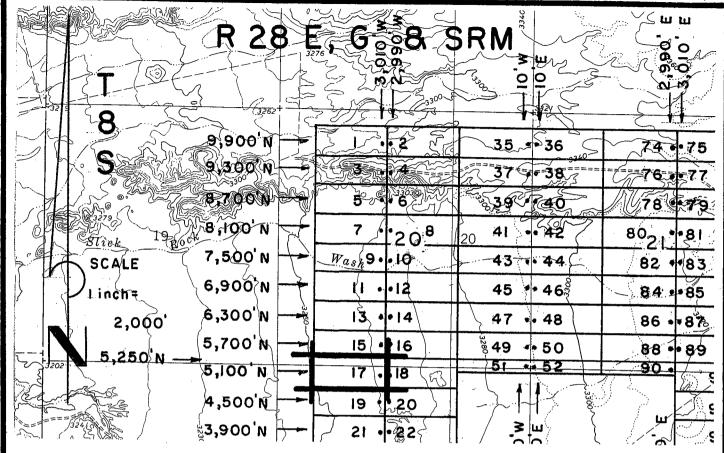
ARIZONA NOTICE OF LOCATION (Lode Claim)

3.L.M. AZ STATE OFFICE

2000 APR 28 A 9: 17

PHOENIX, ARIZONA

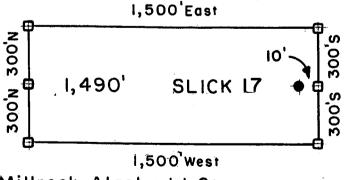
| NOTICE IS HEREBY GIVEN THAT MILLROCK ALASKA LLC, whose mailing address is 111 West |
|--|
| 16 th Avenue, Bristol Bay Building, 3 rd Floor, Anchorage, AK 99501, by its undersigned agent, makes this |
| location of the SLICK/ 7 lode mining claim, in the Unknown Mining District, Graham |
| County, Arizona. |
| The general course of the claim is from East to West, and said claim is located within,,,, quarter(s) of Section(s), Township 8S, Range 28E, |
| GSRB&M, Graham County, Arizona. |
| This claim is 1500 feet in length and 600 feet in width. |
| This Notice of Location is posted on the center line of the claim. |
| The claim runs from the location monument on which this notice is posted/O feet in a E'ly |
| direction to the East end line and 1,490 feet in a W'ly direction to the West end line. The claim |
| boundaries are marked by six monuments, one at each corner and one at the center of each end line. The |
| location monument on which this notice is posted is situated within Section, Township 8S, |
| Range 28E, GSRB&M, Graham County, Arizona, and is approximately 5, 100 feet North and |
| 3,010 feet West from the NE corner of Section 32, Township 8S, Range 28E, GSRB&M, Graham |
| County, Arizona. |
| The undersigned claims the ground as depicted on the map which is attached to a copy of this |
| Notice of Location filed in the office of the County Recorder, Graham County, Safford, Arizona. |
| The claim has been monumented in accordance with State and Federal law. Corner and location |
| monuments are substantial posts projecting at least four feet above the ground. |
| Located, dated, and posted on the ground this \(\begin{align*} \begin{align*} alig |
| |
| Millrock Alaska LLC (Owner) |
| By(Agent) Minex Exploration |
| |



SLICK 13-34, et al Lode Claims - Located February 14-18, 2008 Graham County, AZ

All SLICK Location Monuments are tied to the NE Corner of Section 32, T 8 S - R 28 E, G & SRM, Graham County, AZ.

All SLICK Claims are 600' X 1,500' except SLICK 51,52 and 90, which are 300' X 1,500'.



Millrock Alaska LLC III West 16th Avenue Bristol Bay Building, 3rd Floor Anchorage, AK 99501

- = Location Monument
- ## = Claim Corner/End Center Monument

 ALL MONUMENTS ARE SUBSTANTIAL

 POSTS, 4' ABOVE GROUND

Attached To And 28 AZ STATE DE Made A Part 19 f A SLICK 17 Location Notice Page 2 Of 2



2008 U3233 Page 1 of 2 Requested By: XPLORE, LLC

Requested By: XPLORE, LLC Wendy John, Graham County Recorder 04-25-2008 09:14 AM Recording Fee \$13.00



ARIZONA NOTICE OF LOCATION (Lode Claim)

B.L.M. AZ STATE OFFICE 2008 APR 28 A 9: I

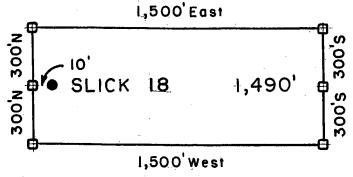
| NOTICE IS HEREBY GIVEN THAT MILLROCK ALASKA LLC, whose mailing address is 111 West |
|---|
| 16 th Avenue, Bristol Bay Building, 3 rd Floor, Anchorage, AK 99501, by its undersigned agent, makes this |
| location of the SLICK /8 lode mining claim, in the Unknown Mining District, Graham |
| County, Arizona. |
| The general course of the claim is from East to West, and said claim is located within |
| , Sw & SE, Nw &NE, quarter(s) of Section(s) ZO, Z9, Township 8S, Range 28E, |
| GSRB&M, Graham County, Arizona. |
| This claim is 1500 feet in length and 600 feet in width. |
| This Notice of Location is posted on the center line of the claim. |
| The claim runs from the location monument on which this notice is posted 1490 feet in a E'ly |
| direction to the East end line and feet in a W'ly direction to the West end line. The claim |
| boundaries are marked by six monuments, one at each corner and one at the center of each end line. The |
| location monument on which this notice is posted is situated within Section 29 , Township 8S, |
| Range 28E, GSRB&M, Graham County, Arizona, and is approximately 5,100 feet North and |
| Z,990 feet West from the NE corner of Section 32, Township 8S, Range 28E, GSRB&M, Graham |
| County, Arizona. |
| The undersigned claims the ground as depicted on the map which is attached to a copy of this |
| Notice of Location filed in the office of the County Recorder, Graham County, Safford, Arizona. |
| The claim has been monumented in accordance with State and Federal law. Corner and location |
| monuments are substantial posts projecting at least four feet above the ground. |
| Located, dated, and posted on the ground this lay of _FEBRUARY_, 2008. |
| |
| Millrock Alaska LLC (Owner) |
| |
| By(Agent) |
| Minex Exploration |

| T | R 28 1 | 6 8 8 | RM W | 2,980' E |
|---------------------|--------------------------------|-------------|-------------------------------------|---------------------------------------|
| S | 9,900'N | | 35 36 36 | 74 • 75 |
| Stick 1980c | 8,100'N | | 20 41 •• 42 | 8021 • 81 |
| SCALE Linch = | 6,900 N | Wash 9 • 10 | 45 • 46° | 82 + 83 |
| 2,000' 5,250'N — | 6,300'N 5,700'N | 15 4-16 | 47 • 48 \ 6 49 • 50 \ 51 • 52 | 86 • 87 88 • 89 |
| 324 | 5,100 N 4,500 N 23,900 N | 17 18 19 20 | ■ | 1 1 1 1 1 1 1 1 1 1 1 1 1 1 1 1 1 1 1 |

SLICK 13-34, et al Lode Claims - Located February 14-18, 2008
Graham County, AZ

All SLICK Location Monuments are tied to the NE Corner of Section 32, T 8 S - R 28 E, G & SRM, Graham County, AZ.

All SLICK Claims are 600' X 1,500' except SLICK 51,52 and 90, which are 300' X 1,500'.



Millrock Alaska LLC
III West 16th Avenue
Bristol Bay Building, 3rd Floor
Anchorage, AK 99501

● = Location Monument

= Claim Corner/End Center Monument

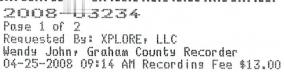
ALL MONUMENTS ARE SUBSTANTIAL

POSTS, 4' ABOVE PROBIND. M. AZ STA

AZ STA

AZ STA

(Agent)





ARIZONA NOTICE OF LOCATION (Lode Claim)

-0

| NOTICE IS HEREBY GIVEN THAT MILLROCK ALASKA LLC, whose mailing address is 111 West |
|---|
| 16 th Avenue, Bristol Bay Building, 3 rd Floor, Anchorage, AK 99501, by its undersigned agent, makes this |
| location of the SLICK lode mining claim, in the Unknown Mining District, Graham |
| County, Arizona. |
| The general course of the claim is from East to West, and said claim is located within, |
| ,,, quarter(s) of Section(s), Township 8S, Range 28E, |
| GSRB&M, Graham County, Arizona. |
| This claim is 1500 feet in length and 600 feet in width. |
| This Notice of Location is posted on the center line of the claim. |
| The claim runs from the location monument on which this notice is posted/O feet in a E'ly |
| direction to the East end line and 1490 feet in a W'ly direction to the West end line. The claim |
| boundaries are marked by six monuments, one at each corner and one at the center of each end line. The |
| location monument on which this notice is posted is situated within Section 29_, Township 8S, |
| Range 28E, GSRB&M, Graham County, Arizona, and is approximately 4500 feet North and |
| 3010 feet West from the NE corner of Section 32, Township 8S, Range 28E, GSRB&M, Graham |
| County, Arizona. |
| The undersigned claims the ground as depicted on the map which is attached to a copy of this |
| Notice of Location filed in the office of the County Recorder, Graham County, Safford, Arizona. |
| The claim has been monumented in accordance with State and Federal law. Corner and location |
| monuments are substantial posts projecting at least four feet above the ground. |
| Located, dated, and posted on the ground this day of _FEBRUARY, 2008. |
| Millrock Alaska LLC (Owner) |
| |

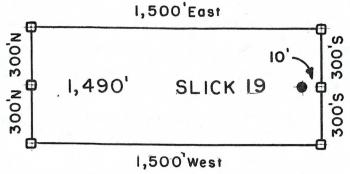
Minex Exploration

| T | R 28 | G 0 8 5 | SRM NO OI | 2.5.9 9.00 0.00 |
|---------------------|-------------------------------|-------------------------------|------------------------------------|--|
| S | 9,900'N 9,300'N 8,700'N | 5 6 | 35 • 36 37 • 38 39 • 40 | 74 • 75 76 • 77 |
| Stick 19 SCALE | 6,900 N | Wash 9 • 10 | 43 · 44 45 · 46 | 80 ₂₁ •81 82 ••83 84 ••85 |
| 2,000' 5,250'N — | 6,300'N 5,700'N 5,100'N | 13 • 14 15 • 16 17 • 18 | 47 •• 48 % 49 •• 50 51 •• 52 | 86 • 87 88 • 89 90 • |
| 324 | ะู3,900'N | 21 • 22 | | , <u>"</u> |

SLICK 13-34, et al Lode Claims - Located February 14-18, 2008 Graham County, AZ

All SLICK Location Monuments are tied to the NE Corner of Section 32, T 8 S - R 28 E, G & SRM, Graham County, AZ.

All SLICK Claims are 600' X 1,500' except SLICK 51,52 and 90, which are 300' X 1,500'.



Millrock Alaska LLC III West 16th Avenue Bristol Bay Building, 3rd Floor Anchorage, AK 99501

- = Location Monument
- ## = Claim Corner/End Center Monument

 ALL MONUMENTS ARE SUBSTANTIAL

 POSTS, 4' ABOVE GROUND.



2008 03235
Pase 1 or 2
Requested By: XPLORE, LLC
Wendy John, Graham County Recorder
04-25-2008 09:14 AM Recording Fee \$13.00

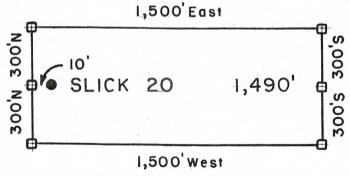
ARIZONA NOTICE OF LOCATION (Lode Claim)

| NOTICE IS HEREBY GIVEN THAT MILLROCK ALASKA LLC, whose mailing address is 111 West |
|--|
| 16 th Avenue, Bristol Bay Building, 3 rd Floor, Anchorage, AK 99501, by its undersigned agent, makes this |
| location of the SLICK lode mining claim, in the Unknown Mining District, Graham |
| County, Arizona. |
| The general course of the claim is from East to West, and said claim is located within, |
| , NW ENE, quarter(s) of Section(s) 29 , Township 8S, Range 28E, |
| GSRB&M, Graham County, Arizona. |
| This claim is 1500 feet in length and 600 feet in width. |
| This Notice of Location is posted on the center line of the claim. |
| The claim runs from the location monument on which this notice is posted 1,490 feet in a E'ly |
| direction to the East end line and feet in a W'ly direction to the West end line. The claim |
| boundaries are marked by six monuments, one at each corner and one at the center of each end line. The |
| location monument on which this notice is posted is situated within Section, Township 8S, |
| Range 28E, GSRB&M, Graham County, Arizona, and is approximately 4,500 feet North and |
| Z,990 feet West from the NE corner of Section 32, Township 8S, Range 28E, GSRB&M, Graham |
| County, Arizona. |
| The undersigned claims the ground as depicted on the map which is attached to a copy of this |
| Notice of Location filed in the office of the County Recorder, Graham County, Safford, Arizona. |
| The claim has been monumented in accordance with State and Federal law. Corner and location |
| monuments are substantial posts projecting at least four feet above the ground. |
| Located, dated, and posted on the ground this BTH day of _FEBRUARY_, 2008. |
| OH O |
| Millrock Alaska LLC (Owner) |
| AR 88 TATE |
| By (Agent) |
| Millrock Alaska LLC (Owner) Minex Exploration Monuments are substantial posts projecting at least four feet above the ground. Located, dated, and posted on the ground this day of day of FEBRUARY, 2008. Millrock Alaska LLC (Owner) Minex Exploration |
| / |

| T | R 28 E | 6 2 8 S | SRM NO OF STREET | 2.980°E |
|---------------------|-------------------------------|--------------------------|--|--|
| 8 | 9,900'N 9,300'N 8,700'N | 5 6 | 35 - 36 36 37 - 38 | 74 • 75 76 • 77 |
| Stick 19 80 SCALE | 7,500'N 6,900'N | 7 · · 208 Wash 9 · · 10 | 41 • 42 43 • 44 45 • 46 ⁸ | 80 ₂₁ •81 82 ••83 84 ••85 |
| 2,000' 5,250'N — | 6,300'N 5,700'N 5,100'N | 15 ••16 | 47 • 48 8 49 • 50 51 • 52 | 86 • 87 88 • 89 90 • |
| 324 | 4,500'N 3,900'N | 19 20 |) w | - E |

All SLICK Location Monuments are tied to the NE Corner of Section 32, T 8 S - R 28 E, G & SRM, Graham County, AZ.

All SLICK Claims are 600' X 1,500' except SLICK 51,52 and 90, which are 300' X 1,500'.



Millrock Alaska LLC
III West 16th Avenue
Bristol Bay Building, 3rd Floor
Anchorage, AK 99501

= Location Monument

= Claim Corner/End Center Monument

ALL MONUMENTS ARE SUBSTANTIAL

POSTS, 4' ABOVE GROUND

Attached To And Made A Part Of & SLICK 20 Location Notice Page 2 Of 2

2008-15236

Pase 1 of 2
Requested By: XPLORE, LLC
Wendy John, Graham County Recorder
04-25-2008 09:14 AM Recording Fee \$13.00



ARIZONA NOTICE OF LOCATION (Lode Claim)

B.L.M. AZ STATE OFFICE

2000 APR 28 A 9: 18

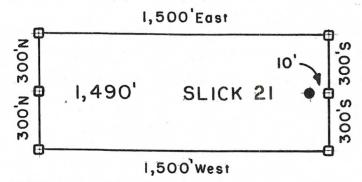
PHOENIX, ARIZONA

| NOTICE IS HEREBY GIVEN THAT MILLROCK ALASKA LLC, whose mailing address is 111 West |
|---|
| 16 th Avenue, Bristol Bay Building, 3 rd Floor, Anchorage, AK 99501, by its undersigned agent, makes this |
| location of the SLICK _ Z / lode mining claim, in the Unknown Mining District, Graham |
| County, Arizona. |
| The general course of the claim is from East to West, and said claim is located within, |
| ,,, quarter(s) of Section(s), Township 8S, Range 28E, |
| GSRB&M, Graham County, Arizona. |
| This claim is 1500 feet in length and 600 feet in width. |
| This Notice of Location is posted on the center line of the claim. |
| The claim runs from the location monument on which this notice is posted feet in a E'ly |
| direction to the East end line and 1.490 feet in a W'ly direction to the West end line. The claim |
| boundaries are marked by six monuments, one at each corner and one at the center of each end line. The |
| location monument on which this notice is posted is situated within Section Z 9, Township 8S, |
| Range 28E, GSRB&M, Graham County, Arizona, and is approximately 3,900 feet North and |
| 3010 feet West from the NE corner of Section 32, Township 8S, Range 28E, GSRB&M, Graham |
| County, Arizona. |
| The undersigned claims the ground as depicted on the map which is attached to a copy of this |
| Notice of Location filed in the office of the County Recorder, Graham County, Safford, Arizona. |
| The claim has been monumented in accordance with State and Federal law. Corner and location |
| monuments are substantial posts projecting at least four feet above the ground. |
| Located, dated, and posted on the ground this 8TH day of _FEBRUARY, 2008. |
| Millrock Alaska LLC (Owner) |
| By (Agent) |

| 233 · 247 · 248 19 20 3,900 N - 234 · 249 · 250 21 · 22 3,300 N - 235 · 251 · 252 23 · 24 25 · 29 26 29 3 III | A sea substitute teleping and teleping of the transfer of the season of | | STATE OF THE PARTY |
|--|---|---|--|
| 3,900'N = $234 \cdot 249 \cdot 250$ | 2,100 N | 202 7 270 270 110 | |
| 3,300'N $=$ 235 | 4,500'N | 233 • 247 • 248 | 1 |
| $2,700' \text{ N} - 236 \ 30 \ 253 \ \cdot 254 \ 25 \cdot \cdot 2926 \ 29 \ 30 \ \text{N} \times 237 \ \cdot 258 \ 29 \cdot \cdot 30 \ \text{N} \times 239 \ \cdot 259 \ \cdot 260 \ 31 \ \cdot 32 \ 53 \ \text{N} \times 32 \ \text{S} \times 34 \ \text{S} \times 32 \ \text{S} $ | 3,900 N | 234 · 249 · 250 21 · 22 | 3 |
| 2,700' N $=$ 236 30 253 $\cdot \cdot \cdot 254$ 25 $\cdot \cdot \cdot$ | 3,300'N 🛶 | 235 • 251 • 252 23 • 24 | |
| $\begin{array}{cccccccccccccccccccccccccccccccccccc$ | 2,700'N | | ECE Z ST |
| 8 300' N = 240 · 261 · 262 33 · 34 55 8 300' S = 300' S S | 2,100 N - | | |
| 300 N 240 261 .262 33 . 34 55 S S | 1,500 N | 238 257258 29 . 30 | e ST |
| 300 N = 240 • 261 • 262 33 • 34 555 S | 900' N - | | Ω |
| 300' S 0' N-S 5 | 1 7 | 240 - 261 - 262 33 - 34 555 | |
| 2 966% S 1 1 1 1 1 1 1 1 1 1 1 1 1 1 1 1 1 1 | 3/96 | | S. |
| | Eng. | > 900 F W | \bigcirc |
| SCALE SCALE | | 1,500's 700's | SCALE |
| May 2,140 5 Things | | 1 1 1 2 1 1 1 1 1 1 1 1 1 1 1 1 1 1 1 1 | l inch = |
| 310 / 523 | 200 | 32 2.790 5 5 | 2,000 |
| R 28 E. 6 G & SRM 3,300's — | 2 | R 28 E. 3 G & SRM 3 300 s | |
| 51 1CK 13 7 4 at all ada Chaire a la santa 15 at a 10 access | | | |

All SLICK Location Monuments are tied to the NE Corner of Section 32, T 8 S - R 28 E, G & SRM, Graham County, AZ.

All SLICK Claims are 600' X 1,500' except SLICK 51,52 and 90, which are 300' X 1,500'.



Millrock Alaska LLC III West 16th Avenue Bristol Bay Building, 3rd Floor Anchorage, AK 99501

- = Location Monument
- ## = Claim Corner/End Center Monument

 ALL MONUMENTS ARE SUBSTANTIAL

 POSTS, 4' ABOVE GROUND.

Attached To And
Made A Part Of
SLICK 21 Location Notice
Page 2 Of 2

(Agent)

2008-U3237 Page 1 of 2 Requested Ba: XPLORE, LLC Wendy John, Graham County Recorder 04-25-2008 09:14 AM Recording Fee \$13.00



ARIZONA NOTICE OF LOCATION (Lode Claim)

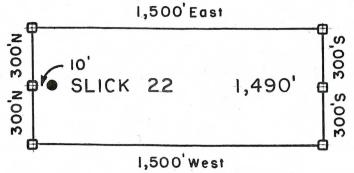
PHOENIX, ARIZONA

| NOTICE IS HEREBY GIVEN THAT MILLROCK ALASKA LLC, whose mailing address is 111 West |
|---|
| 16 th Avenue, Bristol Bay Building, 3 rd Floor, Anchorage, AK 99501, by its undersigned agent, makes this |
| location of the SLICK ZZ lode mining claim, in the Unknown Mining District, Graham |
| County, Arizona. |
| The general course of the claim is from East to West, and said claim is located within, |
| ,, NwfNE, quarter(s) of Section(s) Z9, Township 8S, Range 28E, |
| GSRB&M, Graham County, Arizona. |
| This claim is 1500 feet in length and 600 feet in width. |
| This Notice of Location is posted on the center line of the claim. |
| The claim runs from the location monument on which this notice is posted $1,490$ feet in a E'ly |
| direction to the East end line and feet in a W'ly direction to the West end line. The claim |
| boundaries are marked by six monuments, one at each corner and one at the center of each end line. The |
| location monument on which this notice is posted is situated within Section 29, Township 8S, |
| Range 28E, GSRB&M, Graham County, Arizona, and is approximately 3, 900 feet North and |
| Z,990 feet West from the NE corner of Section 32, Township 8S, Range 28E, GSRB&M, Graham |
| County, Arizona. |
| The undersigned claims the ground as depicted on the map which is attached to a copy of this |
| Notice of Location filed in the office of the County Recorder, Graham County, Safford, Arizona. |
| The claim has been monumented in accordance with State and Federal law. Corner and location |
| monuments are substantial posts projecting at least four feet above the ground. |
| Located, dated, and posted on the ground this 8 TH day of FEBRUARY, 2008. |
| |
| Millrock Alaska LLC (Owner) |
| |

| אין שיויין | 202 | 270 | 670 | V . | lalain INT | | |
|------------|--------|---------|-------|----------|--|-----------|--------|
| 4,500'N- | 233 • | 247 • | °248 | 4 19 | • 20 | | |
| 3,900N | 234 • | 2,49 • | •250 | 2 | 1 -22 | 10 W | |
| 3,300'N + | 235 | 251 | ء252 | 2 | 3 - 24 | 3280 | |
| 2,700'N | 236 30 | 253 • | -254 | 2 | 5 - 2 9 26 | | |
| 2,100 N - | 237 | \$25255 | •256 | 10 /2 | 7 28 | | |
| 1,500 N | 238 | 257 | •258 | 2 | 9 . 30 | s of the | / T |
| 900' N - | 239 | 259 | •260 | 3 | 1 9.32 | 53 | 8 |
| 300' N | 240 • | 261 | •262 | 3 | 3 . 34 | 55 | |
| 3/96 | < 7 T | 300 | S | 329 | | 0 N-S | S S |
| Eng. | 3 | | S | | 3 3 3 3 3 3 3 | O'E W | |
| | 7 | 1,500 | D'S | | | | SCALE |
| | | | 1 | | 010, 2, 010, 010, 010, 010, 010, 010, 01 | 6 5 | inch = |
| 300 | 31 | | 106 | 4 | 2,7 | 90'S | 2,000' |
| 32 | R 28 | 3 E, 3 | Geo.G | 8 5 | RM3.3 | 00's | , |
| | () | B A | | 1 50 600 | | 70' - 125 | |

All SLICK Location Monuments are tied to the NE Corner of Section 32, T 8 S - R 28 E, G & SRM, Graham County, AZ.

All SLICK Claims are 600' X 1,500' except SLICK 51,52 and 90, which are 300' X 1,500'.



Millrock Alaska LLC III West 16th Avenue Bristol Bay Building, 3rd Floor Anchorage, AK 99501

- = Location Monument
- ☐ = Claim Corner/End Center Monument
 ALL MONUMENTS ARE SUBSTANTIAL
 POSTS, 4' ABOVE GROUND.

Attached To And APR AZSTATE
Made A Part Of 28 STATE
SLICK 22 Location Notice
Page 2 Of 2 APR -9

2008-13238

Pase 1 of 2
Requested By: XPLORE, LLC
Wendy John, Graham County Recorder
04-25-2008 09:14 AM Recording Fee \$13.00



ARIZONA NOTICE OF LOCATION (Lode Claim)

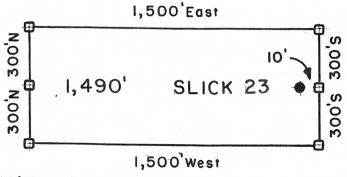
PHOENIX, ARIZONA

(Agent) Minex Exploration

| 4,500'N 3,900'N 3,300'N 2,700'N 2,100'N 1,500'N 300'N | 238 | 251 253 255 257 257 259 261 | 2005 | | 27 · 29 · 31 | -34 | M,OI M,OI S | | T 8 S |
|---|-----|---|----------------------------|-----|--------------|----------------------|-------------|------|-------------|
| 1,500' N 900' N 300' N | 238 | 257 259 261 | •258 •260 •262 \$ | 129 | 2,9 | · 30 · 32 · 34 | 55 | | |
| BLICKI | 17 | 1. | See G | 8 | SF | 32 | 90 S | 19.5 | 2,000' |

All SLICK Location Monuments are tied to the NE Corner of Section 32, T 8 S - R 28 E, G & SRM, Graham County, AZ.

All SLICK Claims are 600' X 1,500' except SLICK 51,52 and 90, which are 300' X 1,500'.



Millrock Alaska LLC III West 16th Avenue Bristol Bay Building, 3rd Floor Anchorage, AK 99501 = Location Monument

= Claim Corner/End Center Monument

ALL MONUMENTS ARE SUBSTANTIAL

POSTS, 4' ABOVE GROUND.

Attached To And 28

AZ STATE

Made A Part of A

SLICK 23 Location Notice

Page 2 Of 2

(Agent)



2008 3239 Page 1 of 2

Pase 1 of 2 Requested By: XPLORE, LLC Wendy John, Graham County Recorder 04-25-2008 09:14 AM Recording Fee \$13.00



ARIZONA NOTICE OF LOCATION (Lode Claim)

B.L.M. AZ STATE OFFICE

2000 APR 28 A 9: 19

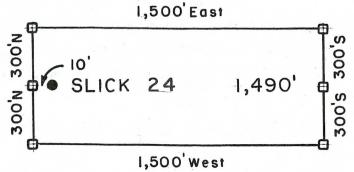
PHOENIX, ARIZONA

| NOTICE IS HEREBY GIVEN THAT MILLROCK ALASKA LLC, whose mailing address is 111 West |
|---|
| 16 th Avenue, Bristol Bay Building, 3 rd Floor, Anchorage, AK 99501, by its undersigned agent, makes this |
| location of the SLICK lode mining claim, in the Unknown Mining District, Graham |
| County, Arizona. |
| The general course of the claim is from East to West, and said claim is located within, |
| ,, NWINE, quarter(s) of Section(s) Z9, Township 8S, Range 28E, |
| GSRB&M, Graham County, Arizona. |
| This claim is 1500 feet in length and 600 feet in width. |
| This Notice of Location is posted on the center line of the claim. |
| The claim runs from the location monument on which this notice is posted 1,490 feet in a E'ly |
| direction to the East end line and feet in a W'ly direction to the West end line. The claim |
| boundaries are marked by six monuments, one at each corner and one at the center of each end line. The |
| location monument on which this notice is posted is situated within Section 29, Township 8S, |
| Range 28E, GSRB&M, Graham County, Arizona, and is approximately 3,300 feet North and |
| Z,990 feet West from the NE corner of Section 32, Township 8S, Range 28E, GSRB&M, Graham |
| County, Arizona. |
| The undersigned claims the ground as depicted on the map which is attached to a copy of this |
| Notice of Location filed in the office of the County Recorder, Graham County, Safford, Arizona. |
| The claim has been monumented in accordance with State and Federal law. Corner and location |
| monuments are substantial posts projecting at least four feet above the ground. |
| Located, dated, and posted on the ground this lay ofFERRUARY_, 2008. |
| |
| Millrock Alaska LLC (Owner) |
| |

| DAILON IN 7 | 1 606 1 | LTU | 16701 | | 11 /210: | × Nat | | |
|-------------|---------|----------|----------|--------------|------------|----------|------------------------|--------|
| 4,500'N | 233 • | 247 • | °248 | 14 | 19 | 20 | | 1 |
| 3,900 N | 234 • | 2,49 | -250 | | C | 325 | 0. w № E | |
| 3,300'N + | 235 • | 251 | -252 | | 23 | 24 | 3280 | |
| 2,700'N | 236 30 | 253 • | -254 | | 25 . 2 | 926 | 29 ≥ ∫ ú | |
| 2,100'N- | 237 | 25255 | •256 | 0 | / | 28 | 00 | |
| 1,500 N + | 238 | 257 | •258 | ===0 | 2,9 . | 30 | S OF THE | |
| 900' N - | 239 | 259 • | •260 | | 31 % | 32 | 53 | 8 |
| 300' N | 240 • | \$ 261 . | •262 | alog V | 33 * | 34 | 55 | |
| 3/96 | 7 (1 | 300 | 8 | 1329. THE | 1000 | | N-S | S |
| 1 Eng | 3 | 900 | S | | / / 30 7 (| 3300 | S. E. W. | |
| | | 1,50 | 0.5 | | 010 | | | SCALE |
| | 31 | | 3 | | W. V. | 2,10 | 6 5 | inch = |
| 00 | - | / . | oee G | | - | 2,70 | | 2,000 |
| 32 | R 28 | 3 E, | G | 8 | SRI | /3,3 | 00'S | -, |
| 1 1 | 11 | 137 | 17 | 1 201 | 15-23-411 | 11 SIGNO | JU. 5) | |

All SLICK Location Monuments are tied to the NE Corner of Section 32, T 8 S - R 28 E, G & SRM, Graham County, AZ.

All SLICK Claims are 600' X 1,500' except SLICK 51,52 and 90, which are 300' X 1,500'.



Millrock Alaska LLC III West 16th Avenue Bristol Bay Building, 3rd Floor Anchorage, AK 99501

- = Location Monument
- ☐ = Claim Corner/End Center Monument
 ALL MONUMENTS ARE SUBSTANTIAL
 POSTS, 4' ABOVE GROUND.

Attached To And Received

Made A Part of AZZATED

SLICK 24 Location Notice

Page 2 Of 2

2008-03240

Pase 1 of 2
Requested By: XPLORE, LLC
Wends John, Graham County Recorder
04-25-2008 09:14 AM Recordins Fee \$13.00



ARIZONA NOTICE OF LOCATION (Lode Claim)

2008 APR 28 A 9:
PHOENIX, ARIZONA

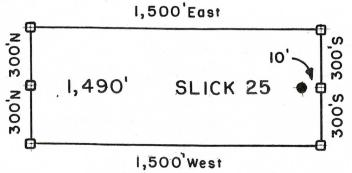
| NOTICE IS HEREBY GIVEN THAT MILLROCK ALASKA LLC, whose mailing address is 111 West |
|---|
| 16 th Avenue, Bristol Bay Building, 3 rd Floor, Anchorage, AK 99501, by its undersigned agent, makes this |
| location of the SLICK lode mining claim, in the Unknown Mining District, Graham |
| County, Arizona. |
| The general course of the claim is from East to West, and said claim is located within |
| ,, Nw \$5w, quarter(s) of Section(s), Township 8S, Range 28E, |
| GSRB&M, Graham County, Arizona. |
| This claim is 1500 feet in length and 600 feet in width. |
| This Notice of Location is posted on the center line of the claim. |
| The claim runs from the location monument on which this notice is posted/ feet in a E'ly |
| direction to the East end line and 1490 feet in a W'ly direction to the West end line. The claim |
| boundaries are marked by six monuments, one at each corner and one at the center of each end line. The |
| location monument on which this notice is posted is situated within Section $\underline{Z9}$, Township 8S, |
| Range 28E, GSRB&M, Graham County, Arizona, and is approximately 2,700 feet North and |
| 3010 feet West from the NE corner of Section 32, Township 8S, Range 28E, GSRB&M, Graham |
| County, Arizona. |
| The undersigned claims the ground as depicted on the map which is attached to a copy of this |
| Notice of Location filed in the office of the County Recorder, Graham County, Safford, Arizona. |
| The claim has been monumented in accordance with State and Federal law. Corner and location |
| monuments are substantial posts projecting at least four feet above the ground. |
| Located, dated, and posted on the ground this BTH day of _FEBRUARY_, 2008. |
| Millrock Alaska LLC (Owner) |
| |

By _____(Agent)

| 3,900 N 3,900 N 3,300 N 2,700 N 2,100 N 1,500 N 900 N | 233 · 234 · 235 · 236 30 · 237 · 239 · 240 · | 249 251 253 253 257 259 | •248 •250 •252 •254 •256 •258 •260 | 8 19 · 20 0 21 · 22 |
|---|--|--|--|---------------------|
| 3796 | // | | \$ 0'5 | C |

All SLICK Location Monuments are tied to the NE Corner of Section 32, T 8 S - R 28 E, G & SRM, Graham County, AZ.

All SLICK Claims are 600' X 1,500' except SLICK 51,52 and 90, which are 300' X 1,500'.



Millrock Alaska LLC III West 16th Avenue Bristol Bay Building, 3rd Floor Anchorage, AK 99501

- = Location Monument
- ## = Claim Corner/End Center Monument

 ALL MONUMENTS ARE SUBSTANTIAL

 POSTS, 4' ABOVE GROUND.

Attached To And STATE OF Made A Part Of SLICK 25 Location Notice Page 2 Of 2



2008 3241
Pase 1 of 2
Requested By: XPLORE, LLC
Wendy John, Graham County Recorder
04-25-2008 09:14 AM Recordins Fee \$13.00



ARIZONA NOTICE OF LOCATION (Lode Claim)

B.L.M. AZ STATE

2008 APR 28 A

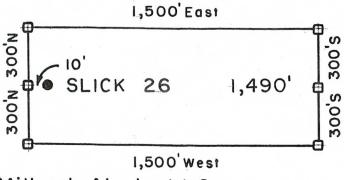
PHOENIX, ARIZ

| NOTICE IS HEREBY GIVEN THAT MILLROCK ALASKA LLC, whose mailing address is 111 West |
|---|
| 16 th Avenue, Bristol Bay Building, 3 rd Floor, Anchorage, AK 99501, by its undersigned agent, makes this |
| location of the SLICK Z S lode mining claim, in the Unknown Mining District, Graham |
| County, Arizona. |
| The general course of the claim is from East to West, and said claim is located within, |
| ,, <u>5\omega_, 5\omega_,</u> quarter(s) of Section(s), Township 8S, Range 28E, |
| GSRB&M, Graham County, Arizona. |
| This claim is 1500 feet in length and 600 feet in width. |
| This Notice of Location is posted on the center line of the claim. |
| The claim runs from the location monument on which this notice is posted $1,490$ feet in a E'ly |
| direction to the East end line and feet in a W'ly direction to the West end line. The claim |
| boundaries are marked by six monuments, one at each corner and one at the center of each end line. The |
| location monument on which this notice is posted is situated within Section 29 , Township 8S, |
| Range 28E, GSRB&M, Graham County, Arizona, and is approximately 2,700 feet North and |
| 2,990 feet West from the NE corner of Section 32, Township 8S, Range 28E, GSRB&M, Graham |
| County, Arizona. |
| The undersigned claims the ground as depicted on the map which is attached to a copy of this |
| Notice of Location filed in the office of the County Recorder, Graham County, Safford, Arizona. |
| The claim has been monumented in accordance with State and Federal law. Corner and location |
| monuments are substantial posts projecting at least four feet above the ground. |
| Located, dated, and posted on the ground this day of _FEBRUARY, 2008. |
| |
| Millrock Alaşka LLC (Owner) |
| |
| By(Agent) |

| 4,500'N 3,900'N 2,700'N 2,100'N 1,500'N 300'N | 1 | 249 251 253 255 257 259 261 300' | 2 20000 | 27 • 28 29 • 30 31 • 32 33 • 34 | 3.01 M OI M O | T 8 S SCALE |
|--|------------|---|---------|--|---|----------------------|
| So Co | 31 R 28 | 900 | S | 7,010 7,010 7,010 7,10 2,70 | 9. E - W | |

All SLICK Location Monuments are tied to the NE Corner of Section 32, T 8 S - R 28 E, G & SRM, Graham County, AZ.

All SLICK Claims are 600' X 1,500' except SLICK 51,52 and 90, which are 300' X 1,500'.



Millrock Alaska LLC
III West 16th Avenue
Bristol Bay Building, 3rd Floor
Anchorage, AK 99501

- = Location Monument
- ## = Claim Corner/End Center Monument

 ALL MONUMENTS ARE SUBSTANTIAL

 POSTS, 4' ABOVE GROUND

Attached To And Made A Part Of SLICK 26 Location Notice Page 2 Of 2





ARIZONA NOTICE OF LOCATION (Lode Claim)

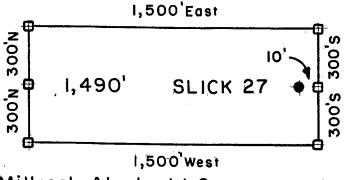
PHOENIX, ARIZ

| NOTICE IS HEREBY GIVEN THAT MILLROCK ALASKA LLC, whose mailing address is 111 West |
|---|
| 16 th Avenue, Bristol Bay Building, 3 rd Floor, Anchorage, AK 99501, by its undersigned agent, makes this |
| location of the SLICK lode mining claim, in the Unknown Mining District, Graham |
| County, Arizona. |
| The general course of the claim is from East to West, and said claim is located within, |
| ,, 5\ldots, quarter(s) of Section(s) _Z9, Township 8S, Range 28E, |
| GSRB&M, Graham County, Arizona. |
| This claim is 1500 feet in length and 600 feet in width. |
| This Notice of Location is posted on the center line of the claim. |
| The claim runs from the location monument on which this notice is posted feet in a E'ly |
| direction to the East end line and 1,490 feet in a W'ly direction to the West end line. The claim |
| boundaries are marked by six monuments, one at each corner and one at the center of each end line. The |
| location monument on which this notice is posted is situated within Section, Township 8S, |
| Range 28E, GSRB&M, Graham County, Arizona, and is approximately Z, 100 feet North and 3010 feet West from the NE corner of Section 32, Township 8S, Range 28E, GSRB&M, Graham |
| County, Arizona. |
| The undersigned claims the ground as depicted on the map which is attached to a copy of this |
| Notice of Location filed in the office of the County Recorder, Graham County, Safford, Arizona. |
| The claim has been monumented in accordance with State and Federal law. Corner and location |
| monuments are substantial posts projecting at least four feet above the ground. |
| Located, dated, and posted on the ground this day ofFEBRUARY, 2008. |
| Millrock Alaska LLC (Owner) |
| By(Agent) |

| אין שטונע | 202 | 270 | ادموا | | 1001 | \ | |
|-----------|-----------------|-------------|--------------|---------------------------------------|----------|-----------------|---------------|
| 4,500'N | 233 • | 247 | •248 | ر الع | eso > | ->- | 1 |
| 3,900 N | 234 • | 2 49 | •250 | 21 . | ·22 | 10 W | |
| 3,300'N | 235 | 251 | . 252 | 23 | -24 | 3280 | |
| 2,700'N | 236 30 | 253 • | -254 | 25 | 2 9 26 | 29 ≥ jú | 1 |
| 2,100 N- | 237 | 25255 | •256 | 27. | 28 | 00 | |
| 1,500 N | 238 | /257 | -258 | 2,9 | 30 | 8 0 1 | T |
| 900' N | 239 | 259 • | •260 | 31 | • 32 | √ 53 (a) | 11 |
| 300' N | 240 • | 261. | •262 | 33 | • 34 | 5000 | 8 |
| 3796 | 77 | 300' | 8 | 329. | 4 | 2 N-5 | S |
| T THE | 3 | 325/0 | S | | 3300 | E W | \mathcal{H} |
| P | | 1,500 | ts 3 | | 6 | | SCALE |
| | \(\frac{1}{2}\) | | 12 | \ \ \ \ \ \ \ \ \ \ \ \ \ \ \ \ \ \ \ | 2,10 | 8 8 | inch = |
| 00 | 5 31 | | | | 32 | €2:2: | 2,000' |
| 3 | R 28 | | 66 | 8 SR | M3:30 | | · |
| 3 3 3 | 28 | | | | 公益的 | 5 | , 1 |
| BLICK I | 3-34 0 | + al la | do Cla | ima laa | atad Cal | | 19 2009 |

All SLICK Location Monuments are tied to the NE Corner of Section 32, T 8 S - R 28 E, G & SRM, Graham County, AZ.

All SLICK Claims are 600' X 1,500' except SLICK 51,52 and 90, which are 300' X 1,500'.



Millrock Alaska LLC III West 16th Avenue Bristol Bay Building, 3rd Floor Anchorage, AK 99501

- = Location Monument
- ## = Claim Corner/End Center Monument

 ALL MONUMENTS ARE SUBSTANTIAL

 POSTS, 4' ABOVE GROUND.

Attached To And 28

Apr 28

Apr 28

Made A Part Off

SLICK 27 Location Notice

Page 2 Of 2

1995 | 1995 | 1995 | 1995 | 1995 | 1995 | 1995 | 1995 | 1995 | 1995 | 1995 | 1995 | 1995 | 1995 | 1995 | 1995 | 1995 | 1995 | 1995 | 1995 | 1995 | 1995 | 1995 | 1995 | 1995 | 1995 | 1995 | 1995 | 1995 | 1995 | 1995 | 1995 | 1995 | 1995 | 1995 | 1995 | 1995 | 1995 | 1995 | 1995 | 1995 | 1995 | 1995 | 1995 | 1995 | 1995 | 1995 | 1995 | 1995 | 1995 | 1995 | 1995 | 1995 | 1995 | 1995 | 1995 | 1995 | 1995 | 1995 | 1995 | 1995 | 1995 | 1995 | 1995 | 1995 | 1995 | 1995 | 1995 | 1995 | 1995 | 1995 | 1995 | 1995 | 1995 | 1995 | 1995 | 1995 | 1995 | 1995 | 1995 | 1995 | 1995 | 1995 | 1995 | 1995 | 1995 | 1995 | 1995 | 1995 | 1995 | 1995 | 1995 | 1995 | 1995 | 1995 | 1995 | 1995 | 1995 | 1995 | 1995 | 1995 | 1995 | 1995 | 1995 | 1995 | 1995 | 1995 | 1995 | 1995 | 1995 | 1995 | 1995 | 1995 | 1995 | 1995 | 1995 | 1995 | 1995 | 1995 | 1995 | 1995 | 1995 | 1995 | 1995 | 1995 | 1995 | 1995 | 1995 | 1995 | 1995 | 1995 | 1995 | 1995 | 1995 | 1995 | 1995 | 1995 | 1995 | 1995 | 1995 | 1995 | 1995 | 1995 | 1995 | 1995 | 1995 | 1995 | 1995 | 1995 | 1995 | 1995 | 1995 | 1995 | 1995 | 1995 | 1995 | 1995 | 1995 | 1995 | 1995 | 1995 | 1995 | 1995 | 1995 | 1995 | 1995 | 1995 | 1995 | 1995 | 1995 | 1995 | 1995 | 1995 | 1995 | 1995 | 1995 | 1995 | 1995 | 1995 | 1995 | 1995 | 1995 | 1995 | 1995 | 1995 | 1995 | 1995 | 1995 | 1995 | 1995 | 1995 | 1995 | 1995 | 1995 | 1995 | 1995 | 1995 | 1995 | 1995 | 1995 | 1995 | 1995 | 1995 | 1995 | 1995 | 1995 | 1995 | 1995 | 1995 | 1995 | 1995 | 1995 | 1995 | 1995 | 1995 | 1995 | 1995 | 1995 | 1995 | 1995 | 1995 | 1995 | 1995 | 1995 | 1995 | 1995 | 1995 | 1995 | 1995 | 1995 | 1995 | 1995 | 1995 | 1995 | 1995 | 1995 | 1995 | 1995 | 1995 | 1995 | 1995 | 1995 | 1995 | 1995 | 1995 | 1995 | 1995 | 1995 | 1995 | 1995 | 1995 | 1995 | 1995 | 1995 | 1995 | 1995 | 1995 | 1995 | 1995 | 1995 | 1995 | 1995 | 1995 | 1995 | 1995 | 1995 | 1995 | 1995 | 1995 | 1995 | 1995 | 1995 | 1995 | 1995 | 1995 | 1995 | 1995 | 1995 | 1995 | 1995 | 1995 | 1995 | 1995 | 1995 | 1995 | 1995 | 1995 | 1995 | 1995 | 1995 | 1995 | 1995

RECORDER

2008-03243 Pase 1 of 2 Requested By: XPLORE, LLC Wendy John, Graham County Recorder 04-25-2008 09:14 AM Recording Fee \$13.00

ARIZONA NOTICE OF LOCATION (Lode Claim)

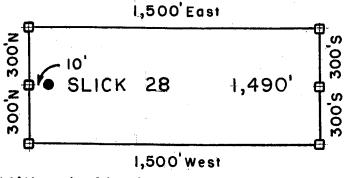
0

| NOTICE IS HEREBY GIVEN THAT MILLROCK ALASKA LLC, whose mailing address is 111 West |
|---|
| 16 th Avenue, Bristol Bay Building, 3 rd Floor, Anchorage, AK 99501, by its undersigned agent, makes this |
| location of the SLICK Z 8 lode mining claim, in the Unknown Mining District, Graham |
| County, Arizona. |
| The general course of the claim is from East to West, and said claim is located within, |
| , <u>Sw45E</u> , quarter(s) of Section(s) <u>Z9</u> , Township 8S, Range 28E, |
| GSRB&M, Graham County, Arizona. |
| This claim is 1500 feet in length and 600 feet in width. |
| This Notice of Location is posted on the center line of the claim. |
| The claim runs from the location monument on which this notice is posted $1,490$ feet in a E'ly |
| direction to the East end line and feet in a W'ly direction to the West end line. The claim |
| boundaries are marked by six monuments, one at each corner and one at the center of each end line. The |
| location monument on which this notice is posted is situated within Section 29, Township 8S, |
| Range 28E, GSRB&M, Graham County, Arizona, and is approximately 2/00 feet North and |
| Z990 feet West from the NE corner of Section 32, Township 8S, Range 28E, GSRB&M, Graham |
| County, Arizona. |
| The undersigned claims the ground as depicted on the map which is attached to a copy of this |
| Notice of Location filed in the office of the County Recorder, Graham County, Safford, Arizona. |
| The claim has been monumented in accordance with State and Federal law. Corner and location |
| monuments are substantial posts projecting at least four feet above the ground. |
| Located, dated, and posted on the ground this $\frac{18^{TH}}{100000000000000000000000000000000000$ |
| |
| Millrock Alaska LLC (Owner) |
| |
| By(Agent) |
| Minex Exploration |

| | Inlair /W/ | 11 | באטן | 470 | CUC 1 | 7 W W W 1 |
|---------------------|---|----------------------------|--|--|-------------------------------|-------------------------------|
| | | 19 | •248 | 247 | 233 • | 4,500'N |
| | (FE | 21 | •250 | 2,49 | 234 • | 3,900 N |
| 4 10 200 | | 23 | -252 | 25[| 235 . | 3,300'N |
| 26 Do ≥ jui | 5 -2 9 26 | 25 | •254 | 253 | 236 30 | 2,700'N |
| | 177 | 27 | •256 | 25255 | 237 | 2,100 N |
| T I | 9 . 30 | 2.9 | .258 | 257 | 238 | 1,500 N |
| 53 (8) | | 31 |)) ·(C | 2 /2/ | S39 | 900' N |
| 4 1 55 50 | 34 | 33 | •262 | | 240 • | |
| | | | 8 | 7 325/0 | | |
| | | | S | | | |
| 7 2000 57625 5735 \ | | | 15 | 1,50 | 200 | |
| 2 000' | > 32→ * | - | * The state of the | | 31 | |
| | ~ ~ (N | e ci | 6 | | D 2 | 3 |
| | | | 60 | | | 32 |
| 26 0 5 0 T S S S | 5 · 2 9 26 7 · 28 9 · 30 • 32 3 · 34 M 010 6 2 10 2 7 | 25 27 29 31 33 | •254 •256 •258 •260 •262 | 253 257 257 259 261 300 1,50 | 236 30 237 238 239 • | 2,700'N 2,100'N 1,500'N |

All SLICK Location Monuments are tied to the NE Corner of Section 32, T 8 S - R 28 E, G & SRM, Graham County, AZ.

All SLICK Claims are 600' X 1,500' except SLICK 51,52 and 90, which are 300' X 1,500'.



Millrock Alaska LLC
III West 16th Avenue
Bristol Bay Building, 3rd Floor
Anchorage, AK 99501

• = Location Monument

Claim Corner/End Center Monument

ALL MONUMENTS ARE SUBSTANTIAL

POSTS, 4' ABOVE PRODD.

Attached To And Description Notice Page 2 Of 2

2008-13244

Pase 1 of 2 Requested By: XPLORE, LLC Wendy John, Graham County Recorder 04-25-2008 09:14 AM Recording Fee \$13.00



ARIZONA NOTICE OF LOCATION (Lode Claim)

PHOENIX, AR

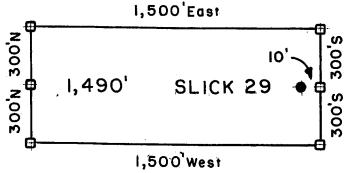
| NOTICE IS HEREBY GIVEN THAT MILLROCK ALASKA LLC, whose mailing address is 111 West |
|---|
| 16 th Avenue, Bristol Bay Building, 3 rd Floor, Anchorage, AK 99501, by its undersigned agent, makes this |
| location of the SLICK Iode mining claim, in the Unknown Mining District, Graham |
| County, Arizona. |
| The general course of the claim is from East to West, and said claim is located within |
| ,, 5ພ, quarter(s) of Section(s), Township 8S, Range 28E, |
| GSRB&M, Graham County, Arizona. |
| This claim is 1500 feet in length and 600 feet in width. |
| This Notice of Location is posted on the center line of the claim. |
| The claim runs from the location monument on which this notice is posted/O feet in a E'ly |
| direction to the East end line and 1490 feet in a W'ly direction to the West end line. The claim |
| boundaries are marked by six monuments, one at each corner and one at the center of each end line. The |
| location monument on which this notice is posted is situated within Section 29 , Township 8S, |
| Range 28E, GSRB&M, Graham County, Arizona, and is approximately <u>1,500</u> feet North and |
| 3,010 feet West from the NE corner of Section 32, Township 8S, Range 28E, GSRB&M, Graham |
| County, Arizona. |
| The undersigned claims the ground as depicted on the map which is attached to a copy of this |
| Notice of Location filed in the office of the County Recorder, Graham County, Safford, Arizona. |
| The claim has been monumented in accordance with State and Federal law. Corner and location |
| monuments are substantial posts projecting at least four feet above the ground. |
| Located, dated, and posted on the ground this |

Millrock Alaska LLC (Owner)

(Agent)

| או שנטונע: | &UE " | C70 | בחטן | THE PROPERTY NAMED IN COLUMN TO THE PARTY OF |
|------------|-------------|----------------|--------------|--|
| 4,500'N- | 233 • | 247 • | • 248 | 19 20 |
| 3,900 N | 234 • | 2,49 | •250 | 21 •• 22 |
| 3,300'n | 235 | 251 • | .252 | 23,024 |
| 2,700'N | 236 30 | 253 • | •254 | 25.2926 29 ≥ ú |
| 2,100 N | 237 | 2 | •256 | 27.28 |
| 1,500'N + | 238 | 257 | •258 | 29·30 5 1 T |
| 900' N | 239 | 259 • | •260 | 31 , 32 5 53 8 |
| 300' N | 240 • | 7 861.• | •262 | 10 C 33 4 34 10 C 55 10 |
| 3/96 | | 300' | 8 | ON-S |
| 1 Eng | * | 325/00 | S | 3 3300 O E : W |
| | 9 | 1,500 | (5) | SCALE SCALE |
| | 31 | | | 732,100 5 1 inch = |
| 00 | | 9.0 | 6 G | 2,700 \$ 2,000' |
| 32, | R 28 | B E, | 66 | 8 SRM3,300's — |
| | | 11 .71 | 1/ / | トントートングランス(Canada Para Para Para Para Para Para Para P |

All SLICK Location Monuments are tied to the NE Corner of Section 32, T8S-R28E, G&SRM, Graham County, AZ. All SLICK Claims are 600' X 1,500' except SLICK 51,52 and 90, which are 300' X 1,500'.



Millrock Alaska LLC
III West 16th Avenue
Bristol Bay Building, 3rd Floor
Anchorage, AK 99501

= Location Monument

Claim Corner/End Center Monument

ALL MONUMENTS ARE SUBSTANTIAL

POSTS, 4' ABOVE_GROUND [

Attached To And STATE OF STATE

2008 J3245
Pase 1 of 2
Requested By: XPLORE, LLC
Wendy John, Graham County Recorder
04-25-2008 09:14 AM Recording Fee \$13.00



ARIZONA NOTICE OF LOCATION (Lode Claim)

B.L.M. AZ STATE OFFICE

2008 APR 28 A 9: 19

PHOENIX, ARIZONA

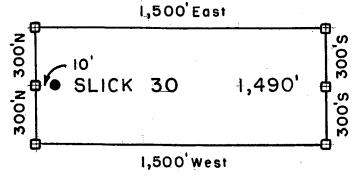
| NOTICE IS HEREBY GIVEN THAT MILLROCK ALASKA LLC, whose mailing address is 111 West |
|---|
| 16 th Avenue, Bristol Bay Building, 3 rd Floor, Anchorage, AK 99501, by its undersigned agent, makes this |
| location of the SLICKlode mining claim, in the Unknown Mining District, Graham |
| County, Arizona. |
| The general course of the claim is from East to West, and said claim is located within |
| , <u>Sw45F</u> , quarter(s) of Section(s) <u>Z9</u> , Township 8S, Range 28E |
| GSRB&M, Graham County, Arizona. |
| This claim is 1500 feet in length and 600 feet in width. |
| This Notice of Location is posted on the center line of the claim. |
| The claim runs from the location monument on which this notice is posted $\frac{1490}{1100}$ feet in a E'i |
| direction to the East end line and feet in a W'ly direction to the West end line. The claim |
| boundaries are marked by six monuments, one at each corner and one at the center of each end line. The |
| location monument on which this notice is posted is situated within Section 29_, Township 8S, |
| Range 28E, GSRB&M, Graham County, Arizona, and is approximately // 500 feet North and |
| Z,990 feet West from the NE corner of Section 32, Township 8S, Range 28E, GSRB&M, Graham |
| County, Arizona. |
| The undersigned claims the ground as depicted on the map which is attached to a copy of this |
| Notice of Location filed in the office of the County Recorder, Graham County, Safford, Arizona. |
| The claim has been monumented in accordance with State and Federal law. Corner and location |
| monuments are substantial posts projecting at least four feet above the ground. |
| Located, dated, and posted on the ground this day ofFEBRUARY, 2008. |
| Millrock Alaska LLC (Owner) |

By _____(Agent)

| 7, 500 N 233 · 247 · 248 |
|--------------------------|
|--------------------------|

All SLICK Location Monuments are tied to the NE Corner of Section 32, T 8 S - R 28 E, G & SRM, Graham County, AZ.

All SLICK Claims are 600' X 1,500' except SLICK 51,52 and 90, which are 300' X 1,500'.



Millrock Alaska LLC
III West 16th Avenue
Bristol Bay Building, 3rd Floor
Anchorage, AK 99501

- = Location Monument
- # = Claim Corner/End Center Monument
 ALL MONUMENTS ARE SUBSTANTIAL
 POSTS, 4' ABOVE GRQUND.

Attached To And STATED

Made A Part Of OF OF Notice

Page 2 Of 2

2008- 13246
Pase 1 of 2
Requested By: XPLORE, LLC
Wendy John, Graham County Recorder
04-25-2008 09:14 AM Recording Fee \$13.00



ARIZONA NOTICE OF LOCATION (Lode Claim)

B.L.M. AZ STATE OFFICE 2000 APR 28 A 9: 2 PHOENIX, ARIZONA

| NOTICE IS HEREBY GIVEN THAT MILLROCK ALASKA LLC, whose mailing address is 111 West |
|---|
| 16 th Avenue, Bristol Bay Building, 3 rd Floor, Anchorage, AK 99501, by its undersigned agent, makes this |
| location of the SLICK lode mining claim, in the Unknown Mining District, Graham |
| County, Arizona. |
| The general course of the claim is from East to West, and said claim is located within |
| ,,,, quarter(s) of Section(s), Township 8S, Range 28E |
| GSRB&M, Graham County, Arizona. |
| This claim is 1500 feet in length and 600 feet in width. |
| This Notice of Location is posted on the center line of the claim. |
| The claim runs from the location monument on which this notice is posted feet in a E'l |
| direction to the East end line and 1,490 feet in a W'ly direction to the West end line. The claim |
| boundaries are marked by six monuments, one at each corner and one at the center of each end line. The |
| location monument on which this notice is posted is situated within Section 29, Township 8S, |
| Range 28E, GSRB&M, Graham County, Arizona, and is approximately 900 feet North and |
| 3010 feet West from the NE corner of Section 32, Township 8S, Range 28E, GSRB&M, Graham |
| County, Arizona. |
| The undersigned claims the ground as depicted on the map which is attached to a copy of this |
| Notice of Location filed in the office of the County Recorder, Graham County, Safford, Arizona. |
| The claim has been monumented in accordance with State and Federal law. Corner and location |
| monuments are substantial posts projecting at least four feet above the ground. |
| Located, dated, and posted on the ground this BTH day of _FEBRUARY_, 2008. |
| Millrock Alaska LLC (Owner) |

N // -

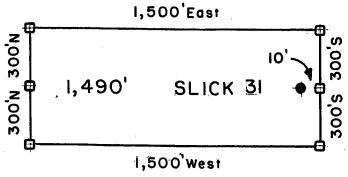
Minex Exploration

(Agent)

| 2,100 N | 202 | 270 | 1 270 | 7 1000 | 111 | |
|----------|---|------------|--------------|---|------------|----------|
| 4,500'N | 233 • | 247 | • 248 | الم يا الم | | 1 |
| 3,900 N | 234 • | 249 | • 250 | 21 • 22 | 0 E W | |
| 3,300 N | 235 | 251 | .252 | 23 , 24 | | 1 |
| 2,700'N | 236 30 | 253 | • 254 | 25.2926 | | |
| 2,100'N- | 237 | E25255 | •256 | | | |
| 1,500 N | 238 | 257 | • 258 | 29 . 30 | The g | |
| 900' N | 239 | 259 | ••260°; | 31 , 32 | 53 | 8 |
| 300' N | 240 • | 261 | • 262 | 33 4 34 | 755 | 1.1 |
| 3/96 | | 300 | · S | | O N 25 | |
| L'US | 3 - 1 - 1 - 1 - 1 - 1 - 1 - 1 - 1 - 1 - | 325/00 | | 5 3 3 3 3 3 3 3 3 3 3 3 3 3 3 3 3 3 3 3 | O E W | 1 |
| PS C | | 1,50 | Q'S | | | SCALE |
| And I | | | | \$,010 \$,010 \$,010 | ,IQØ 5 | inch = |
| 200 | 31 | | 3 3 | () - / 32- | 2 | 2,000 |
| 5 | .R / 28 | R F | | | 300 S | • |
| 32 | 28 | | | | 5 - 1020-5 | , [|
| CLICK I | 7 71 - | 4 -1 1 - | | | - 1 | 10 0000 |

All SLICK Location Monuments are tied to the NE Corner of Section 32, T 8 S - R 28 E, G & SRM, Graham County, AZ.

All SLICK Claims are 600' X 1,500' except SLICK 51,52 and 90, which are 300' X 1,500'.



Millrock Alaska LLC
III West 16th Avenue
Bristol Bay Building, 3rd Floor
Anchorage, AK 99501

- = Location Monument
- □ = Claim Corner/End Center Monument
 ALL MONUMENTS ARE SUBSTANTIAL
 POSTS, 4' ABOVE GROUND.

Attached To And APR 28 NAZ SINAPPICE Page 2 Of 2

(Agent)



2008 3247
Fase 1 or 2
Requested By: XPLORE, LLC
Wendy John, Graham County Recorder
04-25-2008 09:14 AM Recording Fee \$13.00



ARIZONA NOTICE OF LOCATION (Lode Claim)

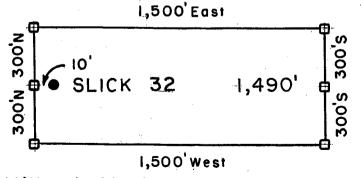
PHOENIX, ARIZONA ب

| NOTICE IS HEREBY GIVEN THAT MILLROCK ALASKA LLC, whose mailing address is 111 West |
|---|
| 16 th Avenue, Bristol Bay Building, 3 rd Floor, Anchorage, AK 99501, by its undersigned agent, makes this |
| location of the SLICK <u>3Z</u> lode mining claim, in the Unknown Mining District, Graham |
| County, Arizona. |
| The general course of the claim is from East to West, and said claim is located within |
| , <u>Sw45E</u> , quarter(s) of Section(s) <u>Z9</u> , Township 8S, Range 28E |
| GSRB&M, Graham County, Arizona. |
| This claim is 1500 feet in length and 600 feet in width. |
| This Notice of Location is posted on the center line of the claim. |
| The claim runs from the location monument on which this notice is posted 1490 feet in a E'l |
| direction to the East end line and feet in a W'ly direction to the West end line. The claim |
| boundaries are marked by six monuments, one at each corner and one at the center of each end line. The |
| location monument on which this notice is posted is situated within Section 29 , Township 8S, |
| Range 28E, GSRB&M, Graham County, Arizona, and is approximately 900 feet North and |
| Z 990 feet West from the NE corner of Section 32, Township 8S, Range 28E, GSRB&M, Graham |
| County, Arizona. |
| The undersigned claims the ground as depicted on the map which is attached to a copy of this |
| Notice of Location filed in the office of the County Recorder, Graham County, Safford, Arizona. |
| The claim has been monumented in accordance with State and Federal law. Corner and location |
| monuments are substantial posts projecting at least four feet above the ground. |
| Located, dated, and posted on the ground this 8 TH day of <u>FEBRUARY</u> , 2008. |
| Millrock Alaska LLC (Owner) |
| Millrock Alaska LLC (Owner) |

| Solo | LE ch= |
|------|-----------|
|------|-----------|

All SLICK Location Monuments are tied to the NE Corner of Section 32, T 8 S - R 28 E, G & SRM, Graham County, AZ.

All SLICK Claims are 600' X 1,500' except SLICK 51,52 and 90, which are 300' X 1,500'.



Millrock Alaska LLC
III West 16th Avenue
Bristol Bay Building, 3rd Floor
Anchorage, AK 99501

= Location Monument

⊕= Claim Corner/End Center Monument

ALL MONUMENTS ARE SUBSTANTIAL

POSTS, 4' ABOVE GROUND

Attached To And 28 ATTACE WELL
Made A Part of A Notice
Page 2 Of 2

2008-13248 Page 1 of 2 Requested By: XPLORE, LLC Wendy John, Graham County Recorder 04-25-2008 09:14 AM Recording Fee \$13.00



ARIZONA NOTICE OF LOCATION (Lode Claim)

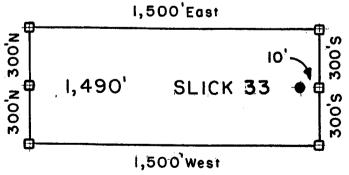
D <u>.</u> N

| NOTICE IS HEREBY GIVEN THAT MILLROCK ALASKA LLC, whose mailing address is 111 West |
|---|
| 16 th Avenue, Bristol Bay Building, 3 rd Floor, Anchorage, AK 99501, by its undersigned agent, makes this |
| location of the SLICK 33 lode mining claim, in the Unknown Mining District, Graham |
| County, Arizona. |
| The general course of the claim is from East to West, and said claim is located within |
| ,, <u>5</u> , quarter(s) of Section(s) <u>Z9</u> , Township 8S, Range 28E |
| GSRB&M, Graham County, Arizona. |
| This claim is 1500 feet in length and 600 feet in width. |
| This Notice of Location is posted on the center line of the claim. |
| The claim runs from the location monument on which this notice is posted feet in a E'l |
| direction to the East end line and $1,490$ feet in a W'ly direction to the West end line. The claim |
| boundaries are marked by six monuments, one at each corner and one at the center of each end line. The |
| location monument on which this notice is posted is situated within Section, Township 8S, |
| Range 28E, GSRB&M, Graham County, Arizona, and is approximately 300 feet North and |
| 3010 feet West from the NE corner of Section 32, Township 8S, Range 28E, GSRB&M, Graham |
| County, Arizona. |
| The undersigned claims the ground as depicted on the map which is attached to a copy of this |
| Notice of Location filed in the office of the County Recorder, Graham County, Safford, Arizona. |
| The claim has been monumented in accordance with State and Federal law. Corner and location |
| monuments are substantial posts projecting at least four feet above the ground. |
| Located, dated, and posted on the ground this 8 day of FEBRUARY, 2008. |
| Millrock Alaşka LLÇ (Owner) |
| Willioux Alaska ELG (Owner) |
| By (Agent) |

| ا ۱۷ ماریا | د باد | درπن | إداعا | St 1. 1. 1. 1. 1. 1. 1. 1. 1. 1. 1. 1. 1. | |
|--------------------|---------------------------------------|----------|--------|---|-----|
| 4,500'N | 233 | 247 • | •248 | 3 4 19 (20) | , |
| 3,900 1 | 234 • | 249 • | •250 | 0 O B B B B B B B B B B B B B B B B B B | • _ |
| 3,300'N + | 235 | 251 • | .252 | | |
| 2,700'N | 236 30 | | -254 | | |
| 2,100 N | 237 | S25255 • | •256 | 27.28 | |
| 1,500 N | 238 | 257 | •258 | 3 29·30 S | |
| 900' N | S39 | 259 • | •260 | 53 53 8 | |
| 300' N | 240 • | 261. | •262 | 2 33 4 34 | |
| 3,796 | \ \ \ \ \ \ \ \ \ \ \ \ \ \ \ \ \ \ \ | 300' | 8 | S S | |
| 3 802 | | | S | 3 3300 9 E × W | |
| | | 1,500 |)'s | SCALE | |
| | | | 1 | 2,100 6 1 inch= | = |
| 00 | 31 | 3 E. | 066 | 2,700 5 2,000 | • |
| 322 | R 28 | 3 E, & | G G | 3-8 SRM 3:300°s — | |
| י וכאן. י ויי י | | | , | | |

All SLICK Location Monuments are tied to the NE Corner of Section 32, T 8 S - R 28 E, G & SRM, Graham County, AZ.

All SLICK Claims are 600' X 1,500' except SLICK 51,52 and 90, which are 300' X 1,500'.



Millrock Alaska LLC
III West 16th Avenue
Bristol Bay Building, 3rd Floor
Anchorage, AK 99501

- = Location Monument
- ## = Claim Corner/End Center Monument

 ALL MONUMENTS ARE SUBSTANTIAL

 POSTS, 4' ABOVE GROUND.

Attached To And RECEIVE LAND AZ STATE NOTICE Page 2 Of 2 No. 22 N



2008 3249
Pase 1 of 2
Requested By: XPLORE, LLC
Wendy John, Graham County Recorder
04-25-2008 09:14 AM Recording Fee \$13.00



ARIZONA NOTICE OF LOCATION (Lode Claim)

PHOENIX, ARIZON

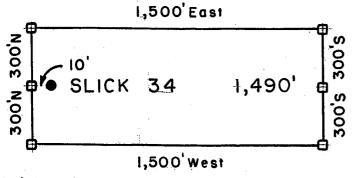
| NOTICE IS HEREBY GIVEN THAT MILLROCK ALASKA LLC, whose mailing address is 111 West |
|---|
| 16 th Avenue, Bristol Bay Building, 3 rd Floor, Anchorage, AK 99501, by its undersigned agent, makes this |
| location of the SLICK 34 lode mining claim, in the Unknown Mining District, Graham |
| County, Arizona. |
| The general course of the claim is from East to West, and said claim is located within |
| ,, <u>5\omega\delta\delta E</u> , quarter(s) of Section(s) <u>Z 9</u> , Township 8S, Range 28E, |
| GSRB&M, Graham County, Arizona. |
| This claim is 1500 feet in length and 600 feet in width. |
| This Notice of Location is posted on the center line of the claim. |
| The claim runs from the location monument on which this notice is posted $1,490$ feet in a E'ly |
| direction to the East end line and /O feet in a W'ly direction to the West end line. The claim |
| boundaries are marked by six monuments, one at each corner and one at the center of each end line. The |
| location monument on which this notice is posted is situated within Section 29_, Township 8S, |
| Range 28E, GSRB&M, Graham County, Arizona, and is approximately 300 feet North and |
| Z 990 feet West from the NE corner of Section 32, Township 8S, Range 28E, GSRB&M, Graham |
| County, Arizona. |
| The undersigned claims the ground as depicted on the map which is attached to a copy of this |
| Notice of Location filed in the office of the County Recorder, Graham County, Safford, Arizona. |
| The claim has been monumented in accordance with State and Federal law. Corner and location |
| monuments are substantial posts projecting at least four feet above the ground. |
| Located, dated, and posted on the ground this day of _FEBRUARY, 2008. |
| Millrock Alaska LLC (Owner) |

(Agent)

| 3,900'N 3,900'N 3,300'N 2,700'N | 233 · 234 · 235 · 236 30 | 249 • 251 • | 248 IS 250 2 252 2 254 2 | 3 • 2 4 S S S S S S S S S S S S S S S S S S | |
|--|-----------------------------------|-------------------------|-----------------------------------|--|-----------------------|
| 2,100 N 500 N 900 N 309 N | 237 238 239 240 | 257 • 259 • 261 • | 258 2 260 3 262 3 | 7 • 28 | 8 S |
| The same of the sa | 31 R 28 | 1,500 | | 0 N S 0 E W 0 O E W 0 O O O O O O O O O O O O O O O O O O O | SCALE inch = 2,000' |

All SLICK Location Monuments are tied to the NE Corner of Section 32, T 8 S - R 28 E, G & SRM, Graham County, AZ.

All SLICK Claims are 600' X 1,500' except SLICK 51,52 and 90, which are 300' X 1,500'.



Millrock Alaska LLC III West 16th Avenue Bristol Bay Building, 3rd Floor Anchorage, AK 99501 = Location Monument

= Claim Corner/End Center Monument

ALL MONUMENTS ARE SUBSTANTIAL

POSTS, 4' ABOVE GROUND.

Attached To And RECEIVED

Made A Part AND AND SLICK 34 Lecation Notice

Page 2 Of 2



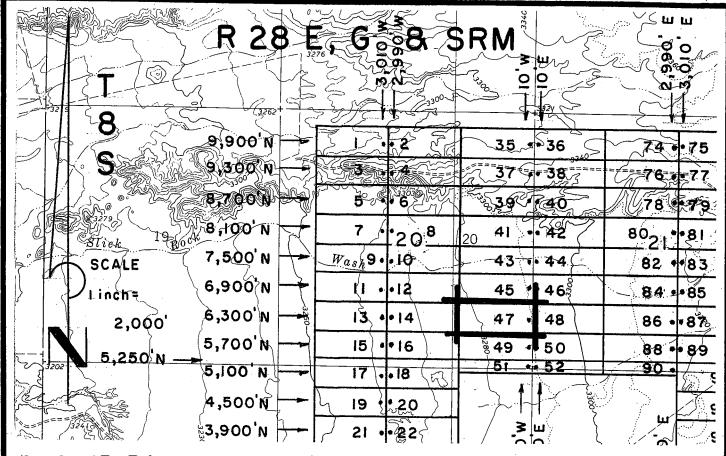
Pase 1 of 2
Pase 1 of 2
Requested By: XPLORE, LLC
Wendy John, Graham County Recorder
04-25-2008 09:14 AM Recording Fee \$13.00



ARIZONA NOTICE OF LOCATION (Lode Claim)

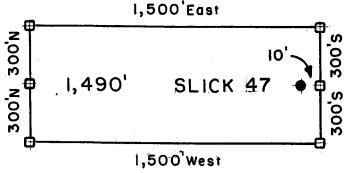
2000 APR 28 A 9: 2
PHOENIX, ARIZONA

| NOTICE IS HEREBY GIVEN THAT MILLROCK ALASKA LLC, whose mailing address is 111 West |
|---|
| 16 th Avenue, Bristol Bay Building, 3 rd Floor, Anchorage, AK 99501, by its undersigned agent, makes this |
| location of the SLICK 47 lode mining claim, in the Unknown Mining District, Graham |
| County, Arizona. |
| The general course of the claim is from East to West, and said claim is located within |
| ,, <u>5 E</u> , quarter(s) of Section(s) <u>Z</u> , Township 8S, Range 28E, |
| GSRB&M, Graham County, Arizona. |
| This claim is 1500 feet in length and 600 feet in width. |
| This Notice of Location is posted on the center line of the claim. |
| The claim runs from the location monument on which this notice is posted/O feet in a E'ly |
| direction to the East end line and 1490 feet in a W'ly direction to the West end line. The claim |
| boundaries are marked by six monuments, one at each corner and one at the center of each end line. The |
| location monument on which this notice is posted is situated within Section, Township 8S, |
| Range 28E, GSRB&M, Graham County, Arizona, and is approximately <u>6,300</u> feet North and |
| feet West from the NE corner of Section 32, Township 8S, Range 28E, GSRB&M, Graham |
| County, Arizona. |
| The undersigned claims the ground as depicted on the map which is attached to a copy of this |
| Notice of Location filed in the office of the County Recorder, Graham County, Safford, Arizona. |
| The claim has been monumented in accordance with State and Federal law. Corner and location |
| monuments are substantial posts projecting at least four feet above the ground. |
| Located, dated, and posted on the ground thisITH day of FEBRUARY, 2008. |
| Millrock Alaska LLÇ (Owner) |
| By(Agent) |
| Minex Exploration |



All SLICK Location Monuments are tied to the NE Corner of Section 32, T 8 S - R 28 E, G & SRM, Graham County, AZ.

All SLICK Claims are 600' X 1,500' except SLICK 51,52 and 90, which are 300' X 1,500'.



Millrock Alaska LLC
III West 16th Avenue
Bristol Bay Building, 3rd Floor
Anchorage, AK 99501

• = Location Monument

⊕ = Claim Corner/End Center Monument

ALL MONUMENTS ARE SUBSTANTIAL

POSTS, 4' ABOVE GROUND.



Page 1 of 2
Requested By: XPLORE, LLC
Wendy John, Graham County Recorder
04-25-2008 09:14 AM Recording Fee \$13.00



ARIZONA NOTICE OF LOCATION (Lode Claim)

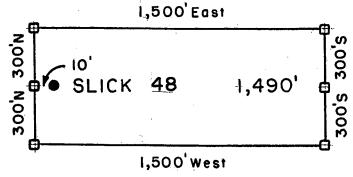
RECEIVED
REC

| NOTICE IS HEREBY GIVEN THAT MILLROCK ALASKA LLC, whose mailing address is 111 West |
|---|
| 16 th Avenue, Bristol Bay Building, 3 rd Floor, Anchorage, AK 99501, by its undersigned agent, makes this |
| location of the SLICK 48 lode mining claim, in the Unknown Mining District, Graham |
| County, Arizona. |
| The general course of the claim is from East to West, and said claim is located within |
| ,,,, quarter(s) of Section(s), Township 8S, Range 28E |
| GSRB&M, Graham County, Arizona. |
| This claim is 1500 feet in length and 600 feet in width. |
| This Notice of Location is posted on the center line of the claim. |
| The claim runs from the location monument on which this notice is posted 1490 feet in a E'l |
| direction to the East end line and feet in a W'ly direction to the West end line. The claim |
| boundaries are marked by six monuments, one at each corner and one at the center of each end line. The |
| location monument on which this notice is posted is situated within Section Z /, Township 8S, |
| Range 28E, GSRB&M, Graham County, Arizona, and is approximately <u> </u> |
| feet East from the NE corner of Section 32, Township 8S, Range 28E, GSRB&M, Graham |
| County, Arizona. |
| The undersigned claims the ground as depicted on the map which is attached to a copy of this |
| Notice of Location filed in the office of the County Recorder, Graham County, Safford, Arizona. |
| The claim has been monumented in accordance with State and Federal law. Corner and location |
| monuments are substantial posts projecting at least four feet above the ground. |
| Located, dated, and posted on the ground this17 TH day of _FEBRUARY, 2008. |
| Millrock Alaska LLC (Owner) |
| By (Agent) |

| 8 9,906'N 35 36 74 75 9,300'N 7 208 20 41 42 802 81 SCALE 7,500'N 7 208 20 41 42 82 483 1 inch = 6,900'N 13 4.14 47 48 86 84 85 2,000' 6,300'N 15 4.16 849 50 88 88 89 5,250'N 5,100'N 17 .18 51 4.52 90 4 | T | R 28 E | 6 6 8 5 | RM SOON | 2,990' E |
|---|-----------------|-------------------------------|--|--------------------|----------|
| SCALE 7,500'N | 8 | 9,900'N 9,300'N 8,700N | 500 600 | 37 -38 | 76 77 |
| 5,700'N 15 ••16 849 ••50 88 ••89 | SCALE Linch= | 7,500'N 6,900'N | Wash 9 • 10 | 45 • 46° | 82 • 83 |
| 4,500'N 19 (.20) 3,900'N 21 ••22 | 5.250 N — | 5,700'N 5,100'N 4,500'N | 15 · • 16 17 · • 18 19 19 19 19 19 19 19 19 19 19 19 19 19 | % 49 • 50 \ | 88 • 89 |

All SLICK Location Monuments are tied to the NE Corner of Section 32, T 8 S - R 28 E, G & SRM, Graham County, AZ.

All SLICK Claims are 600' X 1,500' except SLICK 51,52 and 90, which are 300' X 1,500'.



Millrock Alaska LLC
III West 16th Avenue
Bristol Bay Building, 3rd Floor
Anchorage, AK 99501

● = Location Monument

= Claim Corner/End Center Monument

ALL MONUMENTS ARE SUBSTANTIAL

POSTS, 4' ABOVE GROUND □

Attached To And 28 STATE OF Made A Part of A SLICK 48 Location Notice Page 2 Of 2

2008-1-3252

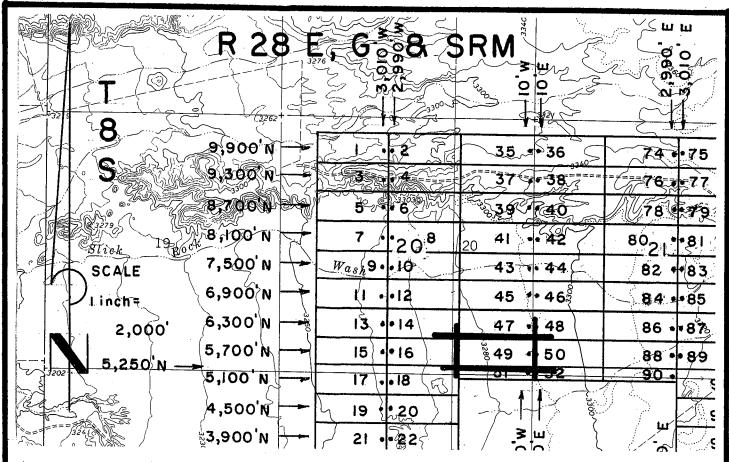
Pase 1 of 2
Requested By: XPLORE, LLC
Wendy John, Graham County Recorder
04-25-2008 09:14 AM Recording Fee \$13.00



ARIZONA NOTICE OF LOCATION (Lode Claim)

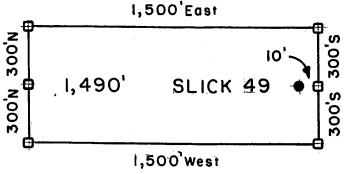
B.L.M. AZ STATE OFFICE OFFICE AND APR 28 A 9: 2 PHOENIX, ARIZONA

| NOTICE IS HEREBY GIVEN THAT MILLROCK ALASKA LLC, whose mailing address is 111 West |
|---|
| 16 th Avenue, Bristol Bay Building, 3 rd Floor, Anchorage, AK 99501, by its undersigned agent, makes this |
| location of the SLICK lode mining claim, in the Unknown Mining District, Graham |
| County, Arizona. |
| The general course of the claim is from East to West, and said claim is located within, |
| ,, <u>5E</u> , quarter(s) of Section(s) <u>ZO</u> , Township 8S, Range 28E, |
| GSRB&M, Graham County, Arizona. |
| This claim is 1500 feet in length and 600 feet in width. |
| This Notice of Location is posted on the center line of the claim. |
| The claim runs from the location monument on which this notice is posted feet in a E'ly |
| direction to the East end line and 1490 feet in a W'ly direction to the West end line. The claim |
| boundaries are marked by six monuments, one at each corner and one at the center of each end line. The |
| location monument on which this notice is posted is situated within Section Z, Township 8S, |
| Range 28E, GSRB&M, Graham County, Arizona, and is approximately 5,700 feet North and |
| feet West from the NE corner of Section 32, Township 8S, Range 28E, GSRB&M, Graham |
| County, Arizona. |
| The undersigned claims the ground as depicted on the map which is attached to a copy of this |
| Notice of Location filed in the office of the County Recorder, Graham County, Safford, Arizona. |
| The claim has been monumented in accordance with State and Federal law. Corner and location |
| monuments are substantial posts projecting at least four feet above the ground. |
| Located, dated, and posted on the ground this day of _FEBRUARY_, 2008. |
| |
| Millrock Alaska LLC (Owner) |
| \mathcal{A} |
| By(Agent) |
| Minex Exploration |



All SLICK Location Monuments are tied to the NE Corner of Section 32, T 8 S - R 28 E, G & SRM, Graham County, AZ.

All SLICK Claims are 600' X 1,500' except SLICK 51,52 and 90, which are 300' X 1,500'.



Millrock Alaska LLC
III West 16th Avenue
Bristol Bay Building, 3rd Floor
Anchorage, AK 99501

• = Location Monument

Claim Corner/End Center Monument

ALL MONUMENTS ARE SUBSTANTIAL

POSTS, 4' ABOVE GROUND.

Attached To And 28 STATE OF ST

(Agent)



2008 3253
Pase 1 of 2
Requested By: XPLORE, LLC Wendy John, Graham County Recorder 04-25-2008 09:14 AM Recording Fee \$13.00



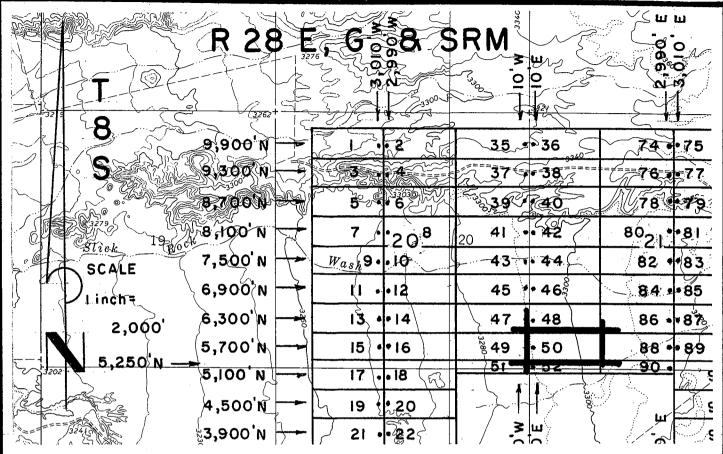
ARIZONA NOTICE OF LOCATION (Lode Claim)

PHOENIX, ARIZONA 2

| NOTICE IS HEREBY GIVEN THAT MILLROCK ALASKA LLC, whose mailing address is 111 West |
|---|
| 16 th Avenue, Bristol Bay Building, 3 rd Floor, Anchorage, AK 99501, by its undersigned agent, makes this |
| location of the SLICK lode mining claim, in the Unknown Mining District, Graham |
| County, Arizona. |
| The general course of the claim is from East to West, and said claim is located within |
| ,,,, quarter(s) of Section(s), Township 8S, Range 28E, |
| GSRB&M, Graham County, Arizona. |
| This claim is 1500 feet in length and 600 feet in width. |
| This Notice of Location is posted on the center line of the claim. |
| The claim runs from the location monument on which this notice is posted 1490 feet in a E'ly |
| direction to the East end line and feet in a W'ly direction to the West end line. The claim |
| boundaries are marked by six monuments, one at each corner and one at the center of each end line. The |
| location monument on which this notice is posted is situated within SectionZ /, Township 8S, |
| Range 28E, GSRB&M, Graham County, Arizona, and is approximately 5,700 feet North and |
| feet East from the NE corner of Section 32, Township 8S, Range 28E, GSRB&M, Graham |
| County, Arizona. |
| The undersigned claims the ground as depicted on the map which is attached to a copy of this |
| Notice of Location filed in the office of the County Recorder, Graham County, Safford, Arizona. |
| The claim has been monumented in accordance with State and Federal law. Corner and location |
| monuments are substantial posts projecting at least four feet above the ground. |
| Located, dated, and posted on the ground this 7TH day of FERRUARY_, 2008. |
| Millrock Alaska LLC (Owner) |
| |

Ву

Minex Exploration

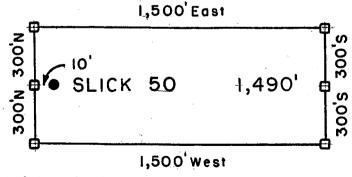


SLICK 13-34, et al Lode Claims - Located February 14-18, 2008

Graham County, AZ

All SLICK Location Monuments are tied to the NE Corner of Section 32, T 8 S - R 28 E, G & SRM, Graham County, AZ.

All SLICK Claims are 600' X 1,500' except SLICK 51,52 and 90, which are 300' X 1,500'.



Millrock Alaska LLC
III West 16th Avenue
Bristol Bay Building, 3rd Floor
Anchorage, AK 99501

= Location Monument

= Claim Corner/End Center Monument

ALL MONUMENTS ARE SUBSTANTIAL

POSTS, 4' ABOVE GROUND....

Attached To And 28 Nation Notice Page 2 Of 2

2008 13254 Page 1 of 2

Requested By: XPLORE, LLC Wendy John, Graham County Recorder 04-25-2008 09:14 AM Recording Fee \$13.00

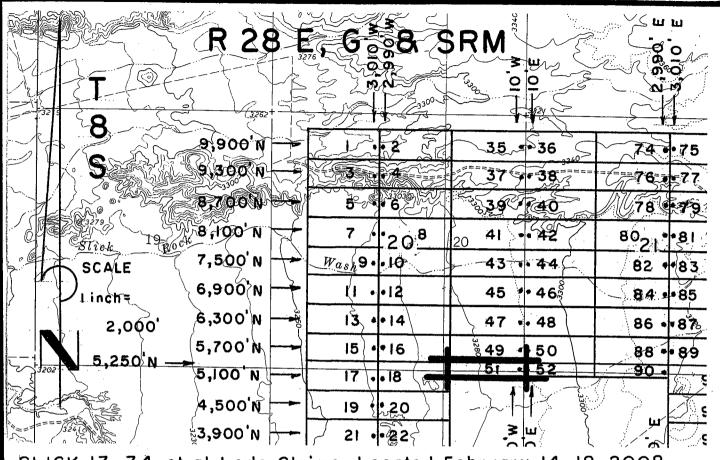


ARIZONA NOTICE OF LOCATION (Lode Claim)

| NOTICE IS HEREBY GIVEN THAT MILLROCK ALASKA LLC, whose mailing address is 111 West |
|---|
| 16 th Avenue, Bristol Bay Building, 3 rd Floor, Anchorage, AK 99501, by its undersigned agent, makes this |
| location of the SLICK 51 lode mining claim, in the Unknown Mining District, Graham |
| County, Arizona. |
| The general course of the claim is from East to West, and said claim is located within |
| , <u>JE</u> , quarter(s) of Section(s) <u>ZO, Z9</u> , Township 8S, Range 28E, |
| GSRB&M, Graham County, Arizona. |
| This claim is 1500 feet in length and 300feet in width. |
| This Notice of Location is posted on the center line of the claim. |
| The claim runs from the location monument on which this notice is posted/O feet in a E'ly |
| direction to the East end line and 1490 feet in a W'ly direction to the West end line. The claim |
| boundaries are marked by six monuments, one at each corner and one at the center of each end line. The |
| location monument on which this notice is posted is situated within Section, Township 8S, |
| Range 28E, GSRB&M, Graham County, Arizona, and is approximately 5, 250 feet North and |
| feet West from the NE corner of Section 32, Township 8S, Range 28E, GSRB&M, Graham |
| County, Arizona. |
| The undersigned claims the ground as depicted on the map which is attached to a copy of this |
| Notice of Location filed in the office of the County Recorder, Graham County, Safford, Arizona. |
| The claim has been monumented in accordance with State and Federal law. Corner and location |
| monuments are substantial posts projecting at least four feet above the ground. |
| Located, dated, and posted on the ground this $17TH$ day of FEBRUARY, 2008. |
| Millrock Alaska I I C (Owner) |

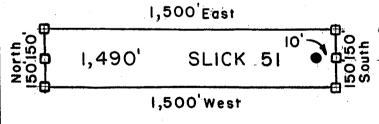
(Agent)

Minex Exploration



All SLICK Location Monuments are tied to the NE Corner of Section 32, T 8 S - R 28 E, G & SRM, Graham County, AZ.

All SLICK Claims are 600' X 1,500' except SLICK 51,52 and 90, which are 300' X 1,500'.



= Location Monument

E = Claim Corner/End Center Monument ALL MONUMENTS ARE SUBSTANTIAL POSTS, 4' ABOVE GROUND.

Millrock Alaska LLC III West 16th Avenue Bristol Bay Building, 3rd Floor Anchorage, AK 99501 Attached To And R RECEIVED AND AREA STATEMENT OF SLICK 51 Location Notice Page 2 Of 2 A

(Agent)

2002 705

2008 J3255
Page 1 of 2
Requested By: XPLORE, LLC

Requested By: XPLORE, LLC Wendy John, Graham County Recorder 04-25-2008 09:14 AM Recording Fee \$13.00



NOTICE IC LIEDEDY ON THE THAT AND LIDGOL AN

ARIZONA NOTICE OF LOCATION (Lode Claim)

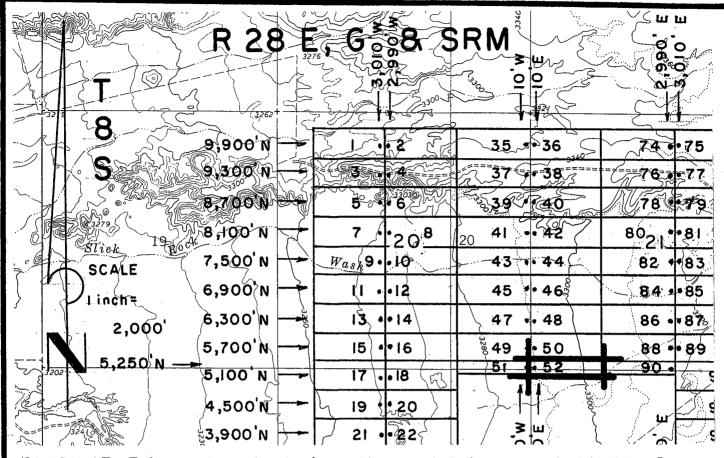
B.L.M. AZ STATE OFFICE

2000 APR 28 A 9: 2

PHOENIX, ARIZONA

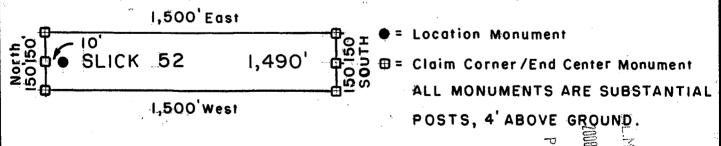
| NOTICE IS HEREBY GIVEN THAT MILLROCK ALASKA LLC, whose mailing address is 111 West |
|---|
| 16 th Avenue, Bristol Bay Building, 3 rd Floor, Anchorage, AK 99501, by its undersigned agent, makes this |
| location of the SLICK 5Z lode mining claim, in the Unknown Mining District, Graham |
| County, Arizona. |
| The general course of the claim is from East to West, and said claim is located within, |
| , <u>Sw</u> , <u>Nw</u> , quarter(s) of Section(s) <u>Z1, Z8</u> , Township 8S, Range 28E, |
| GSRB&M, Graham County, Arizona. |
| This claim is 1500 feet in length and 300 feet in width. |
| This Notice of Location is posted on the center line of the claim. |
| The claim runs from the location monument on which this notice is posted 1,490 feet in a E'ly |
| direction to the East end line and feet in a W'ly direction to the West end line. The claim |
| boundaries are marked by six monuments, one at each corner and one at the center of each end line. The |
| location monument on which this notice is posted is situated within Section, Township 8S, |
| Range 28E, GSRB&M, Graham County, Arizona, and is approximately 5,250 feet North and |
| feet East from the NE corner of Section 32, Township 8S, Range 28E, GSRB&M, Graham |
| County, Arizona. |
| The undersigned claims the ground as depicted on the map which is attached to a copy of this |
| Notice of Location filed in the office of the County Recorder, Graham County, Safford, Arizona. |
| The claim has been monumented in accordance with State and Federal law. Corner and location |
| monuments are substantial posts projecting at least four feet above the ground. |
| Located, dated, and posted on the ground this 7TH day of _FERRUARY_, 2008. |
| Millrock Alaşka LLC (Owner) |
| \mathcal{U} |

Minex Exploration



All SLICK Location Monuments are tied to the NE Corner of Section 32, T 8 S - R 28 E, G & SRM, Graham County, AZ.

All SLICK Claims are 600' X 1,500' except SLICK 51,52 and 90, which are 300' X 1,500'.



Millrock Alaska LLC III West 16th Avenue Bristol Bay Building, 3rd Floor Anchorage, AK 99501 Attached To And ARECEIVED

Made A Part ROTA

SLICK 52 Lecation Notice

Page 2 Of 2



Pase 1 of 2 Requested By: XPLORE, LLC Wendy John, Graham County Recorder 04-25-2008 09:14 AM Recording Fee \$13.00



ARIZONA NOTICE OF LOCATION (Lode Claim)

B.L.I4. AZ STATE OF ZOOR APR 28 A 9

| NOTICE IS HEREBY GIVEN THAT MILLROCK ALASKA LLC, whose mailing address is 111 West |
|---|
| 16 th Avenue, Bristol Bay Building, 3 rd Floor, Anchorage, AK 99501, by its undersigned agent, makes this |
| location of the SLICKSlode mining claim, in the Unknown Mining District, Graham |
| County, Arizona. |
| The general course of the claim is from East to West, and said claim is located within |
| ,, <u>5E</u> , quarter(s) of Section(s) <u>29</u> , Township 8S, Range 28E |
| GSRB&M, Graham County, Arizona. |
| This claim is 1500 feet in length and 600 feet in width. |
| This Notice of Location is posted on the center line of the claim. |
| The claim runs from the location monument on which this notice is posted/O feet in a E'l |
| direction to the East end line and 1490 feet in a W'ly direction to the West end line. The claim |
| boundaries are marked by six monuments, one at each corner and one at the center of each end line. The |
| location monument on which this notice is posted is situated within Section 29, Township 8S, |
| Range 28E, GSRB&M, Graham County, Arizona, and is approximately 900 feet North and |
| feet West from the NE corner of Section 32, Township 8S, Range 28E, GSRB&M, Graham |
| County, Arizona. |
| The undersigned claims the ground as depicted on the map which is attached to a copy of this |
| Notice of Location filed in the office of the County Recorder, Graham County, Safford, Arizona. |
| The claim has been monumented in accordance with State and Federal law. Corner and location |
| monuments are substantial posts projecting at least four feet above the ground. |
| Located, dated, and posted on the ground thislot_H day of <u>FEBRUARY</u> , 2008. |
| Millrock Alaska LLÇ (Owner) |

Williock Alaska LLG (Owner)

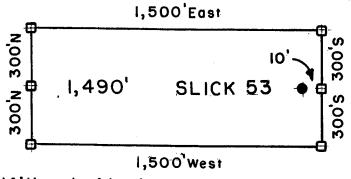
Minex Exploration

(Agent)

| | | | 1. |
|-----------------------|---|--|--|
| 5,250 N | 10 7 10 | עט ד פדה | 00 700 |
| 5,100 N | 17 . 18 | 51 ** 52 | 90. |
| A ECO'N | | | |
| 4,500'N | - 4 19 (20) | | 9 <u>9</u> |
| 3,900'N | 21 • 22 | | 1 // 100 / 2 |
| 3,300'0 | 23.24 | | u 0 |
| | | 3280 | 066 |
| 2,700 N | 25.29.26 | 29 > (4) | 28 |
| 2,100'N | 27.28 | ٥٥٥ | |
| 8 3 3 500 1 | 20120 | | |
| | 29.30 | 8 | |
| 900' 45 | 31 % 32 50 | √ ² 53 (\$\frac{5}{2}54 | 98 . 99 |
| 3 300 N | 33 434 | 55/ 56/ | 100.1.00 |
| 3/96 | The state of the s | The state of the s | 2223 100 1-1101 |
| | | 0'N-5 7 | 102/103 |
| 900% S | \$ 3300 J | 9 E W 58 | · 3 104 W-105 |
| 2,000 1,5005 | | | |
| | | | 105 107 |
| | 22,00 80,00 | 60 | 6014-800 |
| R 28 E G 8 SR | | 005 | 15 3 3 1 1 1 1 1 1 1 1 1 1 1 1 1 1 1 1 1 |
| 16 1 6 CO C' O COM 24 | IXI TO THE REPORT OF THE PARTY | 3 | MC 200 Solver 55 |
| | • | | |

All SLICK Location Monuments are tied to the NE Corner of Section 32, T 8 S - R 28 E, G & SRM, Graham County, AZ.

All SLICK Claims are 600' X 1,500' except SLICK 51,52 and 90, which are 300' X 1,500'.



Millrock Alaska LLC
III West 16th Avenue
Bristol Bay Building, 3rd Floor
Anchorage, AK 99501

= Location Monument

□ = Claim Corner/End Center Monument
 ALL MONUMENTS ARE SUBSTANTIAL
 POSTS, 4'ABOVE GROUND.

Attached To Andr 28 PHODINA PRECEIVE DIA APR 28 STATE OF 28 SLICK 53 Location Notice Page 2 Of 2

2008 3257
Pase 1 of 2
Requested By: XPLORE, LLC Wends John, Graham Counts Recorder 04-25-2008 09:14 AM Recordins Fee \$13.00



ARIZONA NOTICE OF LOCATION (Lode Claim)

| NOTICE IS HEREBY GIVEN THAT MILLROCK ALASKA LLC, whose mailing address is 111 West |
|---|
| 16 th Avenue, Bristol Bay Building, 3 rd Floor, Anchorage, AK 99501, by its undersigned agent, makes this |
| location of the SLICK lode mining claim, in the Unknown Mining District, Graham |
| County, Arizona. |
| The general course of the claim is from East to West, and said claim is located within |
| ,,, quarter(s) of Section(s), Township 8S, Range 28E, |
| GSRB&M, Graham County, Arizona. |
| This claim is 1500 feet in length and 600 feet in width. |
| This Notice of Location is posted on the center line of the claim. |
| The claim runs from the location monument on which this notice is posted 1490 feet in a E'ly |
| direction to the East end line and/O feet in a W'ly direction to the West end line. The claim |
| boundaries are marked by six monuments, one at each corner and one at the center of each end line. The |
| location monument on which this notice is posted is situated within Section |
| Range 28E, GSRB&M, Graham County, Arizona, and is approximately 900 feet North and |
| feet East from the NE corner of Section 32, Township 8S, Range 28E, GSRB&M, Graham |
| County, Arizona. |
| The undersigned claims the ground as depicted on the map which is attached to a copy of this |
| Notice of Location filed in the office of the County Recorder, Graham County, Safford, Arizona. |
| The claim has been monumented in accordance with State and Federal law. Corner and location |
| monuments are substantial posts projecting at least four feet above the ground. |
| Located, dated, and posted on the ground this (TH day of FEBRUARY _, 2008. |
| |
| Millrock Alaska LLC (Owner) |
| |
| By (Agent) |
| - Company (Agent) |

Minex Exploration

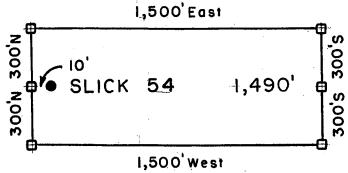
| | 51 4 52 90 - |
|--------------------|---|
| 5,100 N | 17 18 8 |
| 4,500'N | 19 (1-20) |
| 3,900'N | \ \ \ \ \ \ \ \ \ \ \ \ \ \ \ \ \ \ \ |
| | |
| 3,300 1 | 23 • 24 |
| 2,700 N | 25 · 29 26 29 ≥ w 28 28 29 28 29 28 29 29 |
| 2,100'N | 27.028 |
| 8 5 5 5 00 N | 29.30 |
| 900'N | |
| | |
| 3/96 3/96 | 33 4 34 55 55 1 56 |
| SCALE 300'S | 0'N-5 7 102 102 103 |
| 1 inch = 325900 \$ | 6 E W 5 6 6 7 197 10 10 10 10 10 10 10 10 10 10 10 10 10 |
| 2,000 1,500 5 | |
| | |
| 31 | 32 33 33 |
| 1 R 28 E. G & SR | M 2.790 5 2 2 3 3 3 3 3 3 3 3 3 3 3 3 3 3 3 3 3 |
| | The land following IA 19 2008 |

BLICK 13-34, et al Lode Claims - Located February 14-18, 2008

Graham County, AZ

All SLICK Location Monuments are tied to the NE Corner of Section 32, T 8 S - R 28 E, G & SRM, Graham County, AZ.

All SLICK Claims are 600' X 1,500' except SLICK 51,52 and 90, which are 300' X 1,500'.



Millrock Alaska LLC III West 16th Avenue Bristol Bay Building, 3rd Floor Anchorage, AK 99501 • = Location Monument

= Claim Corner/End Center Monument

ALL MONUMENTS ARE SUBSTANTIAL

POSTS, 4'ABOVE GROUND.

Attached To And RECEIVED MARK STATE OF SLICK 54 Location Notice Page 2 Of 2

2008- 13258
Pase 1 of 2
Requested By: XPLORE, LLC
Wendy John, Graham County Recorder
04-25-2008 09:14 AM Recording Fee \$13.00



ARIZONA NOTICE OF LOCATION (Lode Claim)

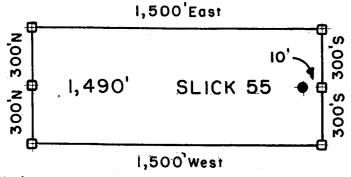
2000 APR 28 A 9: 2
PHOENIX, ARIZONA

| NOTICE IS HEREBY GIVEN THAT MILLROCK ALASKA LLC, whose mailing address is 111 West |
|---|
| 16 th Avenue, Bristol Bay Building, 3 rd Floor, Anchorage, AK 99501, by its undersigned agent, makes this |
| location of the SLICK lode mining claim, in the Unknown Mining District, Graham |
| County, Arizona. |
| The general course of the claim is from East to West, and said claim is located within |
| ,, <u>5 E</u> , quarter(s) of Section(s) <u>Z9</u> , Township 8S, Range 28E |
| GSRB&M, Graham County, Arizona. |
| This claim is 1500 feet in length and 600 feet in width. |
| This Notice of Location is posted on the center line of the claim. |
| The claim runs from the location monument on which this notice is posted/O feet in a E'l |
| direction to the East end line and 1,490 feet in a W'ly direction to the West end line. The claim |
| boundaries are marked by six monuments, one at each corner and one at the center of each end line. The |
| location monument on which this notice is posted is situated within Section 29, Township 8S, |
| Range 28E, GSRB&M, Graham County, Arizona, and is approximately 300 feet North and |
| feet West from the NE corner of Section 32, Township 8S, Range 28E, GSRB&M, Graham |
| County, Arizona. |
| The undersigned claims the ground as depicted on the map which is attached to a copy of this |
| Notice of Location filed in the office of the County Recorder, Graham County, Safford, Arizona. |
| The claim has been monumented in accordance with State and Federal law. Corner and location |
| monuments are substantial posts projecting at least four feet above the ground. |
| Located, dated, and posted on the ground thisloTH day of _FEBRUARY, 2008. |
| |
| Millrock Alaska LLC (Owner) |
| U = U = U |
| By(Agent) |
| Minex Explorațion |

| 5,250'N - | 70,100 101 -11 | 10 -1.10 | עט די פדק | 60-1-00 |
|--|------------------|-------------------------------|---|---------------------------------------|
| 3202 | 5,100 N | 1718 | 51 ** 52 | 90 • / , 0 |
| |) () | 1 | | |
| Control of the second | 4,500'N | 4 19 (1.20 | | 9 |
| 1====================================== | €3,900'N → | | / > w | <u> </u> |
| TO THE STATE OF TH | 9 | 21 • 22 | 10 W | 9 |
| VALUE OF THE STATE | 3,300'N | 23 • 24 | 3280 | 28 |
| | イン・ | | F \ \ \ \ \ \ \ \ \ \ \ \ \ \ \ \ \ \ \ | |
| | 2,700N | 25 - 29.26 | 29 3 | 28 |
| RANGE TO SEE | 2,100'N | 27.28 | | |
| Jan Jan Baran | | | 7 | h Marine |
| | 1500 N | 29 1 30 | 8 % 1 | و الاستان |
| | 900'(NS | 31 % 32 % | S 53 54 | 98 . 99 |
| | ~~/)) (C - * 1 | 31 9.32 | V 33 (34 | 98 . 99 |
| 20 SU | 300' N | 33 4 34 | 55 56 | 3333 100 1-101 |
| 3/96 SCALE | 700' 6 | 4 00 6 | | S S S S S S S S S S S S S S S S S S S |
| 5 1 1 1 1 1 1 1 1 1 1 1 1 1 1 1 1 1 1 1 | 300 3 | | N 2.5 7 3357 | 103/14/103 |
| inch= | 900% | | E-W-58 | 104 W-405 |
| 2,000 | | | | |
| | 1,500'5 | 20 | | 1060 107 |
| | | × 2,100 × 2,100 × 2,100 | 60 | 601 8 801 S |
| 31 | | 32. | | |
| | 3-8-SRN | A 2.70 | 05 5 6 | 12 TO CONTINE |
| | | | inc The | Manager Tras |
| I h | | • | | |

All SLICK Location Monuments are tied to the NE Corner of Section 32, T 8 S - R 28 E, G & SRM, Graham County, AZ.

All SLICK Claims are 600' X 1,500' except SLICK 51,52 and 90, which are 300' X 1,500'.



Millrock Alaska LLC
III West 16th Avenue
Bristol Bay Building, 3rd Floor
Anchorage, AK 99501

= Location Monument

= Claim Corner/End Center Monument

ALL MONUMENTS ARE SUBSTANTIAL

POSTS, 4' ABOVE GROUND.

Attached To And 28 ARECEIVED AND ARECEIVED A

2008-03259
Pase 1 of 2
Requested By: XPLORE, LLC
Wendy John, Graham County Recorder
04-25-2008 09:14 AM Recording Fee \$13.00



2008 APR 28 A 9: 22
PHOENIX, ARIZONA

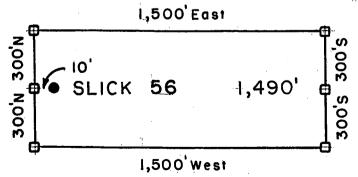
ARIZONA NOTICE OF LOCATION (Lode Claim)

| NOTICE IS HEREBY GIVEN THAT MILLROCK ALASKA LLC, whose mailing address is 111 West |
|---|
| 16 th Avenue, Bristol Bay Building, 3 rd Floor, Anchorage, AK 99501, by its undersigned agent, makes this |
| location of the SLICK 56 lode mining claim, in the Unknown Mining District, Graham |
| County, Arizona. |
| The general course of the claim is from East to West, and said claim is located within,,, quarter(s) of Section(s), Township 8S, Range 28E, |
| GSRB&M, Graham County, Arizona. |
| This claim is 1500 feet in length and 600 feet in width. |
| This Notice of Location is posted on the center line of the claim. |
| The claim runs from the location monument on which this notice is posted 1490 feet in a E'ly |
| direction to the East end line and/O feet in a W'ly direction to the West end line. The claim |
| boundaries are marked by six monuments, one at each corner and one at the center of each end line. The |
| location monument on which this notice is posted is situated within Section Z, Township 8S, |
| Range 28E, GSRB&M, Graham County, Arizona, and is approximately 300 feet North and |
| feet East from the NE corner of Section 32, Township 8S, Range 28E, GSRB&M, Graham |
| County, Arizona. |
| The undersigned claims the ground as depicted on the map which is attached to a copy of this |
| Notice of Location filed in the office of the County Recorder, Graham County, Safford, Arizona. |
| The claim has been monumented in accordance with State and Federal law. Corner and location |
| monuments are substantial posts projecting at least four feet above the ground. |
| Located, dated, and posted on the ground this |
| Millrook Alaska I.I.C (Owner) |
| Millrock Alaska LLC (Owner) |
| By(Agent) |
| Minex Exploration |

| | 10 10 10 10 10 10 10 10 10 10 10 10 10 1 | 00 700 |
|--|--|--|
| 5,250 N 5 100 N | 17 18 (2) 51 ** 52 | 90 • / 6 |
| 5,100 N | 17 . 18 8 | 11 () () () () () () () () () (|
| | | |
| 4,500'N | - [4 19 (20)] - ~ 17 8 | y w |
| | 3 3 3 3 3 3 3 3 3 3 | |
| 3,900'N | 21 •• 22 3 3 |) · · · · · · · · · · · · · · · · · · · |
| The state of the s | 23 . 24 | |
| 3,300'N | 23 • 24 | |
| | | 33.4 |
| 2,700 N | 25-2926 29 > 4 | 28 |
| To Z. IGO'N | | |
| 1 7 92 - 100 N 7 | 27.1.28 | |
| The San San And San An | 200120 | |
| 8 5 5 5 5 5 5 5 5 5 5 5 5 5 5 5 5 5 5 5 | 29 30 | |
| | 72 72 72 72 FA | 98 . 99 |
| 900/4/2 | 53 54 | 98 . 99 |
| | | 100 100 |
| I SO SO SO NOTE | 33 4 34 | 3333 1000 1.10 |
| 3/96 SCALE 300' S | | 102 103 |
| SCALE 300' | 0'N 25 / 10'N 25 / 10'3'5 TO | 102/11/03 |
| inch = 325900 \$ | DE CELWANDE | - 3 104 W- 403 |
| | 58 S 3300 S E W 58 | ~ COM 25/19 33 2~ |
| 2,000 1,5005 | | 1063107 |
| 1,3002 | | |
| | | 109 |
| | 300 | |
| 317 | 36.7 | A STATE OF THE STA |
| R 28 F G Bush | 2,790 S | Man 2000 Christs |
| | y ~ X ~ Anne To all | Service Carries. |
| I | when I combod Cobservation IA IC | 2008 |

All SLICK Location Monuments are tied to the NE Corner of Section 32, T 8 S - R 28 E, G & SRM, Graham County, AZ.

All SLICK Claims are 600' X 1,500' except SLICK 51,52 and 90, which are 300' X 1,500'.



Millrock Alaska LLC
III West 16th Avenue
Bristol Bay Building, 3rd Floor
Anchorage, AK 99501

= Location Monument

Attached To And AZSTAND AZSTAND Notice

SLICK 56 Location Notice

Page 2 Of 2 NA

2008 3260 Page 1 of 2

Requested By: XPLORE, LLC Wendy John, Graham County Recorder 04-25-2008 09:14 AM Recording Fee \$13.00



ARIZONA NOTICE OF LOCATION (Lode Claim)

PHOENIX, ARIZON/ \triangleright .0

| N |
|---|
| NOTICE IS HEREBY GIVEN THAT MILLROCK ALASKA LLC, whose mailing address is 111 West |
| 16 th Avenue, Bristol Bay Building, 3 rd Floor, Anchorage, AK 99501, by its undersigned agent, makes this |
| location of the SLICK 57 lode mining claim, in the Unknown Mining District, Graham |
| County, Arizona. |
| The general course of the claim is from East to West, and said claim is located within |
| ,,, quarter(s) of Section(s)3, Township 8S, Range 28E, |
| GSRB&M, Graham County, Arizona. |
| This claim is 1500 feet in length and 600 feet in width. |
| This Notice of Location is posted on the center line of the claim. |
| The claim runs from the location monument on which this notice is posted/O feet in a E'ly |
| direction to the East end line and 1,490 feet in a W'ly direction to the West end line. The claim |
| boundaries are marked by six monuments, one at each corner and one at the center of each end line. The |
| location monument on which this notice is posted is situated within Section, Township 8S, |
| Range 28E, GSRB&M, Graham County, Arizona, and is approximately |
| 1,490 feet East from the NE corner of Section 32, Township 8S, Range 28E, GSRB&M, Graham |
| County, Arizona. |
| The undersigned claims the ground as depicted on the map which is attached to a copy of this |
| Notice of Location filed in the office of the County Recorder, Graham County, Safford, Arizona. |
| The claim has been monumented in accordance with State and Federal law. Corner and location |
| monuments are substantial posts projecting at least four feet above the ground. |
| Located, dated, and posted on the ground this located, day of _FEBRUARY_, 2008. |
| Millrock Alaska LLC (Owner) |
| La di |

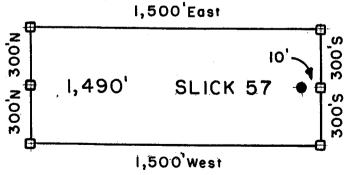
Minex Exploration

(Agent)

| | | | | · · · · · · · · · · · · · · · · · · · |
|---------------------|-------------------|---------------|--------------------|---------------------------------------|
| 5,250 N | - - | 10 7 10 | ן טטין־ פּדּסְ | ول ال مو |
| 3202 | 0 N - | 17 -18 (3) | 51 • 52 | 90 • 9 |
| 4.5 | 00'N - 4 | 7 | | |
| 500 | | · 41 - 10 - 1 | > | <u>м</u> |
| 33,90 | DO N | 21 • - 2 2 | 10 K | 9 |
| 3,30 | 00'1 | ··· PS \ | 280 | 28 |
| 2,70 | OON | | 29 > 1 0 | |
| R STUDE TO THE REST | | | 29 | 28 |
| | ON | 27 • 28 | | 9 |
| 3 | 0 1 | 29 1 30 | | 9 |
| 900 | NNS | 31 9.32 0 | 53 54 | 98 . 99 |
| | | | 9 20 20 | |
| 3/96 | | 33 4 34 | 55 56 | 223 100 .101 |
| 15-4 7 7 7 | 1 5 2 3 TEST OF 1 | | N-5 7 7 | 102 103 |
| 1 inch = 325 900 | | 3300 | E: W. 508 | 194 4-105 |
| 2,000 1,50 | 05 | X 066 | | 166:102 |
| | | 5 % | | 1000 |
| 31 | | 5 % 2,10 C | 5 4 60 | 2018 109 |
| R 28 F G 8 | SRM | 2.79 | O'S TE SO | THE STATE |
| | | X | The State of | Pane Tras |

All SLICK Location Monuments are tied to the NE Corner of Section 32, T 8 S - R 28 E, G & SRM, Graham County, AZ.

All SLICK Claims are 600' X 1,500' except SLICK 51,52 and 90, which are 300' X 1,500'.



Millrock Alaska LLC III West 16th Avenue Bristol Bay Building, 3rd Floor Anchorage, AK 99501 ● = Location Monument

= Claim Corner/End Center Monument

ALL MONUMENTS ARE SUBSTANTIAL

POSTS, 4' ABOVE GROUND

Attached To And Date of Page 2 Of 2

2008 3261
Pase 1 of 2
Requested By: XPLORE, LLC
Wendy John, Graham County Recorder
04-25-2008 09:14 AM Recording Fee \$13.00



ARIZONA NOTICE OF LOCATION (Lode Claim)

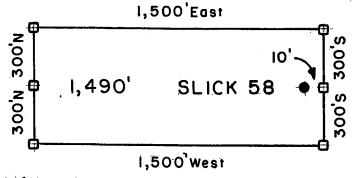
-0 22

| NOTICE IS HEREBY GIVEN THAT MILLROCK ALASKA LLC, whose mailing address is 111 West |
|---|
| 16 th Avenue, Bristol Bay Building, 3 rd Floor, Anchorage, AK 99501, by its undersigned agent, makes this |
| location of the SLICK lode mining claim, in the Unknown Mining District, Graham |
| County, Arizona. |
| The general course of the claim is from East to West, and said claim is located within |
| ,,, quarter(s) of Section(s), Township 8S, Range 28E, |
| GSRB&M, Graham County, Arizona. |
| This claim is 1500 feet in length and 600 feet in width. |
| This Notice of Location is posted on the center line of the claim. |
| The claim runs from the location monument on which this notice is posted feet in a E'ly |
| direction to the East end line and 1490 feet in a W'ly direction to the West end line. The claim |
| boundaries are marked by six monuments, one at each corner and one at the center of each end line. The |
| location monument on which this notice is posted is situated within Section3, Township 8S, |
| Range 28E, GSRB&M, Graham County, Arizona, and is approximately 900 feet South and |
| 1490 feet East from the NE corner of Section 32, Township 8S, Range 28E, GSRB&M, Graham |
| County, Arizona. |
| The undersigned claims the ground as depicted on the map which is attached to a copy of this |
| Notice of Location filed in the office of the County Recorder, Graham County, Safford, Arizona. |
| The claim has been monumented in accordance with State and Federal law. Corner and location |
| monuments are substantial posts projecting at least four feet above the ground. |
| Located, dated, and posted on the ground this |
| |
| Millrock Alaska LLC (Owner) |
| |
| By(Agent) |

Minex Exploration

| 5,250 N | 10 7 10 | 0 TO | 1 90 7 93 |
|--|---|--|--------------------|
| 5,100 N | 17 18 (3 | | 90 • / 9 |
| | 1,00 | 1 1 | |
| 4,500'N | ام اع ﴿ 20 ﴾ |] -> | 9 |
| 3,900'N | 21 •• 22 |] / > w } | ju ju |
| 1/27/4/ (1 1 2/11/4/2) - 9 | | 10 K | |
| 3,300% | 23, 24 | 3280 | 9 334 19 |
| 2,700 N | 25.29.26 | 29 → 3 6 | 28 |
| | | 29 00 00 | 28 |
| 5250 2,100 N | 27 • 28 | | 9 |
| 1 3 5 3 5 5 5 5 5 5 5 5 5 5 5 5 5 5 5 5 | 2,9 • 30 | | 1.25 |
| | === \ \ \ \ \ \ \ \ \ \ \ \ \ \ \ \ \ \ | 3 | |
| 900 NS | 31 9.32 | √° 53 (₹54) | 598 . 99 |
| The state of the s | 33 4 34 | 55 56 | 3233 100 1-1101 |
| 3/96 | 1 - 1 - 1 - 1 - 1 - 1 - 1 - 1 - 1 - 1 - | THE STATE OF THE S | S Collate 16 |
| | | 0 N 25 7 6 233 5 7/63 | 103/1103 |
| 1 inch = 325 900 \$ | | 58 - 58 | 104 11-105 |
| | 3 | | |
| 2,090 500'5 | | | 106 107 |
| | , 010 66, 2, 10 | Ø 5 60 5 | 901 . 109 |
| 31 | 32 | | 335 |
| 13 R 28/E. G-8-SRN | 1 2.70 | 05 | E STATE |
| | X / X | ine Topical | Sing of the second |

All SLICK Location Monuments are tied to the NE Corner of Section 32, T 8 S - R 28 E, G & SRM, Graham County, AZ.
All SLICK Claims are 600' X 1,500' except SLICK 51,52 and 90, which are 300' X 1,500'.



Millrock Alaska LLC
III West 16th Avenue
Bristol Bay Building, 3rd Floor
Anchorage, AK 99501

= Location Monument

= Claim Corner/End Center Monument

ALL MONUMENTS ARE SUBSTANTIAL

POSTS, 4' ABOVE GROUND.

Attached To And RECEIVED

Made A Part AND AND STATE Notice

Page 2 Of 2

(Agent)



Pase 1 of 2
Requested By: XPLORE, LLC
Wendy John, Graham County Recorder
04-25-2008 09:14 AM Recording Fee \$13.00



ARIZONA NOTICE OF LOCATION (Lode Claim)

| NOTICE IS HEREBY GIVEN THAT MILLROCK ALASKA LLC, whose mailing address is 111 West |
|---|
| 16 th Avenue, Bristol Bay Building, 3 rd Floor, Anchorage, AK 99501, by its undersigned agent, makes this |
| location of the SLICK lode mining claim, in the Unknown Mining District, Graham |
| County, Arizona. |
| The general course of the claim is from East to West, and said claim is located within, |
| ,,,, quarter(s) of Section(s), Township 8S, Range 28E, |
| GSRB&M, Graham County, Arizona. |
| This claim is 1500 feet in length and 600 feet in width. |
| This Notice of Location is posted on the center line of the claim. |
| The claim runs from the location monument on which this notice is posted/O feet in a E'ly |
| direction to the East end line and 1490 feet in a W'ly direction to the West end line. The claim |
| boundaries are marked by six monuments, one at each corner and one at the center of each end line. The |
| location monument on which this notice is posted is situated within Section |
| Range 28E, GSRB&M, Graham County, Arizona, and is approximately /,500 feet South and |
| 1490 feet East from the NE corner of Section 32, Township 8S, Range 28E, GSRB&M, Graham |
| County, Arizona. |
| The undersigned claims the ground as depicted on the map which is attached to a copy of this |
| Notice of Location filed in the office of the County Recorder, Graham County, Safford, Arizona. |
| The claim has been monumented in accordance with State and Federal law. Corner and location |
| monuments are substantial posts projecting at least four feet above the ground. |
| Located, dated, and posted on the ground this lo TH day of _FERRUARY_, 2008. |
| Millrock Alaska LLC (Owner) |
| |

Minex Exploration

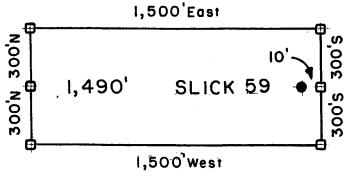
| 5,250 N — | 10,100 M | 10 -1.10 | 5 TO 1 OU | 90 - 99 |
|--|--------------|---|--|---|
| 3202 | 5,100 N | 17 18 (53) | 25 *# 52 | 90 • 9 |
| Eart & | 4,500'N | 19 (20) | , , , , , , , , , , , , , , , , , , , | |
| | | 7 9 500 | | \ \ \ \ \ \ \ \ \ \ \ \ \ \ \ \ \ \ \ |
| Fig. 1 | 3,900'N | 21 • 22 | 00 ~ | |
| | 3,300'N | 23 . 24 | 32801 | 9 34 9 |
| | 2,700 N | 25.2926 | 29 > 1 2 1 2 1 2 1 2 1 2 1 1 2 1 1 2 1 1 2 1 1 1 1 1 1 1 1 1 1 | 28 |
| 12 5 The S | 2,100'N | 2728 | 29 - O O | |
| To have the same of the same o | | | | h |
| | 1500 N | 29.30 | § 1 10 - | 3 |
| | - 300, N2 3+ | 31 % 32 | √° 53 ♠54 | 98 . 99 |
| | 300' N | 33 4 34 | 55 56 | 101. 00 1.101 |
| SCALE SCALE | 300' \$ | | 7 33 57 | 102 103 |
| Rinch= 3 | 25 900 S | | | Company of the second |
| | 11 47 28 500 | 3300 | | 2 100 |
| 2,000 | 1,500'5 | 3 000000000000000000000000000000000000 | | 1063 107 |
| | | 5 0 0 2 10 | 60 | 9 7 7 10 9 10 9 10 9 |
| D 20 T | | 32 → | 32 2 2 | 33 THE |
| 5 28 E. | G-8-SRM | 2,1 | OS TELLE | 100000000000000000000000000000000000000 |
| | | | | |

SLICK 13-34, et al Lode Claims - Located February 14-18, 2008

Graham County, AZ

All SLICK Location Monuments are tied to the NE Corner of Section 32, T 8 S - R 28 E, G & SRM, Graham County, AZ.

All SLICK Claims are 600' X 1,500' except SLICK 51,52 and 90, which are 300' X 1,500'.



Millrock Alaska LLC
III West 16th Avenue
Bristol Bay Building, 3rd Floor
Anchorage, AK 99501

= Location Monument

= Claim Corner/End Center Monument

ALL MONUMENTS ARE SUBSTANTIAL

POSTS, 4' ABOVE GROUND

Attached To And State of Notice Page 2 Of 2

2008-U3263
Pase 1 of 2
Requested By: XPLORE, LLC
Wendy John, Graham County Recorder
04-25-2008 09:14 AM Recording Fee \$13.00

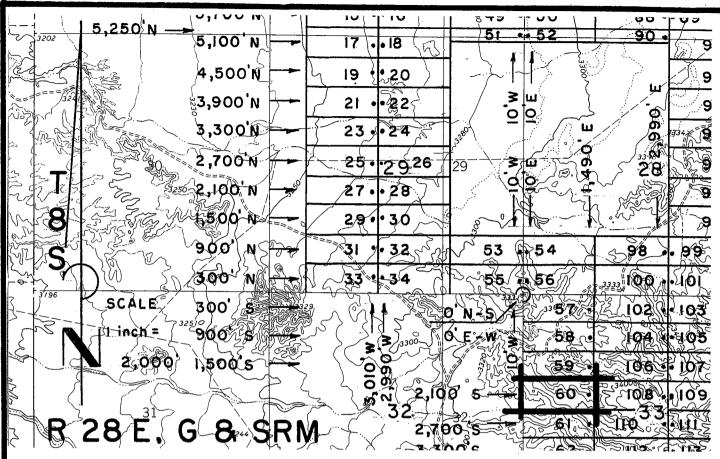


ARIZONA NOTICE OF LOCATION (Lode Claim)

BLLM. AZ STATE OFFICE

2008 APR 28 A 9: 23

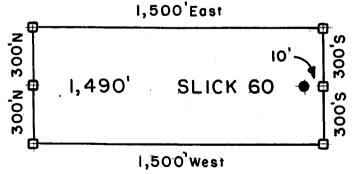
PHOENIX, ARIZONA



SLICK 13-34, et al Lode Claims - Located February 14-18, 2008

Graham County, AZ

All SLICK Location Monuments are tied to the NE Corner of Section 32, T 8 S - R 28 E, G & SRM, Graham County, AZ.
All SLICK Claims are 600' X 1,500' except SLICK 51,52 and 90, which are 300' X 1,500'.

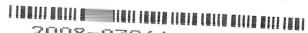


Millrock Alaska LLC
III West 16th Avenue
Bristol Bay Building, 3rd Floor
Anchorage, AK 99501

= Location Monument

□ = Claim Corner/End Center Monument
 ALL MONUMENTS ARE SUBSTANTIAL
 POSTS, 4'ABOVE GROUND.

Attached To And State Made A Part AOf A STATE OF SLICK 60 Location Notice Page 2 Of 2



2008-03264
Pase 1 of 2
Requested By: XPLORE, LLC
Wendy John, Graham County Recorder
04-25-2008 09:14 AM Recording Fee \$13.00



LM AZ STATE OFFICE

1008 APR 28 A 9: 23

PHOENIX, ARIZONA

ARIZONA NOTICE OF LOCATION (Lode Claim)

NOTICE IS HEREBY GIVEN THAT MILLROCK ALASKA LLC, whose mailing address is 111 West

| 16 th Avenue, Bristol Bay Building, 3 rd Floor, Anchorage, AK 99501, by its undersigned agent, makes this |
|---|
| location of the SLICK lode mining claim, in the Unknown Mining District, Graham |
| County, Arizona. |
| The general course of the claim is from East to West, and said claim is located within,,,,, quarter(s) of Section(s), Township 8S, Range 28E, |
| GSRB&M, Graham County, Arizona. |
| This claim is 1500 feet in length and 600 feet in width. |
| This Notice of Location is posted on the center line of the claim. |
| The claim runs from the location monument on which this notice is posted/O feet in a E'ly |
| direction to the East end line and 1490 feet in a W'ly direction to the West end line. The claim |
| boundaries are marked by six monuments, one at each corner and one at the center of each end line. The |
| location monument on which this notice is posted is situated within Section, Township 8S, |
| Range 28E, GSRB&M, Graham County, Arizona, and is approximately <u>Z,700</u> feet South and <u>I,490</u> feet East from the NE corner of Section 32, Township 8S, Range 28E, GSRB&M, Graham |
| County, Arizona. |
| The undersigned claims the ground as depicted on the map which is attached to a copy of this |
| Notice of Location filed in the office of the County Recorder, Graham County, Safford, Arizona. |
| The claim has been monumented in accordance with State and Federal law. Corner and location |
| monuments are substantial posts projecting at least four feet above the ground. |
| Located, dated, and posted on the ground this Located, day of _FEBRUARY, 2008. |
| Millrock Alaska LLC (Owner) |
| By(Agent) Minex/Exploration |

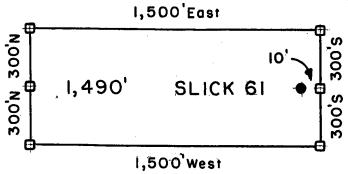
| 5,250 N | 10,100 m - 1 | 10 7 10 | 5 TO - CO / | 60 - 09 |
|-------------------|---|---|---|--|
| 3202 | 5,100'N - | 17 18 | 251 4 52 | 90 • 9 |
| Earl S | 4,500'N |) | | |
| | | ام اع ﴿ 20 ﴾ | | <u>м</u> |
| 324 | ซู่3,900'N } - | 21 • 22 | | //- // / o |
| | 3,300'N | | 200 | 9 |
| | 1 - 1 - 1 - 1 - 1 - 1 - 1 - 1 - 1 - 1 - | | f \ \ \ \ \ \ \ \ \ \ \ \ \ \ \ \ \ \ \ | 28 |
| 12 - 1 - S 3 - S | 2,700 N | 25.29.26 | 29 | 28 |
| F. 7. 17 - 5 5250 | 2,100'N | 27 • 28 | | |
| 1 3 3 3 5 5 5 5 W | 4500 N | 2,9 • 3,0 | | |
| | | == 5 | 30 | |
| SINGS IN | 900 N 200 | 31 9 32 | 53 (54 | 98 . 99 |
|) (N | 300' N | 33 4 34 | 55 56 | 3333 1000 100 |
| SCALE SCALE | 300' 8 | | 33.57 | 102 103 |
| 12 inch = 325 | 900 | 27 37 2 | | |
| | 300/5 | | E: W \$ 58 | 7 7 99 11-905 |
| 2,000 | 1,500'5 | , 000 3,000 3 | | 1063.107 |
| | | 0 0 2 10 8 2 2 10 | 60 | 9018.8001 |
| 31 | | 32 - 32 | | 335 |
| 13 R 28 E. G | 5-8-SRN | 2,70 | O'S TE TO SE | SIP ANIE |
| | \ \ \ \ \ \ \ \ \ \ \ \ \ \ \ \ \ \ \ | X /> | The TONE | A STORE OF THE STO |

SLICK 13-34, et al Lode Claims - Located February 14-18, 2008

Graham County, AZ

All SLICK Location Monuments are tied to the NE Corner of Section 32, T 8 S - R 28 E, G & SRM, Graham County, AZ.

All SLICK Claims are 600' X 1,500' except SLICK 51,52 and 90, which are 300' X 1,500'.



Millrock Alaska LLC III West 16th Avenue Bristol Bay Building, 3rd Floor Anchorage, AK 99501

- = Location Monument
- ## = Claim Corner/End Center Monument
 ALL MONUMENTS ARE SUBSTANTIAL
 POSTS, 4' ABOVE GROUND.

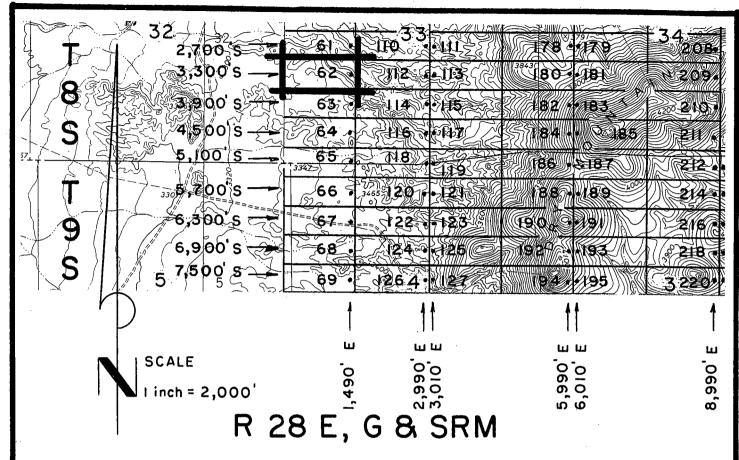
Attached To And Received Made A Part Of SLICK 61 Location Notice Page 2 Of 2

2008-3265
Pase 1 of 2
Requested By: XPLORE, LLC
Wendy John, Graham County Recorder
04-25-2008 09:14 AM Recording Fee \$13.00



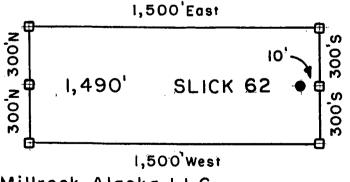
ARIZONA NOTICE OF LOCATION (Lode Claim)

| NOTICE IS HEREBY GIVEN THAT MILLROCK ALASKA LLC, whose mailing address is 111 West |
|--|
| 16 th Avenue, Bristol Bay Building, 3 rd Floor, Anchorage, AK 99501, by its undersigned agent, makes this |
| location of the SLICK <u>6 Z</u> lode mining claim, in the Unknown Mining District, Graham |
| County, Arizona. |
| The general course of the claim is from East to West, and said claim is located within, |
| ,, <u>5</u> w, quarter(s) of Section(s) <u>33</u> , Township 8S, Range 28E, |
| GSRB&M, Graham County, Arizona. |
| This claim is 1500 feet in length and 600 feet in width. |
| This Notice of Location is posted on the center line of the claim. |
| The claim runs from the location monument on which this notice is posted feet in a E'ly |
| direction to the East end line and 1490 feet in a W'ly direction to the West end line. The claim |
| boundaries are marked by six monuments, one at each corner and one at the center of each end line. The |
| location monument on which this notice is posted is situated within Section 33, Township 8S, |
| Range 28E, GSRB&M, Graham County, Arizona, and is approximately 3,300 feet South and |
| 1,490 feet East from the NE corner of Section 32, Township 8S, Range 28E, GSRB&M, Graham |
| County, Arizona. |
| The undersigned claims the ground as depicted on the map which is attached to a copy of this |
| Notice of Location filed in the office of the County Recorder, Graham County, Safford, Arizona. |
| The claim has been monumented in accordance with State and Federal law. Corner and location |
| monuments are substantial posts projecting at least four feet above the ground. |
| Located, dated, and posted on the ground this day of FEBRUARY 2008. |
| TO PARTY AND THE |
| Millrock Alaska LLC (Owner) |
| ARI: A ARE |
| Millrock Alaska LLC (Owner) By (Agent) |
| Minex Exploration |
| |



All SLICK Location Monuments are tied to the NE Corner of Section 32, T 8 S - R 28 E, G & SRM, Graham County, AZ.

All SLICK Claims are 600' X 1,500' except SLICK 51,52 and 90, which are 300' X 1,500'.



Millrock Alaska LLC
III West 16th Avenue
Bristol Bay Building, 3rd Floor
Anchorage, AK 99501

= Location Monument

Claim Corner/End Center Monument

ALL MONUMENTS ARE SUBSTANTIAL

POSTS, 4' ABOVE PROUND.

2002 3266
Pase 1 of 2
Requested Bs: XPLORE, LLC
Wends John, Graham Counts Recorder
04-25-2008 09:14 AM Recordins Fee \$13.00



ARIZONA NOTICE OF LOCATION (Lode Claim)

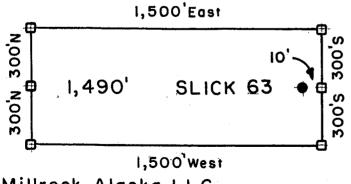
PHOENIX, ARIZONA .0

| NOTICE IS HEREBY GIVEN THAT MILLROCK ALASKA LLC, whose mailing address is 111 West |
|---|
| 16 th Avenue, Bristol Bay Building, 3 rd Floor, Anchorage, AK 99501, by its undersigned agent, makes this |
| location of the SLICK Sometimes of the SLICK |
| County, Arizona. |
| The general course of the claim is from East to West, and said claim is located within |
| ,,,, quarter(s) of Section(s), Township 8S, Range 28E, |
| GSRB&M, Graham County, Arizona. |
| This claim is 1500 feet in length and 600 feet in width. |
| This Notice of Location is posted on the center line of the claim. |
| The claim runs from the location monument on which this notice is posted /O feet in a E'ly |
| direction to the East end line and 1490 feet in a W'ly direction to the West end line. The claim |
| boundaries are marked by six monuments, one at each corner and one at the center of each end line. The |
| location monument on which this notice is posted is situated within Section, Township 8S, |
| Range 28E, GSRB&M, Graham County, Arizona, and is approximately 3,900 feet South and |
| 1,490 feet East from the NE corner of Section 32, Township 8S, Range 28E, GSRB&M, Graham |
| County, Arizona. |
| The undersigned claims the ground as depicted on the map which is attached to a copy of this |
| Notice of Location filed in the office of the County Recorder, Graham County, Safford, Arizona. |
| The claim has been monumented in accordance with State and Federal law. Corner and location |
| monuments are substantial posts projecting at least four feet above the ground. |
| Located, dated, and posted on the ground this $\frac{16TH}{}$ day of <u>FEBRUARY</u> , 2008. |
| |
| Millrock Alaska LLC (Owner) |
| |
| By(Agent) |
| Minex Exploration |

| 32 2,790 \$ 3,300 \$ 3,00 \$ 4,500 \$ | 63.6 | POSTALIZATION OF THE POSTALIZA | 18 4 1 7 9 18 4 1 7 9 18 2 1 8 5 18 2 1 8 5 | 34 208 209 |
|---|------------------------------------|--|--|---|
| 5,100 s 00 s 6,300 s 6,900 s 5,7500 s | 65 66 3465 66 67 68 | 1207-121 | 136 - 189 136 - 189 190 - 193 194 - 195 | 2 6 2 2 2 2 2 2 2 2 2 2 2 2 2 2 2 2 2 2 |
| SCALE 1 inch = 2,000' R 2 | 8 E, G | 8 3,010 E 8 3,010 E 8 SRM | 5,990' E 6,010' E | 8,990'E |

All SLICK Location Monuments are tied to the NE Corner of Section 32, T 8 S - R 28 E, G & SRM, Graham County, AZ.

All SLICK Claims are 600' X 1,500' except SLICK 51,52 and 90, which are 300' X 1,500'.



Millrock Alaska LLC III West 16th Avenue Bristol Bay Building, 3rd Floor Anchorage, AK 99501

- = Location Monument
- ## Claim Corner/End Center Monument

 ALL MONUMENTS ARE SUBSTANTIAL

 POSTS, 4' ABOVE GROUND.

Attached To And RECEIVED HAZ STATE OF EACH PROPERTY OF SLICK 63 Location Notice Page 2 Of 2

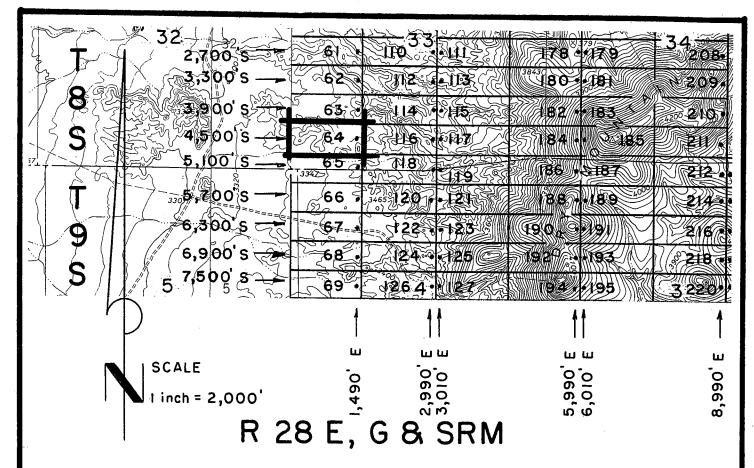
2008-03267 Pase 1 of 2 Requested By: XPLORE, LLC Wends John, Graham Counts Recorder 04-25-2008 09:14 AM Recordins Fee \$13.00



ARIZONA NOTICE OF LOCATION (Lode Claim)

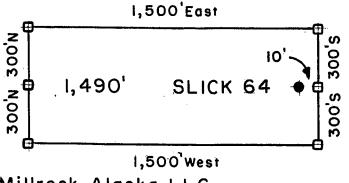
7008 APR 28 PHOENIX, ARIZONA ٥. 23

| NOTICE IS HEREBY GIVEN THAT MILLROCK ALASKA LLC, whose mailing address is 111 West |
|---|
| 16 th Avenue, Bristol Bay Building, 3 rd Floor, Anchorage, AK 99501, by its undersigned agent, makes this |
| location of the SLICK 64 lode mining claim, in the Unknown Mining District, Graham |
| County, Arizona. |
| The general course of the claim is from East to West, and said claim is located within, |
| ,, 5w, quarter(s) of Section(s) 33 , Township 8S, Range 28E, |
| GSRB&M, Graham County, Arizona. |
| This claim is 1500 feet in length and 600 feet in width. |
| This Notice of Location is posted on the center line of the claim. |
| The claim runs from the location monument on which this notice is posted/O feet in a E'ly |
| direction to the East end line and 1490 feet in a W'ly direction to the West end line. The claim |
| boundaries are marked by six monuments, one at each corner and one at the center of each end line. The |
| location monument on which this notice is posted is situated within Section 33 , Township 8S, |
| Range 28E, GSRB&M, Graham County, Arizona, and is approximately 4,500 feet South and |
| 1490 feet East from the NE corner of Section 32, Township 8S, Range 28E, GSRB&M, Graham |
| County, Arizona. |
| The undersigned claims the ground as depicted on the map which is attached to a copy of this |
| Notice of Location filed in the office of the County Recorder, Graham County, Safford, Arizona. |
| The claim has been monumented in accordance with State and Federal law. Corner and location |
| monuments are substantial posts projecting at least four feet above the ground. |
| Located, dated, and posted on the ground thislot day of _FEBRUARY, 2008. |
| |
| Millrock Alaska LLC (Owner) |
| \mathcal{L} |
| By(Agent) |
| Minex Exploration |



All SLICK Location Monuments are tied to the NE Corner of Section 32, T 8 S - R 28 E, G & SRM, Graham County, AZ.

All SLICK Claims are 600' X 1,500' except SLICK 51,52 and 90, which are 300' X 1,500'.



Millrock Alaska LLC III West 16th Avenue Bristol Bay Building, 3rd Floor Anchorage, AK 99501

- = Location Monument
- □ = Claim Corner/End Center Monument
 ALL MONUMENTS ARE SUBSTANTIAL
 POSTS, 4'ABOVE GROUND.

Attached To And RECEIVED Made A Part ARICA Notice Page 2 Of 2

2002)3268

Page 1 of 2 Requested Ba: XPLORE, LLC

Wenda John: Graham Counta Recorder 04-25-2008 09:14 AM Recordina Fee \$13.00



ARIZONA NOTICE OF LOCATION (Lode Claim)

PHOENIX, ARIZO

| The miles |
|---|
| NOTICE IS HEREBY GIVEN THAT MILLROCK ALASKA LLC, whose mailing address is 111 West |
| 16 th Avenue, Bristol Bay Building, 3 rd Floor, Anchorage, AK 99501, by its undersigned agent, makes this |
| location of the SLICK State lode mining claim, in the Unknown Mining District, Graham |
| County, Arizona. |
| The general course of the claim is from East to West, and said claim is located within, |
| 5w, Nw, NE, quarter(s) of Section(s) 33, 4, 5, Township 8S, Range 28E, |
| GSRB&M, Graham County, Arizona. 4T95-R28 E |
| This claim is 1500 feet in length and 600 feet in width. |
| This Notice of Location is posted on the center line of the claim. |
| The claim runs from the location monument on which this notice is posted/O feet in a E'ly |
| direction to the East end line and feet in a W'ly direction to the West end line. The claim |
| boundaries are marked by six monuments, one at each corner and one at the center of each end line. The |
| location monument on which this notice is posted is situated within Section, Township 8S, |
| Range 28E, GSRB&M, Graham County, Arizona, and is approximately 5,100 feet South and |
| 1,490 feet East from the NE corner of Section 32, Township 8S, Range 28E, GSRB&M, Graham |
| County, Arizona. |
| The undersigned claims the ground as depicted on the map which is attached to a copy of this |
| Notice of Location filed in the office of the County Recorder, Graham County, Safford, Arizona. |
| The claim has been monumented in accordance with State and Federal law. Corner and location |
| monuments are substantial posts projecting at least four feet above the ground. |
| Located, dated, and posted on the ground this day ofFEBRUARY_, 2008. |
| |

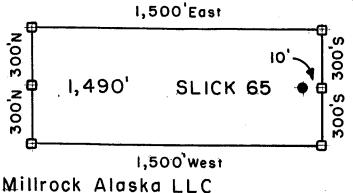
Millrock Alaska LLC (Owner)

By Minex Exploration (Agent)

| 72 111 - 1 | 250015 | | | | |
|---------------------------------------|-------------|---|------------------|-------|--|
| 2,700 \$ 2,700 | | PO. STUZE | 78 479 | 34 | |
| 3,300°s — | ~62° | ma seits | 3843180-78 | 309 | |
| 00' s | 63: | 114747 | 82 4 93 | 200 | |
| S S S S S S S S S S S S S S S S S S S | 64 4 | 216 30 167 | \$784 II 385 | | |
| 5,100 S | 33420 2 000 | N8) 4 4 5 6 6 6 6 6 6 6 6 6 6 6 6 6 6 6 6 6 | 188 187 | | |
| 3300 00 S | 66 3465 | 1207-121 | 118671-189 | 214 | |
| 6,300 s | 67 | 122-1-125 | (190,C) | 2167 | |
| 6,900's | 68 | 124-0-125 | | § 218 | |
| 5 7,500 8 | 69 | 264 | 94 - 195 | 3220 | |
| rD | 1 | 11 | †† | 1 | |
| SCALE | ш | <u>.</u> ப | шш | Li. | |
| | 490, | .010 | 5,990' 6,010' | ,066, | |
| 1 inch = 2,000' | | 9, w | ت م. م. | 8,9 | |
| R 28 E, G & SRM | | | | | |

All SLICK Location Monuments are tied to the NE Corner of Section 32, T 8 S - R 28 E, G & SRM, Graham County, AZ.

All SLICK Claims are 600' X 1,500' except SLICK 51,52 and 90, which are 300' X 1,500'.



Millrock Alaska LLC
III West 16th Avenue
Bristol Bay Building, 3rd Floor
Anchorage, AK 99501

- = Location Monument
- ## = Claim Corner/End Center Monument

 ALL MONUMENTS ARE SUBSTANTIAL

 POSTS, 4' ABOVE_GROWND.

Attached To And 28 ATTACHED Made A Part of Shirt of Shirt

2008 3269
Pase 1 of 2
Requested By: XPLORE, LLC
Wendy John, Graham County Recorder
04-25-2008 09:14 AM Recording Fee \$13.00



ARIZONA NOTICE OF LOCATION (Lode Claim)

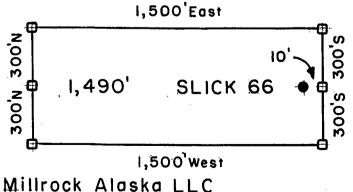
PHOENIX, ARIZONA -0

Ву Minex Exploration (Agent)

| 150 AVA - 124 (1 A A A A A A A A A A A A A A A A A A |) | | | صني حدد | | |
|---|-----------|---------------|-----------------|----------|--|--|
| 32 | 6 | PO CONTRACTOR | 78479 | 34 | | |
| 3:300°s — | 62 | 112:113 | 3843 80 • JB | 209 | | |
| Q Q Q Q Q Q Q Q Q Q Q Q Q Q Q Q Q Q Q | 63: | | 82 1 83 | 4200 200 | | |
| S S 3 3 3 3 3 3 3 3 3 3 | 64 | 16 30547 | 84 - 385 | | | |
| 5,00 S | 3342 | N8 1995 | 786 · \$187 | | | |
| 3305 200 S - | 66 7 3465 | 1307-1215 | 1789-1189 | 214 | | |
| 6,300's (6,900's | 68 | 122 1-123 | | | | |
| 5 7,500 s | 3 10 0 C | 264 25 | | 2 218 | | |
| | | 204 | | 35 | | |
| ' D | 1 | 11 | † † | 1 | | |
| | ш | ய ய | ப ப | ш | | |
| SCALE inch = 2,000' | 490, | ,010 ,010 | ,010 | 8,990' | | |
| | | ี | ი ი ი | ω̈́ | | |
| R 28 E, G & SRM | | | | | | |

All SLICK Location Monuments are tied to the NE Corner of Section 32, T 8 S - R 28 E, G & SRM, Graham County, AZ.

All SLICK Claims are 600' X 1,500' except SLICK 51,52 and 90, which are 300' X 1,500'.



Millrock Alaska LLC
III West 16th Avenue
Bristol Bay Building, 3rd Floor
Anchorage, AK 99501

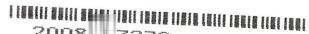
- = Location Monument
- □ = Claim Corner/End Center Monument
 ALL MONUMENTS ARE SUBSTANTIAL
 POSTS, 4'ABOVE GROUND.

Attached To And AZ STATE AND AZ STATE NOTICE

SLICK 66 Location Notice

Page 2 Of 2

(Agent)



2008 3270
Pase 1 of 2
Requested By: XPLORE, LLC
Wendy John, Graham County Recorder
04-25-2008 09:14 AM Recording Fee \$13.00



ARIZONA NOTICE OF LOCATION (Lode Claim)

PHOENIX, ARIZONA

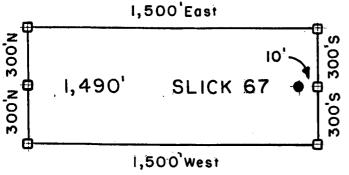
| NOTICE IS HEREBY GIVEN THAT MILLROCK ALASKA LLC, whose mailing address is 111 West |
|---|
| 16 th Avenue, Bristol Bay Building, 3 rd Floor, Anchorage, AK 99501, by its undersigned agent, makes this |
| location of the SLICK Lode mining claim, in the Unknown Mining District, Graham |
| County, Arizona. |
| The general course of the claim is from East to West, and said claim is located within |
| , NE, NW, quarter(s) of Section(s) 5,4, Township 9S, Range 28E, |
| GSRB&M, Graham County, Arizona. |
| This claim is 1500 feet in length and 600 feet in width. |
| This Notice of Location is posted on the center line of the claim. |
| The claim runs from the location monument on which this notice is posted/O feet in a E'ly |
| direction to the East end line and 1,490 feet in a W'ly direction to the West end line. The claim |
| boundaries are marked by six monuments, one at each corner and one at the center of each end line. The |
| location monument on which this notice is posted is situated within Section, Township 9S, |
| Range 28E, GSRB&M, Graham County, Arizona, and is approximately <u>6,300</u> feet South and |
| 1490 feet East from the NE corner of Section 32, Township 8S, Range 28E, GSRB&M, Graham |
| County, Arizona. |
| The undersigned claims the ground as depicted on the map which is attached to a copy of this |
| Notice of Location filed in the office of the County Recorder, Graham County, Safford, Arizona. |
| The claim has been monumented in accordance with State and Federal law. Corner and location |
| monuments are substantial posts projecting at least four feet above the ground. |
| Located, dated, and posted on the ground this day of FERRUARY_, 2008. |
| Millrock Alaska LLC (Owner) |
| Millrock Alaska LLC (Owner) |

Minex Exploration

| | 1 11 11 11 11 11 | V | | | | |
|---------------------------------------|------------------|--|----------------------------|-------------|--|--|
| 32.790 S E | 61 | FO STATES | 1 1 1 1 1 1 1 1 1 1 | 34208 | | |
| 3,300°s — | ~ 62 h | WE GENERAL | 3843 80 - 181 | | | |
| go's | 5 63 :8 | 1 147/19 15 | 182 - 183 | 4200 200 | | |
| S S S S S S S S S S S S S S S S S S S | 64 | 216 00 1407 | 184 - 185 | | | |
| 5,00 S | 3342 2 N | N8 2 4 5 5 5 5 5 5 5 5 5 5 5 5 5 5 5 5 5 5 | B6 - 187 | | | |
| 330% - 00°S | 66 | 1207-121 | 1867-189 | 234 | | |
| 9 6,300 s | 67=4 | 122-1-123 | 190,099 | 7216 | | |
| 6,9 00's | 68 | 12400 - 1250 | | \$ 218 | | |
| 5 7,500 8 | 69 | 264 | 94 +195 | 3200 | | |
| r D | † | 11 | † † | 1 | | |
| | W | шш | பு ப | ш | | |
| SCALE 1 inch = 2,000' | ,490 | ,990, | 5,990' | ,066,8 | | |
| R 28 E, G & SRM | | | | | | |

All SLICK Location Monuments are tied to the NE Corner of Section 32, T 8 S - R 28 E, G & SRM, Graham County, AZ.

All SLICK Claims are 600' X 1,500' except SLICK 51,52 and 90, which are 300' X 1,500'.



Millrock Alaska LLC III West 16th Avenue Bristol Bay Building, 3rd Floor Anchorage, AK 99501

- = Location Monument
- □ = Claim Corner/End Center Monument
 ALL MONUMENTS ARE SUBSTANTIAL
 POSTS, 4'ABOVE GROUND.

Attached To And RECEIVED AND AZ STATE OF A SLICK 67 Logation Notice Page 2 Of 2

2008-U3271

Page 1 of 2 Requested By: XPLORE, LLC Wends John, Graham Counts Recorder 04-25-2008 09:14 AM Recordins Fee \$13.00



ARIZONA NOTICE OF LOCATION (Lode Claim)

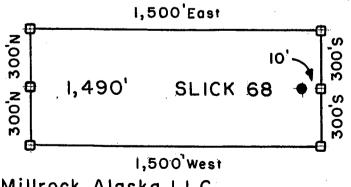
٥. NOTICE IS HEREBY GIVEN THAT MILLROCK ALASKA LLC, whose mailing address is 111 West

| 16 th Avenue, Bristol Bay Building, 3 rd Floor, Anchorage, AK 99501, by its undersigned agent, makes this |
|---|
| location of the SLICK Lode mining claim, in the Unknown Mining District, Graham |
| County, Arizona. |
| The general course of the claim is from East to West, and said claim is located within |
| , <u>NE</u> , <u>NW</u> , quarter(s) of Section(s) <u>5, 4</u> , Township 9S, Range 28E, |
| GSRB&M, Graham County, Arizona. |
| This claim is 1500 feet in length and 600 feet in width. |
| This Notice of Location is posted on the center line of the claim. |
| The claim runs from the location monument on which this notice is posted/O feet in a E'ly |
| direction to the East end line and $1,490$ feet in a W'ly direction to the West end line. The claim |
| boundaries are marked by six monuments, one at each corner and one at the center of each end line. The |
| location monument on which this notice is posted is situated within Section, Township 9S, |
| Range 28E, GSRB&M, Graham County, Arizona, and is approximately <u> </u> |
| 1490 feet East from the NE corner of Section 32, Township 8S, Range 28E, GSRB&M, Graham |
| County, Arizona. |
| The undersigned claims the ground as depicted on the map which is attached to a copy of this |
| Notice of Location filed in the office of the County Recorder, Graham County, Safford, Arizona. |
| The claim has been monumented in accordance with State and Federal law. Corner and location |
| monuments are substantial posts projecting at least four feet above the ground. |
| Located, dated, and posted on the ground thislot_TH day of _FEBRUARY , 2008. |
| |
| Millrock Alaşka LLÇ (Owner) |
| |
| By(Agent) |
| Minex Exploration |

| 32 | 6 | 733 TUES | | 34 |
|-----------------|---------|--------------|------------------|--------------|
| 3,300°s — | 62 | 112:0-113 | 3843 80 - 181 | 209 |
| 3 Qo's | 63: | 147 | 82 983 | 4200 20 10 1 |
| 5,100 s | 64 | 216 | 184 - 185 | |
| 00°s | 3342 | N8 119 Ce | 136 13187 | |
| 3300 S 6,300 S | 66 3465 | 1225 | 90.999 | 214 |
| 6,900's | 68 | | | 8218 |
| S / 5 7500 8 | 69 | 264 | 195 | 3220 |
| \square | † | 11 | <u>††</u> | 1 |
| | ш | шш | ш ш | Ш |
| SCALE | -06 | .010 .010 | ,010 | 1,066,8 |
| 1 inch = 2,000' | 4, | 2, v. | 0, 0, | ω, |
| R 28 E, G & SRM | | | | |

All SLICK Location Monuments are tied to the NE Corner of Section 32, T 8 S - R 28 E, G & SRM, Graham County, AZ.

All SLICK Claims are 600' X 1,500' except SLICK 51,52 and 90, which are 300' X 1,500'.



Millrock Alaska LLC
III West 16th Avenue
Bristol Bay Building, 3rd Floor
Anchorage, AK 99501

- = Location Monument
- ## = Claim Corner/End Center Monument

 ALL MONUMENTS ARE SUBSTANTIAL

 POSTS, 4 ABOVE GROUND

Attached To And A Part of A Part of

(Agent)

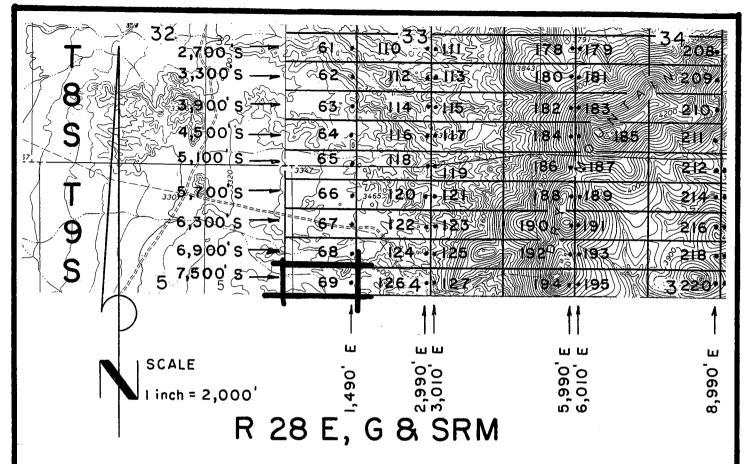
2008 3272
Pase 1 of 2
Requested By: XPLORE, LLC
Wendy John, Graham County Recorder
04-25-2008 09:14 AM Recording Fee \$13.00



ARIZONA NOTICE OF LOCATION (Lode Claim)

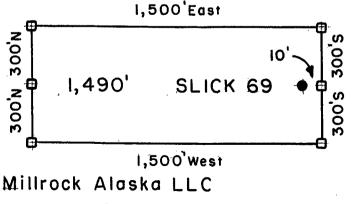
PHOENIX, ARIZONA

| NOTICE IS HEREBY GIVEN THAT MILLROCK ALASKA LLC, whose mailing address is 111 West |
|---|
| 16 th Avenue, Bristol Bay Building, 3 rd Floor, Anchorage, AK 99501, by its undersigned agent, makes this |
| location of the SLICK lode mining claim, in the Unknown Mining District, Graham |
| County, Arizona. |
| The general course of the claim is from East to West, and said claim is located within, |
| , NE45E, NW 45W, quarter(s) of Section(s) 5, 4, Township 9S, Range 28E, |
| GSRB&M, Graham County, Arizona. |
| This claim is 1500 feet in length and 600 feet in width. |
| This Notice of Location is posted on the center line of the claim. |
| The claim runs from the location monument on which this notice is posted feet in a E'ly |
| direction to the East end line and 1490 feet in a W'ly direction to the West end line. The claim |
| boundaries are marked by six monuments, one at each corner and one at the center of each end line. The |
| location monument on which this notice is posted is situated within Section, Township 9S, |
| Range 28E, GSRB&M, Graham County, Arizona, and is approximately 7,500 feet South and |
| 1,490 feet East from the NE corner of Section 32, Township 8S, Range 28E, GSRB&M, Graham |
| County, Arizona. |
| The undersigned claims the ground as depicted on the map which is attached to a copy of this |
| Notice of Location filed in the office of the County Recorder, Graham County, Safford, Arizona. |
| The claim has been monumented in accordance with State and Federal law. Corner and location |
| monuments are substantial posts projecting at least four feet above the ground. |
| Located, dated, and posted on the ground this day of _FEBRUARY_, 2008. |
| Millrock Alaska LLC (Owner) |
| |



All SLICK Location Monuments are tied to the NE Corner of Section 32, T 8 S - R 28 E, G & SRM, Graham County, AZ.

All SLICK Claims are 600' X 1,500' except SLICK 51,52 and 90, which are 300' X 1,500'.



Millrock Alaska LLC
III West 16th Avenue
Bristol Bay Building, 3rd Floor
Anchorage, AK 99501

- = Location Monument
- # = Claim Corner/End Center Monument

 ALL MONUMENTS ARE SUBSTANTIAL

 POSTS, 4' ABOVE GROUND.

Attached To And 28 STATE OF Notice Page 2 Of 2

2008 3273 Page 1 = 3273

Requested Bu: XPLORE, LLC Wendu John, Graham Countu Recorder 04-25-2008 09:14 AM Recordina Fee \$13.00



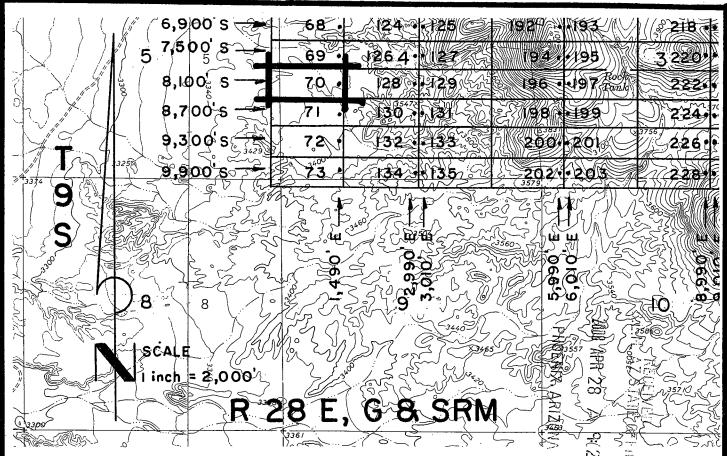
ARIZONA NOTICE OF LOCATION (Lode Claim)

PHOENIX, ARIZONA D

| NOTICE IS HEREBY GIVEN THAT MILLROCK ALASKA LLC, whose mailing address is 111 West |
|---|
| 16 th Avenue, Bristol Bay Building, 3 rd Floor, Anchorage, AK 99501, by its undersigned agent, makes this |
| location of the SLICK lode mining claim, in the Unknown Mining District, Graham |
| County, Arizona. |
| The general course of the claim is from East to West, and said claim is located within |
| , $5E$, 5ω , quarter(s) of Section(s) $5,4$, Township 9S, Range 28E, |
| GSRB&M, Graham County, Arizona. |
| This claim is 1500 feet in length and 600 feet in width. |
| This Notice of Location is posted on the center line of the claim. |
| The claim runs from the location monument on which this notice is posted feet in a E'ly |
| direction to the East end line and 1490 feet in a W'ly direction to the West end line. The claim |
| boundaries are marked by six monuments, one at each corner and one at the center of each end line. The |
| location monument on which this notice is posted is situated within Section, Township 9S, |
| Range 28E, GSRB&M, Graham County, Arizona, and is approximately 8,100 feet South and |
| 1,490 feet East from the NE corner of Section 32, Township 8S, Range 28E, GSRB&M, Graham |
| County, Arizona. |
| The undersigned claims the ground as depicted on the map which is attached to a copy of this |
| Notice of Location filed in the office of the County Recorder, Graham County, Safford, Arizona. |
| The claim has been monumented in accordance with State and Federal law. Corner and location |
| monuments are substantial posts projecting at least four feet above the ground. |
| Located, dated, and posted on the ground this 7 TH day ofFEBRVARY, 2008. |
| Millrock Alaska LLC (Owner) |

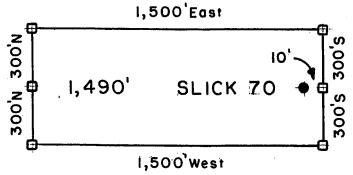
Minex Exploration

(Agent)



All SLICK Location Monuments are tied to the NE Corner of Section 32, T 8 S - R 28 E, G & SRM, Graham County, AZ.

All SLICK Claims are 600' X 1,500' except SLICK 51,52 and 90, which are 300' X 1,500'.



Millrock Alaska LLC III West 16th Avenue Bristol Bay Building, 3rd Floor Anchorage, AK 99501 = Location Monument

□ = Claim Corner/End Center Monument
 ALL MONUMENTS ARE SUBSTANTIAL
 POSTS, 4' ABOVE GROUND.

Attached To And Made A Part Of SLICK 70 Location Notice Page 2 Of 2

(Agent)

2008-03274
Pase 1 of 2
Requested Bs: XPLORE, LLC Wendy John, Graham County Recorder 04-25-2008 09:14 AM Recording Fee \$13.00



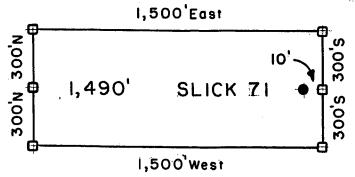
ARIZONA NOTICE OF LOCATION (Lode Claim)

PHOENIX, ARIZONA D -0 2

| NOTICE IS HEREBY GIVEN THAT MILLROCK ALASKA LLC, whose mailing address is 111 West |
|---|
| 16 th Avenue, Bristol Bay Building, 3 rd Floor, Anchorage, AK 99501, by its undersigned agent, makes this |
| location of the SLICK lode mining claim, in the Unknown Mining District, Graham |
| County, Arizona. |
| The general course of the claim is from East to West, and said claim is located within, |
| , <u>5E</u> , <u>5</u> w, quarter(s) of Section(s) <u>5</u> , <u>4</u> , Township 9S, Range 28E, |
| GSRB&M, Graham County, Arizona. |
| This claim is 1500 feet in length and 600 feet in width. |
| This Notice of Location is posted on the center line of the claim. |
| The claim runs from the location monument on which this notice is posted feet in a E'ly |
| direction to the East end line and 1.490 feet in a W'ly direction to the West end line. The claim |
| boundaries are marked by six monuments, one at each corner and one at the center of each end line. The |
| location monument on which this notice is posted is situated within Section, Township 9S, |
| Range 28E, GSRB&M, Graham County, Arizona, and is approximately 8,700 feet South and |
| 1,490 feet East from the NE corner of Section 32, Township 8S, Range 28E, GSRB&M, Graham |
| County, Arizona. |
| The undersigned claims the ground as depicted on the map which is attached to a copy of this |
| Notice of Location filed in the office of the County Recorder, Graham County, Safford, Arizona. |
| The claim has been monumented in accordance with State and Federal law. Corner and location |
| monuments are substantial posts projecting at least four feet above the ground. |
| Located, dated, and posted on the ground this 17 TH day of _FEBRUARY_, 2008. |
| Millrock Alaska LLC (Owner) |

| 1 / ((// (6,9)00 s | 16-60-11 | A NO WEST AND WELL COMMEN | | 1//072747 |
|---------------------|----------|---------------------------|--|-------------|
| | | | | |
| 5 7,500' 5 | 69 | 264 | 193 | 3220 |
| 8,100 s | 7.0 | 128 7 29 | 96 497 | 222. |
| 8,700's | 71 . | 302. | 37 98 199 | 224. |
| 9,300 S | 7,2 | 132 | 7 200 201 | 226 |
| 9,900 s | 743 | 134 135 | 2021-203 | 7/228 |
| 9 | | | 3579 0 G S C PN / N | |
| S | | | 35602 W 10 10 10 10 10 10 10 10 10 10 10 10 10 | |
| 8 8 8 | 4. | 9000 | 60 | |
| | | 3440 | | 10 |
| SCALE 2,000' | | | | 35710 |
| R | 28 E, | G8 SRN | | |
| | 3361 | 70-7 _9 | N S S S S S S S S S S S S S S S S S S S | Sing of the |

All SLICK Location Monuments are tied to the NE Corner of Section 32, T 8 S - R 28 E, G & SRM, Graham County, AZ.
All SLICK Claims are 600' X 1,500' except SLICK 51,52 and 90, which are 300' X 1,500'.



Millrock Alaska LLC III West 16th Avenue Bristol Bay Building, 3rd Floor Anchorage, AK 99501

- = Location Monument
- □ = Claim Corner/End Center Monument
 ALL MONUMENTS ARE SUBSTANTIAL
 POSTS, 4' ABOVE GROUND.

Attached To And
Made A Part Of
SLICK 71 Location Notice
Page 2 Of 2

2008-03275
Pase 1 of 2
Requested Bs: XPLORE, LLC
Wends John, Graham Counts Recorder



Requested By: XPLORE, LLC Wendy John, Graham County Recorder 04-25-2008 09:14 AM Recording Fee \$13.00

ARIZONA NOTICE OF LOCATION (Lode Claim)

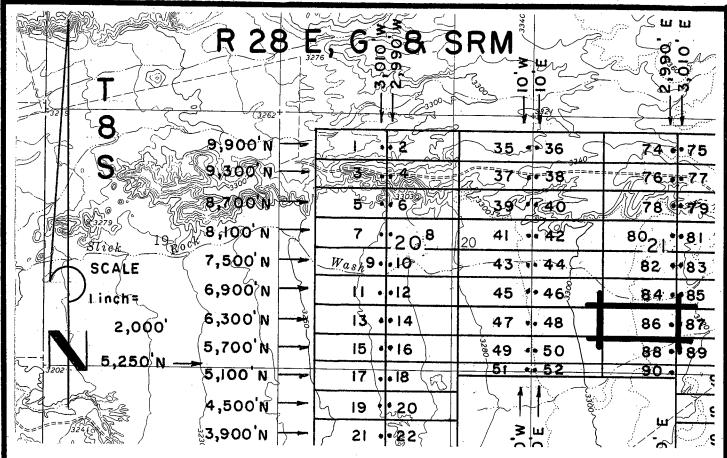
NOTICE IS HEREBY GIVEN THAT MILLROCK ALASKA LLC, whose mailing address is 111 West

B.L.M. AZ STATE OFFICE

2000 APR 28 A 9: 25

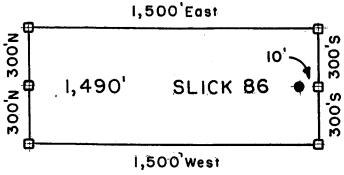
PHOENIX, ARIZONA

| 16 th Avenue, Bristol Bay Building, 3 rd Floor, Anchorage, AK 99501, by its undersigned agent, makes this |
|---|
| location of the SLICK 86 lode mining claim, in the Unknown Mining District, Graham |
| County, Arizona. |
| The general course of the claim is from East to West, and said claim is located within |
| , <u>Sw45E</u> , quarter(s) of Section(s) <u>Z/</u> , Township 8S, Range 28E, |
| GSRB&M, Graham County, Arizona. |
| This claim is 1500 feet in length and 600 feet in width. |
| This Notice of Location is posted on the center line of the claim. |
| The claim runs from the location monument on which this notice is posted feet in a E'ly |
| direction to the East end line and 1490 feet in a W'ly direction to the West end line. The claim |
| boundaries are marked by six monuments, one at each corner and one at the center of each end line. The |
| location monument on which this notice is posted is situated within Section, Township 8S, |
| Range 28E, GSRB&M, Graham County, Arizona, and is approximately 6,300 feet North and |
| Z,990 feet East from the NE corner of Section 32, Township 8S, Range 28E, GSRB&M, Graham |
| County, Arizona. |
| The undersigned claims the ground as depicted on the map which is attached to a copy of this |
| Notice of Location filed in the office of the County Recorder, Graham County, Safford, Arizona. |
| The claim has been monumented in accordance with State and Federal law. Corner and location |
| monuments are substantial posts projecting at least four feet above the ground. |
| Located, dated, and posted on the ground this |
| |
| Millrock Alaska LJC (Owner) |
| \mathcal{A} |
| By(Agent) |
| Minex Exploration |



All SLICK Location Monuments are tied to the NE Corner of Section 32, T 8 S - R 28 E, G & SRM, Graham County, AZ.

All SLICK Claims are 600' X 1,500' except SLICK 51,52 and 90, which are 300' X 1,500'.



Millrock Alaska LLC
III West 16th Avenue
Bristol Bay Building, 3rd Floor
Anchorage, AK 99501

= Location Monument

= Claim Corner/End Center Monument
ALL MONUMENTS ARE SUBSTANTIAL
POSTS, 4' ABOVE GROUND.

Attached ToRAnd TARE Made A Part Of SLICK 86 Location Notice Page 2 Of 2

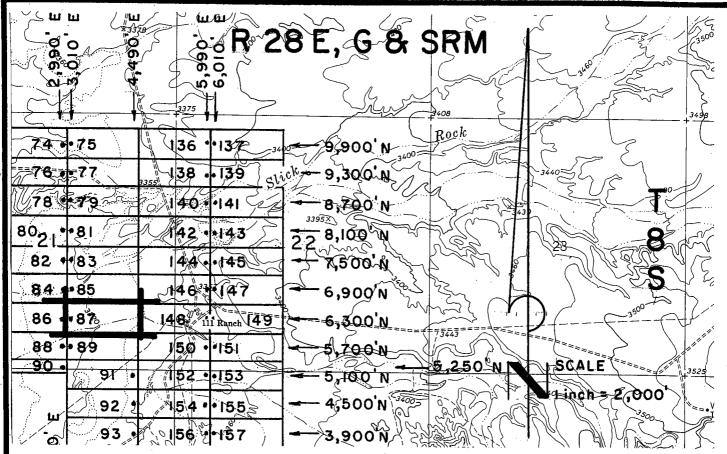
2008-03276
Page 1 of 2
Requested By: XPLORE, LLC Wendy John, Graham County Recorder 04-25-2008 09:14 AM Recording Fee \$13.00



ARIZONA NOTICE OF LOCATION (Lode Claim)

٠. NOTICE IS HEREBY GIVEN THAT MILL ROCK ALASKA LLC, whose mailing address is \$11 West

| TO THE TO THE TENT OF THE |
|---|
| 16 th Avenue, Bristol Bay Building, 3 rd Floor, Anchorage, AK 99501, by its undersigned agent, makes this |
| location of the SLICK 87 lode mining claim, in the Unknown Mining District, Graham |
| County, Arizona. |
| The general course of the claim is from East to West, and said claim is located within |
| ,, <u>5E</u> , quarter(s) of Section(s) <u>Z /</u> , Township 8S, Range 28E, |
| GSRB&M, Graham County, Arizona. |
| This claim is 1500 feet in length and 600 feet in width. |
| This Notice of Location is posted on the center line of the claim. |
| The claim runs from the location monument on which this notice is posted 1490 feet in a E'ly |
| direction to the East end line and feet in a W'ly direction to the West end line. The claim |
| boundaries are marked by six monuments, one at each corner and one at the center of each end line. The |
| location monument on which this notice is posted is situated within SectionZ /, Township 8S, |
| Range 28E, GSRB&M, Graham County, Arizona, and is approximately <u>6,300</u> feet North and |
| 3010 feet East from the NE corner of Section 32, Township 8S, Range 28E, GSRB&M, Graham |
| County, Arizona. |
| The undersigned claims the ground as depicted on the map which is attached to a copy of this |
| Notice of Location filed in the office of the County Recorder, Graham County, Safford, Arizona. |
| The claim has been monumented in accordance with State and Federal law. Corner and location |
| monuments are substantial posts projecting at least four feet above the ground. |
| Located, dated, and posted on the ground this |
| |
| Millrock, Alaska LLC (Owner) |
| |
| By(Agent) |

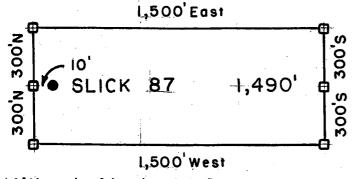


SLICK 13-34, et al Lode Claims - Located February 14-18, 2008

Graham County, AZ

All SLICK Location Monuments are tied to the NE Corner of Section 32, T 8 S - R 28 E, G & SRM, Graham County, AZ.

All SLICK Claims are 600' X 1,500' except SLICK 51,52 and 90, which are 300' X 1,500'.



Millrock Alaska LLC
III West 16th Avenue
Bristol Bay Building, 3rd Floor
Anchorage, AK 99501

= Location Monument

= Claim Corner/End Center Monument

ALL MONUMENTS ARE SUBSTANTIAL

POSTS, 4' ABOVE GROUND.

Attached To And AZ STATE Notice

SLICK_87 Location Fig.

Page 2 Of 2^N 28

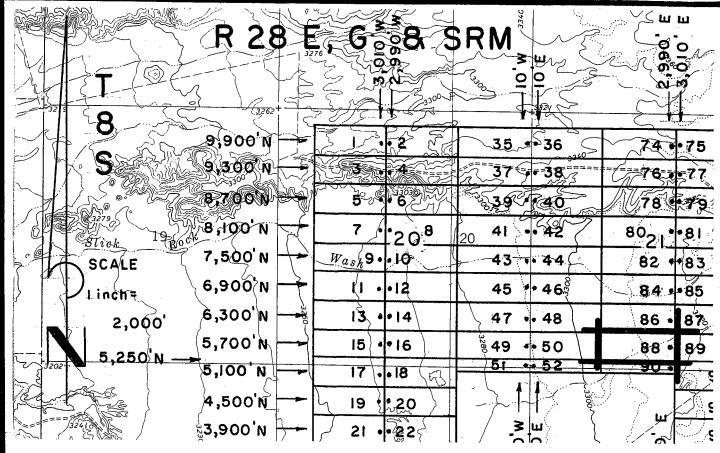
2008-03277
Pase 1 of 2
Requested By: XPLORE, LLC
Wendy John, Graham County Recorder
04-25-2008 09:14 AM Recording Fee \$13.00



ARIZONA NOTICE OF LOCATION (Lode Claim)

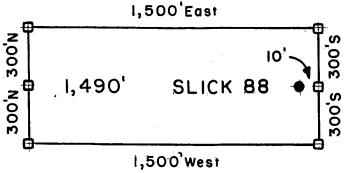
PHOENIX, ARIZONA D <u>.</u>

| NOTICE IS HEREBY GIVEN THAT MILLROCK ALASKA LLC, whose mailing address is 111 West |
|---|
| 16 th Avenue, Bristol Bay Building, 3 rd Floor, Anchorage, AK 99501, by its undersigned agent, makes this |
| location of the SLICK 88 lode mining claim, in the Unknown Mining District, Graham |
| County, Arizona. |
| The general course of the claim is from East to West, and said claim is located within, |
| , <u>Sw 45 F</u> , quarter(s) of Section(s) <u>Z/</u> , Township 8S, Range 28E, |
| GSRB&M, Graham County, Arizona. |
| This claim is 1500 feet in length and 600 feet in width. |
| This Notice of Location is posted on the center line of the claim. |
| The claim runs from the location monument on which this notice is posted/O feet in a E'ly |
| direction to the East end line and 1490 feet in a W'ly direction to the West end line. The claim |
| boundaries are marked by six monuments, one at each corner and one at the center of each end line. The |
| location monument on which this notice is posted is situated within Section, Township 8S, |
| Range 28E, GSRB&M, Graham County, Arizona, and is approximately 5,700 feet North and |
| Z,990 feet East from the NE corner of Section 32, Township 8S, Range 28E, GSRB&M, Graham |
| County, Arizona. |
| The undersigned claims the ground as depicted on the map which is attached to a copy of this |
| Notice of Location filed in the office of the County Recorder, Graham County, Safford, Arizona. |
| The claim has been monumented in accordance with State and Federal law. Corner and location |
| monuments are substantial posts projecting at least four feet above the ground. |
| Located, dated, and posted on the ground this day of FEBRUARY_, 2008. |
| |
| Millrock Alaska LLC (Owner) |
| |
| By(Agent) |
| Minex Exploration |
| I |



All SLICK Location Monuments are tied to the NE Corner of Section 32, T 8 S - R 28 E, G & SRM, Graham County, AZ.

All SLICK Claims are 600' X 1,500' except SLICK 51,52 and 90, which are 300' X 1,500'.



Millrock Alaska LLC
III West 16th Avenue
Bristol Bay Building, 3rd Floor
Anchorage, AK 99501

• = Location Monument

= Claim Corner/End Center Monument

ALL MONUMENTS ARE SUBSTANTIAL

POSTS, 4' ABOVE GROUND.

Attached To And RECEIVED Made A Part AD AZ STATED TO THE STATE OF SLICK 88 Location of the Page 2 Of 2

2008- 13278
Pase 1 of 2
Requested By: XPLORE, LLC
Wendy John, Graham County Recorder
04-25-2008 09:14 AM Recordins Fee \$13.00



ARIZONA NOTICE OF LOCATION (Lode Claim)

2008 APR 28 A 9: 25
PHOENIX, ARIZONA

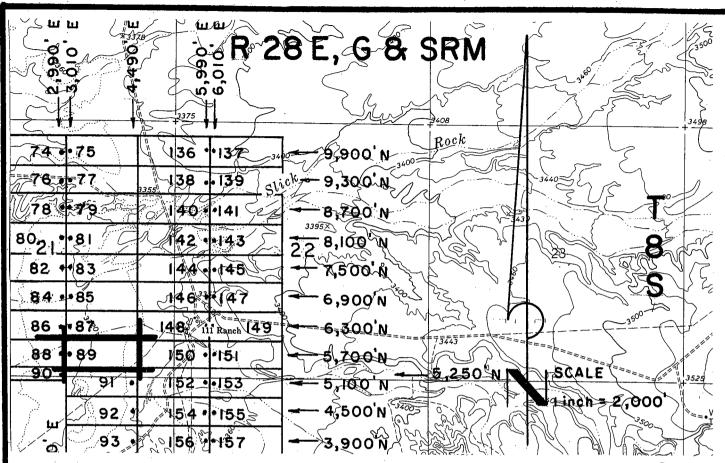
| NOTICE IS HEREBY GIVEN THAT MILLROCK ALASKA LLC, whose mailing address is 111 West |
|---|
| 16 th Avenue, Bristol Bay Building, 3 rd Floor, Anchorage, AK 99501, by its undersigned agent, makes this |
| location of the SLICK 89 lode mining claim, in the Unknown Mining District, Graham |
| County, Arizona. |
| The general course of the claim is from East to West, and said claim is located within |
| ,, <u>5E</u> , quarter(s) of Section(s) <u>Z/</u> , Township 8S, Range 28E, |
| GSRB&M, Graham County, Arizona. |
| This claim is 1500 feet in length and 600 feet in width. |
| This Notice of Location is posted on the center line of the claim. |
| The claim runs from the location monument on which this notice is posted $1,490$ feet in a E'ly |
| direction to the East end line and feet in a W'ly direction to the West end line. The claim |
| boundaries are marked by six monuments, one at each corner and one at the center of each end line. The |
| location monument on which this notice is posted is situated within SectionZ /, Township 8S, |
| Range 28E, GSRB&M, Graham County, Arizona, and is approximately 5,700 feet North and |
| 3010 feet East from the NE corner of Section 32, Township 8S, Range 28E, GSRB&M, Graham |
| County, Arizona. |
| The undersigned claims the ground as depicted on the map which is attached to a copy of this |
| Notice of Location filed in the office of the County Recorder, Graham County, Safford, Arizona. |
| The claim has been monumented in accordance with State and Federal law. Corner and location |
| monuments are substantial posts projecting at least four feet above the ground. |
| Located, dated, and posted on the ground this15 TH day of _FEBRUARY_, 2008. |
| Millrock Alaska LLC (Owner) |

Ву

U 11.

Minex Exploration

(Agent)

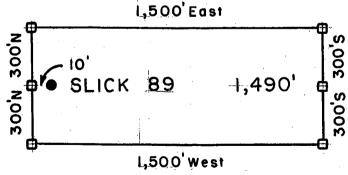


SLICK 13-34, et al Lode Claims - Located February 14-18, 2008

Graham County, AZ

All SLICK Location Monuments are tied to the NE Corner of Section 32, T 8 S - R 28 E, G & SRM, Graham County, AZ.

All SLICK Claims are 600' X 1,500' except SLICK 51,52 and 90, which are 300' X 1,500'.



Millrock Alaska LLC
III West 16th Avenue
Bristol Bay Building, 3rd Floor
Anchorage, AK 99501

● = Location Monument

= Claim Corner/End Center Monument

ALL MONUMENTS ARE SUBSTANTIAL

POSTS, 4' ABOVE GROUND.

Attached To And Alegarian Made A Part of a SLICK_89 Location Notice Page 2 Of 2

2008-03279
Page 1 of 2
Requested By: XPLORE, LLC Wendy John, Graham County Recorder 04-25-2008 09:14 AM Recording Fee \$13.00



ARIZONA NOTICE OF LOCATION (Lode Claim)

PHOENIX, ARIZONA

| NOTICE IS HEREBY GIVEN THAT MILLROCK ALASKA LLC, whose mailing address is 111 West |
|---|
| 16 th Avenue, Bristol Bay Building, 3 rd Floor, Anchorage, AK 99501, by its undersigned agent, makes this |
| location of the SLICK 90 lode mining claim, in the Unknown Mining District, Graham |
| County, Arizona. |
| The general course of the claim is from East to West, and said claim is located within, |
| , <u>5ω¢5E</u> , <u>Nω¢NE</u> , quarter(s) of Section(s) <u>21, 28</u> , Township 8S, Range 28E, |
| GSRB&M, Graham County, Arizona. |
| This claim is 1500 feet in length and 300 feet in width. |
| This Notice of Location is posted on the center line of the claim. |
| The claim runs from the location monument on which this notice is posted/O feet in a E'ly |
| direction to the East end line and 1.490 feet in a W'ly direction to the West end line. The claim |
| boundaries are marked by six monuments, one at each corner and one at the center of each end line. The |
| location monument on which this notice is posted is situated within Section, Township 8S, |
| Range 28E, GSRB&M, Graham County, Arizona, and is approximately 5, 250 feet North and |
| Z,990 feet East from the NE corner of Section 32, Township 8S, Range 28E, GSRB&M, Graham |
| County, Arizona. |
| The undersigned claims the ground as depicted on the map which is attached to a copy of this |
| Notice of Location filed in the office of the County Recorder, Graham County, Safford, Arizona. |
| The claim has been monumented in accordance with State and Federal law. Corner and location |
| monuments are substantial posts projecting at least four feet above the ground. |
| Located, dated, and posted on the ground this day of <u>FEBRUARY</u> , 2008. |
| |
| Millrock Alaska LLC (Owner) |
| |
| By(Agent) |
| Minex/Exploration |

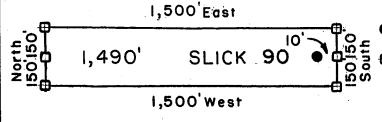
| | The same |
|-------------------|-----------------------------------|
| R 28 | SRM SRM |
| TO | |
| 3213 | 3300 |
| 9,900'N | 35 - 36 74 - 75 |
| 9,300 N | 37 -383 76 -77 |
| B. Company | 5 6 78 79 |
| 19 8 100 N | 7 -208 20 41 -42 802 -81 |
| SCALE 7,500 N | Wash 9 · 10 43 · 44 82 · 83 |
| 1.inch= 6,900 N | (1 · · · 12 45 · · 46 8 84 · · 85 |
| 2,000' 6,300'N | 13 • 14 47 • 48 86 • 87 |
| 5,250 N - 5,700 N | 15 • 16 849 • 50 88 • 89 |
| 5,100 N | 17 . 18 51 . 52 90 - |
| 4,500'N | 19 (20) |
| \$3,900'N | |

SLICK 13-34, et al Lode Claims - Located February 14-18, 2008

Graham County, AZ

All SLICK Location Monuments are tied to the NE Corner of Section 32, T 8 S - R 28 E, G & SRM, Graham County, AZ.

All SLICK Claims are 600' X 1,500' except SLICK 51,52 and 90, which are 300' X 1,500'.



Millrock Alaska LLC III West 16th Avenue Bristol Bay Building, 3rd Floor Anchorage, AK 99501 = Location Monument

= Claim Corner/End Center Monument

ALL MONUMENTS ARE SUBSTANTIAL

POSTS, 4' ABOVE GROUND.

Attached To And AZ STATE AZ STATE AZ STATE OF AZ STATE

details of the control of the contro

2008 3280
Pase 1 of 2
Requested Bs: XPLORE, LLC
Wends John, Graham Counts Recorder
04-25-2008 09:14 AM Recordins Fee \$13.00

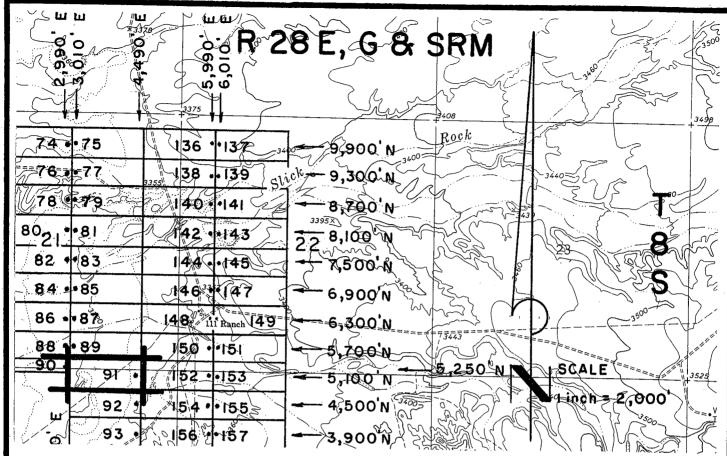


25

ARIZONA NOTICE OF LOCATION (Lode Claim)

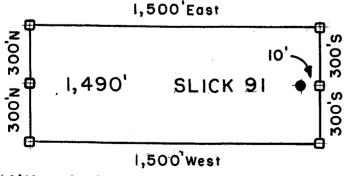
NOTICE IS HEREBY GIVEN THAT MILLROCK ALASKA LLC, whose mailing address is 111 West

| 16" Avenue, Bristol Bay Building, 3" Floor, Anchorage, AK 99501, by its undersigned agent, makes this |
|---|
| location of the SLICK lode mining claim, in the Unknown Mining District, Graham |
| County, Arizona. |
| The general course of the claim is from East to West, and said claim is located within |
| , <u>JE</u> , quarter(s) of Section(s) <u>Z/, Z8</u> , Township 8S, Range 28E, |
| GSRB&M, Graham County, Arizona. |
| This claim is 1500 feet in length and 600 feet in width. |
| This Notice of Location is posted on the center line of the claim. |
| The claim runs from the location monument on which this notice is posted feet in a E'ly |
| direction to the East end line and 1,490 feet in a W'ly direction to the West end line. The claim |
| boundaries are marked by six monuments, one at each corner and one at the center of each end line. The |
| location monument on which this notice is posted is situated within Section |
| Range 28E, GSRB&M, Graham County, Arizona, and is approximately 5,100 feet North and |
| 4,490 feet East from the NE corner of Section 32, Township 8S, Range 28E, GSRB&M, Graham |
| County, Arizona. |
| The undersigned claims the ground as depicted on the map which is attached to a copy of this |
| Notice of Location filed in the office of the County Recorder, Graham County, Safford, Arizona. |
| The claim has been monumented in accordance with State and Federal law. Corner and location |
| monuments are substantial posts projecting at least four feet above the ground. |
| Located, dated, and posted on the ground this $\frac{10^{TH}}{10^{TH}}$ day of $\frac{FERRVARY}{10^{TH}}$, 2008. |
| |
| Millrock Alaska LLC (Owner) |
| |
| By(Agent) |
| Minex Exploration (|



All SLICK Location Monuments are tied to the NE Corner of Section 32, T 8 S - R 28 E, G & SRM, Graham County, AZ.

All SLICK Claims are 600' X 1,500' except SLICK 51,52 and 90, which are 300' X 1,500'.



Millrock Alaska LLC
III West 16th Avenue
Bristol Bay Building, 3rd Floor
Anchorage, AK 99501

- = Location Monument
- ⊕ = Claim Corner/End Center Monument ALL MONUMENTS ARE SUBSTANTIAL POSTS, 4' ABOVE GROUND.

Attached TonAnd AZSTAIR Made A Park Oto SLICK 91 Location Wotice Page 2 Of 24

(Agent)

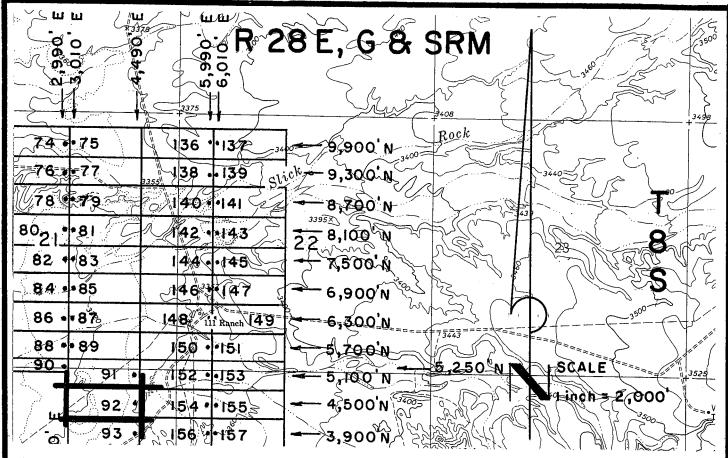
2008-U3281 Pase 1 of 2 Requested By: XPLORE, LLC Wendy John, Graham County Recorder 04-25-2008 09:14 AM Recording Fee \$13.00



ARIZONA NOTICE OF LOCATION (Lode Claim)

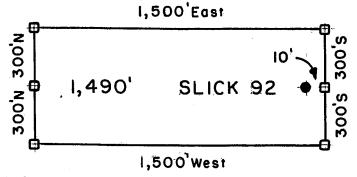
PHOENIX, ARIZONA ÷

| NOTICE IS HEREBY GIVEN THAT MILLROCK ALASKA LLC, whose mailing address is 111 West |
|---|
| 16 th Avenue, Bristol Bay Building, 3 rd Floor, Anchorage, AK 99501, by its undersigned agent, makes this |
| location of the SLICK 9Z lode mining claim, in the Unknown Mining District, Graham |
| County, Arizona. |
| The general course of the claim is from East to West, and said claim is located within |
| ,,,,, quarter(s) of Section(s), Township 8S, Range 28E, |
| GSRB&M, Graham County, Arizona. |
| This claim is 1500 feet in length and 600 feet in width. |
| This Notice of Location is posted on the center line of the claim. |
| The claim runs from the location monument on which this notice is posted/O feet in a E'ly |
| direction to the East end line and 1,490 feet in a W'ly direction to the West end line. The claim |
| boundaries are marked by six monuments, one at each corner and one at the center of each end line. The |
| location monument on which this notice is posted is situated within Section |
| Range 28E, GSRB&M, Graham County, Arizona, and is approximately 4,500 feet North and |
| 4,490 feet East from the NE corner of Section 32, Township 8S, Range 28E, GSRB&M, Graham |
| County, Arizona. |
| The undersigned claims the ground as depicted on the map which is attached to a copy of this |
| Notice of Location filed in the office of the County Recorder, Graham County, Safford, Arizona. |
| The claim has been monumented in accordance with State and Federal law. Corner and location |
| monuments are substantial posts projecting at least four feet above the ground. |
| Located, dated, and posted on the ground this day of <u>FEBRUARY</u> , 2008. |
| Millrock Alaska LLC (Owner) |
| |



All SLICK Location Monuments are tied to the NE Corner of Section 32, T 8 S - R 28 E, G & SRM, Graham County, AZ.

All SLICK Claims are 600' X 1,500' except SLICK 51,52 and 90, which are 300' X 1,500'.



Millrock Alaska LLC
III West 16th Avenue
Bristol Bay Building, 3rd Floor
Anchorage, AK 99501

- = Location Monument
- ⊕ = Claim Corner/End Center Monument

 ALL MONUMENTS ARE SUBSTANTIAL

 POSTS, 4'ABOVE GROUND.

Attached To And 28 RECEIVED AND ARECEIVED AN

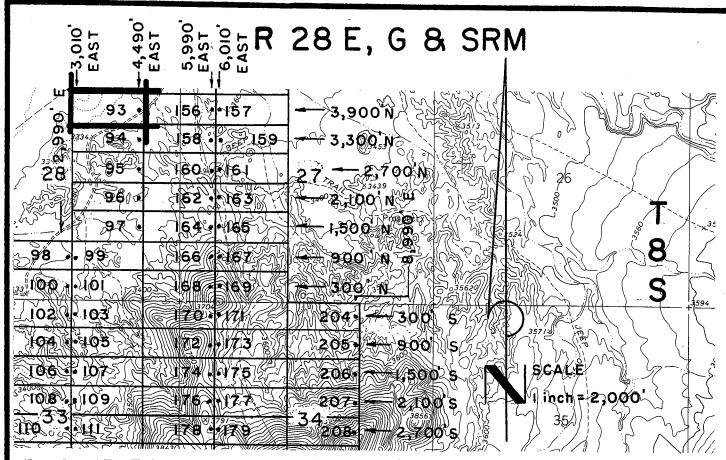
2008-03282
Pase 1 of 2
Requested By: XPLORE, LLC Wendy John, Graham County Recorder 04-25-2008 09:14 AM Recording Fee \$13.00



ARIZONA NOTICE OF LOCATION (Lode Claim)

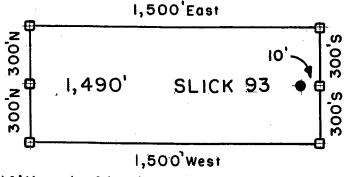
PHOENIX, ARIZON

| NOTICE IS HEREBY GIVEN THAT MILLROCK ALASKA LLC, whose mailing address is 111 West |
|---|
| 16 th Avenue, Bristol Bay Building, 3 rd Floor, Anchorage, AK 99501, by its undersigned agent, makes this |
| location of the SLICK 9 3 lode mining claim, in the Unknown Mining District, Graham |
| County, Arizona. |
| The general course of the claim is from East to West, and said claim is located within |
| ,,,, quarter(s) of Section(s), Township 8S, Range 28E, |
| GSRB&M, Graham County, Arizona. |
| This claim is 1500 feet in length and 600 feet in width. |
| This Notice of Location is posted on the center line of the claim. |
| The claim runs from the location monument on which this notice is posted/O feet in a E'ly |
| direction to the East end line and 1,490 feet in a W'ly direction to the West end line. The claim |
| boundaries are marked by six monuments, one at each corner and one at the center of each end line. The |
| location monument on which this notice is posted is situated within Section |
| Range 28E, GSRB&M, Graham County, Arizona, and is approximately 3,900 feet North and |
| 4,490 feet East from the NE corner of Section 32, Township 8S, Range 28E, GSRB&M, Graham |
| County, Arizona. |
| The undersigned claims the ground as depicted on the map which is attached to a copy of this |
| Notice of Location filed in the office of the County Recorder, Graham County, Safford, Arizona. |
| The claim has been monumented in accordance with State and Federal law. Corner and location |
| monuments are substantial posts projecting at least four feet above the ground. |
| Located, dated, and posted on the ground this day of FEBRUARY_, 2008. |
| |
| Millrock Alaska LLC (Owner) |
| |
| By(Agent) |



All SLICK Location Monuments are tied to the NE Corner of Section 32, T 8 S - R 28 E, G & SRM, Graham County, AZ.

All SLICK Claims are 600' X 1,500' except SLICK 51,52 and 90, which are 300' X 1,500'.



Millrock Alaska LLC
III West 16th Avenue
Bristol Bay Building, 3rd Floor
Anchorage, AK 99501

- = Location Monument
- ⊕ = Claim Corner/End Center Monument ALL MONUMENTS ARE SUBSTANTIAL POSTS, 4' ABOVE GROUND.

Attached To And Tale of Made A Park Of SLICK 93 Location Notice Page 2 Of 2

2008-05283
Pase 1 of 2
Requested By: XPLORE, LLC
Wendy John, Graham County Recorder
04-25-2008 09:14 AM Recording Fee \$13.00



ARIZONA NOTICE OF LOCATION (Lode Claim)

PHOENIX, ARIZONA

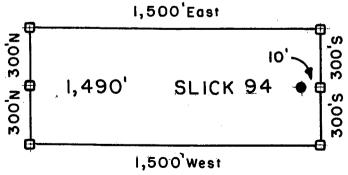
| NOTICE IS HEREBY GIVEN THAT MILLROCK ALASKA LLC, whose mailing address is 111 West |
|---|
| 16 th Avenue, Bristol Bay Building, 3 rd Floor, Anchorage, AK 99501, by its undersigned agent, makes this |
| location of the SLICK lode mining claim, in the Unknown Mining District, Graham |
| County, Arizona. |
| The general course of the claim is from East to West, and said claim is located within |
| ,,,, |
| GSRB&M, Graham County, Arizona. |
| This claim is 1500 feet in length and 600 feet in width. |
| This Notice of Location is posted on the center line of the claim. |
| The claim runs from the location monument on which this notice is posted/O feet in a E'l |
| direction to the East end line and 1,490 feet in a W'ly direction to the West end line. The claim |
| boundaries are marked by six monuments, one at each corner and one at the center of each end line. The |
| location monument on which this notice is posted is situated within Section |
| Range 28E, GSRB&M, Graham County, Arizona, and is approximately 3,300 feet North and |
| 4,490 feet East from the NE corner of Section 32, Township 8S, Range 28E, GSRB&M, Graham |
| County, Arizona. |
| The undersigned claims the ground as depicted on the map which is attached to a copy of this |
| Notice of Location filed in the office of the County Recorder, Graham County, Safford, Arizona. |
| The claim has been monumented in accordance with State and Federal law. Corner and location |
| monuments are substantial posts projecting at least four feet above the ground. |
| Located, dated, and posted on the ground this day of <u>FEBRUARY</u> , 2008. |
| Millrock Alaska LLC (Owner) |

By Minex Exploration (Agent)

| 3,010 EAST | EAST 6,490 6,010 6,010 FAST 6,010 FAST 6,010 |
|---------------|--|
| 93 | 3,900 N 3,159 3,300 N |
| 28 95 | 160 161 27 - 2,700 M |
| 98 . 99 | 64:1065 |
| 102 4 103 | S 3550 3570 |
| 106 107 | SCALE SCAL |
| iro o Turs | 3555 |

All SLICK Location Monuments are tied to the NE Corner of Section 32, T 8 S - R 28 E, G & SRM, Graham County, AZ.

All SLICK Claims are 600' X 1,500' except SLICK 51,52 and 90, which are 300' X 1,500'.



Millrock Alaska LLC III West 16th Avenue Bristol Bay Building, 3rd Floor Anchorage, AK 99501 = Location Monument

□ = Claim Corner/End Center Monument
 ALL MONUMENTS ARE SUBSTANTIAL
 POSTS, 4' ABOVE GROUND.

Attached To And APR 28 NATION APR 28 STATE OF 28 STATE

2008-1.3284
Page 1 of 2
Requested By: XPLORE, LLC Wendy John, Graham County Recorder 04-25-2008 09:14 AM Recording Fee \$13.00

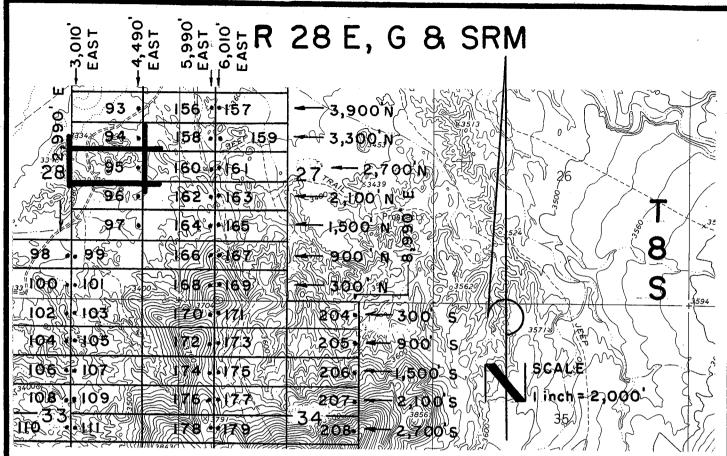


ARIZONA NOTICE OF LOCATION (Lode Claim)

PHOENIX, ARIZONA .0

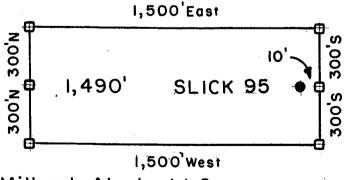
| NOTICE IS HEREBY GIVEN THAT MILLROCK ALASKA LLC, whose mailing address is 111 West |
|---|
| 16 th Avenue, Bristol Bay Building, 3 rd Floor, Anchorage, AK 99501, by its undersigned agent, makes this |
| location of the SLICK 95 lode mining claim, in the Unknown Mining District, Graham |
| County, Arizona. |
| The general course of the claim is from East to West, and said claim is located within |
| ,, NE 43E, quarter(s) of Section(s), Township 8S, Range 28E, |
| GSRB&M, Graham County, Arizona. |
| This claim is 1500 feet in length and 600 feet in width. |
| This Notice of Location is posted on the center line of the claim. |
| The claim runs from the location monument on which this notice is posted/ feet in a E'ly |
| direction to the East end line and 1490 feet in a W'ly direction to the West end line. The claim |
| boundaries are marked by six monuments, one at each corner and one at the center of each end line. The |
| location monument on which this notice is posted is situated within Section, Township 8S, |
| Range 28E, GSRB&M, Graham County, Arizona, and is approximately Z,700 feet North and |
| 4,490 feet East from the NE corner of Section 32, Township 8S, Range 28E, GSRB&M, Graham |
| County, Arizona. |
| The undersigned claims the ground as depicted on the map which is attached to a copy of this |
| Notice of Location filed in the office of the County Recorder, Graham County, Safford, Arizona. |
| The claim has been monumented in accordance with State and Federal law. Corner and location |
| monuments are substantial posts projecting at least four feet above the ground. |
| Located, dated, and posted on the ground this day of _FEBRUARY, 2008. |
| Millrook Alaska II C (Ourser) |
| Millrock Alaska, LLC (Owner) |

Ву Minex Exploration (Agent)



All SLICK Location Monuments are tied to the NE Corner of Section 32, T 8 S - R 28 E, G & SRM, Graham County, AZ.

All SLICK Claims are 600' X 1,500' except SLICK 51,52 and 90, which are 300' X 1,500'.



Millrock Alaska LLC
III West 16th Avenue
Bristol Bay Building, 3rd Floor
Anchorage, AK 99501

- = Location Monument
- ## = Claim Corner/End Center Monument

 ALL MONUMENTS ARE SUBSTANTIAL

 POSTS, 4' ABOVE GROUND.

Attached To And APR 28 APR 28 Made A Part Of 8 Notice Page 2 Of 2

(Agent)

2008-13285
Pase 1 of 2
Requested By: XPLORE, LLC
Wendy John, Graham County Recorder
04-25-2008 09:14 AM Recording Fee \$13.00



ARIZONA NOTICE OF LOCATION (Lode Claim)

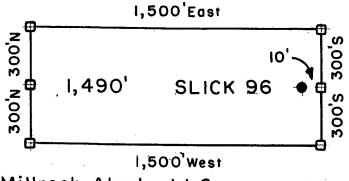
2000 APR 28 A 9: 2
PHOENIX. ARIZONA

| NOTICE IS HEREBY GIVEN THAT MILLROCK ALASKA LLC, whose mailing address is 111 West |
|---|
| 16 th Avenue, Bristol Bay Building, 3 rd Floor, Anchorage, AK 99501, by its undersigned agent, makes this |
| location of the SLICK 9 & lode mining claim, in the Unknown Mining District, Graham |
| County, Arizona. |
| The general course of the claim is from East to West, and said claim is located within |
| ,, <u>5 E</u> , quarter(s) of Section(s) <u>Z8</u> , Township 8S, Range 28E |
| GSRB&M, Graham County, Arizona. |
| This claim is 1500 feet in length and 600 feet in width. |
| This Notice of Location is posted on the center line of the claim. |
| The claim runs from the location monument on which this notice is posted/O feet in a E'l |
| direction to the East end line and 1490 feet in a W'ly direction to the West end line. The claim |
| boundaries are marked by six monuments, one at each corner and one at the center of each end line. The |
| location monument on which this notice is posted is situated within Section |
| Range 28E, GSRB&M, Graham County, Arizona, and is approximately 2,/06 feet North and |
| 4,490 feet East from the NE corner of Section 32, Township 8S, Range 28E, GSRB&M, Graham |
| County, Arizona. |
| The undersigned claims the ground as depicted on the map which is attached to a copy of this |
| Notice of Location filed in the office of the County Recorder, Graham County, Safford, Arizona. |
| The claim has been monumented in accordance with State and Federal law. Corner and location |
| monuments are substantial posts projecting at least four feet above the ground. |
| Located, dated, and posted on the ground this day of _FEBRUARY_, 2008. |
| Millrock Alaska III C (Owner) |

Ву

| -3,010' EAST | RESTRICTION OF THE PROPERTY OF |
|-----------------|--|
| 93 | 3,900 N 3,900 N 3,900 N 3,300 |
| 28 95 | 160 161 27 - 2,700 N |
| 98 99 | 1 500 1 500 1 5 1 1 1 1 1 1 1 1 1 1 1 1 |
| 102 103 | S 300 5 1 5 1 5 1 5 1 5 1 5 1 5 1 5 1 5 1 5 |
| 106 107 | 205, 900 S 100 S 1 |
| (e) | 34 35 35 35 35 |

All SLICK Location Monuments are tied to the NE Corner of Section 32, T 8 S - R 28 E, G & SRM, Graham County, AZ.
All SLICK Claims are 600' X 1,500' except SLICK 51,52 and 90, which are 300' X 1,500'.



Millrock Alaska LLC
III West 16th Avenue
Bristol Bay Building, 3rd Floor
Anchorage, AK 99501

- = Location Monument
- ☐ = Claim Corner/End Center Monument
 ALL MONUMENTS ARE SUBSTANTIAL
 POSTS, 4'ABOVE GROUND.

2

2008-03286 Page 1 of 2 Requested By: XPLORE, LLC

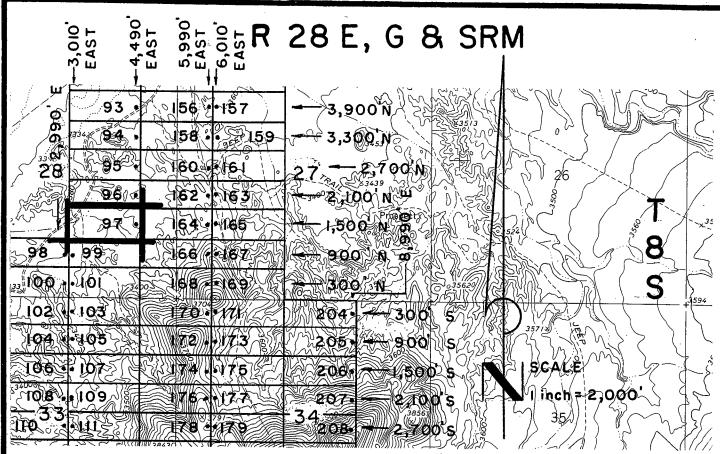
Wendy John, Graham County Recorder 04-25-2008 09:14 AM Recording Fee \$13.00



ARIZONA NOTICE OF LOCATION (Lode Claim)

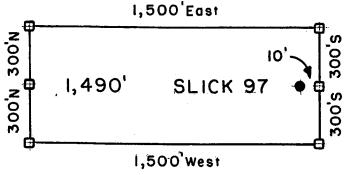
2

| NOTICE IS HEREBY GIVEN THAT MILLROCK ALASKA LLC, whose mailing address is 111 West |
|---|
| 16 th Avenue, Bristol Bay Building, 3 rd Floor, Anchorage, AK 99501, by its undersigned agent, makes this |
| location of the SLICK9 7 lode mining claim, in the Unknown Mining District, Graham |
| County, Arizona. |
| The general course of the claim is from East to West, and said claim is located within, |
| ,, <u>5E</u> , quarter(s) of Section(s) <u>Z8</u> , Township 8S, Range 28E, |
| GSRB&M, Graham County, Arizona. |
| This claim is 1500 feet in length and 600 feet in width. |
| This Notice of Location is posted on the center line of the claim. |
| The claim runs from the location monument on which this notice is posted feet in a E'ly |
| direction to the East end line and $1,490$ feet in a W'ly direction to the West end line. The claim |
| boundaries are marked by six monuments, one at each corner and one at the center of each end line. The |
| location monument on which this notice is posted is situated within Section 28 , Township 8S, |
| Range 28E, GSRB&M, Graham County, Arizona, and is approximately 1,500 feet North and |
| 4,490 feet East from the NE corner of Section 32, Township 8S, Range 28E, GSRB&M, Graham |
| County, Arizona. |
| The undersigned claims the ground as depicted on the map which is attached to a copy of this |
| Notice of Location filed in the office of the County Recorder, Graham County, Safford, Arizona. |
| The claim has been monumented in accordance with State and Federal law. Corner and location |
| monuments are substantial posts projecting at least four feet above the ground. |
| Located, dated, and posted on the ground this (bTH day of FEBRUARY, 2008. |
| |
| Millrock Alaşka LLC (Owner) |
| |
| By(Agent) |
| Minex Exploration |



All SLICK Location Monuments are tied to the NE Corner of Section 32, T 8 S - R 28 E, G & SRM, Graham County, AZ.

All SLICK Claims are 600' X 1,500' except SLICK 51,52 and 90, which are 300' X 1,500'.



Millrock Alaska LLC
III West 16th Avenue
Bristol Bay Building, 3rd Floor
Anchorage, AK 99501

- = Location Monument
- ## = Claim Corner/End Center Monument

 ALL MONUMENTS ARE SUBSTANTIAL

 POSTS, 4' ABOVE GROUND.

Attached To And NOTICE 2-10 APR 28 AP

2008 3287
Pase 1 of 2
Requested By: XPLORE, LLC
Wendy John, Graham County Recorder
04-25-2008 09:14 AM Recording Fee \$13.00



ARIZONA NOTICE OF LOCATION (Lode Claim)

PHOENIX, ARIZO

(Agent)

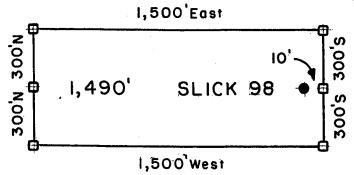
| NOTICE IS HEREBY GIVEN THAT MILLROCK ALASKA LLC, whose mailing address is 111 West |
|---|
| 16 th Avenue, Bristol Bay Building, 3 rd Floor, Anchorage, AK 99501, by its undersigned agent, makes this |
| location of the SLICK 98 lode mining claim, in the Unknown Mining District, Graham |
| County, Arizona. |
| The general course of the claim is from East to West, and said claim is located within, |
| , <u>Sω¢5E</u> , quarter(s) of Section(s) <u>Z8</u> , Township 8S, Range 28E, |
| GSRB&M, Graham County, Arizona. |
| This claim is 1500 feet in length and 600 feet in width. |
| This Notice of Location is posted on the center line of the claim. |
| The claim runs from the location monument on which this notice is posted/ feet in a E'ly |
| direction to the East end line and 1,490 feet in a W'ly direction to the West end line. The claim |
| boundaries are marked by six monuments, one at each corner and one at the center of each end line. The |
| location monument on which this notice is posted is situated within Section ZS, Township 8S, |
| Range 28E, GSRB&M, Graham County, Arizona, and is approximately 900 feet North and |
| 2,990 feet East from the NE corner of Section 32, Township 8S, Range 28E, GSRB&M, Graham |
| County, Arizona. |
| The undersigned claims the ground as depicted on the map which is attached to a copy of this |
| Notice of Location filed in the office of the County Recorder, Graham County, Safford, Arizona. |
| The claim has been monumented in accordance with State and Federal law. Corner and location |
| monuments are substantial posts projecting at least four feet above the ground. |
| Located, dated, and posted on the ground this 4 TH day of FEBRUARY, 2008. |
| Millrock Alaska LLC (Owner) |
| |

| 5,250 N - | ,,, ,, ,, ,, ,, ,, ,, ,, ,, ,, ,, ,, ,, | 10 7 10 | 0 TO 1 | 90 - 93 |
|--|---|------------|-----------------------------|--------------------|
| 3202 | ,100'N | 17 18 3 | 51 + 52 | 90 - 9 |
| Confidence la | ,500'N | | 66.5 | |
| 1223 | (-) | 19 (20) | ~ [] | <u>m</u> 9 |
| 324 | ,900'N | 21 • • 2 2 | 10 E | //- C/a |
| | ,300'N | 23 . 24 | 220 <u> </u> | 00 |
| The state of the s | 1 - h - H | | | 28 |
| | ,700 N | 25.2926 | 29 3 0 | S 28 |
| 2 | ,100'N | 27 • 28 | | |
| M S S S S M S | 500'N | 2/9 • 30 | | 1.25 |
| Charles of Brand | | =5 1 | 2 | 25 |
| | QO, N | 31 9 32 | 53 54 | 598 99 |
| | OO'N | 33 4 34 | 55 56 | 3333 100 101 |
| 1 . 3790 1 | 00' 8 | | N 2 8 7 2 3 5 7 2 3 5 7 2 3 | 102 4-103 |
| 1 225/0 | | | | डिक्ट रिक्टि रिक्ट |
| | 66 | 3300 | E W 58 | 7 104 11-805 |
| 2,000 | 500'5 | 06 | | 1063:107 |
| | & I L | 2 6, 5,100 | 60 | 2008.109 |
| 31> | | 32 | 32 () | 335 |
| 8 28 E. G | - 8 SRM- | 2,700 | O S TE TO S | A STATE |
| | 7 / - 44 // | NIX X | Me TO COM | Some division |

SLICK 13-34, et al Lode Claims - Located February 14-18, 2008

Graham County, AZ

All SLICK Location Monuments are tied to the NE Corner of Section 32, T 8 S - R 28 E, G & SRM, Graham County, AZ.
All SLICK Claims are 600' X 1,500' except SLICK 51,52 and 90, which are 300' X 1,500'.



Millrock Alaska LLC
III West 16th Avenue
Bristol Bay Building, 3rd Floor
Anchorage, AK 99501

= Location Monument

□ = Claim Corner/End Center Monument
 ALL MONUMENTS ARE SUBSTANTIAL
 POSTS, 4'ABOVE GROUND.

Attached To Andrew AZSTATE AND AZSTATE OF SLICK 98 Location Notice Page 2 Of 2

(Agent)



Pase 1 of 2
Requested By: XPLORE, LLC
Wendy John, Graham County Recorder
04-25-2008 09:14 AM Recording Fee \$13.00



ARIZONA NOTICE OF LOCATION (Lode Claim)

B.L.M. AZ STATE OFFI

1008 APR 28 A 9:

PHOENIX. ARIZON

| NOTICE IS HEREBY GIVEN THAT MILLROCK ALASKA LLC, whose mailing address is 111 West |
|---|
| 16 th Avenue, Bristol Bay Building, 3 rd Floor, Anchorage, AK 99501, by its undersigned agent, makes this |
| location of the SLICK 99 lode mining claim, in the Unknown Mining District, Graham |
| County, Arizona. |
| The general course of the claim is from East to West, and said claim is located within |
| ,, <u>5E</u> , quarter(s) of Section(s) <u>Z8</u> , Township 8S, Range 28E, |
| GSRB&M, Graham County, Arizona. |
| This claim is 1500 feet in length and 600 feet in width. |
| This Notice of Location is posted on the center line of the claim. |
| The claim runs from the location monument on which this notice is posted $1,490$ feet in a E'ly |
| direction to the East end line and feet in a W'ly direction to the West end line. The claim |
| boundaries are marked by six monuments, one at each corner and one at the center of each end line. The |
| location monument on which this notice is posted is situated within Section 28, Township 8S, |
| Range 28E, GSRB&M, Graham County, Arizona, and is approximately feet North and |
| 3,010 feet East from the NE corner of Section 32, Township 8S, Range 28E, GSRB&M, Graham |
| County, Arizona. |
| The undersigned claims the ground as depicted on the map which is attached to a copy of this |
| Notice of Location filed in the office of the County Recorder, Graham County, Safford, Arizona. |
| The claim has been monumented in accordance with State and Federal law. Corner and location |
| monuments are substantial posts projecting at least four feet above the ground. |
| Located, dated, and posted on the ground this 4-TH day of FEBRUARY, 2008. |
| Millrock Alaska LLC (Owner) |
| |

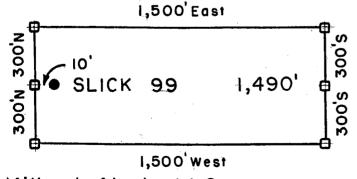
| 6,010, EAST 6,010, |
|--|
| 93 • 156 1-157 - 3,900 N 3 3 3 00 N 3 3 3 3 3 3 3 3 3 3 3 3 |
| 28 95 160 16i 27 - 2,700 N |
| 97 - 564 - 156 - 1500 N 7 - 1500 |
| S 3594 |
| 102 103 103 103 103 103 103 103 103 103 103 |
| 108 109 35 34 35 35 35 |
| FLICK 13. 34 et al l'ode Claims I coated February 14-18. 2008 |

SLICK 13-34, et al Lode Claims - Located February 14-18, 2008

Graham County, AZ

All SLICK Location Monuments are tied to the NE Corner of Section 32, T 8 S - R 28 E, G & SRM, Graham County, AZ.

All SLICK Claims are 600' X 1,500' except SLICK 51,52 and 90, which are 300' X 1,500'.



Millrock Alaska LLC
III West 16th Avenue
Bristol Bay Building, 3rd Floor
Anchorage, AK 99501

♦ = Location Monument

= Claim Corner/End Center Monument

ALL MONUMENTS ARE SUBSTANTIAL

POSTS, 4' ABOVE GROUND.

Attached To And 28 STATE OF DESCRIPTION NOTICE

Page 2 Of 2



rase 1 UI 2 Requested By: XPLORE, LLC Wendy John, Graham County Recorder 04-25-2008 09:14 AM Recording Fee \$13.00



ARIZONA NOTICE OF LOCATION (Lode Claim)

2000 APR 28 A 9: 2
PHOENIX, ARIZONA

| NOTICE IS HEREBY GIVEN THAT MILLROCK ALASKA LLC, whose mailing address is 111 West |
|---|
| 16 th Avenue, Bristol Bay Building, 3 rd Floor, Anchorage, AK 99501, by its undersigned agent, makes this |
| location of the SLICK lode mining claim, in the Unknown Mining District, Graham |
| County, Arizona. |
| The general course of the claim is from East to West, and said claim is located within |
| ,, 5\omega \(\frac{1}{25} \), quarter(s) of Section(s) |
| GSRB&M, Graham County, Arizona. |
| This claim is 1500 feet in length and 600 feet in width. |
| This Notice of Location is posted on the center line of the claim. |
| The claim runs from the location monument on which this notice is posted feet in a E'ly |
| direction to the East end line and 1,490 feet in a W'ly direction to the West end line. The claim |
| boundaries are marked by six monuments, one at each corner and one at the center of each end line. The |
| location monument on which this notice is posted is situated within Section Z &, Township 8S, |
| Range 28E, GSRB&M, Graham County, Arizona, and is approximately 300 feet North and |
| Z,990 feet East from the NE corner of Section 32, Township 8S, Range 28E, GSRB&M, Graham |
| County, Arizona. |
| The undersigned claims the ground as depicted on the map which is attached to a copy of this |
| Notice of Location filed in the office of the County Recorder, Graham County, Safford, Arizona. |
| The claim has been monumented in accordance with State and Federal law. Corner and location |
| monuments are substantial posts projecting at least four feet above the ground. |
| Located, dated, and posted on the ground thisATH day of FERRUARY, 2008. |
| |

Ву_____

_(Agent)

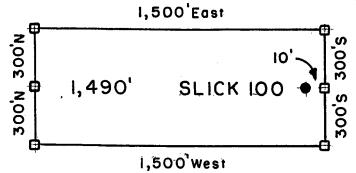
Minex Exploration

Millrock Alaska, LLC (Owner)

| | وعيسي برصند ميز البراد البراد | | | *. |
|---|---|--------------------------|---------------------------------------|---|
| 5,250 N - | - N - 1 | 10 - 10 | 00 ET 0 | 90 - 95 |
| 3202 | 5,100 N | 17 18 (53 | | 90. |
| | \ = 00'-5 L | 7 | | |
| | 4,500'N | 4 19 (20) | | <u>у</u> 9 |
| 322 | รู3,900'N } - | 21 • 22 | M M | 1/2/10/20 |
| With the state of | 3,300'N | | | 28 |
| | 7 - 2 - | | A 2007 | 0 |
| 5000 | 2,700 N / - | 25.2926 | 29 > 3 € | 28 9 |
| FATTHER TO THE | 2,100'N | 2728 | Q Q | |
| 3250 | | | 1 1 1 1 1 1 1 1 1 1 1 1 1 1 1 1 1 1 1 | |
| | 1500 N | 29.30 | S ON THE S | 3000 |
| PARTY SES | 900'\ NS 77 | 31 % 32 | 53 54 | 98 99 |
| | C/0.15 \S \ \ \ \ \ \ \ \ \ \ \ \ \ \ \ \ \ \ | | S 210 - 25 F | |
| 3,05 | 300'N | 33 4 34 | 55 . 56 | 3333 100 110 |
| SCALE | 300' 8 | | N-5 | 103 103 |
| 1 inch = 325 | 900 | | | E TO ON THE PARTY OF THE PARTY |
| E S | | | | 73 CAR 1973 |
| 2,000 | 1,500'5 | , 20 | | 1063.107 |
| | | 000 5 2 100 6 2 2 100 | 605 | 901.109 |
| 31 | | 32 | | 335 |
| 13 R 28/E G | -8-SRN | V - 2,70 | 0,5 | MELO OF THE |
| | | my my X many | ine de se | San |

All SLICK Location Monuments are tied to the NE Corner of Section 32, T 8 S - R 28 E, G & SRM, Graham County, AZ.

All SLICK Claims are 600' X 1,500' except SLICK 51,52 and 90, which are 300' X 1,500'.



Millrock Alaska LLC III West 16th Avenue Bristol Bay Building, 3rd Floor Anchorage, AK 99501 = Location Monument

⊕= Claim Corner/End Center Monument ALL MONUMENTS ARE SUBSTANTIAL POSTS, 4' ABOVE GROUND.

Attached To And Apr AZ STATE NOTE COMMON TO A PRINT OF 28 STATE OF SLICK 100 Location Notice Page 2 Of 2

2008-03290

Pase 1 of 2
Requested By: XPLORE, LLC
Wendy John, Graham County Recorder
04-25-2008 09:14 AM Recording Fee \$13.00



ARIZONA NOTICE OF LOCATION (Lode Claim)

3.L.M. AZ STATE OFFICE

2008 APR 28 A 9: 28

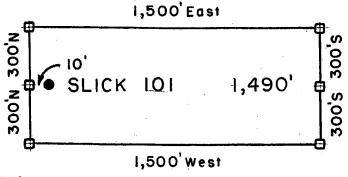
PHOENIX, ARIZONA

| NOTICE IS HEREBY GIVEN THAT MILLROCK ALASKA LLC, whose mailing address is 111 West |
|---|
| 16 th Avenue, Bristol Bay Building, 3 rd Floor, Anchorage, AK 99501, by its undersigned agent, makes this |
| location of the SLICK lode mining claim, in the Unknown Mining District, Graham |
| County, Arizona. |
| The general course of the claim is from East to West, and said claim is located within |
| ,, <u>5</u> E, quarter(s) of Section(s) <u>28</u> _, Township 8S, Range 28E, |
| GSRB&M, Graham County, Arizona. |
| This claim is 1500 feet in length and 600 feet in width. |
| This Notice of Location is posted on the center line of the claim. |
| The claim runs from the location monument on which this notice is posted 1490 feet in a E'ly |
| direction to the East end line and feet in a W'ly direction to the West end line. The claim |
| boundaries are marked by six monuments, one at each corner and one at the center of each end line. The |
| location monument on which this notice is posted is situated within Section Rownship 8S, |
| Range 28E, GSRB&M, Graham County, Arizona, and is approximately feet North and |
| 3010 feet East from the NE corner of Section 32, Township 8S, Range 28E, GSRB&M, Graham |
| County, Arizona. |
| The undersigned claims the ground as depicted on the map which is attached to a copy of this |
| Notice of Location filed in the office of the County Recorder, Graham County, Safford, Arizona. |
| The claim has been monumented in accordance with State and Federal law. Corner and location |
| monuments are substantial posts projecting at least four feet above the ground. |
| Located, dated, and posted on the ground this day of FEBRUARY, 2008. |
| Millrock Alaska I I C (Owner) |
| Millrock Alaska LLC (Owner) |
| By(Agent) |

| -3,010' EAST -4,490' | PAST CONTRACTOR REAST C |
|----------------------------|---|
| 93 | 3,900 N 3 3,900 N 3 3,300 N 3 3 3 3 3 3 3 3 3 3 3 3 3 3 3 3 3 |
| 28 950 | 160 NE 1 27 - 27 90 NE 26 |
| 98 . 99 | 1,500 1 |
| 10k. 60l | S 3554 300 S 3573 S 3574 300 S 35 |
| 100 109 | 1075 206 5 SCALE SCALE |
| 33 | 34 35 35 35 35 35 35 35 35 35 35 35 35 35 |

All SLICK Location Monuments are tied to the NE Corner of Section 32, T 8 S - R 28 E, G & SRM, Graham County, AZ.

All SLICK Claims are 600' X 1,500' except SLICK 51,52 and 90, which are 300' X 1,500'.



Millrock Alaska LLC
III West 16th Avenue
Bristol Bay Building, 3rd Floor
Anchorage, AK 99501

- = Location Monument
- # = Claim Corner/End Center Monument

 ALL MONUMENTS ARE SUBSTANTIAL

 POSTS, 4' ABOVE GROUND.

Attached To And Ale Made A Part of a SLICK IOI Location Notice Page 2 Of 2

2008-1291 Page 1 of 2 Requested By: XPLORE, LLC

Wendy John, Graham County Recorder 04-25-2008 09:14 AM Recording Fee \$13.00



ARIZONA NOTICE OF LOCATION (Lode Claim)

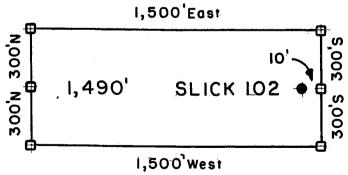
PHOENIX, ARIZONA 200 D .0 2

| NOTICE IS HEREBY GIVEN THAT MILLROCK ALASKA LLC, whose mailing address is 111 West |
|---|
| 16 th Avenue, Bristol Bay Building, 3 rd Floor, Anchorage, AK 99501, by its undersigned agent, makes this |
| location of the SLICK /OZ lode mining claim, in the Unknown Mining District, Graham |
| County, Arizona. |
| The general course of the claim is from East to West, and said claim is located within, |
| ,, Nw4NE, quarter(s) of Section(s) 33_, Township 8S, Range 28E, |
| GSRB&M, Graham County, Arizona. |
| This claim is 1500 feet in length and 600 feet in width. |
| This Notice of Location is posted on the center line of the claim. |
| The claim runs from the location monument on which this notice is posted feet in a E'ly |
| direction to the East end line and 1,490 feet in a W'ly direction to the West end line. The claim |
| boundaries are marked by six monuments, one at each corner and one at the center of each end line. The |
| location monument on which this notice is posted is situated within Section, Township 8S, |
| Range 28E, GSRB&M, Graham County, Arizona, and is approximately 300 feet South and |
| Z,990 feet East from the NE corner of Section 32, Township 8S, Range 28E, GSRB&M, Graham |
| County, Arizona. |
| The undersigned claims the ground as depicted on the map which is attached to a copy of this |
| Notice of Location filed in the office of the County Recorder, Graham County, Safford, Arizona. |
| The claim has been monumented in accordance with State and Federal law. Corner and location |
| monuments are substantial posts projecting at least four feet above the ground. |
| Located, dated, and posted on the ground this day of FEBRUARY, 2008. |
| |
| Millrock Alaska LLC (Owner) |
| |
| By (Agent) |

| 5,250'N | 10 7 10 | 00 TO TOO | 1 90 795 |
|--|--|---|----------------|
| 5,100 N | → 17 ·· 18 (R) | 51 ** 52 | 90 • 9 |
| | / | H - \ A \ \ \ \ \ \ \ \ \ \ \ \ \ \ \ \ \ | |
| 4,500'N | ام راغ (۱۹ کام | | <u>9</u> |
| 3,900'N | - 21 - 22 | | 1/2/10/10 |
| 3,300'0 | 23.24 | 99 | 28 |
| The state of the s | | | |
| 2,700 N | 25.29.26 | 29 > 3 0 | 28 |
| 8250 2,100 N | 27.28 | - o o | |
| 8 5 5 00 N | 29.30 | | |
| | | 8 116 | |
| 900 N | ₹ 31 % 32 mg | 53 \$54 | 598 . 99 |
| N SOO NA | 33 4 34 | 55 . 56 | 3333 100 1101 |
| SCALE 300' S | | Jan | 23 7 20 1 25 |
| 325/0) | | 0 N 25 / 1/3 3 10 | (5.102) 103 |
| 1 inch = 32900 | 3300 | 0 E . W . 58 | 7 104 105 |
| 2,000 1,500 5 | × 000 | | 1063:107 |
| | 0,000 | Ø 5 4 60 60 F | 23,000 |
| 31 | 32 | | 108.109 |
| R 28 F G 8 SF | M - 2,7 | 90'S 5 6 | TO OF THE |
| | 77 ~ X ~ ~ ~ ~ ~ ~ ~ ~ ~ ~ ~ ~ ~ ~ ~ ~ ~ | no you | Remoderations. |

All SLICK Location Monuments are tied to the NE Corner of Section 32, T 8 S - R 28 E, G & SRM, Graham County, AZ.

All SLICK Claims are 600' X 1,500' except SLICK 51,52 and 90, which are 300' X 1,500'.



Millrock Alaska LLC
III West 16th Avenue
Bristol Bay Building, 3rd Floor
Anchorage, AK 99501

= Location Monument

Claim Corner/End Center Monument

ALL MONUMENTS ARE SUBSTANTIAL

POSTS, 4' ABOVE GROUND.

Attached To And 28 ZSTATE OF Notice Page 2 Of 2



Pase 1 of 2
Pase 1 of 2
Requested Bs: XPLORE, LLC
Wends John, Graham Counts Recorder
04-25-2008 09:14 AM Recordins Fee \$13.00



ARIZONA NOTICE OF LOCATION (Lode Claim)

NOTICE IS HEREBY GIVEN THAT MILLROCK ALASKA LLC, whose mailing address is 111 West

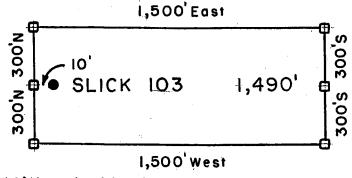
RECEIVED
REC

| 16 th Avenue, Bristol Bay Building, 3 rd Floor, Anchorage, AK 99501, by its undersigned agent, makes this |
|---|
| location of the SLICK/ O 3 lode mining claim, in the Unknown Mining District, Graham |
| County, Arizona. |
| The general course of the claim is from East to West, and said claim is located within |
| ,,, quarter(s) of Section(s)3, Township 8S, Range 28E, |
| GSRB&M, Graham County, Arizona. |
| This claim is 1500 feet in length and 600 feet in width. |
| This Notice of Location is posted on the center line of the claim. |
| The claim runs from the location monument on which this notice is posted $1,490$ feet in a E'ly |
| direction to the East end line and feet in a W'ly direction to the West end line. The claim |
| boundaries are marked by six monuments, one at each corner and one at the center of each end line. The |
| location monument on which this notice is posted is situated within Section 33 , Township 8S, |
| Range 28E, GSRB&M, Graham County, Arizona, and is approximately 300 feet South and |
| 3010 feet East from the NE corner of Section 32, Township 8S, Range 28E, GSRB&M, Graham |
| County, Arizona. |
| The undersigned claims the ground as depicted on the map which is attached to a copy of this |
| Notice of Location filed in the office of the County Recorder, Graham County, Safford, Arizona. |
| The claim has been monumented in accordance with State and Federal law. Corner and location |
| monuments are substantial posts projecting at least four feet above the ground. |
| Located, dated, and posted on the ground this ATH day of FEBRUARY, 2008. |
| |
| Millrock Alaska LLC (Owner) |
| |
| By(Agent) |
| Miney Exploration |

| 93 • 156 • 157 — 3,900 N 94 • 158 • 159 — 3,300 N 95 • 60 • 161 27 — 2,700 N 96 • 162 • 165 3 1,500 N |
|---|
| 97. 64:165 1,500 N |
| 97. 64:006 |
| |
| 98 · 99 66 66 F 99 6 9 9 6 9 9 9 9 9 9 9 9 9 |
| 102 (-103) 35713 35713 |
| I GO I DE LOS SCALE |
| 108 -109 34 17 35 35 35 35 35 35 35 35 35 35 35 35 35 |

All SLICK Location Monuments are tied to the NE Corner of Section 32, T 8 S - R 28 E, G & SRM, Graham County, AZ.

All SLICK Claims are 600' X 1,500' except SLICK 51,52 and 90, which are 300' X 1,500'.



Millrock Alaska LLC
III West 16th Avenue
Bristol Bay Building, 3rd Floor
Anchorage, AK 99501

• = Location Monument

TE Claim Corner/End Center Monument

ALL MONUMENTS ARE SUBSTANTIAL

POSTS, 4' ABOVE GROUND.

Attached To And 28 STATE OF ST

2008-U3293
Pase 1 of 2
Requested By: XPLORE, LLC
Wendy John, Graham County Recorder
04-25-2008 09:14 AM Recording Fee \$13.00



ARIZONA NOTICE OF LOCATION (Lode Claim)

PHOENIX, ARIZONA ٠

| NOTICE IS HEREBY GIVEN THAT MILLROCK ALASKA LLC, whose mailing address is 111 West |
|---|
| 16 th Avenue, Bristol Bay Building, 3 rd Floor, Anchorage, AK 99501, by its undersigned agent, makes this |
| location of the SLICK lode mining claim, in the Unknown Mining District, Graham |
| County, Arizona. |
| The general course of the claim is from East to West, and said claim is located within |
| , NwFNE, quarter(s) of Section(s) 33 , Township 8S, Range 28E |
| GSRB&M, Graham County, Arizona. |
| This claim is 1500 feet in length and 600 feet in width. |
| This Notice of Location is posted on the center line of the claim. |
| The claim runs from the location monument on which this notice is posted feet in a E'l |
| direction to the East end line and 1490 feet in a W'ly direction to the West end line. The claim |
| boundaries are marked by six monuments, one at each corner and one at the center of each end line. The |
| location monument on which this notice is posted is situated within Section, Township 8S, |
| Range 28E, GSRB&M, Graham County, Arizona, and is approximately 900 feet South and |
| Z,990 feet East from the NE corner of Section 32, Township 8S, Range 28E, GSRB&M, Graham |
| County, Arizona. |
| The undersigned claims the ground as depicted on the map which is attached to a copy of this |
| Notice of Location filed in the office of the County Recorder, Graham County, Safford, Arizona. |
| The claim has been monumented in accordance with State and Federal law. Corner and location |
| monuments are substantial posts projecting at least four feet above the ground. |
| Located, dated, and posted on the ground this 4TH day of FEBRUARY , 2008. |
| |

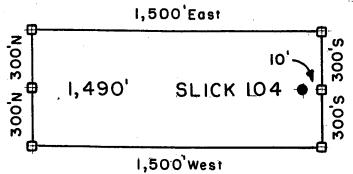
Millrock Ajaska LLC (Owner)

By (Agent)

| 5,250 N | 11- 11 | 10 7 10 | 00 T | 60 7 00 |
|---|--|---|--|---------------------------------------|
| 5,100 N | | 17 18 (5) | 51 ** 52 | 90 • |
| | | 7 | | |
| 4,500'1 | | ار اع ﴿ 20 ﴾ | | 9 |
| 3,900'n | . 1 | | / ≥ ш | \ \ \ \ \ \ \ \ \ \ \ \ \ \ \ \ \ \ \ |
| No740 (1 1) | _ 1/ | 21 • 22 | ○ ○ ※ 回 | -0 9 |
| 3,300'N | | 23 • 24 | 3280 | и О |
| | | | | 5 |
| 2,700 N | | 25 - 29 26 | 29 | 28 |
| 2,100'N | | 27 28 | | |
| | /// - | | | h see the |
| W 5 5 5 00 N | | 29·1·30 | 801 | 9 |
| 900'N | | 71 0 72 | 7 | |
| | \\\\\\\\\\\\\\\\\\\\\\\\\\\\\\\\\\\\\\ | 31 % 32 | 53 54 | 98 . 99 |
| A COO'N | | 33 4 34 | 55 156 | 2222 100 .101 |
| | | A COLONIA DE LA | The state of the s | My Collins |
| | | | N 25 7 1 1 3 3 5 7 1 2 | 167 103 (KIO3 |
| 1 inch = 5 966 % | | 7) (2) 1 2 3 3 3 4 4 | 58 58 | 2 104 1 203 |
| A SAN CHE | | | | No Control of the |
| 2,000 1,500 5 | | 200 | | 1063 107 |
| | \mathcal{F} | 0 0 2 10 | 60 | 901.109 |
| 31 | | w 2,10 | | |
| R 28 F G 8 | SPA | A 2.79 | 10.5 | AZIRO . WILLS |
| 6 1 6 CA C. O O O O O O O O O O O O O O O O O O | -\$! \!Y | | No. | |
| Di 101/17 74 1 1 1 | | | | |

All SLICK Location Monuments are tied to the NE Corner of Section 32, T 8 S - R 28 E, G & SRM, Graham County, AZ.

All SLICK Claims are 600' X 1,500' except SLICK 51,52 and 90, which are 300' X 1,500'.



Millrock Alaska LLC
III West 16th Avenue
Bristol Bay Building, 3rd Floor
Anchorage, AK 99501

- = Location Monument
- □ = Claim Corner/End Center Monument
 ALL MONUMENTS ARE SUBSTANTIAL
 POSTS, 4' ABOVE GROUND.

Attached To And 28 APR 28 APR



2008 03294

Pase 1 of 2

Requested By: XPLORE, LLC

Wendy John, Graham County Recorder

04-25-2008 09:14 AM Recording Fee \$13.00



ARIZONA NOTICE OF LOCATION (Lode Claim)

| NOTICE IS HEREBY GIVEN THAT MILLROCK ALASKA LLC, whose mailing address is 111 West |
|---|
| 16 th Avenue, Bristol Bay Building, 3 rd Floor, Anchorage, AK 99501, by its undersigned agent, makes this |
| location of the SLICKlode mining claim, in the Unknown Mining District, Graham |
| County, Arizona. |
| The general course of the claim is from East to West, and said claim is located within |
| ,,,, quarter(s) of Section(s)3, Township 8S, Range 28E, |
| GSRB&M, Graham County, Arizona. |
| This claim is 1500 feet in length and 600 feet in width. |
| This Notice of Location is posted on the center line of the claim. |
| The claim runs from the location monument on which this notice is posted 1.490 feet in a E'ly |
| direction to the East end line and feet in a W'ly direction to the West end line. The claim |
| boundaries are marked by six monuments, one at each corner and one at the center of each end line. The |
| location monument on which this notice is posted is situated within Section, Township 8S, |
| Range 28E, GSRB&M, Graham County, Arizona, and is approximately 900 feet South and |
| 3,010 feet East from the NE corner of Section 32, Township 8S, Range 28E, GSRB&M, Graham |
| County, Arizona. |
| The undersigned claims the ground as depicted on the map which is attached to a copy of this |
| Notice of Location filed in the office of the County Recorder, Graham County, Safford, Arizona. |
| The claim has been monumented in accordance with State and Federal law. Corner and location |
| monuments are substantial posts projecting at least four feet above the ground. |
| Located, dated, and posted on the ground this 4TH day ofFEBRUARY_, 2008. |
| Millrock Alaska LLC (Owner) By(Agent) Minex Exploration |
| Minex Exploration |

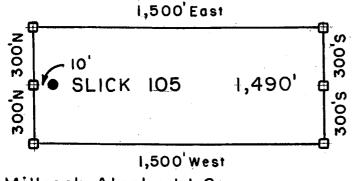
| -3,010' EAST | R 28 E, G & SRM | |
|--|--|--------|
| 93 | 3,900 N 158:159 -3,300 N | |
| 28 95 | 160 161 27 - 2700 N | |
| 98 99 | 64 · 166 1506 17 1506 18 18 18 18 18 18 18 1 | `**.** |
| 100 - 103 | 300 5 7 3 3 7 3 205 7 900 5 5 5 7 7 3 7 5 7 5 7 5 7 5 7 5 7 5 7 5 | 3594 |
| 108.109 | 1000 SGALE SGALE | |
| iro de la constante de la cons | 34 350 350 350 350 350 | 3/// |

SLICK 13-34, et al Lode Claims - Located February 14-18, 2008

Graham County, AZ

All SLICK Location Monuments are tied to the NE Corner of Section 32, T 8 S - R 28 E, G & SRM, Graham County, AZ.

All SLICK Claims are 600' X 1,500' except SLICK 51,52 and 90, which are 300' X 1,500'.



Millrock Alaska LLC III West 16th Avenue Bristol Bay Building, 3rd Floor Anchorage, AK 99501

- = Location Monument
- ## Claim Corner/End Center Monument

 ALL MONUMENTS ARE SUBSTANTIAL

 POSTS, 4' ABOVE GROUND.

Attached To And ATE OF SLICK 105 Location Notice Page 2 Of 2

2008-03295
Pase 1 of 2
Requested By: XPLORE, LLC
Wendy John, Graham County Recorder
04-25-2008 09:14 AM Recording Fee \$13.00



ARIZONA NOTICE OF LOCATION (Lode Claim)

PHOENIX, ARIZONA 28 D <u>ب</u>

| NOTICE IS HEREBY GIVEN THAT MILLROCK ALASKA LLC, whose mailing address is 111 West |
|---|
| 16 th Avenue, Bristol Bay Building, 3 rd Floor, Anchorage, AK 99501, by its undersigned agent, makes this |
| location of the SLICKlode mining claim, in the Unknown Mining District, Graham |
| County, Arizona. |
| The general course of the claim is from East to West, and said claim is located within |
| , Nw #NE, quarter(s) of Section(s) 33, Township 8S, Range 28E, |
| GSRB&M, Graham County, Arizona. |
| This claim is 1500 feet in length and 600 feet in width. |
| This Notice of Location is posted on the center line of the claim. |
| The claim runs from the location monument on which this notice is posted/O feet in a E'ly |
| direction to the East end line and 1,490 feet in a W'ly direction to the West end line. The claim |
| boundaries are marked by six monuments, one at each corner and one at the center of each end line. The |
| location monument on which this notice is posted is situated within Section, Township 8S, |
| Range 28E, GSRB&M, Graham County, Arizona, and is approximately feet South and |
| 2,990 feet East from the NE corner of Section 32, Township 8S, Range 28E, GSRB&M, Graham |
| County, Arizona. |
| The undersigned claims the ground as depicted on the map which is attached to a copy of this |
| Notice of Location filed in the office of the County Recorder, Graham County, Safford, Arizona. |
| The claim has been monumented in accordance with State and Federal law. Corner and location |
| monuments are substantial posts projecting at least four feet above the ground. |
| Located, dated, and posted on the ground this day of _FEBRUARY_, 2008. |
| |
| Millrook Aldoka II C (Owner) |

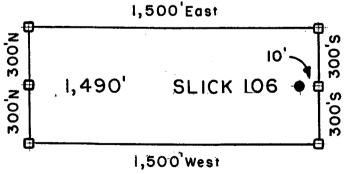
Millrock Aláska L

Ву (Agent)

| 5,250'N | ,, OU M) - [] | 10 (-1.10) | 0 T 0 T | 90 799 |
|--|---------------|---|---|---|
| 3202 | 100 N - | 17 18 | 51 ** 52 | 90 • 9 |
| E STORY | ,500'N | | | |
| 50.00 | ť, | | | <u>9</u> |
| 324 | 5,900'N 🖰 🗕 | 21 • 22 | 10 K | . 9 |
| | ,300'N | | 200 | 060 |
| The state of the s | | | f \ \ \ \ \ \ \ \ \ \ \ \ \ \ \ \ \ \ \ | 23.4.1.2 |
| | 700 N | 25.29.26 | 29 3 0 5 | 28 |
| 5250 Z | ,100'N | 27 • 28 | | 9 |
| W.8 | 300'N | 29 • 30 | | J. 1500 |
| White the state of | | () S | 3 | |
| SIL SIL | QO, MS 3 | 31 • 32 | 53 54 | 598 . 99 |
| - 3) (N) Sh 2 | OO'N LA | 33 4 34 | 55 156 | 3222 100 1.101 |
| SCALE B | 00' 8 | | 7 33 5 7 5 33 5 7 5 5 7 5 5 7 5 5 7 5 5 7 5 5 7 5 5 7 | 102 103 |
| | | 2 3 2 2 2 2 2 2 2 2 2 2 2 2 2 2 2 2 2 2 | | |
| | 00/55 | 3300 | E . W . 58 | 7 7 9 W 4 9 5 |
| 2,000 | 500's | 706 | | 1063 107 |
| | S. P. C | 010,27 | 0 5 60 | 801 . son |
| 31 | | 32 | | 335 |
| 1 28 E G | 84SRN | 2,70 | O'S TE SO SIL | CONTRACTOR OF THE PARTY OF THE |
| | Y / Y / | C) X Carly | une Tonal | Sono Carries |

All SLICK Location Monuments are tied to the NE Corner of Section 32, T 8 S - R 28 E, G & SRM, Graham County, AZ.

All SLICK Claims are 600' X 1,500' except SLICK 51,52 and 90, which are 300' X 1,500'.



Millrock Alaska LLC
III West 16th Avenue
Bristol Bay Building, 3rd Floor
Anchorage, AK 99501

= Location Monument

Claim Corner/End Center Monument

ALL MONUMENTS ARE SUBSTANTIAL

POSTS, 4' ABOVE GROND.

Attached To And 28 ATELL Made A Part Off 29 Notice Page 2 Of 2



2008-03296
Pase 1 of 2
Requested By: XPLORE, LLC Wends John, Graham Counts Recorder 04-25-2008 09:14 AM Recordins Fee \$13.00



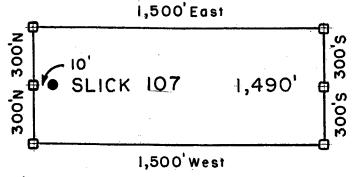
ARIZONA NOTICE OF LOCATION (Lode Claim)

| NOTICE IS HEREBY GIVEN THAT MILLROCK ALASKA LLC, whose mailing address is 111 West |
|---|
| 16 th Avenue, Bristol Bay Building, 3 rd Floor, Anchorage, AK 99501, by its undersigned agent, makes this |
| location of the SLICK lode mining claim, in the Unknown Mining District, Graham |
| County, Arizona. |
| The general course of the claim is from East to West, and said claim is located within |
| ,,,,, quarter(s) of Section(s)3, Township 8S, Range 28E, |
| GSRB&M, Graham County, Arizona. |
| This claim is 1500 feet in length and 600 feet in width. |
| This Notice of Location is posted on the center line of the claim. |
| The claim runs from the location monument on which this notice is posted $1,490$ feet in a E'ly |
| direction to the East end line and feet in a W'ly direction to the West end line. The claim |
| boundaries are marked by six monuments, one at each corner and one at the center of each end line. The |
| location monument on which this notice is posted is situated within Section, Township 8S, |
| Range 28E, GSRB&M, Graham County, Arizona, and is approximately 1,500 feet South and |
| 3,010 feet East from the NE corner of Section 32, Township 8S, Range 28E, GSRB&M, Graham |
| County, Arizona. |
| The undersigned claims the ground as depicted on the map which is attached to a copy of this |
| Notice of Location filed in the office of the County Recorder, Graham County, Safford, Arizona. |
| The claim has been monumented in accordance with State and Federal law. Corner and location |
| monuments are substantial posts projecting at least four feet above the ground. |
| Located, dated, and posted on the ground this day of _FEBRUARY_, 2008. |
| |
| Millrock Alaska LLC (Owner) |
| H. H. |
| By (Agent) |

| -3,010' EAST | R 28 E, G & SRM |
|--------------------|--|
| 93 | 3,900 N 3,500 N 3,500 N 3,500 N |
| 28 | 160 16 27 - 27 00 N |
| 98.99 | Lison No. |
| 108 - 101 | S 1594 |
| 194 195 | 205, 900 S SGALE |
| 108 109 5 103 3 | 34 34 35 35 35 35 35 35 |

All SLICK Location Monuments are tied to the NE Corner of Section 32, T 8 S - R 28 E, G & SRM, Graham County, AZ.

All SLICK Claims are 600' X 1,500' except SLICK 51,52 and 90, which are 300' X 1,500'.



Millrock Alaska LLC III West 16th Avenue Bristol Bay Building, 3rd Floor Anchorage, AK 99501 • = Location Monument

□ = Claim Corner/End Center Monument
 ALL MONUMENTS ARE SUBSTANTIAL
 POSTS, 4' ABOVE GROUND.

Attached To And 28 AND AZ STATE OF AND AZ STATE OF AZ

2008-03297







ARIZONA NOTICE OF LOCATION (Lode Claim)

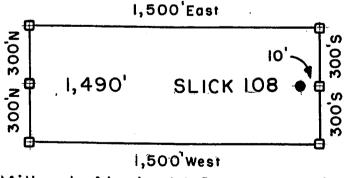
PHOENIX, ARIZONA ÷0

| NOTICE IS HEREBY GIVEN THAT MILLROCK ALASKA LLC, whose mailing address is 111 West |
|---|
| 16 th Avenue, Bristol Bay Building, 3 rd Floor, Anchorage, AK 99501, by its undersigned agent, makes this |
| location of the SLICK /08 lode mining claim, in the Unknown Mining District, Graham |
| County, Arizona. |
| The general course of the claim is from East to West, and said claim is located within, |
| , NwtNE, quarter(s) of Section(s) 33 , Township 8S, Range 28E, |
| GSRB&M, Graham County, Arizona. |
| This claim is 1500 feet in length and 600 feet in width. |
| This Notice of Location is posted on the center line of the claim. |
| The claim runs from the location monument on which this notice is posted/O feet in a E'ly |
| direction to the East end line and 1490 feet in a W'ly direction to the West end line. The claim |
| boundaries are marked by six monuments, one at each corner and one at the center of each end line. The |
| location monument on which this notice is posted is situated within Section 33 , Township 8S, |
| Range 28E, GSRB&M, Graham County, Arizona, and is approximately 2,/00 feet South and |
| Z,990 feet East from the NE corner of Section 32, Township 8S, Range 28E, GSRB&M, Graham |
| County, Arizona. |
| The undersigned claims the ground as depicted on the map which is attached to a copy of this |
| Notice of Location filed in the office of the County Recorder, Graham County, Safford, Arizona. |
| The claim has been monumented in accordance with State and Federal law. Corner and location |
| monuments are substantial posts projecting at least four feet above the ground. |
| Located, dated, and posted on the ground thisATH day of _FEBRUARY_, 2008. |
| |
| Millrock Alaska LLC (Owner) |
| |
| By (Agent) |

| | | | <u> </u> |
|--|--------------------------|-------------------|------------------------|
| 5,250 N | 10 3 10 | 00 - 00 | 90 - 93 |
| 5,100' N | 17 18 (3 | | 90 • 9 |
| 4,500'N | 7 | | |
| | | | July 3 |
| 3,900'N | 21 - 22 | | 9 |
| 3,300'N | 23 . 24 | 3200 | 60 |
| 2,700 N | 25 - 2 0 26 | | 28 |
| | | 29 3 6 | 28 |
| 2,100 N | 27 • 28 | | 9 |
| 8 3 5 5 6 10 10 10 10 10 10 10 10 10 10 10 10 10 | 2.9 • 30 | | 9 |
| 900'NS | 31 9.32 | 53 \$54 | 98 . 99 |
| | | 1 9 M 2 1 | nail. |
| | 33 4 34 | 55 156 | 3333 100 101 |
| SCALE 300' S | | 7 N 25 7 7 33 5 7 | 102 103 |
| 1 inch =]325900 \$ | | 58 | 5 104 105 |
| 2,000 1,500 5 | 20 | | LA COMPANY |
| | | | 1000 |
| | 5 0 0 2,10 8 0,7 2,10 | 60 | 5, 40 g 109 |
| R 28 F G 8 SR | 1 270 | 0 5 6 | SIRO SALLS |
| | | No. | Constant of the second |
| PLICK 17 74 at all ada Cla | | | |

All SLICK Location Monuments are tied to the NE Corner of Section 32, T 8 S - R 28 E, G & SRM, Graham County, AZ.

All SLICK Claims are 600' X 1,500' except SLICK 51,52 and 90, which are 300' X 1,500'.



Millrock Alaska LLC III West 16th Avenue Bristol Bay Building, 3rd Floor Anchorage, AK 99501 = Location Monument

Claim Corner/End Center Monument

ALL MONUMENTS ARE BESTANTIAL

POSTS, 4'ABOVE PROUND. 28 A 9: 29

Attached To And Of 29

Made A Part Of

SLICK IO8 Location Notice Page 2 Of 2



2008 J3298 Pase 1 of 2

Pase 1 of 2 Requested By: XPLORE, LLC Wendy John, Graham County Recorder 04-25-2008 09:14 AM Recording Fee \$13.00

ARIZONA NOTICE OF LOCATION (Lode Claim)

B.L.M. AZ STATE OFFICE

2000 APR 28 A 9: 29

PHOENIX, ARIZONA

| NOTICE IS HEREBY GIVEN THAT MILLROCK ALASKA LLC, whose mailing address is 111 West |
|---|
| 16 th Avenue, Bristol Bay Building, 3 rd Floor, Anchorage, AK 99501, by its undersigned agent, makes this |
| location of the SLICK lode mining claim, in the Unknown Mining District, Graham |
| County, Arizona. |
| The general course of the claim is from East to West, and said claim is located within, |
| ,,,, quarter(s) of Section(s), Township 8S, Range 28E, |
| GSRB&M, Graham County, Arizona. |
| This claim is 1500 feet in length and 600 feet in width. |
| This Notice of Location is posted on the center line of the claim. |
| The claim runs from the location monument on which this notice is posted $1,490$ feet in a E'ly |
| direction to the East end line and/O feet in a W'ly direction to the West end line. The claim |
| boundaries are marked by six monuments, one at each corner and one at the center of each end line. The |
| location monument on which this notice is posted is situated within Section 33, Township 8S, |
| Range 28E, GSRB&M, Graham County, Arizona, and is approximately Z/OO feet South and |
| 3010 feet East from the NE corner of Section 32, Township 8S, Range 28E, GSRB&M, Graham |
| County, Arizona. |
| The undersigned claims the ground as depicted on the map which is attached to a copy of this |
| Notice of Location filed in the office of the County Recorder, Graham County, Safford, Arizona. |
| The claim has been monumented in accordance with State and Federal law. Corner and location |
| monuments are substantial posts projecting at least four feet above the ground. |
| Located, dated, and posted on the ground this 4TH day of FEBRUARY_, 2008. |
| Millrock Alaska LLC (Owner) |
| |

By DIAI

Minex Exploration

(Agent)

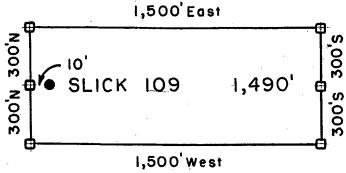
| -3,010° EAST | TE SE R 28 E, G & SRM | |
|-----------------|---|----------|
| 93 | 3,900 N 158 • 159 - 3,300 N | |
| 96 | 162 161 27 - 2700 N | NIE ON 2 |
| 98 . 99 | 1,500 N 00 1,500 N 1,500 | 8 |
| 102 103 | 205, 43, 900 S 357,357,357,357,357,357,357,357,357,357, | |
| | | 2,000 |

SLICK 13-34, et al Lode Claims - Located February 14-18, 2008

Graham County, AZ

All SLICK Location Monuments are tied to the NE Corner of Section 32, T 8 S - R 28 E, G & SRM, Graham County, AZ.

All SLICK Claims are 600' X 1,500' except SLICK 51,52 and 90, which are 300' X 1,500'.



Millrock Alaska LLC III West 16th Avenue Bristol Bay Building, 3rd Floor Anchorage, AK 99501 = Location Monument

□ = Claim Corner/End Center Monument
 ALL MONUMENTS ARE SUBSTANTIAL
 POSTS, 4' ABOVE GROUND.

Attached To And
Made A Part Of
SLICK 109 Location Notice
Page 2 Of 2



2008-03299

Pase 1 of 2

RECORDER AHAM COUN

Requested Ba: XPLORE, LLC Wendy John, Graham County Recorder 04-25-2008 09:14 AM Recording Fee \$13.00

ARIZONA NOTICE OF LOCATION (Lode Claim)

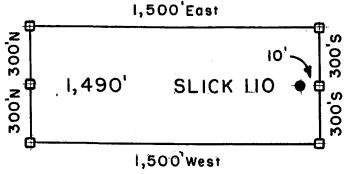
PHOENIX, ARIZONA 28 D ٠. N

| NOTICE IS HEREBY GIVEN THAT MILLROCK ALASKA LLC, whose mailing address is 111 West |
|---|
| 16 th Avenue, Bristol Bay Building, 3 rd Floor, Anchorage, AK 99501, by its undersigned agent, makes this |
| location of the SLICKlode mining claim, in the Unknown Mining District, Graham |
| County, Arizona. |
| The general course of the claim is from East to West, and said claim is located within, |
| The general course of the claim is from East to West, and said claim is located within,,,,,,, |
| GSRB&M, Graham County, Arizona. |
| This claim is 1500 feet in length and 600 feet in width. |
| This Notice of Location is posted on the center line of the claim. |
| The claim runs from the location monument on which this notice is posted/O feet in a E'ly |
| direction to the East end line and 1490 feet in a W'ly direction to the West end line. The claim |
| boundaries are marked by six monuments, one at each corner and one at the center of each end line. The |
| location monument on which this notice is posted is situated within Section 33, Township 8S, |
| Range 28E, GSRB&M, Graham County, Arizona, and is approximately Z, 700 feet South and |
| Z990 feet East from the NE corner of Section 32, Township 8S, Range 28E, GSRB&M, Graham |
| County, Arizona. |
| The undersigned claims the ground as depicted on the map which is attached to a copy of this |
| Notice of Location filed in the office of the County Recorder, Graham County, Safford, Arizona. |
| The claim has been monumented in accordance with State and Federal law. Corner and location |
| monuments are substantial posts projecting at least four feet above the ground. |
| Located, dated, and posted on the ground this day of _FEBRUARY_, 2008. |
| Millrock Alaska LLC (Owner) |
| By (Agent) |

| | | سيوي بسابي عبيان المناشات | | |
|-------------|---------------|---------------------------------------|-----------------|---------------|
| | 70,100 m/ -/- | 10 (7 10). | 573 700 | |
| 3202 | 5,100 N | 17 18 3 | 51 ** 52 | 90 • / 9 |
| | \ | \ \ \ \ \ \ \ \ \ \ \ \ \ \ \ \ \ \ \ | 1-1 | |
| | 4,500'N | 19 (20) | | y 9 |
| 324 | 23,900'N → - | 21 - 22 2 | 10 K | /- / o |
| | 3,300'N | | + (2 2 /) | |
| | 2,500 | 23 9 2 7 | 32807 | 0 |
| | 2,700N / - / | 25 - 29 26 | 29 > 3 6 | 28 |
| | 2,100'N | 27 28 | 20 | |
| TALL SE | | | | |
| | 1500 N | 29 • 30 | 80110 | 9 |
| | 900° NS | 31 7.32 | 53 54 | 98 . 99 |
| | | | S 211 - 2016 | |
| 300 | 300' N | 33 4 34 | 55 56 | 333 100 100 |
| SCALE SCALE | 300' 8 | | 0 N-5 / 13357 | 102 103 |
| Juinch = 7° | 900 | 2/0/N/2 | | STORY OF THE |
| | | 3300 | 0 E - W 58 | 2 Charles and |
| 2,000 | 1,500'5 | 06 | | 1063.10 |
| | a fr | 010 | 0 5 60 | 8018 109 |
| 31 | | 32 | | |
| | G-8-SRM | 2,70 | OO'S TELL | |
| | 2 4 /41 · 1/2 | a) X | nae Merze | Something. |
| | | | | |

All SLICK Location Monuments are tied to the NE Corner of Section 32, T 8 S - R 28 E, G & SRM, Graham County, AZ.

All SLICK Claims are 600' X 1,500' except SLICK 51,52 and 90, which are 300' X 1,500'.



Millrock Alaska LLC
III West 16th Avenue
Bristol Bay Building, 3rd Floor
Anchorage, AK 99501

- = Location Monument
- ## = Claim Corner/End Center Monument

 ALL MONUMENTS ARE SUBSTANTIAL

 POSTS, 4' ABOVE GROUND.

Attached To And Relived Made A Part Off Confession Notice Page 2 Of 2

2008-03300

Page 1 of 2

Requested By: XPLORE, LLC

Wendy John, Graham County Recorder 04-25-2008 09:14 AM Recording Fee \$13.00



PHOENIX, ARIZONA

ARIZONA NOTICE OF LOCATION (Lode Claim)

| NOTICE IS HEREBY GIVEN THAT MILLROCK ALASKA LLC, whose mailing address is 111 West |
|---|
| 16 th Avenue, Bristol Bay Building, 3 rd Floor, Anchorage, AK 99501, by its undersigned agent, makes this |
| location of the SLICKlode mining claim, in the Unknown Mining District, Graham |
| County, Arizona. |
| The general course of the claim is from East to West, and said claim is located within |
| ,, NE45E, quarter(s) of Section(s) 33_, Township 8S, Range 28E, |
| GSRB&M, Graham County, Arizona. |
| This claim is 1500 feet in length and 600 feet in width. |
| This Notice of Location is posted on the center line of the claim. |
| The claim runs from the location monument on which this notice is posted $1,490$ feet in a E'ly |
| direction to the East end line and feet in a W'ly direction to the West end line. The claim |
| boundaries are marked by six monuments, one at each corner and one at the center of each end line. The |
| location monument on which this notice is posted is situated within Section 33, Township 8S, |
| Range 28E, GSRB&M, Graham County, Arizona, and is approximately 2,700 feet South and |
| feet East from the NE corner of Section 32, Township 8S, Range 28E, GSRB&M, Graham |
| County, Arizona. |
| The undersigned claims the ground as depicted on the map which is attached to a copy of this |
| Notice of Location filed in the office of the County Recorder, Graham County, Safford, Arizona. |
| The claim has been monumented in accordance with State and Federal law. Corner and location |
| monuments are substantial posts projecting at least four feet above the ground. |
| Located, dated, and posted on the ground this 4TH day of _FEBRUARY_, 2008. |
| |
| Millrock Alaska LLC (Owner) |
| |
| By(Agent) |
| Minex Exploration |

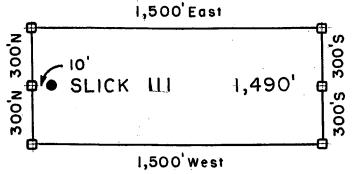
| -3,010' EAST | -4,490' EAST | 5,990' EAST 6,010' EAST | R 28 E, | G & S | SRM | 201 201 | |
|------------------------|-----------------|----------------------------------|--------------|---------|------------|-----------------|-------|
| - 60 - 60 - 1334 | 93 | 156 %-157 | 3,90 | O'N 2 | 3407-50 | PHOENX, A | |
| 066 | 9610 | 160 161 | 27 | 7 00 N | | ARIZONA ARIZONA | • |
| 100 | | 66 (167) | 1,500 | | | E | 35 |
| 103 4-16 | | 700 - 173 | 204 | 300 5 | 35713 | | 3594 |
| 1000.10 | 9/8 | 17 6 17 7 A | 206, 207. | 2 100 S | SCA inc | | |
| 11200 | | | | 2 0 s | | | V//// |

SLICK 13-34, et al Lode Claims - Located February 14-18, 2008

Graham County, AZ

All SLICK Location Monuments are tied to the NE Corner of Section 32, T 8 S - R 28 E, G & SRM, Graham County, AZ.

All SLICK Claims are 600' X 1,500' except SLICK 51,52 and 90, which are 300' X 1,500'.



Millrock Alaska LLC III West 16th Avenue Bristol Bay Building, 3rd Floor Anchorage, AK 99501

- = Location Monument
- ☐ = Claim Corner/End Center Monument
 ALL MONUMENTS ARE SUBSTANTIAL
 POSTS, 4'ABOVE GROUND.

Attached To And Made A Part Of SLICK III Location Notice Page 2 Of 2

2008-03301 Page 1 of 2 Requested By: XPLORE, LLC

Requested By: XPLORE, LLC Wendy John, Graham County Recorder 04-25-2008 09:14 AM Recording Fee \$13.00



ARIZONA NOTICE OF LOCATION (Lode Claim)

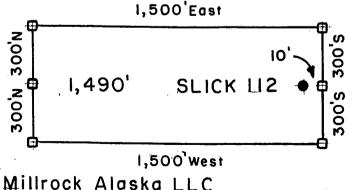
ZOO APR 28 A 9: 29
PHOENIX, ARIZONA

| NOTICE IS HEREBY GIVEN THAT MILLROCK ALASKA LLC, whose mailing address is 111 West |
|---|
| 16 th Avenue, Bristol Bay Building, 3 rd Floor, Anchorage, AK 99501, by its undersigned agent, makes this |
| location of the SLICKlode mining claim, in the Unknown Mining District, Graham |
| County, Arizona. |
| The general course of the claim is from East to West, and said claim is located within |
| , 5\omega \frac{45E}{5}, quarter(s) of Section(s) 33, Township 8S, Range 28E, |
| GSRB&M, Graham County, Arizona. |
| This claim is 1500 feet in length and 600 feet in width. |
| This Notice of Location is posted on the center line of the claim. |
| The claim runs from the location monument on which this notice is posted/O feet in a E'ly |
| direction to the East end line and $1,490$ feet in a W'ly direction to the West end line. The claim |
| boundaries are marked by six monuments, one at each corner and one at the center of each end line. The |
| location monument on which this notice is posted is situated within Section, Township 8S, |
| Range 28E, GSRB&M, Graham County, Arizona, and is approximately 3, 300 feet South and |
| Z,990 feet East from the NE corner of Section 32, Township 8S, Range 28E, GSRB&M, Graham |
| County, Arizona. |
| The undersigned claims the ground as depicted on the map which is attached to a copy of this |
| Notice of Location filed in the office of the County Recorder, Graham County, Safford, Arizona. |
| The claim has been monumented in accordance with State and Federal law. Corner and location |
| monuments are substantial posts projecting at least four feet above the ground. |
| Located, dated, and posted on the ground this day of _FEBRUARY, 2008. |
| |
| Millrock Alaska LLC (Owner) |
| $\mathcal{U} = \mathcal{U}_{1}$ |
| By (Agent) |

| | | | | سنــــــــــــــــــــــــــــــــــــ |
|---------------------------------------|----------|---------------|-----------------|--|
| 32 | | FO 33 TILES | 78 4/179 | 34 |
| 3;300°s — | 7 262 | MES TIES | 38433180-1181 | ¥209A |
| 00' s | 63: | 11477 | 82 4 83 | 200 |
| S S S S S S S S S S S S S S S S S S S | 64 | 216 70 167 | 194 III 145 | |
| 5,100 S | 3342 2 Q | N 8 1 1 1 9 C | 188 45187 | |
| 3300 F 00 S | 66, 3465 | 1297-1245 | 1967-189 | 24 |
| 6,300 s | 67 | 122-1-123 | 190,9191 | 2/6 |
| 6,900's | 68 | 12400-125 | 193 | \$ 218 |
| 5 7500 8 | 69 | 264 | 94 + 195 | 3220 |
| r | 1 | 11 | 11 | 1 |
| | ш | <u>ы</u> ш | ய ய | ш |
| SCALE 1 inch = 2,000' | 4 90 | 010 | ,010 ,010 | 8,990 |
| | | 0, k, 0, c | ຫັດ ຍັດ | ω, |
| R 2 | 8 E, G | & SRM | 1 | |

All SLICK Location Monuments are tied to the NE Corner of Section 32, T 8 S - R 28 E, G & SRM, Graham County, AZ.

All SLICK Claims are 600' X 1,500' except SLICK 51,52 and 90, which are 300' X 1,500'.



Millrock Alaska LLC
III West 16th Avenue
Bristol Bay Building, 3rd Floor
Anchorage, AK 99501

- = Location Monument
- ## Claim Corner/End Center Monument

 ALL MONUMENTS ARE SUBSTANTIAL

 POSTS, 4' ABOVE GROUND

Attached To And 28 SIMED Made A Part of SLICK II2 Location Notice Page 2 Of 2

2008-03302 Pase 1 of 2 Requested By: XPLORE, LLC Wendy John, Graham County Recorder 04-25-2008 09:14 AM Recording Fee \$13.00



ARIZONA NOTICE OF LOCATION (Lode Claim)

PHOENIX, ARIZON

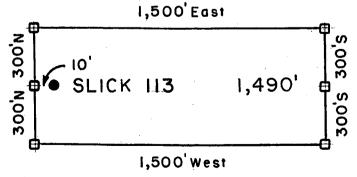
| NOTICE IS HEREBY GIVEN THAT MILLROCK ALASKA LLC, whose mailing address is 111 West |
|---|
| 16 th Avenue, Bristol Bay Building, 3 rd Floor, Anchorage, AK 99501, by its undersigned agent, makes this |
| location of the SLICK //3 lode mining claim, in the Unknown Mining District, Graham |
| County, Arizona. |
| The general course of the claim is from East to West, and said claim is located within, |
| ,, <u>5 E</u> , quarter(s) of Section(s) <u>33</u> , Township 8S, Range 28E, |
| GSRB&M, Graham County, Arizona. |
| This claim is 1500 feet in length and 600 feet in width. |
| This Notice of Location is posted on the center line of the claim. |
| The claim runs from the location monument on which this notice is posted $1,490$ feet in a E'ly |
| direction to the East end line and feet in a W'ly direction to the West end line. The claim |
| boundaries are marked by six monuments, one at each corner and one at the center of each end line. The |
| location monument on which this notice is posted is situated within Section 33 , Township 8S, |
| Range 28E, GSRB&M, Graham County, Arizona, and is approximately 3,300 feet South and |
| feet East from the NE corner of Section 32, Township 8S, Range 28E, GSRB&M, Graham |
| County, Arizona. |
| The undersigned claims the ground as depicted on the map which is attached to a copy of this |
| Notice of Location filed in the office of the County Recorder, Graham County, Safford, Arizona. |
| The claim has been monumented in accordance with State and Federal law. Corner and location |
| monuments are substantial posts projecting at least four feet above the ground. |
| Located, dated, and posted on the ground this day ofFEBRUARY_, 2008. |
| Millrock Alaska LLC (Owner) |

(Agent) By Minex Exploration

| 32 2,700 s 3,300 s 3,300 s 5,100 s 5,100 s 6,300 s 6,900 s | 63 63 64 65 66 3465 66 67 | 123 - 125 123 - 125 123 - 125 123 - 125 | 78 - 189 3843 BO - 181 87 - 183 186 - 189 190 - 193 | 34. 208. 218. 214. 216. |
|---|--|--|---|-------------------------------------|
| S 7,500' 8 SCALE I inch = 2,000' R 2 | 8 E, G | 3,010, E 8 SRM | 5,990' E 6,010' E | 8,990' E |

All SLICK Location Monuments are tied to the NE Corner of Section 32, T 8 S - R 28 E, G & SRM, Graham County, AZ.

All SLICK Claims are 600' X 1,500' except SLICK 51,52 and 90, which are 300' X 1,500'.



Millrock Alaska LLC III West 16th Avenue Bristol Bay Building, 3rd Floor Anchorage, AK 99501 • = Location Monument

= Claim Corner/End Center Monument

ALL MONUMENTS ARE SUBSTANTIAL

POSTS, 4 ABOVE GREUND.

Attached To And STATE STATE STATE STATE OF STATE

| 100 | 100 | 100 | 100 | 100 | 100 | 100 | 100 | 100 | 100 | 100 | 100 | 100 | 100 | 100 | 100 | 100 | 100 | 100 | 100 | 100 | 100 | 100 | 100 | 100 | 100 | 100 | 100 | 100 | 100 | 100 | 100 | 100 | 100 | 100 | 100 | 100 | 100 | 100 | 100 | 100 | 100 | 100 | 100 | 100 | 100 | 100 | 100 | 100 | 100 | 100 | 100 | 100 | 100 | 100 | 100 | 100 | 100 | 100 | 100 | 100 | 100 | 100 | 100 | 100 | 100 | 100 | 100 | 100 | 100 | 100 | 100 | 100 | 100 | 100 | 100 | 100 | 100 | 100 | 100 | 100 | 100 | 100 | 100 | 100 | 100 | 100 | 100 | 100 | 100 | 100 | 100 | 100 | 100 | 100 | 100 | 100 | 100 | 100 | 100 | 100 | 100 | 100 | 100 | 100 | 100 | 100 | 100 | 100 | 100 | 100 | 100 | 100 | 100 | 100 | 100 | 100 | 100 | 100 | 100 | 100 | 100 | 100 | 100 | 100 | 100 | 100 | 100 | 100 | 100 | 100 | 100 | 100 | 100 | 100 | 100 | 100 | 100 | 100 | 100 | 100 | 100 | 100 | 100 | 100 | 100 | 100 | 100 | 100 | 100 | 100 | 100 | 100 | 100 | 100 | 100 | 100 | 100 | 100 | 100 | 100 | 100 | 100 | 100 | 100 | 100 | 100 | 100 | 100 | 100 | 100 | 100 | 100 | 100 | 100 | 100 | 100 | 100 | 100 | 100 | 100 | 100 | 100 | 100 | 100 | 100 | 100 | 100 | 100 | 100 | 100 | 100 | 100 | 100 | 100 | 100 | 100 | 100 | 100 | 100 | 100 | 100 | 100 | 100 | 100 | 100 | 100 | 100 | 100 | 100 | 100 | 100 | 100 | 100 | 100 | 100 | 100 | 100 | 100 | 100 | 100 | 100 | 100 | 100 | 100 | 100 | 100 | 100 | 100 | 100 | 100 | 100 | 100 | 100 | 100 | 100 | 100 | 100 | 100 | 100 | 100 | 100 | 100 | 100 | 100 | 100 | 100 | 100 | 100 | 100 | 100 | 100 | 100 | 100 | 100 | 100 | 100 | 100 | 100 | 100 | 100 | 100 | 100 | 100 | 100 | 100 | 100 | 100 | 100 | 100 | 100 | 100 | 100 | 100 | 100 | 100 | 100 | 100 | 100 | 100 | 100 | 100 | 100 | 100 | 100 | 100 | 100 | 100 | 100 | 100 | 100 | 100 | 100 | 100 | 100 | 100 | 100 | 100 | 100 | 100 | 100 | 100 | 100 | 100 | 100 | 100 | 100 | 100 | 100 | 100 | 100 | 100 | 100 | 100 | 100 | 100 | 100 | 100 | 100 | 100 | 100 | 100 | 100 | 100 | 100 | 100 | 100 | 100 | 100 | 100 | 100 | 100 | 100 | 100 | 100 | 100 | 100 | 100 | 100 | 100 | 100


2008-03303
Page 1 of 2
Requested By: XPLORE, LLC
Wendy John, Graham County Recorder
04-25-2008 09:14 AM Recording Fee \$13.00



LLM. AZ STATE OFFICE 2000 APR 28 A 9: 30 PHOENIX, ARIZONA

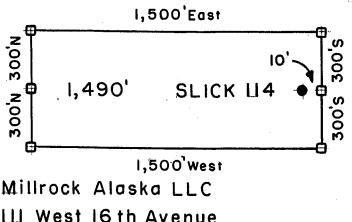
ARIZONA NOTICE OF LOCATION (Lode Claim)

| NOTICE IS HEREBY GIVEN THAT MILLROCK ALASKA LLC, whose mailing address is 111 West |
|---|
| 16 th Avenue, Bristol Bay Building, 3 rd Floor, Anchorage, AK 99501, by its undersigned agent, makes this |
| location of the SLICK / / 4 lode mining claim, in the Unknown Mining District, Graham |
| County, Arizona. |
| The general course of the claim is from East to West, and said claim is located within,,,, |
| GSRB&M, Graham County, Arizona. |
| This claim is 1500 feet in length and 600 feet in width. |
| This Notice of Location is posted on the center line of the claim. |
| The claim runs from the location monument on which this notice is posted feet in a E'ly direction to the East end line and <u>/.49</u> feet in a W'ly direction to the West end line. The claim |
| boundaries are marked by six monuments, one at each corner and one at the center of each end line. The |
| location monument on which this notice is posted is situated within Section 33, Township 8S, |
| Range 28E, GSRB&M, Graham County, Arizona, and is approximately 3,900 feet South and |
| 2,990 feet East from the NE corner of Section 32, Township 8S, Range 28E, GSRB&M, Graham |
| County, Arizona. |
| The undersigned claims the ground as depicted on the map which is attached to a copy of this |
| Notice of Location filed in the office of the County Recorder, Graham County, Safford, Arizona. |
| The claim has been monumented in accordance with State and Federal law. Corner and location |
| monuments are substantial posts projecting at least four feet above the ground. |
| Located, dated, and posted on the ground this day of _FEBRUARY, 2008. |
| Millrock Alaska LLC (Owner) By |



All SLICK Location Monuments are tied to the NE Corner of Section 32, T 8 S - R 28 E, G & SRM, Graham County, AZ.

All SLICK Claims are 600' X 1,500' except SLICK 51,52 and 90, which are 300' X 1,500'.



III West 16th Avenue Bristol Bay Building, 3rd Floor Anchorage, AK 99501 = Location Monument

Claim Corner/End Center Monument

ALL MONUMENTS ARE SUBSTANTIAL

POSTS, 4' ABOVE GROUND

Attached To And Part of School Notice Page 2 Of 2

2008-03304 Page 1 of 2 Requested By: XPLORE, LLC

Wendy John, Graham County Recorder 04-25-2008 09:14 AM Recording Fee \$13.00



PHOENIX, ARIZONA .0

ARIZONA NOTICE OF LOCATION (Lode Claim)

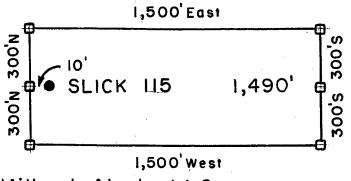
NOTICE IS HEREBY GIVEN THAT MILLROCK ALASKA LLC, whose mailing address is 111 West

| 16 th Avenue, Bristol Bay Building, 3 rd Floor, Anchorage, AK 99501, by its undersigned agent, makes this |
|---|
| location of the SLICKlode mining claim, in the Unknown Mining District, Graham |
| County, Arizona. |
| The general course of the claim is from East to West, and said claim is located within,,,,, quarter(s) of Section(s)3, Township 8S, Range 28E, |
| GSRB&M, Graham County, Arizona. |
| This claim is 1500 feet in length and 600 feet in width. |
| This Notice of Location is posted on the center line of the claim. |
| The claim runs from the location monument on which this notice is posted feet in a E'ly direction to the East end line and feet in a W'ly direction to the West end line. The claim |
| boundaries are marked by six monuments, one at each corner and one at the center of each end line. The |
| location monument on which this notice is posted is situated within Section |
| Range 28E, GSRB&M, Graham County, Arizona, and is approximately 3,900 feet South and 3,010 feet East from the NE corner of Section 32, Township 8S, Range 28E, GSRB&M, Graham |
| County, Arizona. |
| The undersigned claims the ground as depicted on the map which is attached to a copy of this |
| Notice of Location filed in the office of the County Recorder, Graham County, Safford, Arizona. |
| The claim has been monumented in accordance with State and Federal law. Corner and location |
| monuments are substantial posts projecting at least four feet above the ground. |
| Located, dated, and posted on the ground this day of _FEBRUARY_, 2008. |
| |
| Millrock Alaska LLC (Owner) By |

| 32. 2,790 \$ = 5 | 6 | POST PUZZ | 3843380 - 18 | 34-20B |
|----------------------------------|---|------------------|---|--------|
| 8 3 00 s 45 00 s | 63: | | B2 + B3 | 2167 |
| 5,00 S T 3305,00 S 6,390 S | 66 77 3445 3465 3465 3465 3465 3465 3465 3465 | 1207-121 | (B6 \ \ \ \ \ \ \ \ \ \ \ \ \ \ \ \ \ \ \ | 214 |
| 6,900's 5 7,500's | 69 | 264 25 | 192 193 | 3220 |
| SCALE | п | _0.0 Б. п. п. | Б. ОС | 90' E |
| l inch = 2,000' R 2 | 8 E, G | & SRM | 6, 9 9, 9 10, 0 | 066,8 |

All SLICK Location Monuments are tied to the NE Corner of Section 32, T 8 S - R 28 E, G & SRM, Graham County, AZ.

All SLICK Claims are 600' X 1,500' except SLICK 51,52 and 90, which are 300' X 1,500'.



Millrock Alaska LLC III West 16th Avenue Bristol Bay Building, 3rd Floor Anchorage, AK 99501 • = Location Monument

Claim Corner/End Center Monument

ALL MONUMENTS ARE SUBSTANTIAL

POSTS, 4' ABOVE GROUND

Attached To And 28 STATE OF ST

2008-03305
Page 1 of 2
Requested By: XPLORE, LLC
Wendy John, Graham County Recorder
04-25-2008 09:14 AM Recording Fee \$13.00



ARIZONA NOTICE OF LOCATION (Lode Claim)

B.L.M. AZ STATE OFFI

2000 APR 28 A 9: 1

PHOENIX, ARIZONA

| NOTICE IS HEREBY GIVEN THAT MILLROCK ALASKA LLC, whose mailing address is 111 West |
|---|
| 16 th Avenue, Bristol Bay Building, 3 rd Floor, Anchorage, AK 99501, by its undersigned agent, makes this |
| location of the SLICKlode mining claim, in the Unknown Mining District, Graham |
| County, Arizona. |
| The general course of the claim is from East to West, and said claim is located within, |
| , <u>5w45E</u> , quarter(s) of Section(s) <u>33</u> , Township 8S, Range 28E, |
| GSRB&M, Graham County, Arizona. |
| This claim is 1500 feet in length and 600 feet in width. |
| This Notice of Location is posted on the center line of the claim. |
| The claim runs from the location monument on which this notice is posted/ O feet in a E'ly |
| direction to the East end line and 1,490 feet in a W'ly direction to the West end line. The claim |
| boundaries are marked by six monuments, one at each corner and one at the center of each end line. The |
| location monument on which this notice is posted is situated within Section 33 , Township 8S, |
| Range 28E, GSRB&M, Graham County, Arizona, and is approximately 4,500 feet South and |
| 2,990 feet East from the NE corner of Section 32, Township 8S, Range 28E, GSRB&M, Graham |
| County, Arizona. |
| The undersigned claims the ground as depicted on the map which is attached to a copy of this |
| Notice of Location filed in the office of the County Recorder, Graham County, Safford, Arizona. |
| The claim has been monumented in accordance with State and Federal law. Corner and location |
| monuments are substantial posts projecting at least four feet above the ground. |
| Located, dated, and posted on the ground this 4+TH day of _FEBRUARY, 2008. |
| Millrock Alaşka LLC (Owner) |
| |

Ву

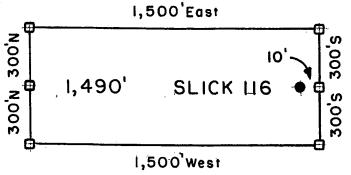
Minex Exploration

(Agent)

| 32 2,790,5 | 6,6 | 3350 | 8 479 | 34 |
|----------------------------|--------|--|-----------------------|----------|
| 3,300 s | 62 | maconia (| 3843 80 - 191 | 209 |
| ao s | 63: | | 82 4 93 | 1200 210 |
| S S S S S S S S S S | 64 | THE PROPERTY OF THE PARTY OF TH | 100 84 11 0 85 | |
| 5,00 S | 3342 | 1956 | 136 187 | |
| 330% - 00°S | 66 346 | 1207-121 | 1867-189 | 2 |
| 9 6,300 s | 67 | 722-1-123 | 190,949 | 216 |
| 6,9 00's | 68 | 124-0-125 | | (8) 218 |
| 5 7,500 8 | 69 | 1264 | 194 / 195 | 3220 |
| | 1 | A A | † † | 1 |
| | ш | ப்பு ப்ப | ៣ ២ | ш |
| SCALE | .064 | ,010 ,010 | ,010 ,010 | ,066,8 |
| 1 inch = 2,000' | | 0, W 0, O | υ, ο, | 8 |
| R 2 | 8 E, 6 | 8 SRM | | |

All SLICK Location Monuments are tied to the NE Corner of Section 32, T 8 S - R 28 E, G & SRM, Graham County, AZ.

All SLICK Claims are 600' X 1,500' except SLICK 51,52 and 90, which are 300' X 1,500'.



Millrock Alaska LLC III West 16th Avenue Bristol Bay Building, 3rd Floor Anchorage, AK 99501

- = Location Monument
- ☐ = Claim Corner/End Center Monument
 ALL MONUMENTS ARE SUBSTANTIAL
 POSTS, 4'ABOVE GROUND.

Attached To And Sand Necely Made A Part Action Notice Page 2 Of 2

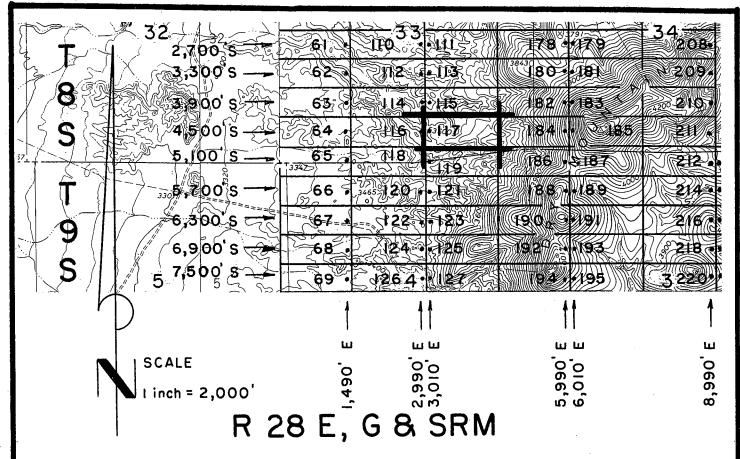
2008-03306
Page 1 of 2
Requested Bg: XPLORE, LLC Wendy John, Graham County Recorder 04-25-2008 09:14 AM Recordins Fee \$13.00



ARIZONA NOTICE OF LOCATION (Lode Claim)

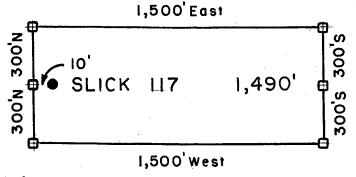
-0 ω

| NOTICE IS HEREBY GIVEN THAT MILLROCK ALASKA LLC, whose mailing address is 111 West |
|---|
| 16 th Avenue, Bristol Bay Building, 3 rd Floor, Anchorage, AK 99501, by its undersigned agent, makes this |
| location of the SLICK lode mining claim, in the Unknown Mining District, Graham |
| County, Arizona. |
| The general course of the claim is from East to West, and said claim is located within, |
| ,, <u>5E</u> , quarter(s) of Section(s) <u>33</u> , Township 8S, Range 28E, |
| GSRB&M, Graham County, Arizona. |
| This claim is 1500 feet in length and 600 feet in width. |
| This Notice of Location is posted on the center line of the claim. |
| The claim runs from the location monument on which this notice is posted 1490 feet in a E'ly |
| direction to the East end line and feet in a W'ly direction to the West end line. The claim |
| boundaries are marked by six monuments, one at each corner and one at the center of each end line. The |
| location monument on which this notice is posted is situated within Section 33 , Township 8S, |
| Range 28E, GSRB&M, Graham County, Arizona, and is approximately 4,500 feet South and |
| feet East from the NE corner of Section 32, Township 8S, Range 28E, GSRB&M, Graham |
| County, Arizona. |
| The undersigned claims the ground as depicted on the map which is attached to a copy of this |
| Notice of Location filed in the office of the County Recorder, Graham County, Safford, Arizona. |
| The claim has been monumented in accordance with State and Federal law. Corner and location |
| monuments are substantial posts projecting at least four feet above the ground. |
| Located, dated, and posted on the ground this day of <u>FEBRUARY</u> , 2008. |
| |
| Millrock Alaşka LLC (Owner) |
| |
| By(Agent) |
| Miney Exploration |



All SLICK Location Monuments are tied to the NE Corner of Section 32, T 8 S - R 28 E, G & SRM, Graham County, AZ.

All SLICK Claims are 600' X 1,500' except SLICK 51,52 and 90, which are 300' X 1,500'.



Millrock Alaska LLC
III West 16th Avenue
Bristol Bay Building, 3rd Floor
Anchorage, AK 99501

= Location Monument

Claim Corner/End Center Monument

ALL MONUMENTS ARE SUBSTANTIAL

POSTS, 4' ABOVE GROUND.

Attached To And Description

Made A Part Of School Notice

Page 2 Of 2

2008-03307

Pase 1 of 2
Requested By: XPLORE, LLC
Wendy John, Graham County Recorder
04-25-2008 09:14 AM Recording Fee \$13.00



ARIZONA NOTICE OF LOCATION (Lode Claim)

3.L.M. AZ STATE OFFICE

2000 APR 28 A 9: 31

PHOENIX, ARIZONA

| NOTICE IS HEREBY GIVEN THAT MILLROCK ALASKA LLC, whose mailing address is 111 West |
|---|
| 16 th Avenue, Bristol Bay Building, 3 rd Floor, Anchorage, AK 99501, by its undersigned agent, makes this |
| location of the SLICK lode mining claim, in the Unknown Mining District, Graham |
| County, Arizona. |
| The general course of the claim is from East to West, and said claim is located within, |
| GSRB&M, Graham County, Arizona. # 7 95-1728E, |
| This claim is 1500 feet in length and 600 feet in width. |
| This Notice of Location is posted on the center line of the claim. |
| The claim runs from the location monument on which this notice is posted/O feet in a E'ly |
| direction to the East end line and 1,490 feet in a W'ly direction to the West end line. The claim |
| boundaries are marked by six monuments, one at each corner and one at the center of each end line. The |
| location monument on which this notice is posted is situated within Section 33, Township 8S, |
| Range 28E, GSRB&M, Graham County, Arizona, and is approximately 5,100 feet South and |
| feet East from the NE corner of Section 32, Township 8S, Range 28E, GSRB&M, Graham |
| County, Arizona. |
| The undersigned claims the ground as depicted on the map which is attached to a copy of this |
| Notice of Location filed in the office of the County Recorder, Graham County, Safford, Arizona. |
| The claim has been monumented in accordance with State and Federal law. Corner and location |
| monuments are substantial posts projecting at least four feet above the ground. |
| Located, dated, and posted on the ground this day of february, 2008. |
| |

Millrock Alaska LLC (Owner)

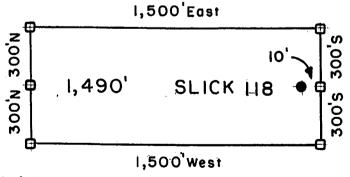
By _____(Agent)

Minex Exploration

| | | | | ــنـــــــ |
|---------------------------------------|------------|-------------------|--|------------|
| 32. | 6000 | PO 33 TILLS | 78 4479 | 34 |
| 33300°s — | 62 | INZ . I . WES | 3843 80 - 18 | |
| 3900' s | 63: | | 82 4 83 | 4200 200 |
| S S S S S S S S S S S S S S S S S S S | 784 | महाराज्य । | 184 - 185 | |
| | 3342 2 957 | N8 1995 | 136 15187 | |
| 330 F 00 S | 66 3465 | 1201-23 | 18 8 1 1 8 9 1 1 1 1 1 1 1 1 1 1 1 1 1 1 | 214 |
| 6,9 00's | 68 | | 190 191 | 7 8 2 18 |
| 5 7,500 s | | 264 | 93 - 195 | 3200 |
| | 1 | 4 1 | | 1 |
| | · · · | . ' ' Lu Lu | п . п | , m |
| SCALE | -064 | ,010 ,010 | ,010 | 9,990 |
| 1 inch = 2,000' | | 9,0 9,0 0,0 | က် (၁) (၁) | ຜ |
| R 28 | g E, G | & SRM | | |

All SLICK Location Monuments are tied to the NE Corner of Section 32, T 8 S - R 28 E, G & SRM, Graham County, AZ.

All SLICK Claims are 600' X 1,500' except SLICK 51,52 and 90, which are 300' X 1,500'.



Millrock Alaska LLC
III West 16th Avenue
Bristol Bay Building, 3rd Floor
Anchorage, AK 99501

- = Location Monument
- ## Claim Corner/End Center Monument

 ALL MONUMENTS ARE SUBSTANTIAL

 POSTS, 4' ABOVE GROUND. 28 A STATE OFFI

 Attached To Abd

Made A Part Of ₩ ☐ SLICK II8 Location Notice Page 2 Of 2

2008-03308

Pase 1 of 2

Requested Bs: XPLORE, LLC

Wends John, Graham Counts Recorder

04-25-2008 09:14 AM Recordins Fee \$13.00



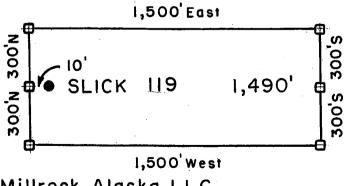
2000 APR 28 A 9: 31
PHOENIX, ARIZONA

ARIZONA NOTICE OF LOCATION (Lode Claim)

| 32 2,790 \$ 3,300 \$ 3,300 \$ 4,500 \$ 5,100 \$ 7 | 62 63 64 65 66 93465 | FO. S. LII.S. II.S. II.S | 78 4 779 180 - 181 182 183 188 188 | 34. 208 209 214 |
|---|-------------------------------------|--|--|--------------------------|
| 6,300 s 6,900's 5,7,500's SCALE I inch = 2,000' | 69 | 2,990' E 3,010' E | Э , 193 Э , 195 Э , 010, 9 Э , 010, 9 | 8,990' E - |
| R 2 | 8 E, G | 8 SRM | , | |

All SLICK Location Monuments are tied to the NE Corner of Section 32, T 8 S - R 28 E, G & SRM, Graham County, AZ.

All SLICK Claims are 600' X 1,500' except SLICK 51,52 and 90, which are 300' X 1,500'.



Millrock Alaska LLC III West 16th Avenue Bristol Bay Building, 3rd Floor Anchorage, AK 99501

- = Location Monument
- ## = Claim Corner/End Center Monument

 ALL MONUMENTS ARE SUBSTANTIAL

 POSTS, 4' ABOVE GREND.

Attached To And STATE OF STATE

2008-03309
Page 1 of 2
Requested By: XPLORE, LLC
Wendy John, Graham County Recorder
04-25-2008 09:14 AM Recording Fee \$13.00



ARIZONA NOTICE OF LOCATION (Lode Claim)

B.L.M. AZ STATE OFFI

2000 APR 28 A 9:

PHOENIX, ARIZONA

NOTICE IS HEREBY GIVEN THAT MILLROCK ALASKA LLC, whose mailing address is 111 West 16th Avenue, Bristol Bay Building, 3rd Floor, Anchorage, AK 99501, by its undersigned agent, makes this lode mining claim, in the Unknown Mining District, Graham location of the SLICK /ZO County, Arizona. The general course of the claim is from East to West, and said claim is located within ______, NW & NE, quarter(s) of Section(s) 4, Township 9S, Range 28E, GSRB&M, Graham County, Arizona. This claim is 1500 feet in length and 600 feet in width. This Notice of Location is posted on the center line of the claim. The claim runs from the location monument on which this notice is posted / feet in a E'ly direction to the East end line and 1,490 feet in a Wily direction to the West end line. The claim boundaries are marked by six monuments, one at each corner and one at the center of each end line. The location monument on which this notice is posted is situated within Section 4. Township 9S. Range 28E, GSRB&M, Graham County, Arizona, and is approximately 5,700 feet South and 2,990 feet East from the NE corner of Section 32, Township 8S, Range 28E, GSRB&M, Graham County, Arizona. The undersigned claims the ground as depicted on the map which is attached to a copy of this Notice of Location filed in the office of the County Recorder, Graham County, Safford, Arizona. The claim has been monumented in accordance with State and Federal law. Corner and location monuments are substantial posts projecting at least four feet above the ground. Located, dated, and posted on the ground this ____I4-TH _ day of <u>FEBRUARY</u>, 2008.

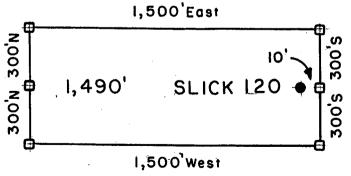
Millrock Alaska LLC (Owner)

By _____(Agent)
Minex Exploration

| 32 2,790 \$ 3,300 \$ 3,300 \$ 4,500 \$ 5,100 \$ 6,500 \$ 6,900 \$ | 63 63 65 66 3342 66 3465 | 110 3 111 5 113 113 113 113 113 113 113 113 | 184 - 185 184 - 185 186 - 187 | 34.08. 208. 212. |
|--|--|---|-------------------------------------|------------------------|
| SCALE 1 inch = 2,000' | 8 E, G | 64. 3.010. 68. SRM | 5,990' E 6,010' E | 8,990' E - |

All SLICK Location Monuments are tied to the NE Corner of Section 32, T 8 S - R 28 E, G & SRM, Graham County, AZ.

All SLICK Claims are 600' X 1,500' except SLICK 51,52 and 90, which are 300' X 1,500'.



Millrock Alaska LLC
III West 16th Avenue
Bristol Bay Building, 3rd Floor
Anchorage, AK 99501

= Location Monument

= Claim Corner/End Center Monument

ALL MONUMENTS ARE SUBSTANTIAL

POSTS, 4' ABOVE GROUND,

Attached To And 28 Z STATE OF SLICK 120 Location Notice Page 2 Of 2

2008-03310
Pase 1 of 2
Requested By: XPLORE, LLC
Wendy John, Graham County Recorder
04-25-2008 09:14 AM Recording Fee \$13.00



ARIZONA NOTICE OF LOCATION (Lode Claim)

PHOENIX, ARIZONA RECEIVED AZ STATE OFFICE 28

| NOTICE IS HEREBY GIVEN THAT MILLROCK ALASKA LLC, whose mailing address is 111 West |
|---|
| 16 th Avenue, Bristol Bay Building, 3 rd Floor, Anchorage, AK 99501, by its undersigned agent, makes this |
| location of the SLICK/Z/lode mining claim, in the Unknown Mining District, Graham |
| County, Arizona. |
| The general course of the claim is from East to West, and said claim is located within |
| ,,,,, quarter(s) of Section(s), Township 9S, Range 28E, |
| GSRB&M, Graham County, Arizona. |
| This claim is 1500 feet in length and 600 feet in width. |
| This Notice of Location is posted on the center line of the claim. |
| The claim runs from the location monument on which this notice is posted $1,490$ feet in a E'ly |
| direction to the East end line and feet in a W'ly direction to the West end line. The claim |
| boundaries are marked by six monuments, one at each corner and one at the center of each end line. The |
| location monument on which this notice is posted is situated within Section, Township 9S, |
| Range 28E, GSRB&M, Graham County, Arizona, and is approximately 5,700 feet South and |
| 3010 feet East from the NE corner of Section 32, Township 8S, Range 28E, GSRB&M, Graham |
| County, Arizona. |
| The undersigned claims the ground as depicted on the map which is attached to a copy of this |
| Notice of Location filed in the office of the County Recorder, Graham County, Safford, Arizona. |
| The claim has been monumented in accordance with State and Federal law. Corner and location |
| monuments are substantial posts projecting at least four feet above the ground. |
| Located, dated, and posted on the ground this 4TH day of FEBRUARY_, 2008. |
| |
| Millrock Alaska LLC (Owner) |
| |
| By(Agent) |
| Minex Exploration |

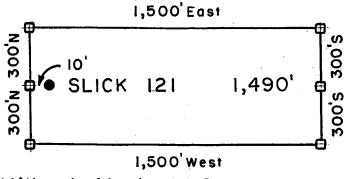
| 32 2,790 s 3,300 s 3,300 s 4,500 s 5,100 s 7 | 64 65 66 334 66 67 | 110 3 3 112 113 113 113 113 113 113 113 113 | 78 4 179 3843 80 4 18 884 1 83 786 1 187 186 1 182 | 3.4.2.08 2.09 2.09 2.14 2.14 2.16 |
|--|-----------------------------------|---|--|--|
| 6,900's 7,500's 5 7,500's 1 inch = 2,000' | 1,490' E | 3 010 °E SRM | 5,990' E 6,010' E | 8,990' E |

SLICK 13-34, et al Lode Claims - Located February 14-18, 2008

Graham County, AZ

All SLICK Location Monuments are tied to the NE Corner of Section 32, T 8 S - R 28 E, G & SRM, Graham County, AZ.

All SLICK Claims are 600' X 1,500' except SLICK 51,52 and 90, which are 300' X 1,500'.



Millrock Alaska LLC III West 16th Avenue Bristol Bay Building, 3rd Floor Anchorage, AK 99501 • = Location Monument

= Claim Corner/End Center Monument

ALL MONUMENTS ARE SUBSTANTIAL

POSTS, 4' ABOVE GROUND.

Attached To And Mark Received Made A Part of 28 STATION Notice Page 2 Of 2 Of 2

2008-03311 Page 1 of 2 Requested By: XPLORE, LLC Wendy John, Graham County Recorder 04-25-2008 09:14 AM Recording Fee \$13.00

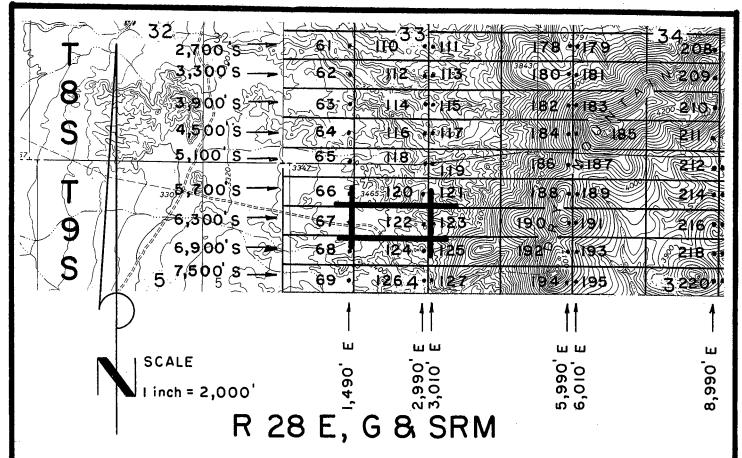


ARIZONA NOTICE OF LOCATION (Lode Claim)

PHOENIX, ARIZONA 28 D ٥.

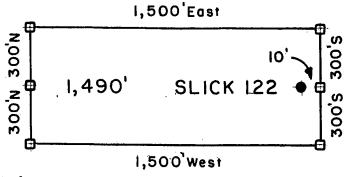
| NOTICE IS HEREBY GIVEN THAT MILLROCK ALASKA LLC, whose mailing address is 111 West |
|---|
| 16 th Avenue, Bristol Bay Building, 3 rd Floor, Anchorage, AK 99501, by its undersigned agent, makes this |
| location of the SLICK /ZZ lode mining claim, in the Unknown Mining District, Graham |
| County, Arizona. |
| The general course of the claim is from East to West, and said claim is located within |
| , NwtNE, quarter(s) of Section(s) 4 Township 9S, Range 28E, |
| GSRB&M, Graham County, Arizona. |
| This claim is 1500 feet in length and 600 feet in width. |
| This Notice of Location is posted on the center line of the claim. |
| The claim runs from the location monument on which this notice is posted/O feet in a E'ly |
| direction to the East end line and 1490 feet in a W'ly direction to the West end line. The claim |
| boundaries are marked by six monuments, one at each corner and one at the center of each end line. The |
| location monument on which this notice is posted is situated within Section, Township 9S, |
| Range 28E, GSRB&M, Graham County, Arizona, and is approximately 6,300 feet South and |
| Z,990 feet East from the NE corner of Section 32, Township 8S, Range 28E, GSRB&M, Graham |
| County, Arizona. |
| The undersigned claims the ground as depicted on the map which is attached to a copy of this |
| Notice of Location filed in the office of the County Recorder, Graham County, Safford, Arizona. |
| The claim has been monumented in accordance with State and Federal law. Corner and location |
| monuments are substantial posts projecting at least four feet above the ground. |
| Located, dated, and posted on the ground this 4TH day of FEBRUARY, 2008. |
| Millrock Alaska I I C (Owner) |
| MINUUM MICHAELI |

By (Agent) Minex Exploration



All SLICK Location Monuments are tied to the NE Corner of Section 32, T 8 S - R 28 E, G & SRM, Graham County, AZ.

All SLICK Claims are 600' X 1,500' except SLICK 51,52 and 90, which are 300' X 1,500'.



Millrock Alaska LLC
III West 16th Avenue
Bristol Bay Building, 3rd Floor
Anchorage, AK 99501

= Location Monument

= Claim Corner/End Center Monument

ALL MONUMENTS ARE SUBSTANTIAL

POSTS, 4' ABOVE GROUND

Attached To And Silved
Made A Part Of Description Notice
Page 2 Of 2

2008-03312 Pase 1 of 2 Requested By: XPLORE, LLC Wendy John, Graham County Recorder 04-25-2008 09:14 AM Recording Fee \$13.00




ARIZONA NOTICE OF LOCATION (Lode Claim)

2000 APR 28 A .: 33
PHOENIX, ARIZONA

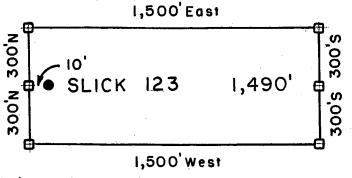
| NOTICE IS HEREBY GIVEN THAT MILLROCK ALASKA LLC, whose mailing address is 111 West |
|---|
| 16 th Avenue, Bristol Bay Building, 3 rd Floor, Anchorage, AK 99501, by its undersigned agent, makes this |
| location of the SLICK lode mining claim, in the Unknown Mining District, Graham |
| County, Arizona. |
| The general course of the claim is from East to West, and said claim is located within, |
| ,,,, quarter(s) of Section(s), Township 9S, Range 28E, |
| GSRB&M, Graham County, Arizona. |
| This claim is 1500 feet in length and 600 feet in width. |
| This Notice of Location is posted on the center line of the claim. |
| The claim runs from the location monument on which this notice is posted 1.490 feet in a E'ly |
| direction to the East end line and/O feet in a W'ly direction to the West end line. The claim |
| boundaries are marked by six monuments, one at each corner and one at the center of each end line. The |
| location monument on which this notice is posted is situated within Section, Township 9S, |
| Range 28E, GSRB&M, Graham County, Arizona, and is approximately <u>6, 300</u> feet South and |
| 3010 feet East from the NE corner of Section 32, Township 8S, Range 28E, GSRB&M, Graham |
| County, Arizona. |
| The undersigned claims the ground as depicted on the map which is attached to a copy of this |
| Notice of Location filed in the office of the County Recorder, Graham County, Safford, Arizona. |
| The claim has been monumented in accordance with State and Federal law. Corner and location |
| monuments are substantial posts projecting at least four feet above the ground. |
| Located, dated, and posted on the ground this 14TH day of FERRVARY, 2008. |
| |
| Millrock Alaşka LLC (Owner) |
| |
| By(Agent) |

Minex/Exploration



All SLICK Location Monuments are tied to the NE Corner of Section 32, T 8 S - R 28 E, G & SRM, Graham County, AZ.

All SLICK Claims are 600' X 1,500' except SLICK 51,52 and 90, which are 300' X 1,500'.



Millrock Alaska LLC III West 16th Avenue Bristol Bay Building, 3rd Floor Anchorage, AK 99501

- = Location Monument
- ⊕ = Claim Corner/End Center Monument

 ALL MONUMENTS ARE SUBSTANTIAL

 POSTS, 4' ABOVE GROUND.

Attached To And AZ STATE NOT SLICK 123 Location Notice Page 2 Of 2

2008-03313
Page 1 of 2
Requested By: XPLORE, LLC
Wendy John, Graham County Recorder
04-25-2008 09:14 AM Recording Fee \$13.00



ARIZONA NOTICE OF LOCATION (Lode Claim)

2000 APR 28 A 9: 3
PHOENIX, ARIZONA

| 1.1 |
|---|
| NOTICE IS HEREBY GIVEN THAT MILLROCK ALASKA LLC, whose mailing address is 111 West |
| 16 th Avenue, Bristol Bay Building, 3 rd Floor, Anchorage, AK 99501, by its undersigned agent, makes this |
| location of the SLICK/ Z 4 lode mining claim, in the Unknown Mining District, Graham |
| County, Arizona. |
| The general course of the claim is from East to West, and said claim is located within, |
| , NwINE, quarter(s) of Section(s) 4 Township 9S, Range 28E, |
| GSRB&M, Graham County, Arizona. |
| This claim is 1500 feet in length and 600 feet in width. |
| This Notice of Location is posted on the center line of the claim. |
| The claim runs from the location monument on which this notice is posted feet in a E'ly |
| direction to the East end line and $1,490$ feet in a W'ly direction to the West end line. The claim |
| boundaries are marked by six monuments, one at each corner and one at the center of each end line. The |
| location monument on which this notice is posted is situated within Section, Township 9S, |
| Range 28E, GSRB&M, Graham County, Arizona, and is approximately <u>∠,9⊘⊘</u> feet South and |
| Z,990 feet East from the NE corner of Section 32, Township 8S, Range 28E, GSRB&M, Graham |
| County, Arizona. |
| The undersigned claims the ground as depicted on the map which is attached to a copy of this |
| Notice of Location filed in the office of the County Recorder, Graham County, Safford, Arizona. |
| The claim has been monumented in accordance with State and Federal law. Corner and location |
| monuments are substantial posts projecting at least four feet above the ground. |
| Located, dated, and posted on the ground this day of _FEBRUARY, 2008. |
| Millrock Alaska LLC (Owner) |
| Millrock Alaşka LLC (Owner) |

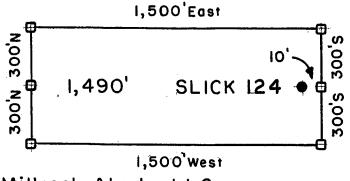
By _____(Agent)

Minex Exploration

| 7 77 111 | 2500 | <u> </u> | | |
|---|-----------------|----------------|---------------|--------------|
| 2,790 5 3 5 5 5 5 5 5 5 5 5 5 5 5 5 5 5 5 5 | 6 | Possibility | 78 4779 | 34 |
| 3,300 s | ~ ~ 62 % | WE STEEL STEEL | 3843 80 191 | E 209 |
| do s | 63: | 1 140 40 15 | 82 4 83 | 200 |
| \$ \$ \\ \ \ \ \ \ \ \ \ \ \ \ \ \ \ \ \ | 64 | Pla verbe | 784 1 385 | |
| 5,00's | 3340) | NB) | 186 14 187 | |
| 7 3305 COO'S - | 66 | 1207-1245 | 186-189 °° | |
| 6,390 S | 67 | 122 | Ge (Color) | |
| 6,9 00's | 68 | | | 762 |
| S / 5 7,500 s | 69 | 264-12 | | |
| | +242 P3 | 204 | | 3500 |
| ' D | † | 4 4 | † † | 1 |
| | ш | ப் ப் | ப ப | ш |
| SCALE | -0 | 00 0 | -06 | -06 |
| 1 inch = 2,000' | 4 . | 9,0 | တို့ ဝ | 8,990 |
| R 2 | 8 F G | & SRM | | ω |
| | <u> </u> | | • | ĺ |

All SLICK Location Monuments are tied to the NE Corner of Section 32, T 8 S - R 28 E, G & SRM, Graham County, AZ.

All SLICK Claims are 600' X 1,500' except SLICK 51,52 and 90, which are 300' X 1,500'.



Millrock Alaska LLC III West 16th Avenue Bristol Bay Building, 3rd Floor Anchorage, AK 99501

- = Location Monument
- ## = Claim Corner/End Center Monument

 ALL MONUMENTS ARE SUBSTANTIAL

 POSTS, 4' ABOVE GROUND.

Attached To And 28 Z STATE OF STATE OF SLICK 124 Location Notice Page 2 Of 2

(Agent)

2008-03314
Pase 1 of 2
Requested By: XPLORE, LLC
Wendy John, Graham County Recorder
04-25-2008 09:14 AM Recording Fee \$13.00



ARIZONA NOTICE OF LOCATION (Lode Claim)

B.L.M. AZ STATE OFFICE

2008 APR 28 A 9: 33

PHOENIX, ARIZONA

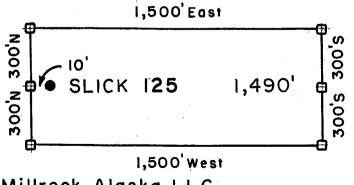
| NOTICE IS HEREBY GIVEN THAT MILLROCK ALASKA LLC, whose mailing address is 111 West |
|---|
| 16 th Avenue, Bristol Bay Building, 3 rd Floor, Anchorage, AK 99501, by its undersigned agent, makes this |
| location of the SLICK/ Z 5 lode mining claim, in the Unknown Mining District, Graham |
| County, Arizona. |
| The general course of the claim is from East to West, and said claim is located within, |
| ,,,,, quarter(s) of Section(s), Township 9S, Range 28E, |
| GSRB&M, Graham County, Arizona. |
| This claim is 1500 feet in length and 600 feet in width. |
| This Notice of Location is posted on the center line of the claim. |
| The claim runs from the location monument on which this notice is posted $1,490$ feet in a E'ly |
| direction to the East end line and/O feet in a W'ly direction to the West end line. The claim |
| boundaries are marked by six monuments, one at each corner and one at the center of each end line. The |
| location monument on which this notice is posted is situated within Section, Township 9S, |
| Range 28E, GSRB&M, Graham County, Arizona, and is approximately <u>6,900</u> feet South and |
| 30/0 feet East from the NE corner of Section 32, Township 8S, Range 28E, GSRB&M, Graham |
| County, Arizona. |
| The undersigned claims the ground as depicted on the map which is attached to a copy of this |
| Notice of Location filed in the office of the County Recorder, Graham County, Safford, Arizona. |
| The claim has been monumented in accordance with State and Federal law. Corner and location |
| monuments are substantial posts projecting at least four feet above the ground. |
| Located, dated, and posted on the ground this day of _FEBRUARY_, 2008. |
| Millrock Alaska LLC (Owner) |
| Millrock Alaska LLC (Owner) |

Minex/Exploration

| 7 30 LIL | C 57 (145) | | | 34 |
|---------------------------------------|------------|----------------|---|--------|
| 2,700 5 | | Po Julie | 73 47 79 | 7200 |
| 3,300°s | ~62 g | yrz: Genes | 3843180 - 18 | 209 |
| 8 300 s | 63: | 1147 115 | 82 983 | 200 |
| S S S S S S S S S S S S S S S S S S S | 64 A | 16 7 767 | \$\\\\\\\\\\\\\\\\\\\\\\\\\\\\\\\\\\\\\ | |
| 5,00 S | 3345 2 ONN | N8 | 188 187 | |
| 3300 F 00 S | 66 3465 | 1207-1215 | | 2 |
| 6,300 s | 67= | 122-125 | 10000 | 216 |
| 6,9 00's | 68. | 240 -125 | | § 218 |
| 5 7,500 s | 69 | 264 | 3 9 95 | 3200 |
| | 1 | A A | † † | 1 |
| | ш | <u>ய</u> ய | <u>и</u> и | ш - |
| SCALE 1 inch = 2,000' | -490 | 2,990 3,010 | 0,010,6 | 8,990 |
| R 2 | 8 E, G | 8 SRM | | ₩ |

All SLICK Location Monuments are tied to the NE Corner of Section 32, T 8 S - R 28 E, G & SRM, Graham County, AZ.

All SLICK Claims are 600' X 1,500' except SLICK 51,52 and 90, which are 300' X 1,500'.



Millrock Alaska LLC
III West 16th Avenue
Bristol Bay Building, 3rd Floor
Anchorage, AK 99501

- = Location Monument
- □ = Claim Corner/End Center Monument
 ALL MONUMENTS ARE SUBSTANTIAL
 POSTS, 4 ABOVE GROUND.

Attached To And AZ STATE Made A Part ARBCATTON AND AZ STATE OF SLICK 125 Location Notice Page 2 Of 2 3

(Agent)

2008-03315
Pase 1 of 2
Requested By: XPLORE, LLC
Wendy John, Graham County Recorder
04-25-2008 09:14 AM Recording Fee \$13.00



ARIZONA NOTICE OF LOCATION (Lode Claim)


B.L.M. AZ STATE OFFI

2008 APR 28 A 9: 3

PHOENIX, ARIZONA

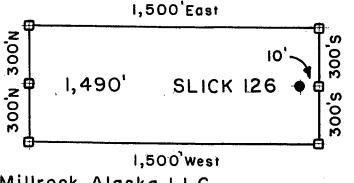
Ву.

Minex Exploration



All SLICK Location Monuments are tied to the NE Corner of Section 32, T 8 S - R 28 E, G & SRM, Graham County, AZ.

All SLICK Claims are 600' X 1,500' except SLICK 51,52 and 90, which are 300' X 1,500'.



Millrock Alaska LLC
III West 16th Avenue
Bristol Bay Building, 3rd Floor
Anchorage, AK 99501

- = Location Monument
- ## = Claim Corner/End Center Monument

 ALL MONUMENTS ARE SUBSTANTIAL

 POSTS, 4' ABOVE GROUND.

Attached To And 28 AZSTATE Made A Part of SLICK 126 Logation Notice Page 2 Of 2

2008-03316
Page 1 of 2
Requested By: XPLORE, LLC
Wendy John, Graham County Recorder
04-25-2008 09:14 AM Recording Fee \$13.00

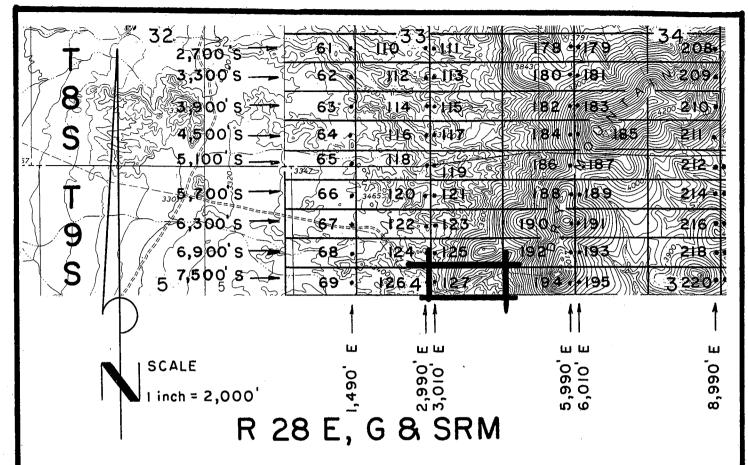


ARIZONA NOTICE OF LOCATION (Lode Claim)

BLM. AZ STATE OFFICE OFFICE AZ STATE OFFICE AZ STATE OFFICE AZ STATE OF AZ STA

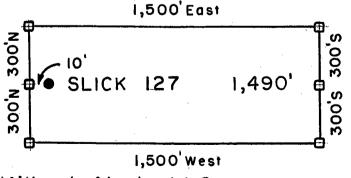
| NOTICE IS HEREBY GIVEN THAT MILLROCK ALASKA LLC, whose mailing address is 111 West |
|---|
| 16 th Avenue, Bristol Bay Building, 3 rd Floor, Anchorage, AK 99501, by its undersigned agent, makes this |
| location of the SLICK/ Z_7 lode mining claim, in the Unknown Mining District, Graham |
| County, Arizona. |
| The general course of the claim is from East to West, and said claim is located within |
| , NE43E, quarter(s) of Section(s) 4, Township 9S, Range 28E, |
| GSRB&M, Graham County, Arizona. |
| This claim is 1500 feet in length and 600 feet in width. |
| This Notice of Location is posted on the center line of the claim. |
| The claim runs from the location monument on which this notice is posted $1,490$ feet in a E'ly |
| direction to the East end line and feet in a W'ly direction to the West end line. The claim |
| boundaries are marked by six monuments, one at each corner and one at the center of each end line. The |
| location monument on which this notice is posted is situated within Section, Township 9S, |
| Range 28E, GSRB&M, Graham County, Arizona, and is approximately 7,500 feet South and |
| 3010 feet East from the NE corner of Section 32, Township 8S, Range 28E, GSRB&M, Graham |
| County, Arizona. |
| The undersigned claims the ground as depicted on the map which is attached to a copy of this |
| Notice of Location filed in the office of the County Recorder, Graham County, Safford, Arizona. |
| The claim has been monumented in accordance with State and Federal law. Corner and location |
| monuments are substantial posts projecting at least four feet above the ground. |
| Located, dated, and posted on the ground this day of <u>FEBRUARY</u> , 2008. |
| 3/ |
| Millrock Alaşka LLC (Owner) |
| |
| By (Agent) |

Minex Exploration



All SLICK Location Monuments are tied to the NE Corner of Section 32, T 8 S - R 28 E, G & SRM, Graham County, AZ.

All SLICK Claims are 600' X 1,500' except SLICK 51,52 and 90, which are 300' X 1,500'.



Millrock Alaska LLC
III West 16th Avenue
Bristol Bay Building, 3rd Floor
Anchorage, AK 99501

• = Location Monument

☐ = Claim Corner/End Center Monument
ALL MONUMENTS ARE SUBSTANTIAL
POSTS, 4' ABOVE GROUND.

Attached To And AZSTATE Made A Part AGE TO ANTION AND THE Page 2 Of 2 MARKS AND AND THE PAGE 2 MARKS AND THE PAG

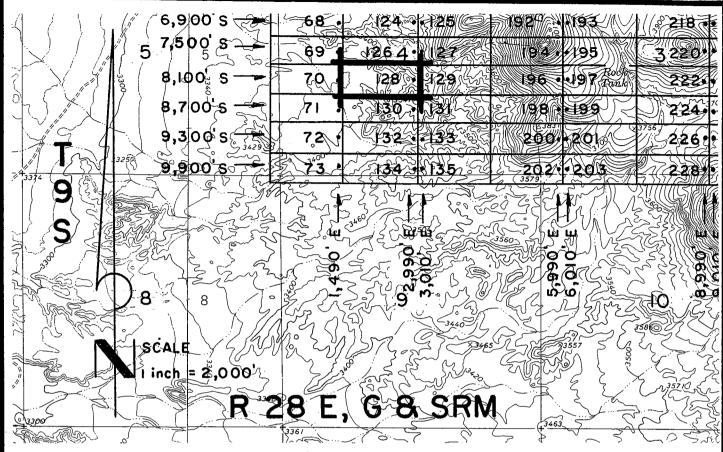
2008 3317
Pase 1 of 2
Requested By: XPLORE, LLC Wenda John, Graham Counta Recorder 04-25-2008 09:14 AM Recordina Fee \$13.00



ARIZONA NOTICE OF LOCATION (Lode Claim)

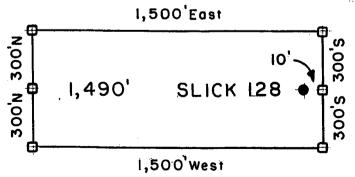
PHOENIX, ARIZON

By Minex/Exploration (Agent)



All SLICK Location Monuments are tied to the NE Corner of Section 32, T 8 S - R 28 E, G & SRM, Graham County, AZ.

All SLICK Claims are 600' X 1,500' except SLICK 51,52 and 90, which are 300' X 1,500'.



Millrock Alaska LLC
III West 16th Avenue
Bristol Bay Building, 3rd Floor
Anchorage, AK 99501

- = Location Monument
- E = Claim Corner/End Center Monument

 ALL MONUMENTS ARE SUBSTANTIAL

 POSTS, 4' ABOVE GROUND

Attached To And And ATTENDED Made A Part of SLICK 128 Location Notice Page 2 Of 2

(Agent)

2008-1318
Pase 1 of 2
Requested By: XPLORE, LLC
Wendy John, Graham County Recorder
04-25-2008 09:14 AM Recording Fee \$13.00



ARIZONA NOTICE OF LOCATION (Lode Claim)

PHOENIX, ARIZONA

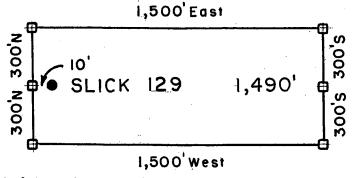
| NOTICE IS HEREBY GIVEN THAT MILLROCK ALASKA LLC, whose mailing address is 111 West |
|---|
| 16 th Avenue, Bristol Bay Building, 3 rd Floor, Anchorage, AK 99501, by its undersigned agent, makes this |
| location of the SLICK/Z 9lode mining claim, in the Unknown Mining District, Graham |
| County, Arizona. |
| The general course of the claim is from East to West, and said claim is located within, |
| ,, <u>5E</u> , quarter(s) of Section(s) <u>4</u> , Township 9S, Range 28E, |
| GSRB&M, Graham County, Arizona. |
| This claim is 1500 feet in length and 600 feet in width. |
| This Notice of Location is posted on the center line of the claim. |
| The claim runs from the location monument on which this notice is posted 1490 feet in a E'ly |
| direction to the East end line and/O feet in a W'ly direction to the West end line. The claim |
| boundaries are marked by six monuments, one at each corner and one at the center of each end line. The |
| location monument on which this notice is posted is situated within Section, Township 9S, |
| Range 28E, GSRB&M, Graham County, Arizona, and is approximately <u>8,/00</u> feet South and |
| 3.010 feet East from the NE corner of Section 32, Township 8S, Range 28E, GSRB&M, Graham |
| County, Arizona. |
| The undersigned claims the ground as depicted on the map which is attached to a copy of this |
| Notice of Location filed in the office of the County Recorder, Graham County, Safford, Arizona. |
| The claim has been monumented in accordance with State and Federal law. Corner and location |
| monuments are substantial posts projecting at least four feet above the ground. |
| Located, dated, and posted on the ground this day of _FEBRUARY_, 2008. |
| Millrock Alaska LLC (Owner) |
| |

Minex Exploration

| ∬ (6,9 00 S € | 68. | <u> </u> | 725 C | | 19341 | (8°218 mg |
|-----------------|----------|---|----------|---|----------|--|
| 5 7,500's | 69 | 1264 | | 92 | 195 | 320 |
| 8,100g S | 70, |] 128 | 29/4/2 | 196 • | 197 Rock | 2824 |
| 8,700'5 | 71 . | 9 30 | | | 199 | 224 |
| 9,300 S | 7,2 | 320 | 33 750 | 200 | 2010 | 226:19 |
| 9,900's | 73 | 7 34 29 | 35,00 | 202 | 203 | 223 6 2 1 1 1 1 1 1 5 1 1 1 1 1 1 1 1 1 1 1 1 |
| | | 3,60 | 7 ~~~ | | | 2 |
| 5 | 25 / (4) | | | | | |
| | 4 | 5 (S (S (S (S (S (S (S (S (S (| 6 | | | 2555 |
| 8 8 | | 277. 19 2017 19 | 3440 | - Constant | 7375 | 10 |
| SCALE | | 3/35/305 | 3 796 | | 557 | |
| 1 inch = 2,000' | | | | | | 135210x |
| R 32 | 8 E | , G 8 | SRN | 3463 | 3 | |
| | 3361 | 2000 | 0 | () () () () () () () () () () | 7 34 | Sing of |

All SLICK Location Monuments are tied to the NE Corner of Section 32, T 8 S - R 28 E, G & SRM, Graham County, AZ.

All SLICK Claims are 600' X 1,500' except SLICK 51,52 and 90, which are 300' X 1,500'.



Millrock Alaska LLC
III West 16th Avenue
Bristol Bay Building, 3rd Floor
Anchorage, AK 99501

• = Location Monument

Claim Corner/End Center Monument

ALL MONUMENTS ARE SUBSTANTIAL

POSTS, 4' ABOVE GROUND.

Attached To And Style of Made A Part Of SLICK 129 Location Notice Page 2 Of 2

2008-03319 Page 1 of 2 Requested By: XPLORE, LLC Wendy John, Graham County Recorder 04-25-2008 09:14 AM Recording Fee \$13.00



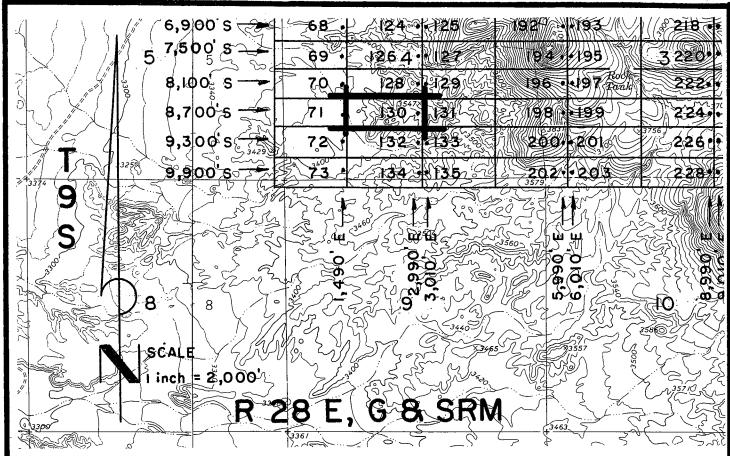
ARIZONA NOTICE OF LOCATION (Lode Claim)

PHOENIX, ARIZON ٠.

| NOTICE IS HEREBY GIVEN THAT MILLROCK ALASKA LLC, whose mailing address is 111 West |
|---|
| 16 th Avenue, Bristol Bay Building, 3 rd Floor, Anchorage, AK 99501, by its undersigned agent, makes this |
| location of the SLICK lode mining claim, in the Unknown Mining District, Graham |
| County, Arizona. |
| The general course of the claim is from East to West, and said claim is located within, |
| ,, 5\omega \frac{4}{5}\overline{E}, \text{ quarter(s) of Section(s) } 4, \text{ Township 9S, Range 28E,} |
| GSRB&M, Graham County, Arizona. |
| This claim is 1500 feet in length and 600 feet in width. |
| This Notice of Location is posted on the center line of the claim. |
| The claim runs from the location monument on which this notice is posted feet in a E'ly |
| direction to the East end line and 1490 feet in a W'ly direction to the West end line. The claim |
| boundaries are marked by six monuments, one at each corner and one at the center of each end line. The |
| location monument on which this notice is posted is situated within Section, Township 9S, |
| Range 28E, GSRB&M, Graham County, Arizona, and is approximately 8,700 feet South and |
| Z,990 feet East from the NE corner of Section 32, Township 8S, Range 28E, GSRB&M, Graham |
| County, Arizona. |
| The undersigned claims the ground as depicted on the map which is attached to a copy of this |
| Notice of Location filed in the office of the County Recorder, Graham County, Safford, Arizona. |
| The claim has been monumented in accordance with State and Federal law. Corner and location |
| monuments are substantial posts projecting at least four feet above the ground. |
| Located, dated, and posted on the ground this day of <u>FEBRUARY</u> , 2008. |
| Millrock Alaşka LLC (Owner) |

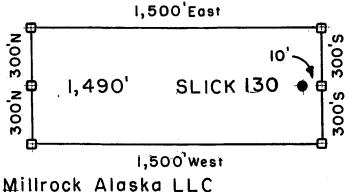
(Agent)

Minex Exploration



All SLICK Location Monuments are tied to the NE Corner of Section 32, T 8 S - R 28 E, G & SRM, Graham County, AZ.

All SLICK Claims are 600' X 1,500' except SLICK 51,52 and 90, which are 300' X 1,500'.



III West 16th Avenue
Bristol Bay Building, 3rd Floor
Anchorage, AK 99501

- = Location Monument
- ## = Claim Corner/End Center Monument

 ALL MONUMENTS ARE SUBSTANTIAL

 POSTS, 4' ABOVE GROUNDS

Attached To And Notice Page 2 Of 2

2008-03320
Pase 1 of 2
Requested Bs: XPLORE, LLC
Wends John, Graham Counts Recorder
04-25-2008 09:14 AM Recordins Fee \$13.00



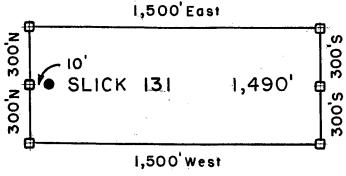
PHOENIX, ARIZONA 199 ÷ W L

ARIZONA NOTICE OF LOCATION (Lode Claim)

| (6,900 S | 68-1-124-1-124-1-14-14-14-14-14-14-14-14-14-14-14-14- |
|--|---|
| 5 7,500 s | 69 - 1264 - 125 320 |
| | 70 128 129 223 |
| 8,100° S 8,700° S | (3) |
| | 1 |
| 9,300 S | 7.2 1 32 333 1 200 201 226 1 |
| 325 9,900 S | 73 1 34 1 35 202 203 228 |
| 9 | And a second as the second of the second |
| | |
| 3 | 5 |
| The second second | |
| 8.8 | STANT |
| | 3440 |
| SCALE | Mo. 21/37/ 5/2015/5/5/5/5/5/5/5/5/5/5/5/5/5/5/5/5/5/5/ |
| inch = 2,000' | |
| 2,000 | |
| RZ | 28 E, G & SKM |
| The company of the co | 3361 3361 3 5 C SAE |

All SLICK Location Monuments are tied to the NE Corner of Section 32, T 8 S - R 28 E, G & SRM, Graham County, AZ.

All SLICK Claims are 600' X 1,500' except SLICK 51,52 and 90, which are 300' X 1,500'.



Millrock Alaska LLC
III West 16th Avenue
Bristol Bay Building, 3rd Floor
Anchorage, AK 99501

- = Location Monument
- ☐ = Claim Corner/End Center Monument
 ALL MONUMENTS ARE SUBSTANTIAL
 POSTS, 4' ABOVE GROUND.

Attached To And RECEIVED AZ STATE OF NOTICE Page 2 Of 2

(Agent)

2008-03321 Page 1 of 2 Requested By: XPLORE, LLC Wendy John, Graham County Recorder 04-25-2008 09:14 AM Recordins Fee \$13.00



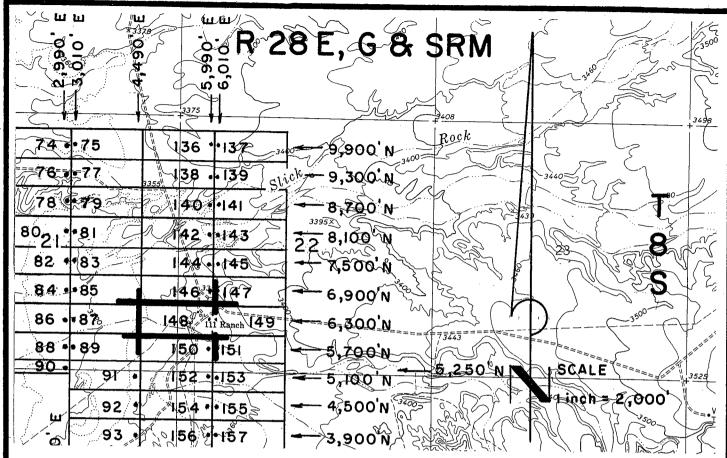
ARIZONA NOTICE OF LOCATION (Lode Claim)

PHOENIX, ARIZONA 200 ÷ ¥

| NOTICE IS HEREBY GIVEN THAT MILLROCK ALASKA LLC, whose mailing address is 111 West |
|---|
| 16 th Avenue, Bristol Bay Building, 3 rd Floor, Anchorage, AK 99501, by its undersigned agent, makes this |
| location of the SLICK 148 lode mining claim, in the Unknown Mining District, Graham |
| County, Arizona. |
| The general course of the claim is from East to West, and said claim is located within |
| , <u>5E</u> , <u>5</u> w, quarter(s) of Section(s) <u>Z1, ZZ</u> , Township 8S, Range 28E, |
| GSRB&M, Graham County, Arizona. |
| This claim is 1500 feet in length and 600 feet in width. |
| This Notice of Location is posted on the center line of the claim. |
| The claim runs from the location monument on which this notice is posted feet in a E'ly |
| direction to the East end line and 1,490 feet in a W'ly direction to the West end line. The claim |
| boundaries are marked by six monuments, one at each corner and one at the center of each end line. The |
| location monument on which this notice is posted is situated within Section Z Z, Township 8S, |
| Range 28E, GSRB&M, Graham County, Arizona, and is approximately 6,300 feet North and |
| 5,990 feet East from the NE corner of Section 32, Township 8S, Range 28E, GSRB&M, Graham |
| County, Arizona. |
| The undersigned claims the ground as depicted on the map which is attached to a copy of this |
| Notice of Location filed in the office of the County Recorder, Graham County, Safford, Arizona. |
| The claim has been monumented in accordance with State and Federal law. Corner and location |
| monuments are substantial posts projecting at least four feet above the ground. |
| Located, dated, and posted on the ground this day of _FEBRUARY_, 2008. |
| Millrock Alaska LLC (Owner) |

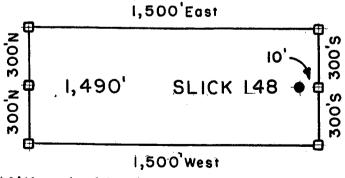
Ву

Minex Exploration



All SLICK Location Monuments are tied to the NE Corner of Section 32, T 8 S - R 28 E, G & SRM, Graham County, AZ.

All SLICK Claims are 600' X 1,500' except SLICK 51,52 and 90, which are 300' X 1,500'.



Millrock Alaska LLC
III West 16th Avenue
Bristol Bay Building, 3rd Floor
Anchorage, AK 99501

- = Location Monument
- ## Claim Corner/End Center Monument

 ALL MONUMENTS ARE SUBSTANTIAL

 POSTS, 4' ABOVE GROUND.

Attached To And 8 ZSTATE OF A STATE OF SLICK 148 Location Notice Page 2 Of 2

2008-U3322
Pase 1 of 2
Requested By: XPLORE, LLC
Wendy John, Graham County Recorder
04-25-2008 09:14 AM Recording Fee \$13.00



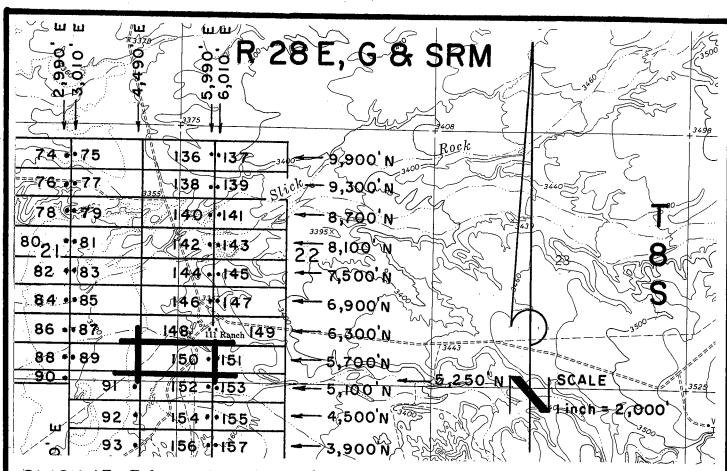
ARIZONA NOTICE OF LOCATION (Lode Claim)

B.L.M. AZ STATE OFF

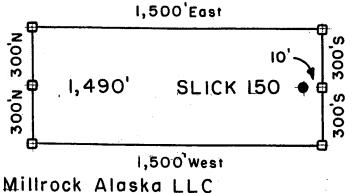
2008 APR 28 A 9:
PHOENIX. ARIZONA

NOTICE IS HEREBY GIVEN THAT MILLROCK ALASKA LLC, whose mailing address is 111 West 16th Avenue, Bristol Bay Building, 3rd Floor, Anchorage, AK 99501, by its undersigned agent, makes this location of the SLICK /50 lode mining claim, in the Unknown Mining District, Graham County, Arizona. The general course of the claim is from East to West, and said claim is located within 5w, quarter(s) of Section(s) 21,22, Township 8S, Range 28E, GSRB&M, Graham County, Arizona. This claim is 1500 feet in length and 600 feet in width. This Notice of Location is posted on the center line of the claim. The claim runs from the location monument on which this notice is posted / feet in a E'ly direction to the East end line and 1,490 feet in a W'ly direction to the West end line. The claim boundaries are marked by six monuments, one at each corner and one at the center of each end line. The location monument on which this notice is posted is situated within Section ___ZZ____, Township 8S, Range 28E, GSRB&M, Graham County, Arizona, and is approximately 5,700 feet North and 5,990 feet East from the NE corner of Section 32, Township 8S, Range 28E, GSRB&M, Graham County, Arizona. The undersigned claims the ground as depicted on the map which is attached to a copy of this Notice of Location filed in the office of the County Recorder, Graham County, Safford, Arizona. The claim has been monumented in accordance with State and Federal law. Corner and location monuments are substantial posts projecting at least four feet above the ground. Located, dated, and posted on the ground this 15TH day of FEBRUARY, 2008. Millrock Alaska LLC (Owner)

By ______(Agent)
Minex/Exploration



All SLICK Location Monuments are tied to the NE Corner of Section 32, T 8 S - R 28 E, G & SRM, Graham County, AZ.
All SLICK Claims are 600' X 1,500' except SLICK 51,52 and 90, which are 300' X 1,500'.



Millrock Alaska LLC
III West 16th Avenue
Bristol Bay Building, 3rd Floor
Anchorage, AK 99501

= Location Monument

Claim Corner/End Center Monument

ALL MONUMENTS ARE SUBSTANTIAL

POSTS, 4' ABOVE GROUND.

Attached To And ZSTATE OF Notice Page 2 Of 2

2008-03323 Page 1 of 2 Requested By: XPLORE, LLC Wendy John, Graham County Recorder 04-25-2008 09:14 AM Recording Fee \$13.00

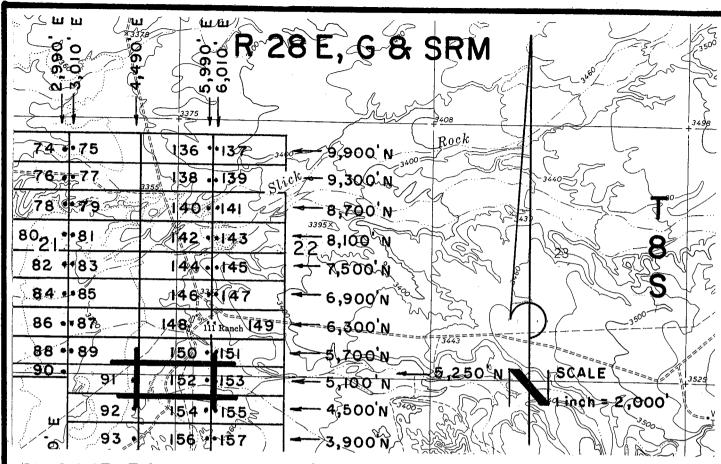


ARIZONA NOTICE OF LOCATION (Lode Claim)

BLLM. AZ STATE OFFICE

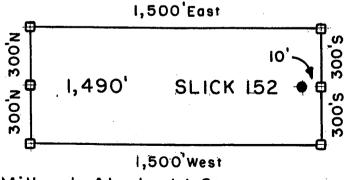
2000 APR 28 A 9: 34

PHOENIX, ARIZONA



All SLICK Location Monuments are tied to the NE Corner of Section 32, T 8 S - R 28 E, G & SRM, Graham County, AZ.

All SLICK Claims are 600' X 1,500' except SLICK 51,52 and 90, which are 300' X 1,500'.



Millrock Alaska LLC
III West 16th Avenue
Bristol Bay Building, 3rd Floor
Anchorage, AK 99501

= Location Monument

Attached To Apd AFE SELICK IS2 Location Notice Page 2 Of 2

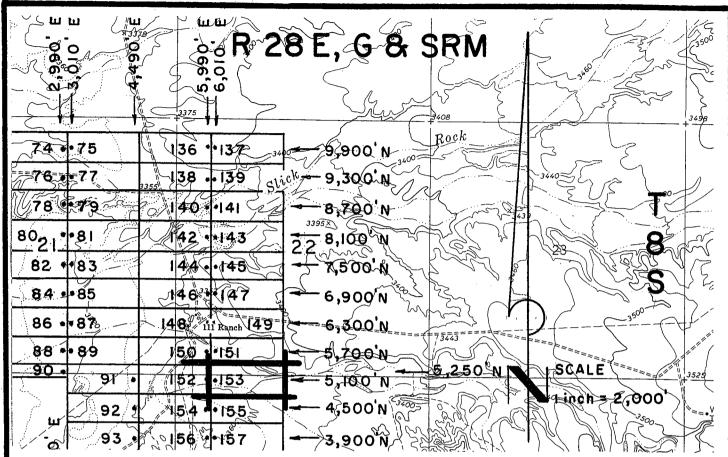
2008-03324
Pase 1 of 2
Requested By: XPLORE, LLC
Wendy John, Graham County Recorder
04-25-2008 09:14 AM Recordins Fee \$13.00



2000 APR 28 A 9: 35
PHOENIX, ARIZONA

ARIZONA NOTICE OF LOCATION (Lode Claim)

NOTICE IS HEREBY GIVEN THAT MILLROCK ALASKA LLC, whose mailing address is 111 West

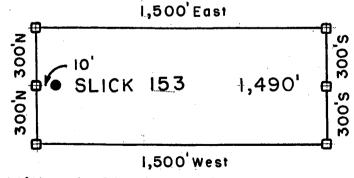


SLICK 13-34, et al Lode Claims - Located February 14-18, 2008

Graham County, AZ

All SLICK Location Monuments are tied to the NE Corner of Section 32, T 8 S - R 28 E, G & SRM, Graham County, AZ.

All SLICK Claims are 600' X 1,500' except SLICK 51,52 and 90, which are 300' X 1,500'.



Millrock Alaska LLC
III West 16th Avenue
Bristol Bay Building, 3rd Floor
Anchorage, AK 99501

= Location Monument

= Claim Corner/End Center Monument

ALL MONUMENTS ARE SUBSTANTIAL

POSTS, 4' ABOTE GROUND.

Attached Too And OFF SLICK 153 Location Notice Page 2 Of 2

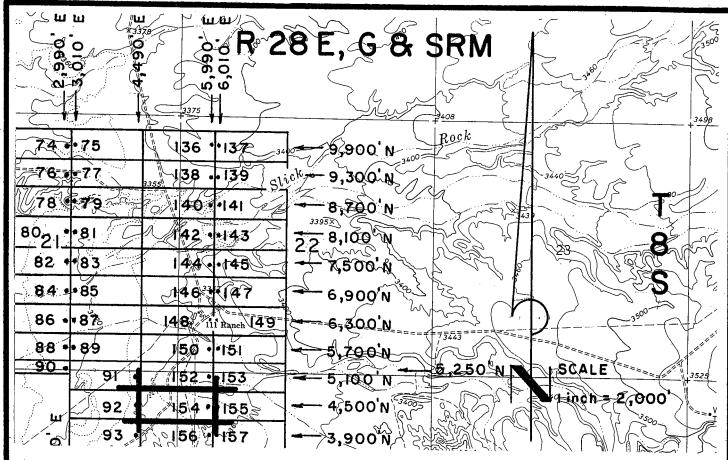
2008-03325
Pase 1 of 2
Requested Bas XPLORE, LLC Wends John, Graham Counts Recorder 04-25-2008 09:14 AM Recordins Fee \$13.00



ARIZONA NOTICE OF LOCATION (Lode Claim)

PHOENIX, ARIZONA D ..

| NOTICE IS HEREBY GIVEN THAT MILLROCK ALASKA LLC, whose mailing address is 111 West |
|---|
| 16 th Avenue, Bristol Bay Building, 3 rd Floor, Anchorage, AK 99501, by its undersigned agent, makes this |
| location of the SLICK lode mining claim, in the Unknown Mining District, Graham |
| County, Arizona. |
| The general course of the claim is from East to West, and said claim is located within |
| , <u>NE</u> , <u>N</u> w, quarter(s) of Section(s) <u>Z8,Z7</u> , Township 8S, Range 28E, |
| GSRB&M, Graham County, Arizona. |
| This claim is 1500 feet in length and 600 feet in width. |
| This Notice of Location is posted on the center line of the claim. |
| The claim runs from the location monument on which this notice is posted/O feet in a E'ly |
| direction to the East end line and 1,490 feet in a W'ly direction to the West end line. The claim |
| boundaries are marked by six monuments, one at each corner and one at the center of each end line. The |
| location monument on which this notice is posted is situated within Section 27, Township 8S, |
| Range 28E, GSRB&M, Graham County, Arizona, and is approximately 4,500 feet North and |
| 5,990 feet East from the NE corner of Section 32, Township 8S, Range 28E, GSRB&M, Graham |
| County, Arizona. |
| The undersigned claims the ground as depicted on the map which is attached to a copy of this |
| Notice of Location filed in the office of the County Recorder, Graham County, Safford, Arizona. |
| The claim has been monumented in accordance with State and Federal law. Corner and location |
| monuments are substantial posts projecting at least four feet above the ground. |
| Located, dated, and posted on the ground this |
| |
| Millrock Alaska LLC (Owner) |
| |
| By And (Agent) |

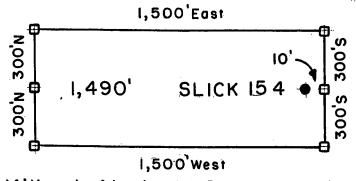


SLICK 13-34, et al Lode Claims - Located February 14-18, 2008

Graham County, AZ

All SLICK Location Monuments are tied to the NE Corner of Section 32, T 8 S - R 28 E, G & SRM, Graham County, AZ.

All SLICK Claims are 600' X 1,500' except SLICK 51,52 and 90, which are 300' X 1,500'.



Millrock Alaska LLC
III West 16th Avenue
Bristol Bay Building, 3rd Floor
Anchorage, AK 99501

- = Location Monument
- □ = Claim Corner/End Center Monument
 ALL MONUMENTS ARE SUBSTANTIAL
 POSTS, 4'ABOVE GROUND.

Attached TopAnd ARECEIVED AND ARECEIVED AND

(Agent)

2008-03326 Pase 1 of 2 Requested By: XPLORE, LLC Wendy John, Graham County Recorder 04-25-2008 09:14 AM Recording Fee \$13.00

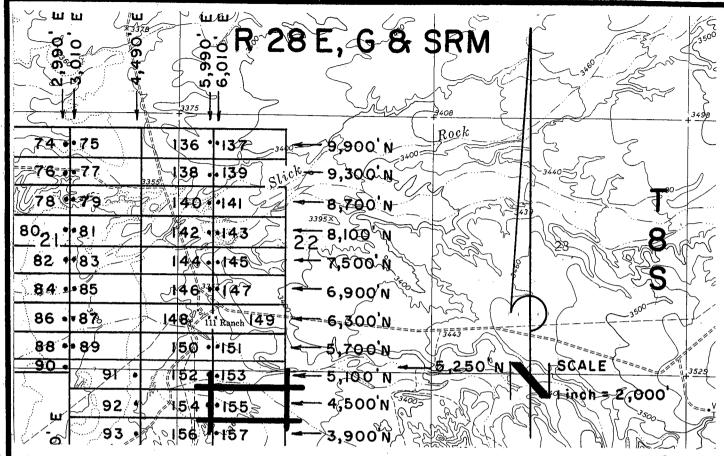


ARIZONA NOTICE OF LOCATION (Lode Claim)

BILM. AZ STATE OFF

2008 APR 28 A 9:
PHOENIX, ARIZONA

| NOTICE IS HEREBY GIVEN THAT MILLROCK ALASKA LLC, whose mailing address is 111 West |
|---|
| 16 th Avenue, Bristol Bay Building, 3 rd Floor, Anchorage, AK 99501, by its undersigned agent, makes this |
| location of the SLICK /55 lode mining claim, in the Unknown Mining District, Graham |
| County, Arizona. |
| The general course of the claim is from East to West, and said claim is located within,,,,, quarter(s) of Section(s), Township 8S, Range 28E, |
| GSRB&M, Graham County, Arizona. |
| This claim is 1500 feet in length and 600 feet in width. |
| This Notice of Location is posted on the center line of the claim. |
| The claim runs from the location monument on which this notice is posted 1,490 feet in a E'ly |
| direction to the East end line and/O feet in a W'ly direction to the West end line. The claim |
| boundaries are marked by six monuments, one at each corner and one at the center of each end line. The |
| location monument on which this notice is posted is situated within Section, Township 8S, |
| Range 28E, GSRB&M, Graham County, Arizona, and is approximately 4,500 feet North and |
| 6010 feet East from the NE corner of Section 32, Township 8S, Range 28E, GSRB&M, Graham |
| County, Arizona. |
| The undersigned claims the ground as depicted on the map which is attached to a copy of this |
| Notice of Location filed in the office of the County Recorder, Graham County, Safford, Arizona. |
| The claim has been monumented in accordance with State and Federal law. Corner and location |
| monuments are substantial posts projecting at least four feet above the ground. |
| Located, dated, and posted on the ground this |
| Millrock Alaska LLC (Owner) |
| \mathcal{U} /1. |

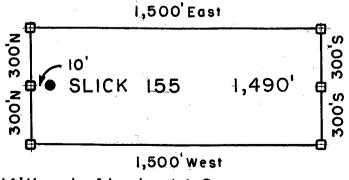


SLICK 13-34, et al Lode Claims - Located February 14-18, 2008

Graham County, AZ

All SLICK Location Monuments are tied to the NE Corner of Section 32, T 8 S - R 28 E, G & SRM, Graham County, AZ.

All SLICK Claims are 600' X 1,500' except SLICK 51,52 and 90, which are 300' X 1,500'.



Millrock Alaska LLC
III West 16th Avenue
Bristol Bay Building, 3rd Floor
Anchorage, AK 99501

● = Location Monument

Claim Corner/End Center Monument

ALL MONUMENTS ARE SUBSTANTIAL

POSTS, 4' ABOVE GROUND.

Attached To And 28 TATE OF LOCATION Notice Page 2 Of 2

2008-03327
Pase 1 of 2
Requested By: XPLORE, LLC
Wendy John, Graham County Recorder
04-25-2008 09:14 AM Recording Fee \$13.00



ARIZONA NOTICE OF LOCATION (Lode Claim)

B.L.M. AZ STATE OFFICE

2000 APR 28 A 9: 3

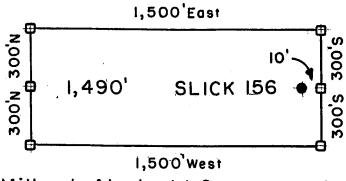
PHOENIX, ARIZONA

| NOTICE IS HEREBY GIVEN THAT MILLROCK ALASKA LLC, whose mailing address is 111 West |
|---|
| 16 th Avenue, Bristol Bay Building, 3 rd Floor, Anchorage, AK 99501, by its undersigned agent, makes this |
| location of the SLICK/ 56 lode mining claim, in the Unknown Mining District, Graham |
| County, Arizona. |
| The general course of the claim is from East to West, and said claim is located within,,,, quarter(s) of Section(s) <u>Z8, Z7</u> , Township 8S, Range 28E, |
| GSRB&M, Graham County, Arizona. |
| This claim is 1500 feet in length and 600 feet in width. |
| This Notice of Location is posted on the center line of the claim. |
| The claim runs from the location monument on which this notice is posted/O feet in a E'ly |
| direction to the East end line and 1490 feet in a W'ly direction to the West end line. The claim |
| boundaries are marked by six monuments, one at each corner and one at the center of each end line. The |
| location monument on which this notice is posted is situated within Section 7, Township 8S, |
| Range 28E, GSRB&M, Graham County, Arizona, and is approximately 3,900 feet North and |
| 5990 feet East from the NE corner of Section 32, Township 8S, Range 28E, GSRB&M, Graham |
| County, Arizona. |
| The undersigned claims the ground as depicted on the map which is attached to a copy of this |
| Notice of Location filed in the office of the County Recorder, Graham County, Safford, Arizona. |
| The claim has been monumented in accordance with State and Federal law. Corner and location |
| monuments are substantial posts projecting at least four feet above the ground. |
| Located, dated, and posted on the ground this for day ofFEBRUARY_, 2008. |
| |
| Millrock Alaska LLC (Owner) |
| M. KI |
| By(Agent) |
| Minex Exploration |

| -3,010° EAST | EAST EAST EAST EAST EAST EAST EAST EAST |
|-----------------|---|
| 93 | 3,900N 158 159 - 3,300 N |
| 28 95 | 160 161 27 - 27 00'N |
| | 64 · 165) 1.506 N |
| 98 . 99 | S 1552 |
| 102 103 | 300 5737 |
| 196 107 | 206 SCALE SCALE |
| ing | 35/3 |

All SLICK Location Monuments are tied to the NE Corner of Section 32, T 8 S - R 28 E, G & SRM, Graham County, AZ.

All SLICK Claims are 600' X 1,500' except SLICK 51,52 and 90, which are 300' X 1,500'.



Millrock Alaska LLC III West 16th Avenue Bristol Bay Building, 3rd Floor Anchorage, AK 99501 = Location Monument

Claim Corner/End Center Monument

ALL MONUMENTS ARE SUBSTANTIAL


POSTS, 4'ABOVE EROUND. STATE OFFICE

Attached To Ard

Made A Part Of

SLICK 156 Location Notice

Page 2 Of 2



Pase 1 of 2
Requested By: XPLORE, LLC
Wendy John, Graham County Recorder
04-25-2008 09:14 AM Recording Fee \$13.00



ARIZONA NOTICE OF LOCATION (Lode Claim)

PHOENIX, ARIZONA RECEIVED AZ STATE OFFICE 20 ω

| NOTICE IS HEREBY GIVEN THAT MILLROCK ALASKA LLC, whose mailing address is 111 West |
|---|
| 16 th Avenue, Bristol Bay Building, 3 rd Floor, Anchorage, AK 99501, by its undersigned agent, makes this |
| location of the SLICK lode mining claim, in the Unknown Mining District, Graham |
| County, Arizona. |
| The general course of the claim is from East to West, and said claim is located within, |
| ,,, quarter(s) of Section(s), Township 8S, Range 28E, |
| GSRB&M, Graham County, Arizona. |
| This claim is 1500 feet in length and 600 feet in width. |
| This Notice of Location is posted on the center line of the claim. |
| The claim runs from the location monument on which this notice is posted $1,490$ feet in a E'ly |
| direction to the East end line and feet in a W'ly direction to the West end line. The claim |
| boundaries are marked by six monuments, one at each corner and one at the center of each end line. The |
| location monument on which this notice is posted is situated within Section 27 , Township 8S, |
| Range 28E, GSRB&M, Graham County, Arizona, and is approximately 3,900 feet North and |
| 6010 feet East from the NE corner of Section 32, Township 8S, Range 28E, GSRB&M, Graham |
| County, Arizona. |
| The undersigned claims the ground as depicted on the map which is attached to a copy of this |
| Notice of Location filed in the office of the County Recorder, Graham County, Safford, Arizona. |
| The claim has been monumented in accordance with State and Federal law. Corner and location |
| monuments are substantial posts projecting at least four feet above the ground. |
| Located, dated, and posted on the ground this |
| Millrock Alaska LLC (Owner) |

(Agent)

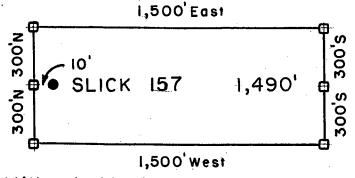
| -3,010' EAST -4,490' EAST | R 28 E, G & SRM |
|------------------------------------|--|
| 93 | 56 -157 - 3,900 N 3 35/3 5/3 5/3 5/3 5/3 5/3 5/3 5/3 5/3 |
| 28 95 | 60 161 27 - 2,7 90 M |
| 97 | 64:-1165 11-1500 11-500 |
| The Color of the | S 1594 |
| 104 1-105 | 205 900 S S S S S S S S S S S S S S S S S S |
| 33 | 34 35 35 35 35 35 35 35 35 35 35 35 35 35 |

SLICK 13-34, et al Lode Claims - Located February 14-18, 2008

Graham County, AZ

All SLICK Location Monuments are tied to the NE Corner of Section 32, T 8 S - R 28 E, G & SRM, Graham County, AZ.

All SLICK Claims are 600' X 1,500' except SLICK 51,52 and 90, which are 300' X 1,500'.



Millrock Alaska LLC
III West 16th Avenue
Bristol Bay Building, 3rd Floor
Anchorage, AK 99501

• = Location Monument

Attached To And A FEWER Page 2 Of 2

(Agent)

2008 J3329
Pase 1 of 2
Requested By: XPLORE, LLC Wenda John, Graham Counta Recorder 04-25-2008 09:14 AM Recordina Fee \$13.00



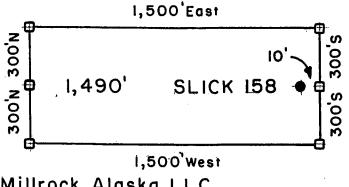
ARIZONA NOTICE OF LOCATION (Lode Claim)

PHOENIX, ARIZON 20 ب

| NOTICE IS HEREBY GIVEN THAT MILLROCK ALASKA LLC, whose mailing address is 111 West |
|---|
| 16 th Avenue, Bristol Bay Building, 3 rd Floor, Anchorage, AK 99501, by its undersigned agent, makes this |
| location of the SLICK |
| County, Arizona. |
| The general course of the claim is from East to West, and said claim is located within, |
| , <u>NE</u> , <u>N</u> W, quarter(s) of Section(s) <u>Z8, Z7</u> , Township 8S, Range 28E, |
| GSRB&M, Graham County, Arizona. |
| This claim is 1500 feet in length and 600 feet in width. |
| This Notice of Location is posted on the center line of the claim. |
| The claim runs from the location monument on which this notice is posted feet in a E'ly |
| direction to the East end line and 1,490 feet in a W'ly direction to the West end line. The claim |
| boundaries are marked by six monuments, one at each corner and one at the center of each end line. The |
| location monument on which this notice is posted is situated within Section 27 , Township 8S, |
| Range 28E, GSRB&M, Graham County, Arizona, and is approximately 3300 feet North and |
| 5,990 feet East from the NE corner of Section 32, Township 8S, Range 28E, GSRB&M, Graham |
| County, Arizona. |
| The undersigned claims the ground as depicted on the map which is attached to a copy of this |
| Notice of Location filed in the office of the County Recorder, Graham County, Safford, Arizona. |
| The claim has been monumented in accordance with State and Federal law. Corner and location |
| monuments are substantial posts projecting at least four feet above the ground. |
| Located, dated, and posted on the ground this day of FEBRUARY, 2008. |
| Millrock Alaska LLC (Owner) |

| -3,010' EAST | EAST EAST EAST EAST EAST EAST EAST EAST |
|----------------------|---|
| 93 93 95 28 | 3,900 N 58: \$159 - 3,300 N |
| 28 95 | 160 16 27 - 27 00 N 26 |
| 98 . 99 | 1500 N 8 2 3 8 3 8 3 8 3 8 3 8 3 8 3 8 3 8 3 8 |
| 103 4-103 | S 3554 S |
| 106 107 | 205, 900 S 1075 206, 500 S 1 inch = 23000 |
| eon, son | 34 355 355 355 355 355 355 355 355 355 3 |

All SLICK Location Monuments are tied to the NE Corner of Section 32, T 8 S - R 28 E, G & SRM, Graham County, AZ.
All SLICK Claims are 600' X 1,500' except SLICK 51,52 and 90, which are 300' X 1,500'.



Millrock Alaska LLC
III West 16th Avenue
Bristol Bay Building, 3rd Floor
Anchorage, AK 99501

- = Location Monument
- # = Claim Corner/End Center Monument

 ALL MONUMENTS ARE SUBSTANTIAL

 POSTS, 4' ABOVE GROUND

Attached To And Mills
Made A Part of And Mills
SLICK 158 Location Notice
Page 2 Of 2

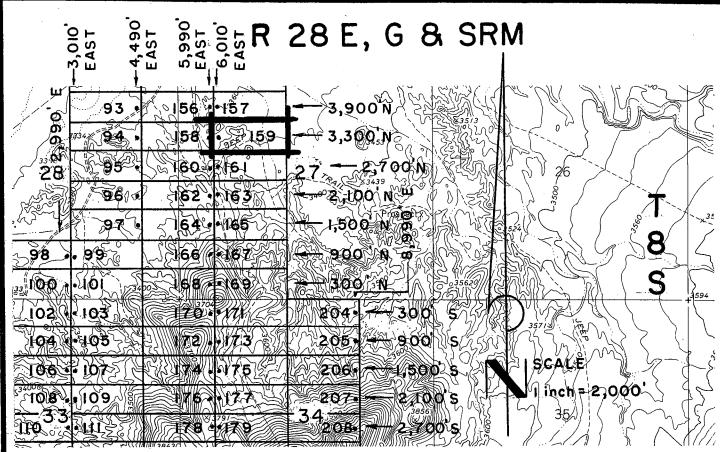
5008-03330

Page 1 of 2 Requested By: XPLORE, LLC Wenda John, Graham Counta Recorder 04-25-2008 09:14 AM Recordina Fee \$13.00



ARIZONA NOTICE OF LOCATION (Lode Claim)

-0

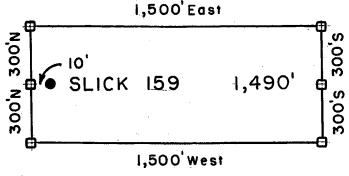


SLICK 13-34, et al Lode Claims - Located February 14-18, 2008

Graham County, AZ

All SLICK Location Monuments are tied to the NE Corner of Section 32, T 8 S - R 28 E, G & SRM, Graham County, AZ.

All SLICK Claims are 600' X 1,500' except SLICK 51,52 and 90, which are 300' X 1,500'.



Millrock Alaska LLC
III West 16th Avenue
Bristol Bay Building, 3rd Floor
Anchorage, AK 99501

● = Location Monument

Claim Corner/End Center Monument

ALL MONUMENTS ARE SUBSTANTIAL

POSTS, 4' ABOVE PROUND. 28

Attached To And And And Made A Part Of SLICK 159 Location Notice Page 2 Of 2

2008 J3331
Pase 1 of 2
Requested By: XPLORE, LLC
Wendy John, Graham County Recorder
04-25-2008 09:14 AM Recording Fee \$13.00



ARIZONA NOTICE OF LOCATION (Lode Claim)

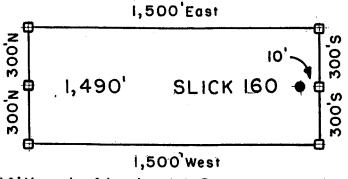
PHOENIX, ARIZONA 28 D <u>.</u> W 911 10/004

| NOTICE IS HEREBY GIVEN THAT MILLROCK ALASKA LLC, whose mailing address is 111 West |
|---|
| 16 th Avenue, Bristol Bay Building, 3 rd Floor, Anchorage, AK 99501, by its undersigned agent, makes this |
| location of the SLICK lode mining claim, in the Unknown Mining District, Graham |
| County, Arizona. |
| The general course of the claim is from East to West, and said claim is located within |
| , NΕ \$5E, Nω \$5ω quarter(s) of Section(s) 28,27. Township 8S, Range 28E, |
| GSRB&M, Graham County, Arizona. |
| This claim is 1500 feet in length and 600 feet in width. |
| This Notice of Location is posted on the center line of the claim. |
| The claim runs from the location monument on which this notice is posted/O feet in a E'ly |
| direction to the East end line and $1,490$ feet in a W'ly direction to the West end line. The claim |
| boundaries are marked by six monuments, one at each corner and one at the center of each end line. The |
| location monument on which this notice is posted is situated within Section 27 , Township 8S, |
| Range 28E, GSRB&M, Graham County, Arizona, and is approximately <u>Z,700</u> feet North and |
| 5990 feet East from the NE corner of Section 32, Township 8S, Range 28E, GSRB&M, Graham |
| County, Arizona. |
| The undersigned claims the ground as depicted on the map which is attached to a copy of this |
| Notice of Location filed in the office of the County Recorder, Graham County, Safford, Arizona. |
| The claim has been monumented in accordance with State and Federal law. Corner and location |
| monuments are substantial posts projecting at least four feet above the ground. |
| Located, dated, and posted on the ground this Located, day ofFEBRU ARY, 2008. |
| |
| Millrock Alaşka LLC (Owner) |
| |
| By(Agent) |
| Minex/Exploration / |

| -3,010' EAST | R 28 E, G & SRM |
|--|--|
| 93 - 93 - 93 - 94 - 94 - 98 | 3,900 N 3,58 3,59 3,300 N 3,500 N 3,50 |
| 28 960 | |
| 98.99 | 8 S |
| 102 1.103 | 205 900 S S S S S S S S S S S S S S S S S S |
| 109 109 | 34.08. 2.30.5 35. 35. 35. 35. 35. 35. 35. 35. 35. 3 |

All SLICK Location Monuments are tied to the NE Corner of Section 32, T 8 S - R 28 E, G & SRM, Graham County, AZ.

All SLICK Claims are 600' X 1,500' except SLICK 51,52 and 90, which are 300' X 1,500'.



Millrock Alaska LLC
III West 16th Avenue
Bristol Bay Building, 3rd Floor
Anchorage, AK 99501

= Location Monument

Claim Corner/End Center Monument

ALL MONUMENTS ARE SUBSTANTIAL

POSTS, 4' ABOVE GROUND. ARECE

28

Attached To And AFED

Made A Part of SLICK 160 Location Notice

Page 2 Of 2

(Agent)

2008 J3332
Fase 1 of 2
Requested By: XPLORE, LLC

Wendy John, Graham County Recorder 04-25-2008 09:14 AM Recording Fee \$13.00

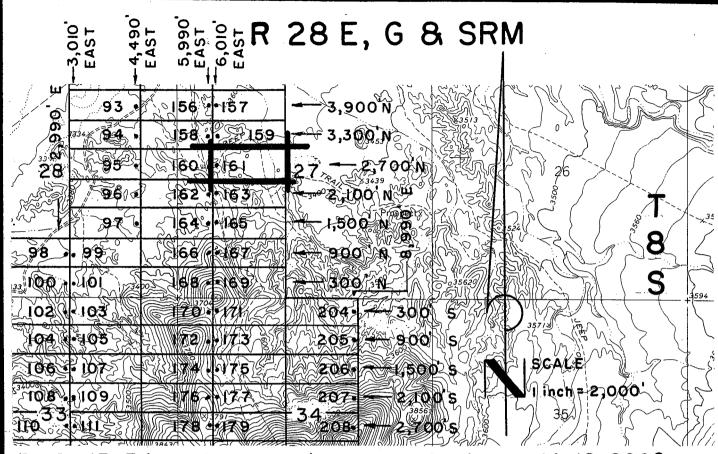


ARIZONA NOTICE OF LOCATION (Lode Claim)

PHOENIX, ARIZONA .0

| NOTICE IS HEREBY GIVEN THAT MILLROCK ALASKA LLC, whose mailing address is 111 West |
|---|
| 16 th Avenue, Bristol Bay Building, 3 rd Floor, Anchorage, AK 99501, by its undersigned agent, makes this |
| location of the SLICK lode mining claim, in the Unknown Mining District, Graham |
| County, Arizona. |
| The general course of the claim is from East to West, and said claim is located within, |
| ,, Nwfsw, quarter(s) of Section(s) Z7_, Township 8S, Range 28E, |
| GSRB&M, Graham County, Arizona. |
| This claim is 1500 feet in length and 600 feet in width. |
| This Notice of Location is posted on the center line of the claim. |
| The claim runs from the location monument on which this notice is posted 1490 feet in a E'ly |
| direction to the East end line andfeet in a W'ly direction to the West end line. The claim |
| boundaries are marked by six monuments, one at each corner and one at the center of each end line. The |
| location monument on which this notice is posted is situated within Section 27 , Township 8S, |
| Range 28E, GSRB&M, Graham County, Arizona, and is approximately Z, 700 feet North and |
| <u> </u> |
| County, Arizona. |
| The undersigned claims the ground as depicted on the map which is attached to a copy of this |
| Notice of Location filed in the office of the County Recorder, Graham County, Safford, Arizona. |
| The claim has been monumented in accordance with State and Federal law. Corner and location |
| monuments are substantial posts projecting at least four feet above the ground. |
| Located, dated, and posted on the ground this day of FEBRUARY, 2008. |
| Millrock Alaşka LLC (Owner) |
| |

Ву

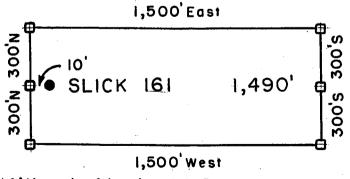


SLICK 13-34, et al Lode Claims - Located February 14-18, 2008

Graham County, AZ

All SLICK Location Monuments are tied to the NE Corner of Section 32, T 8 S - R 28 E, G & SRM, Graham County, AZ.

All SLICK Claims are 600' X 1,500' except SLICK 51,52 and 90, which are 300' X 1,500'.



Millrock Alaska LLC
III West 16th Avenue
Bristol Bay Building, 3rd Floor
Anchorage, AK 99501

- = Location Monument
- # = Claim Corner/End Center Monument

 ALL MONUMENTS ARE SUBSTANTIAL

 POSTS, 4' ABOVE GROUND.

Attached To And Document of SLICK 161 Location Notice Page 2 Of 2

2008-J333
Pase 1 of 2
Requested By: XPLORE, LLC
Wendy John, Graham County Recorder
04-25-2008 09:14 AM Recording Fee \$13.00



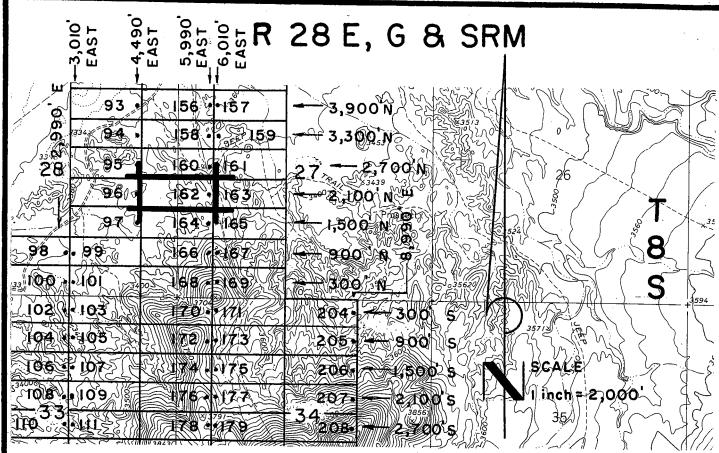
ARIZONA NOTICE OF LOCATION (Lode Claim)

PHOENIX, ARIZONA .0 W

| NOTICE IS HEREBY GIVEN THAT MILLROCK ALASKA LLC, whose mailing address is 111 West |
|---|
| 16 th Avenue, Bristol Bay Building, 3 rd Floor, Anchorage, AK 99501, by its undersigned agent, makes this |
| location of the SLICK / Z lode mining claim, in the Unknown Mining District, Graham |
| County, Arizona. |
| The general course of the claim is from East to West, and said claim is located within, |
| , <u>5E</u> , <u>5</u> w, quarter(s) of Section(s) <u>28, 27</u> , Township 8S, Range 28E, |
| GSRB&M, Graham County, Arizona. |
| This claim is 1500 feet in length and 600 feet in width. |
| This Notice of Location is posted on the center line of the claim. |
| The claim runs from the location monument on which this notice is posted feet in a E'ly |
| direction to the East end line and 1490 feet in a W'ly direction to the West end line. The claim |
| boundaries are marked by six monuments, one at each corner and one at the center of each end line. The |
| location monument on which this notice is posted is situated within Section, Township 8S, |
| Range 28E, GSRB&M, Graham County, Arizona, and is approximately Z/OO feet North and |
| 5,990 feet East from the NE corner of Section 32, Township 8S, Range 28E, GSRB&M, Graham |
| County, Arizona. |
| The undersigned claims the ground as depicted on the map which is attached to a copy of this |
| Notice of Location filed in the office of the County Recorder, Graham County, Safford, Arizona. |
| The claim has been monumented in accordance with State and Federal law. Corner and location |
| monuments are substantial posts projecting at least four feet above the ground. |
| Located, dated, and posted on the ground this $\frac{16^{TH}}{}$ day of FEBRUARY, 2008. |
| |
| Millrock Alaska LLC (Qwner) |

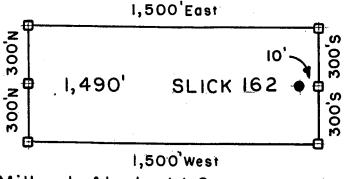
Ву Minex Exploration

(Agent)



All SLICK Location Monuments are tied to the NE Corner of Section 32, T 8 S - R 28 E, G & SRM, Graham County, AZ.

All SLICK Claims are 600' X 1,500' except SLICK 51,52 and 90, which are 300' X 1,500'.



Millrock Alaska LLC
III West 16th Avenue
Bristol Bay Building, 3rd Floor
Anchorage, AK 99501

= Location Monument

Claim Corner/End Center Monument

ALL MONUMENTS ARE SUBSTANTIAL

POSTS, 4' ABOVE GROUND RECE

2

Attached TopAnd of Made A Part Of SLICK 162 Location Notice Page 2 Of 2

2008-03334
Page 1 of 2
Requested By: XPLORE, LLC
Wendy John, Graham County Recorder
04-25-2008 09:14 AM Recording Fee \$13.00



ARIZONA NOTICE OF LOCATION (Lode Claim)

RECEIVED
REC

| NOTICE IS HEREBY GIVEN THAT MILLROCK ALASKA LLC, whose mailing address is 111 West |
|---|
| 16 th Avenue, Bristol Bay Building, 3 rd Floor, Anchorage, AK 99501, by its undersigned agent, makes this |
| location of the SLICK 163 lode mining claim, in the Unknown Mining District, Graham |
| County, Arizona. |
| The general course of the claim is from East to West, and said claim is located within, |
| ,, <u>5</u> w, quarter(s) of Section(s) <u>27</u> , Township 8S, Range 28E, |
| GSRB&M, Graham County, Arizona. |
| This claim is 1500 feet in length and 600 feet in width. |
| This Notice of Location is posted on the center line of the claim. |
| The claim runs from the location monument on which this notice is posted 1490 feet in a E'ly |
| direction to the East end line and feet in a W'ly direction to the West end line. The claim |
| boundaries are marked by six monuments, one at each corner and one at the center of each end line. The |
| location monument on which this notice is posted is situated within Section 27, Township 8S, |
| Range 28E, GSRB&M, Graham County, Arizona, and is approximately 2,/00 feet North and |
| 6010 feet East from the NE corner of Section 32, Township 8S, Range 28E, GSRB&M, Graham |
| County, Arizona. |
| The undersigned claims the ground as depicted on the map which is attached to a copy of this |
| Notice of Location filed in the office of the County Recorder, Graham County, Safford, Arizona. |
| The claim has been monumented in accordance with State and Federal law. Corner and location |
| monuments are substantial posts projecting at least four feet above the ground. |
| Located, dated, and posted on the ground this day of FEBRUARY_, 2008. |
| |
| Millrock Alaska LLC (Owner) |
| $V_{A} = U_{A}$ |
| By(Agent) |

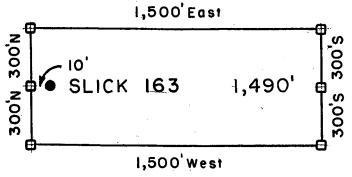
| -3,010' EAST -4,490' | 5,990 5,990 EAST EAST | 28 E, G & SRM |
|----------------------------|--------------------------------|--|
| 93 | 0156 2-157 | -3,900N |
| 33 8 95 | 58 159 | 3,300 No 26 |
| 960 | 649-163 | 1,500 N S S S S S S S S S S S S S S S S S S |
| 98 . 99 | 166 | 8 |
| 100 1-101 | 70.774 | S 35563 S 3574 S |
| 106 107 | TO WITE | 205 900 S SCALE |
| 33 | | 34 35 355 355 355 355 355 355 355 355 35 |
| CLICK 17 | | |

SLICK 13-34, et al Lode Claims - Located February 14-18, 2008

Graham County, AZ

All SLICK Location Monuments are tied to the NE Corner of Section 32, T 8 S - R 28 E, G & SRM, Graham County, AZ.

All SLICK Claims are 600' X 1,500' except SLICK 51,52 and 90, which are 300' X 1,500'.



Millrock Alaska LLC III West 16th Avenue Bristol Bay Building, 3rd Floor Anchorage, AK 99501

- = Location Monument
- ## = Claim Corner/End Center Monument

 ALL MONUMENTS ARE SUBSTANTIAL

 POSTS, 4' ABOVE GROUND.

Attached To And 28 STATE OF A SLICK 163 Location Notice Page 2 Of 2

2008-0335 Page 1 of 2 Requested By: XPLORE, LLC Wendy John, Graham County Recorder 04-25-2008 09:14 AM Recording Fee \$13.00



ARIZONA NOTICE OF LOCATION (Lode Claim)

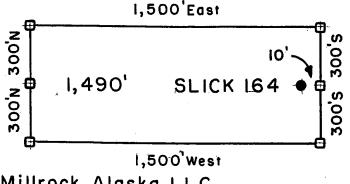
200 ٠.. ω

| NOTICE IS HEREBY GIVEN THAT MILLROCK ALASKA LLC, whose mailing address is 111 West |
|---|
| 16 th Avenue, Bristol Bay Building, 3 rd Floor, Anchorage, AK 99501, by its undersigned agent, makes this |
| location of the SLICK 164 lode mining claim, in the Unknown Mining District, Graham |
| County, Arizona. |
| The general course of the claim is from East to West, and said claim is located within |
| , <u>SE</u> , <u>S</u> w, quarter(s) of Section(s) <u>Z8, Z7, Township</u> 8S, Range 28E, |
| GSRB&M, Graham County, Arizona. |
| This claim is 1500 feet in length and 600 feet in width. |
| This Notice of Location is posted on the center line of the claim. |
| The claim runs from the location monument on which this notice is posted/ feet in a E'ly |
| direction to the East end line and 1,490 feet in a W'ly direction to the West end line. The claim |
| boundaries are marked by six monuments, one at each corner and one at the center of each end line. The |
| location monument on which this notice is posted is situated within Section 27, Township 8S, |
| Range 28E, GSRB&M, Graham County, Arizona, and is approximately 1,500 feet North and |
| 5,990 feet East from the NE corner of Section 32, Township 8S, Range 28E, GSRB&M, Graham |
| County, Arizona. |
| The undersigned claims the ground as depicted on the map which is attached to a copy of this |
| Notice of Location filed in the office of the County Recorder, Graham County, Safford, Arizona. |
| The claim has been monumented in accordance with State and Federal law. Corner and location |
| monuments are substantial posts projecting at least four feet above the ground. |
| Located, dated, and posted on the ground this day ofFEBRUARY, 2008. |
| |
| Millrock Alaska LLC (Owner) |
| |
| By(Agent) |

| -3,010 EAST | EAST EAST EAST EAST EAST EAST EAST EAST |
|-------------------------------|--|
| -0 93 -0 93 -0 95 28 | • 156 9-157 - 3,900 N • 158 • 159 - 3,300 N |
| 28 95 | 160 161 27 - 700 N |
| 98 . 99 | 1,500 m 5 8 |
| 102 (-103 | S 35569 S 3569 S 3574 S |
| 108.109 | 1500 5 SCALE SCALE 1 inch = 2,000' |
| TO STATE OF | 3550 |

All SLICK Location Monuments are tied to the NE Corner of Section 32, T 8 S - R 28 E, G & SRM, Graham County, AZ.

All SLICK Claims are 600' X 1,500' except SLICK 51,52 and 90, which are 300' X 1,500'.



Millrock Alaska LLC
III West 16th Avenue
Bristol Bay Building, 3rd Floor
Anchorage, AK 99501

- = Location Monument
- ⊕ = Claim Corner/End Center Monument

 ALL MONUMENTS ARE SUBSTANTIAL

 POSTS, 4' ABOVE GROUND.

Attached To And 28 Z STATE OF SECENCE NOTICE Page 2 Of 2

2008-U-336 Pase 1 of 2 Requested By: XPLORE, LLC Wendy John, Graham County Recorder 04-25-2008 09:14 AM Recording Fee \$13.00



ARIZONA NOTICE OF LOCATION (Lode Claim)

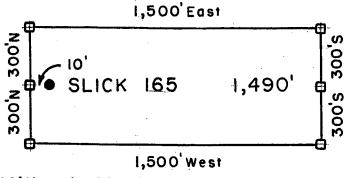
B.L.M. AZ STATE OFF 11 West ailing address is 111 West

| NOTICE IS HEREBY GIVEN THAT MILLROCK ALASKA LLC, whose mailing address is 111 West |
|---|
| 16 th Avenue, Bristol Bay Building, 3 rd Floor, Anchorage, AK 99501, by its undersigned agent, makes this |
| location of the SLICK /5 5 lode mining claim, in the Unknown Mining District, Graham |
| County, Arizona. |
| The general course of the claim is from East to West, and said claim is located within |
| ,, <u>5a</u> , quarter(s) of Section(s) <u>27</u> , Township 8S, Range 28E, |
| GSRB&M, Graham County, Arizona. |
| This claim is 1500 feet in length and 600 feet in width. |
| This Notice of Location is posted on the center line of the claim. |
| The claim runs from the location monument on which this notice is posted 1.490 feet in a E'ly |
| direction to the East end line andfeet in a W'ly direction to the West end line. The claim |
| boundaries are marked by six monuments, one at each corner and one at the center of each end line. The |
| location monument on which this notice is posted is situated within Section Z 7, Township 8S, |
| Range 28E, GSRB&M, Graham County, Arizona, and is approximately feet North and |
| 6,010 feet East from the NE corner of Section 32, Township 8S, Range 28E, GSRB&M, Graham |
| County, Arizona. |
| The undersigned claims the ground as depicted on the map which is attached to a copy of this |
| Notice of Location filed in the office of the County Recorder, Graham County, Safford, Arizona. |
| The claim has been monumented in accordance with State and Federal law. Corner and location |
| monuments are substantial posts projecting at least four feet above the ground. |
| Located, dated, and posted on the ground thisloTH day of _FEBRUARY_, 2008. |
| Millrock ≰laska LLC (Owner) |
| |
| By(Agent) |

| -3,010 EAST | R 28 E, G & SRM |
|---|---|
| 93 | 3,900 N 158 159 3,300 N |
| 28 | 160 161 . 27 - 27 00 M |
| 961 | 64 - 165 1 1 500 N 1 1 1 1 1 1 1 1 1 1 1 1 1 1 1 1 1 1 |
| 98 . 99 | 66 (187) - 900 N 6 (1967) - S (1968) - S (1968) |
| 102 1-103 | 300 5 7 300 5 7 7 300 5 7 7 300 5 7 7 7 7 7 7 7 7 7 7 7 7 7 7 7 7 7 7 |
| 106 - 107 (09) (10) | 206 SGALE SGALE SGALE SGALE Sinch = 2,000 Sinch = |
| 33 TO | 34 35 35 35 |

All SLICK Location Monuments are tied to the NE Corner of Section 32, T 8 S - R 28 E, G & SRM, Graham County, AZ.

All SLICK Claims are 600' X 1,500' except SLICK 51,52 and 90, which are 300' X 1,500'.



Millrock Alaska LLC
III West 16th Avenue
Bristol Bay Building, 3rd Floor
Anchorage, AK 99501

• = Location Monument

= Claim Corner/End Center Monument

ALL MONUMENTS ARE SUBSTANTIAL

POSTS, 4' ABOV € GREUND

Attached To And Male A Part Of A Mode A Part Of A Mode Notice Page 2 Of 2

2008-U3337
Page 1 of 2
Requested By: XPLORE, LLC
Wendy John, Graham County Recorder
04-25-2008 09:14 AM Recording Fee \$13.00



ARIZONA NOTICE OF LOCATION (Lode Claim)

B.L.M. AZ STATE OFFICE

2000 APR 28 A 9: 37

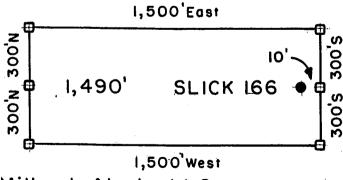
PHOENIX. ARIZONA

| NOTICE IS HEREBY GIVEN THAT MILLROCK ALASKA LLC, whose mailing address is 111 West |
|---|
| 16 th Avenue, Bristol Bay Building, 3 rd Floor, Anchorage, AK 99501, by its undersigned agent, makes this |
| location of the SLICKlode mining claim, in the Unknown Mining District, Graham |
| County, Arizona. |
| The general course of the claim is from East to West, and said claim is located within |
| , <u>SE</u> , <u>SW</u> , quarter(s) of Section(s) <u>Z8,Z7</u> , Township 8S, Range 28E, |
| GSRB&M, Graham County, Arizona. |
| This claim is 1500 feet in length and 600 feet in width. |
| This Notice of Location is posted on the center line of the claim. |
| The claim runs from the location monument on which this notice is posted feet in a E'ly |
| direction to the East end line and 1,490 feet in a W'ly direction to the West end line. The claim |
| boundaries are marked by six monuments, one at each corner and one at the center of each end line. The |
| location monument on which this notice is posted is situated within Section 27, Township 8S, |
| Range 28E, GSRB&M, Graham County, Arizona, and is approximately |
| 5,990 feet East from the NE corner of Section 32, Township 8S, Range 28E, GSRB&M, Graham |
| County, Arizona. |
| The undersigned claims the ground as depicted on the map which is attached to a copy of this |
| Notice of Location filed in the office of the County Recorder, Graham County, Safford, Arizona. |
| The claim has been monumented in accordance with State and Federal law. Corner and location |
| monuments are substantial posts projecting at least four feet above the ground. |
| Located, dated, and posted on the ground this day of _FEBRUARY_, 2008. |
| |
| Millrock Alaska LLÇ (Owner) |
| |
| By(Agent) |

| -3,010' EAST | EAST 010,0 0 |
|----------------------------------|--|
| 93 66 67 73 73 78 | 3,900 N 158 · • • • • 3,300 N |
| 95 | 62:163 164:1165 1,500 N |
| 102 - 103 | 66 36 7 300 3 7 300 S 35569 S 35569 |
| 104 - 105 | 205 900 S SCALE 1 inch = 2,000 |
| 1000 | 3.4 3.6 3.65 3.65 3.65 3.65 3.65 3.65 3.65 |

All SLICK Location Monuments are tied to the NE Corner of Section 32, T 8 S - R 28 E, G & SRM, Graham County, AZ.

All SLICK Claims are 600' X 1,500' except SLICK 51,52 and 90, which are 300' X 1,500'.



Millrock Alaska LLC
III West 16th Avenue
Bristol Bay Building, 3rd Floor
Anchorage, AK 99501

- = Location Monument
- ## = Claim Corner/End Center Monument

 ALL MONUMENTS ARE SUBSTANTIAL

 POSTS, 4' ABOVE GROUND.

Attached To And ATE OF SAIR OF SELICK 166 Location Notice Page 2 Of 2

2008-U3338 Page 1 of 2

rase 1 of 2 Requested By: XPLORE, LLC Wendy John, Graham County Recorder 04-25-2008 09:14 AM Recording Fee \$13.00



L.M. AZ STATE OFFICE

2000 APR 28 A 9: 37

PHOENIX, ARIZONA

ARIZONA NOTICE OF LOCATION (Lode Claim)

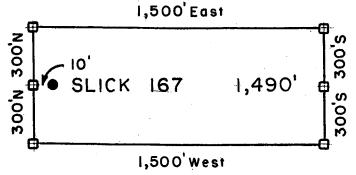
NOTICE IS HEREBY GIVEN THAT MILLROCK ALASKA LLC, whose mailing address is 111 West

| 16 th Avenue, Bristol Bay Building, 3 rd Floor, Anchorage, AK 99501, by its undersigned agent, makes this |
|--|
| location of the SLICK/ lode mining claim, in the Unknown Mining District, Graham |
| County, Arizona. |
| The general course of the claim is from East to West, and said claim is located within,,, quarter(s) of Section(s), Township 8S, Range 28E, |
| GSRB&M, Graham County, Arizona. |
| This claim is 1500 feet in length and 600 feet in width. |
| This Notice of Location is posted on the center line of the claim. |
| The claim runs from the location monument on which this notice is posted 1.490 feet in a E'ly |
| direction to the East end line andfeet in a W'ly direction to the West end line. The claim |
| boundaries are marked by six monuments, one at each corner and one at the center of each end line. The |
| location monument on which this notice is posted is situated within Section Z 7_, Township 8S, |
| Range 28E, GSRB&M, Graham County, Arizona, and is approximately 900 feet North and 6010 feet East from the NE corner of Section 32, Township 8S, Range 28E, GSRB&M, Graham |
| County, Arizona. |
| The undersigned claims the ground as depicted on the map which is attached to a copy of this |
| Notice of Location filed in the office of the County Recorder, Graham County, Safford, Arizona. |
| The claim has been monumented in accordance with State and Federal law. Corner and location |
| monuments are substantial posts projecting at least four feet above the ground. |
| Located, dated, and posted on the ground this day ofFEBRUARY_, 2008. |
| Millrock Alaska LLC (Owner) |
| By(Agent) Minex Exploration |

| -3,010' EAST | EAST EAST EAST EAST EAST EAST EAST EAST |
|-----------------|--|
| 93 · | 3,900N 3,58 - 3,300,N |
| 28 | 160 161 27 - 27 00 N |
| 97 | 164 - 1065 1,500 N B |
| 33,100,101 | S 1594 |
| 102 (-103) | 300 \$ 357 300 \$ 357 |
| 196 107 | 17.4 200 S I SCALE 1 inch = 2,000 35 |
| TO THE SAME | 3433 |

All SLICK Location Monuments are tied to the NE Corner of Section 32, T 8 S - R 28 E, G & SRM, Graham County, AZ.

All SLICK Claims are 600' X 1,500' except SLICK 51,52 and 90, which are 300' X 1,500'.



Millrock Alaska LLC
III West 16th Avenue
Bristol Bay Building, 3rd Floor
Anchorage, AK 99501

- = Location Monument
- # = Claim Corner/End Center Monument

 ALL MONUMENTS ARE SUBSTANTIAL

 POSTS, 4' ABOVE GROUND.

Attached To And Alegarian Made A Party Of SLICK 167 Location Notice Page 2 Of 2

(Agent)

Pase 1 of 2
Requested By: XPLORE, LLC
Wendy John, Graham County Recorder
04-25-2008 09:14 AM Recording Fee \$13.00



ARIZONA NOTICE OF LOCATION (Lode Claim)

B.L.M. AZ STATE OFFICE

2000 APR 28 A 9: 37

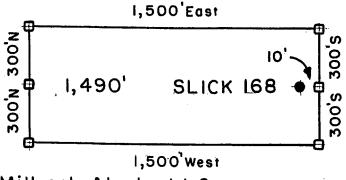
PHOENIX, ARIZONA

NOTICE IS HEREBY GIVEN THAT MILLROCK ALASKA LLC, whose mailing address is 111 West 16th Avenue, Bristol Bay Building, 3rd Floor, Anchorage, AK 99501, by its undersigned agent, makes this location of the SLICK / 8 lode mining claim, in the Unknown Mining District, Graham County, Arizona. The general course of the claim is from East to West, and said claim is located within 5 , quarter(s) of Section(s) 28, 27, Township 8S, Range 28E, GSRB&M, Graham County, Arizona. This claim is 1500 feet in length and 600 feet in width. This Notice of Location is posted on the center line of the claim. The claim runs from the location monument on which this notice is posted / feet in a E'ly direction to the East end line and 1490 feet in a W'ly direction to the West end line. The claim boundaries are marked by six monuments, one at each corner and one at the center of each end line. The location monument on which this notice is posted is situated within Section Z = 7, Township 8S. Range 28E, GSRB&M, Graham County, Arizona, and is approximately 300 feet North and 5,990 feet East from the NE corner of Section 32, Township 8S, Range 28E, GSRB&M, Graham County, Arizona. The undersigned claims the ground as depicted on the map which is attached to a copy of this Notice of Location filed in the office of the County Recorder, Graham County, Safford, Arizona. The claim has been monumented in accordance with State and Federal law. Corner and location monuments are substantial posts projecting at least four feet above the ground. Located, dated, and posted on the ground this ____ \(\begin{align*} \emptyre{\pi} \pi \text{TH} \emptyre{\pi} \] day of FEBRUARY . 2008. Millrock Alaska LLC (Owner)

| 000 F 4 4 4 6 6 6 6 6 6 6 6 6 6 6 6 6 6 6 6 | |
|--|----------|
| 93 • 156 • 157 - 3,900 N 355 355 355 355 355 355 355 355 355 3 | |
| 28 95 160 161 27 - 2700 N | <u> </u> |
| 98 - 99 66 60 99 90 90 90 90 90 90 90 90 90 90 90 90 | ×35 |
| 102 1103 204 204 300 5 | 94 |
| 108 109 SCALE SCAL | 3 } } |

All SLICK Location Monuments are tied to the NE Corner of Section 32, T 8 S - R 28 E, G & SRM, Graham County, AZ.

All SLICK Claims are 600' X 1,500' except SLICK 51,52 and 90, which are 300' X 1,500'.



Millrock Alaska LLC
III West 16th Avenue
Bristol Bay Building, 3rd Floor
Anchorage, AK 99501

- = Location Monument
- ## Claim Corner/End Center Monument

 ALL MONUMENTS ARE SUBSTANTIAL

 POSTS, 4' ABOVE GROWND

Attached To And STATE OF STATE

(Agent)

2008 J3340
Pase 1 of 2
Requested By: XPLORE, LLC
Wendy John, Graham County Recorder
04-25-2008 09:14 AM Recording Fee \$13.00



ARIZONA NOTICE OF LOCATION (Lode Claim)

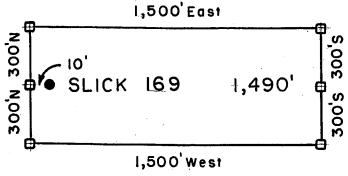
.0

| NOTICE IS HEREBY GIVEN THAT MILLROCK ALASKA LLC, whose mailing address is 111 West |
|---|
| 16 th Avenue, Bristol Bay Building, 3 rd Floor, Anchorage, AK 99501, by its undersigned agent, makes this |
| location of the SLICK/& 9lode mining claim, in the Unknown Mining District, Graham |
| County, Arizona. |
| The general course of the claim is from East to West, and said claim is located within |
| ,,,, quarter(s) of Section(s), Township 8S, Range 28E, |
| GSRB&M, Graham County, Arizona. |
| This claim is 1500 feet in length and 600 feet in width. |
| This Notice of Location is posted on the center line of the claim. |
| The claim runs from the location monument on which this notice is posted $1,490$ feet in a E'ly |
| direction to the East end line and feet in a W'ly direction to the West end line. The claim |
| boundaries are marked by six monuments, one at each corner and one at the center of each end line. The |
| location monument on which this notice is posted is situated within Section 27 , Township 8S, |
| Range 28E, GSRB&M, Graham County, Arizona, and is approximately 300 feet North and |
| 6 feet East from the NE corner of Section 32, Township 8S, Range 28E, GSRB&M, Graham |
| County, Arizona. |
| The undersigned claims the ground as depicted on the map which is attached to a copy of this |
| Notice of Location filed in the office of the County Recorder, Graham County, Safford, Arizona. |
| The claim has been monumented in accordance with State and Federal law. Corner and location |
| monuments are substantial posts projecting at least four feet above the ground. |
| Located, dated, and posted on the ground this day of _FEBRUARY, 2008. |
| Millrock Alaşka LLC (Owner) |
| Willing Colonier) |
| $\Pi I = III$ |

| 3,010 EAST | R 28 E, G & SRM |
|--|--|
| - 93 · | 58 · 559 - 3,300 N |
| 28 95 | 160 161 27 - 2700 N |
| 97 | 64° 105) 1 1,500 N 0 2 |
| 133 100 1.101 | S 1594 |
| 102 (103) | 205 900 5 |
| 106 107 | 34 3956 35 SCALE 1 inch = 2,000 35 |
| TO THE STATE OF TH | 34 350 350 350 350 350 350 350 350 350 350 |

All SLICK Location Monuments are tied to the NE Corner of Section 32, T 8 S - R 28 E, G & SRM, Graham County, AZ.

All SLICK Claims are 600' X 1,500' except SLICK 51,52 and 90, which are 300' X 1,500'.



Millrock Alaska LLC
III West 16th Avenue
Bristol Bay Building, 3rd Floor
Anchorage, AK 99501

= Location Monument

= Claim Corner/End Center Monument

ALL MONUMENTS ARE UBSTANTIAL

POSTS, 4' ABOVE GROUND ARE

Attached To And Confidence

Made A Part Of Confidence

SLICK 169 Location Notice

Page 2 Of 2

2008-03341

Pase 1 of 2 Requested By: XPLORE, LLC Wendy John, Graham County Recorder 04-25-2008 09:14 AM Recording Fee \$13.00



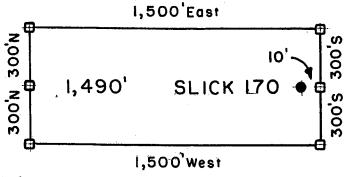
ARIZONA NOTICE OF LOCATION (Lode Claim)

NOTICE IS HEREBY GIVEN THAT MILLROCK ALASKA LLC, whose mailing address is \$11 West 16th Avenue, Bristol Bay Building, 3rd Floor, Anchorage, AK 99501, by its undersigned agent, makes this location of the SLICK 170 lode mining claim, in the Unknown Mining District, Graham County, Arizona. The general course of the claim is from East to West, and said claim is located within _____, Nw, quarter(s) of Section(s) 33,34, Township 8S, Range 28E, GSRB&M, Graham County, Arizona. This claim is 1500 feet in length and 600 feet in width. This Notice of Location is posted on the center line of the claim. The claim runs from the location monument on which this notice is posted ____/O___ feet in a E'ly direction to the East end line and 1,490 feet in a W'ly direction to the West end line. The claim boundaries are marked by six monuments, one at each corner and one at the center of each end line. The location monument on which this notice is posted is situated within Section 34. Township 8S. Range 28E, GSRB&M, Graham County, Arizona, and is approximately 300 feet South and 5,990 feet East from the NE corner of Section 32, Township 8S, Range 28E, GSRB&M, Graham County, Arizona. The undersigned claims the ground as depicted on the map which is attached to a copy of this Notice of Location filed in the office of the County Recorder, Graham County, Safford, Arizona. The claim has been monumented in accordance with State and Federal law. Corner and location monuments are substantial posts projecting at least four feet above the ground. Located, dated, and posted on the ground this day of FEBRUARY , 2008. Millrock Alaska LLC (Qwner) (Agent)

| -3,010 EAST | EAST EAST EAST EAST EAST EAST EAST EAST |
|----------------|--|
| 93 93 28 | 3,900N 3,900N 3,900N 3,300N |
| 28 95 | 160 161 27 - 2700 M |
| 98 • 99 | 1,500 W 5 8 |
| 102 103 | S 3594 300 S 3573 S 3574 S 357 |
| 106-107 | SCALE SCAL |
| 33 | 34 35 35 35 35 35 35 35 35 35 35 35 35 35 |

All SLICK Location Monuments are tied to the NE Corner of Section 32, T 8 S - R 28 E, G & SRM, Graham County, AZ.

All SLICK Claims are 600' X 1,500' except SLICK 51,52 and 90, which are 300' X 1,500'.



Millrock Alaska LLC
III West 16th Avenue
Bristol Bay Building, 3rd Floor
Anchorage, AK 99501

= Location Monument

Claim Corner/End Center Monument

ALL MONUMENTS ARE SUBSTANTIAL

POSTS, 4' ABOVE GROUND NO SERVICE SUBSTANTIAL

Attached To And Shade A Part Of SLICK 170 Location Notice Page 2 Of 2

2008 U3342
Page 1 of 2
Requested By: XPLORE, LLC



Wendy John, Graham County Recorder 04-25-2008 09:14 AM Recording Fee \$13.00

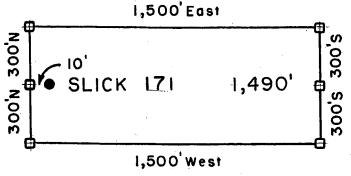
ARIZONA NOTICE OF LOCATION (Lode Claim)

| NOTICE IS HEREBY GIVEN THAT MILLROCK ALASKA LLC, whose mailing address is 111 West |
|---|
| 16 th Avenue, Bristol Bay Building, 3 rd Floor, Anchorage, AK 99501, by its undersigned agent, makes this |
| location of the SLICK lode mining claim, in the Unknown Mining District, Graham |
| County, Arizona. |
| The general course of the claim is from East to West, and said claim is located within, |
| ,,,, quarter(s) of Section(s), Township 8S, Range 28E, |
| GSRB&M, Graham County, Arizona. |
| This claim is 1500 feet in length and 600 feet in width. |
| This Notice of Location is posted on the center line of the claim. |
| The claim runs from the location monument on which this notice is posted 1490 feet in a E'ly |
| direction to the East end line andfeet in a W'ly direction to the West end line. The claim |
| boundaries are marked by six monuments, one at each corner and one at the center of each end line. The |
| location monument on which this notice is posted is situated within Section 34, Township 8S, |
| Range 28E, GSRB&M, Graham County, Arizona, and is approximately feet South and |
| 6010 feet East from the NE corner of Section 32, Township 8S, Range 28E, GSRB&M, Graham |
| County, Arizona. |
| The undersigned claims the ground as depicted on the map which is attached to a copy of this |
| Notice of Location filed in the office of the County Recorder, Graham County, Safford, Arizona. |
| The claim has been monumented in accordance with State and Federal law. Corner and location |
| monuments are substantial posts projecting at least four feet above the ground. |
| Located, dated, and posted on the ground this day of FEBRUARY, 2008. |
| |
| Millrock Alaska LLC (Owner) |
| |
| By (Agent) |

| -3,010' EAST | R 28 E, G & SRM |
|----------------------|---|
| э 93 95 28 | 3,900 N 2 3,300 |
| 9600 | 160 161 0 27 2,700 N |
| 98 . 99 | 64 - NGE 1,506 N M S |
| 102 1-103 | 205 400 5 |
| 106 : 107 108 109 | 560'5 56ACE 1 inch = 2,000' |

All SLICK Location Monuments are tied to the NE Corner of Section 32, T 8 S - R 28 E, G & SRM, Graham County, AZ.

All SLICK Claims are 600' X 1,500' except SLICK 51,52 and 90, which are 300' X 1,500'.



Millrock Alaska LLC
III West 16th Avenue
Bristol Bay Building, 3rd Floor
Anchorage, AK 99501

- = Location Monument
- ## Claim Corner/End Center Monument

 ALL MONUMENTS ARE SUBSTANTIAL

 POSTS, 4' ABOVE GROUND:

Attached To And State of Made A Part of State of Notice Page 2 Of 2



2008-3343
Page 1 of 2
Requested By: XPLORE, LLC
Wendy John, Graham County Recorder
04-25-2008 09:14 AM Recording Fee \$13.00

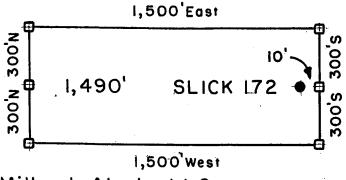


ARIZONA NOTICE OF LOCATION (Lode Claim)

| NOTICE IS HEREBY GIVEN THAT MILLROCK ALASKA LLC, whose mailing address is 111 West |
|---|
| 16 th Avenue, Bristol Bay Building, 3 rd Floor, Anchorage, AK 99501, by its undersigned agent, makes this |
| location of the SLICK lode mining claim, in the Unknown Mining District, Graham |
| County, Arizona. |
| The general course of the claim is from East to West, and said claim is located within |
| , NE, Nw, quarter(s) of Section(s) 33,34, Township 8S, Range 28E, |
| GSRB&M, Graham County, Arizona. |
| This claim is 1500 feet in length and 600 feet in width. |
| This Notice of Location is posted on the center line of the claim. |
| The claim runs from the location monument on which this notice is posted/ feet in a E'ly |
| direction to the East end line and 1490 feet in a W'ly direction to the West end line. The claim |
| boundaries are marked by six monuments, one at each corner and one at the center of each end line. The |
| location monument on which this notice is posted is situated within Section, Township 8S, |
| Range 28E, GSRB&M, Graham County, Arizona, and is approximately 900 feet South and |
| 5,990 feet East from the NE corner of Section 32, Township 8S, Range 28E, GSRB&M, Graham |
| County, Arizona. |
| The undersigned claims the ground as depicted on the map which is attached to a copy of this |
| Notice of Location filed in the office of the County Recorder, Graham County, Safford, Arizona. |
| The claim has been monumented in accordance with State and Federal law. Corner and location |
| monuments are substantial posts projecting at least four feet above the ground. |
| Located, dated, and posted on the ground thisloTH day of _FEBRUARY, 2008. |
| Millrock Alaska LLC (Owner) |
| By (Agent) |

| -3,010 EAST | EAST EAST EAST EAST EAST EAST EAST EAST |
|----------------|---|
| 93 | 3,900 N 158: 159 3,300 N 160 161 27 - 2,700 N |
| 98 . 99 | |
| 102 - 103 | S 3500 N 3550 S |
| | 206, 1500 s SGALE SGALE 1 inch = 2,000' |

All SLICK Location Monuments are tied to the NE Corner of Section 32, T 8 S - R 28 E, G & SRM, Graham County, AZ.
All SLICK Claims are 600' X 1,500' except SLICK 51,52 and 90, which are 300' X 1,500'.



Millrock Alaska LLC
III West 16th Avenue
Bristol Bay Building, 3rd Floor
Anchorage, AK 99501

• = Location Monument

Claim Corner/End Center Monument

ALL MONUMENTS ARE SUBSTANTIAL

POSTS, 4' ABOVE GROUND?

Attached To And & And Made A Part Of SLICK 172 Location Notice Page 2 Of 2

2008-U3344 Page 1 of 2 Requested By: XPLORE, LLC

Wendy John, Graham County Recorder 04-25-2008 09:14 AM Recording Fee \$13.00



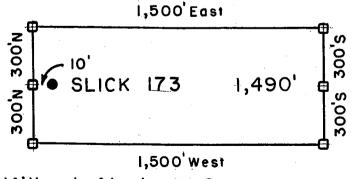
ARIZONA NOTICE OF LOCATION (Lode Claim)

| NOTICE IS HEREBY GIVEN THAT MILLROCK ALASKA LLC, whose mailing address is 111 West |
|---|
| 16 th Avenue, Bristol Bay Building, 3 rd Floor, Anchorage, AK 99501, by its undersigned agent, makes this |
| location of the SLICK lode mining claim, in the Unknown Mining District, Graham |
| County, Arizona. |
| The general course of the claim is from East to West, and said claim is located within |
| ,,, quarter(s) of Section(s) _34, Township 8S, Range 28E, |
| GSRB&M, Graham County, Arizona. |
| This claim is 1500 feet in length and 600 feet in width. |
| This Notice of Location is posted on the center line of the claim. |
| The claim runs from the location monument on which this notice is posted 1490 feet in a E'ly |
| direction to the East end line and feet in a W'ly direction to the West end line. The claim |
| boundaries are marked by six monuments, one at each corner and one at the center of each end line. The |
| location monument on which this notice is posted is situated within Section 34 , Township 8S, |
| Range 28E, GSRB&M, Graham County, Arizona, and is approximately 900 feet South and |
| 6,010 feet East from the NE corner of Section 32, Township 8S, Range 28E, GSRB&M, Graham |
| County, Arizona. |
| The undersigned claims the ground as depicted on the map which is attached to a copy of this |
| Notice of Location filed in the office of the County Recorder, Graham County, Safford, Arizona. |
| The claim has been monumented in accordance with State and Federal law. Corner and location |
| monuments are substantial posts projecting at least four feet above the ground. |
| Located, dated, and posted on the ground this day of _FEBRUARY, 2008. |
| |
| Millrock Alaşka LLC (Owner) |
| |
| By(Agent) |

| 3,010, EAST EAST EAST EAST EAST EAST EAST EAST |
|---|
| 93 • 156 9-157 - 3,900 N |
| 33 156 159 3,300 N 28 95 160 161 27 - 2,700 N |
| 28 755 160 161 27 - 27 00 N 26 |
| 97. 64. 1.500 11. 500 1 |
| 98 - 99 66 - 169 900 N - 101 900 N - 1 |
| 1020103 |
| 357 |
| 106 107 1775 200 5 1 SCALE 1005 1 Inch = 2,000' |
| 33 |
| CLICK 17 7 4 and all and a Clining and a factor of the control of |

All SLICK Location Monuments are tied to the NE Corner of Section 32, T 8 S - R 28 E, G & SRM, Graham County, AZ.

All SLICK Claims are 600' X 1,500' except SLICK 51,52 and 90, which are 300' X 1,500'.



Millrock Alaska LLC
III West 16th Avenue
Bristol Bay Building, 3rd Floor
Anchorage, AK 99501

- = Location Monument
- ⊕= Claim Corner/End Center Monument

 ALL MONUMENTS ARE SUBSTANTIAL

 POSTS, 4' ABOVE GROUND

Attached To And ZEE Name A Part TO And STATE NAME A Part TO TO TO THE SLICK 173 Lacation Notice Page 2 Of 2

2008-13345
Page 1 of 2
Requested By: XPLORE, LLC
Wendy John, Graham County Recorder
04-25-2008 09:14 AM Recording Fee \$13.00



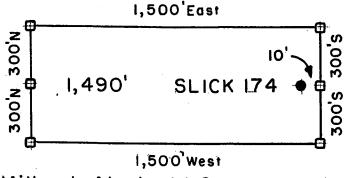
ARIZONA NOTICE OF LOCATION
(Lode Claim)

| NOTICE IS HEREBY GIVEN THAT MILLROCK ALASKA LLC, whose mailing address is 111 West |
|---|
| 16 th Avenue, Bristol Bay Building, 3 rd Floor, Anchorage, AK 99501, by its undersigned agent, makes this |
| location of the SLICK lode mining claim, in the Unknown Mining District, Graham |
| County, Arizona. |
| The general course of the claim is from East to West, and said claim is located within |
| , NE, NW, quarter(s) of Section(s) 33,34, Township 8S, Range 28E |
| GSRB&M, Graham County, Arizona. |
| This claim is 1500 feet in length and 600 feet in width. |
| This Notice of Location is posted on the center line of the claim. |
| The claim runs from the location monument on which this notice is posted/O feet in a E'ly |
| direction to the East end line and 1490 feet in a W'ly direction to the West end line. The claim |
| boundaries are marked by six monuments, one at each corner and one at the center of each end line. The |
| location monument on which this notice is posted is situated within Section 34 , Township 8S, |
| Range 28E, GSRB&M, Graham County, Arizona, and is approximately <u>1,500</u> feet South and |
| 5,990 feet East from the NE corner of Section 32, Township 8S, Range 28E, GSRB&M, Graham |
| County, Arizona. |
| The undersigned claims the ground as depicted on the map which is attached to a copy of this |
| Notice of Location filed in the office of the County Recorder, Graham County, Safford, Arizona. |
| The claim has been monumented in accordance with State and Federal law. Corner and location |
| monuments are substantial posts projecting at least four feet above the ground. |
| Located, dated, and posted on the ground this day of _FEBRUARY, 2008. |
| |
| Millrock Alaska LLC (Owner) |
| |
| By(Agent) |
| Minex Exploration / |

| -3,010 EAST | EAST C & SKW EAST C & SKW | |
|---------------------------------|---|-------------|
| 93 66 334 28 | 156 -157 - 3,900 N 158 - 159 - 3,300 N | |
| 95 | 162 - 163 100 N 1 2 100 N | 35 / |
| 98 - 99 | S 1594 7 300 5 7 7 7 300 5 7 7 7 300 5 7 7 7 300 5 7 7 7 300 5 7 7 7 7 300 5 7 7 7 7 7 7 7 7 7 7 7 7 7 7 7 7 7 7 | 1. |
| 104 4-103 104 103 104 103 | 205 + 900 S SGALE SGALE SGALE Sinch = 2,000 S S S S S S S S S | ر د ک |
| 33 | 34 3556 356 357 357 357 | - //i |

All SLICK Location Monuments are tied to the NE Corner of Section 32, T 8 S - R 28 E, G & SRM, Graham County, AZ.

All SLICK Claims are 600' X 1,500' except SLICK 51,52 and 90, which are 300' X 1,500'.



Millrock Alaska LLC
III West 16th Avenue
Bristol Bay Building, 3rd Floor
Anchorage, AK 99501

- = Location Monument
- ## Claim Corner/End Center Monument

 ALL MONUMENTS ARESUBSTANTIAL

 POSTS, 4' ABOVE GROUND

Attached To And OFF COMMAND OF

2008-3246
Pase 1 of
Requested by: XPLORE, LLC
Wendy John, Graham County Recorder
04-25-2008 09:14 AM Recordins Fee \$13.00



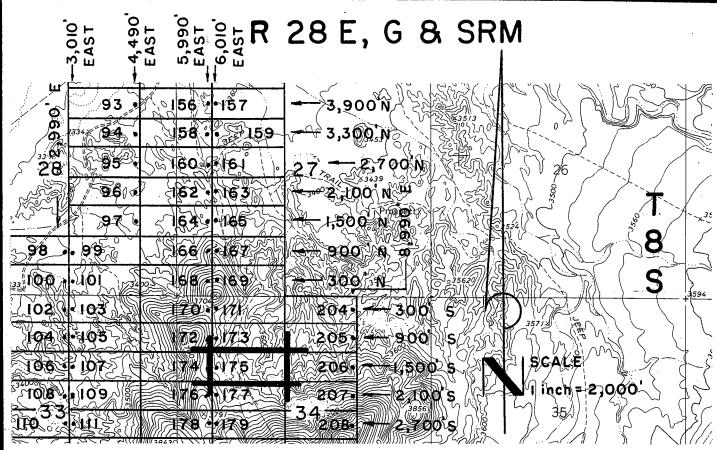
ARIZONA NOTICE OF LOCATION (Lode Claim)

B.L.M. AZ STATE OFFICE

2008 APR 28 A 9: 38

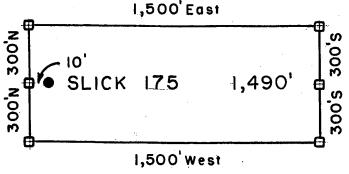
PHOENIX, ARIZONA

| NOTICE IS HEREBY GIVEN THAT MILLROCK ALASKA LLC, whose mailing address is 111 West |
|---|
| 16 th Avenue, Bristol Bay Building, 3 rd Floor, Anchorage, AK 99501, by its undersigned agent, makes this |
| location of the SLICK/75lode mining claim, in the Unknown Mining District, Graham |
| County, Arizona. |
| The general course of the claim is from East to West, and said claim is located within, |
| ,,,, quarter(s) of Section(s), Township 8S, Range 28E, |
| GSRB&M, Graham County, Arizona. |
| This claim is 1500 feet in length and 600 feet in width. |
| This Notice of Location is posted on the center line of the claim. |
| The claim runs from the location monument on which this notice is posted 1490 feet in a E'ly |
| direction to the East end line and/O feet in a W'ly direction to the West end line. The claim |
| boundaries are marked by six monuments, one at each corner and one at the center of each end line. The |
| location monument on which this notice is posted is situated within Section 34., Township 8S, |
| Range 28E, GSRB&M, Graham County, Arizona, and is approximately 1,500 feet South and |
| <u> </u> |
| County, Arizona. |
| The undersigned claims the ground as depicted on the map which is attached to a copy of this |
| Notice of Location filed in the office of the County Recorder, Graham County, Safford, Arizona. |
| The claim has been monumented in accordance with State and Federal law. Corner and location |
| monuments are substantial posts projecting at least four feet above the ground. |
| Located, dated, and posted on the ground this 16TH day of FEBRUARY, 2008. |
| |
| Millrock Alaşka LLC (Owner) |
| |
| By(Agent) |



All SLICK Location Monuments are tied to the NE Corner of Section 32, T 8 S - R 28 E, G & SRM, Graham County, AZ.

All SLICK Claims are 600' X 1,500' except SLICK 51,52 and 90, which are 300' X 1,500'.



Millrock Alaska LLC
III West 16th Avenue
Bristol Bay Building, 3rd Floor
Anchorage, AK 99501

= Location Monument

= Claim Corner/End Center Monument

ALL MONUMENTS ARE SUBSTANTIAL

POSTS, 4' ABOVE GROUND RECEIVED

Attached To And

Made A Part Of 등 등 SLICK 175 Location Notice Page 2 Of 2



2008-3247
Pase 1 of Requested By: XPLORE, LLC
Wends John, Graham County Recorder
04-25-2008 09:14 AM Recording Fee \$13.00

RECEIVED
REC

ARIZONA NOTICE OF LOCATION (Lode Claim)

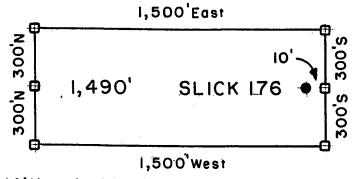
NOTICE IS HEREBY GIVEN THAT MILLROCK ALASKA LLC, whose mailing address is 111 West

| 16th Avenue, Bristol Bay Building, 3rd Floor, Anchorage, AK 99501, by its undersigned agent, makes this |
|---|
| location of the SLICK lode mining claim, in the Unknown Mining District, Graham |
| County, Arizona. |
| The general course of the claim is from East to West, and said claim is located within, |
| GSRB&M, Graham County, Arizona. |
| This claim is 1500 feet in length and 600 feet in width. |
| This Notice of Location is posted on the center line of the claim. |
| The claim runs from the location monument on which this notice is posted/ feet in a E'ly |
| direction to the East end line and 1490 feet in a W'ly direction to the West end line. The claim |
| boundaries are marked by six monuments, one at each corner and one at the center of each end line. The |
| location monument on which this notice is posted is situated within Section 34., Township 8S, |
| Range 28E, GSRB&M, Graham County, Arizona, and is approximately 2,/00 feet South and |
| 5,990 feet East from the NE corner of Section 32, Township 8S, Range 28E, GSRB&M, Graham |
| County, Arizona. |
| The undersigned claims the ground as depicted on the map which is attached to a copy of this |
| Notice of Location filed in the office of the County Recorder, Graham County, Safford, Arizona. |
| The claim has been monumented in accordance with State and Federal law. Corner and location |
| monuments are substantial posts projecting at least four feet above the ground. |
| Located, dated, and posted on the ground this day ofFEBRUARY, 2008. |
| |
| By(Agent) |

| -3,010 EAST | 28 E, G & SRM |
|----------------|---|
| 93 93 93 | 3,900 N 3,500 N 3,500 N 3,500 N |
| 28 | 160 16 1 2 7 - 2 7 90 N |
| 27 | 644-163 100 N |
| 98 • 99 | 5 356 S 356 |
| 102 4 103 | 204, 7300 5 250 377 |
| | 500 5 SGALE SGALE |
| | 34.00 5 35.0 |

All SLICK Location Monuments are tied to the NE Corner of Section 32, T 8 S - R 28 E, G & SRM, Graham County, AZ.

All SLICK Claims are 600' X 1,500' except SLICK 51,52 and 90, which are 300' X 1,500'.



Millrock Alaska LLC III West 16th Avenue Bristol Bay Building, 3rd Floor Anchorage, AK 99501

- = Location Monument
- ## Claim Corner/End Center Monument

 ALL MONUMENTS ARE SUBSTANTIAL

 POSTS, 4' ABOVE GROUND

(Agent)

2008 3348
Pase 1 of
Requested By: XPLORE, LLC
Wendy John, Graham County Recorder
04-25-2008 09:14 AM Recording Fee \$13.00



ARIZONA NOTICE OF LOCATION (Lode Claim)

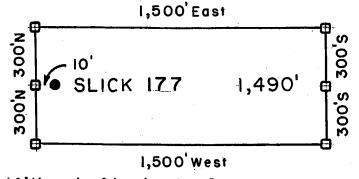
2008 APR 28 A 9: 38
PHOENIX, ARIZONA

| NOTICE IS HEREBY GIVEN THAT MILLROCK ALASKA LLC, whose mailing address is 111 West |
|---|
| 16 th Avenue, Bristol Bay Building, 3 rd Floor, Anchorage, AK 99501, by its undersigned agent, makes this |
| location of the SLICK lode mining claim, in the Unknown Mining District, Graham |
| County, Arizona. |
| The general course of the claim is from East to West, and said claim is located within |
| ,,, quarter(s) of Section(s), Township 8S, Range 28E, |
| GSRB&M, Graham County, Arizona. |
| This claim is 1500 feet in length and 600 feet in width. |
| This Notice of Location is posted on the center line of the claim. |
| The claim runs from the location monument on which this notice is posted $1,490$ feet in a E'ly |
| direction to the East end line and feet in a W'ly direction to the West end line. The claim |
| boundaries are marked by six monuments, one at each corner and one at the center of each end line. The |
| location monument on which this notice is posted is situated within Section, Township 8S, |
| Range 28E, GSRB&M, Graham County, Arizona, and is approximately Z,/OO feet South and |
| 6,010 feet East from the NE corner of Section 32, Township 8S, Range 28E, GSRB&M, Graham |
| County, Arizona. |
| The undersigned claims the ground as depicted on the map which is attached to a copy of this |
| Notice of Location filed in the office of the County Recorder, Graham County, Safford, Arizona. |
| The claim has been monumented in accordance with State and Federal law. Corner and location |
| monuments are substantial posts projecting at least four feet above the ground. |
| Located, dated, and posted on the ground this day ofFEBRUARY, 2008. |
| Millrock Alaska LLC (Owner) |

| -3,010' EAST -4,490' | 5,990' 5,990' 6,010' 6,010' EAST | 28 E, G & SRM |
|---|--|---|
| 93 • 93 • 94 • 94 • 94 • 94 • 94 • 94 • | 156 9-157 158 159 - | 3,900 N |
| 28 | 160-161 | 3,300 NO 26 |
| 98 99 | 64.165 | 1,500 1 8 |
| 100.101 | 70.74 | S 1552 |
| 105 107 | (1) (1) (1) (1) (1) (1) (1) (1) (1) (1) | 205 900 S S S S S S S S S S S S S S S S S S |
| 33 | | 34 35 35 35 35 35 35 35 35 35 35 35 35 35 |

All SLICK Location Monuments are tied to the NE Corner of Section 32, T 8 S - R 28 E, G & SRM, Graham County, AZ.

All SLICK Claims are 600' X 1,500' except SLICK 51,52 and 90, which are 300' X 1,500'.



Millrock Alaska LLC
III West 16th Avenue
Bristol Bay Building, 3rd Floor
Anchorage, AK 99501

= Location Monument

= Claim Corner/End Center Monument

ALL MONUMENTS ARE SUBSTANTIAL

POSTS, 4' ABOVE GROUND RESERVED R

Attached To And of Section Notice Page 2 Of 2

2008-349
Pase 1 of
Requested Bs: XPLORE, LLC
Wends John, Graham Counts Recorder
04-25-2008 09:14 AM Recordins Fee \$13.00



B.L.M. AZ STATE OFFICE

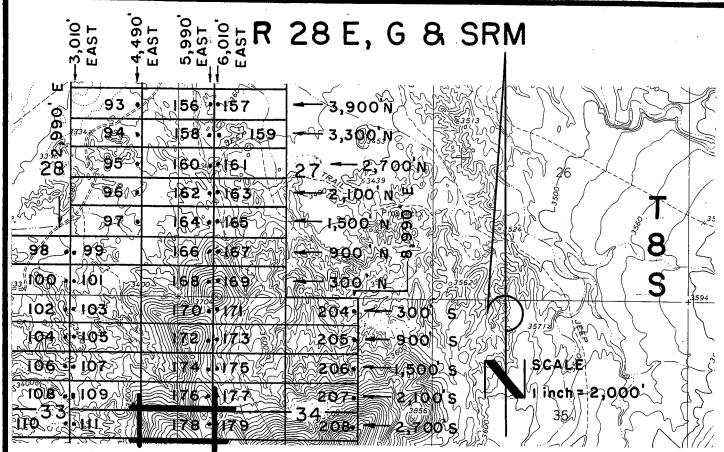
2000 APR 28 A 9: 39

PHOENIX, ARIZONA

ARIZONA NOTICE OF LOCATION (Lode Claim)

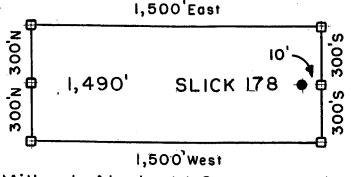
NOTICE IS HEREBY GIVEN THAT MILLROCK ALASKA LLC, whose mailing address is 111 West

| 16 th Avenue, Bristol Bay Building, 3 rd Floor, Anchorage, AK 99501, by its undersigned agent, makes this |
|---|
| location of the SLICK/78lode mining claim, in the Unknown Mining District, Graham |
| County, Arizona. |
| The general course of the claim is from East to West, and said claim is located within |
| , <u>NE\$5E</u> , <u>Nω\$5ω</u> , quarter(s) of Section(s) <u>33,34</u> , Township 8S, Range 28E, |
| GSRB&M, Graham County, Arizona. |
| This claim is 1500 feet in length and 600 feet in width. |
| This Notice of Location is posted on the center line of the claim. |
| The claim runs from the location monument on which this notice is posted feet in a E'ly |
| direction to the East end line and $1,490$ feet in a W'ly direction to the West end line. The claim |
| boundaries are marked by six monuments, one at each corner and one at the center of each end line. The |
| location monument on which this notice is posted is situated within Section, Township 8S, |
| Range 28E, GSRB&M, Graham County, Arizona, and is approximately Z,700 feet South and |
| 5,990 feet East from the NE corner of Section 32, Township 8S, Range 28E, GSRB&M, Graham |
| County, Arizona. |
| The undersigned claims the ground as depicted on the map which is attached to a copy of this |
| Notice of Location filed in the office of the County Recorder, Graham County, Safford, Arizona. |
| The claim has been monumented in accordance with State and Federal law. Corner and location |
| monuments are substantial posts projecting at least four feet above the ground. |
| Located, dated, and posted on the ground this Located, day ofFEBRUARY, 2008. |
| |
| Millrock Alaska LLG (Owner) |
| |
| By(Agent) |
| Minex Exploration |



All SLICK Location Monuments are tied to the NE Corner of Section 32, T 8 S - R 28 E, G & SRM, Graham County, AZ.

All SLICK Claims are 600' X 1,500' except SLICK 51,52 and 90, which are 300' X 1,500'.



Millrock Alaska LLC
III West 16th Avenue
Bristol Bay Building, 3rd Floor
Anchorage, AK 99501

- = Location Monument
- ## Claim Corner/End Center Monument

 ALL MONUMENTS ARE SUBSTANTIAL

 POSTS, 4' ABOVE GROUND.

2008—3350
Pase 1 o=
Requested By: XPLORE, LLC
Wendy John, Graham County Recorder
04-25-2008 09:14 AM Recording Fee \$13.00



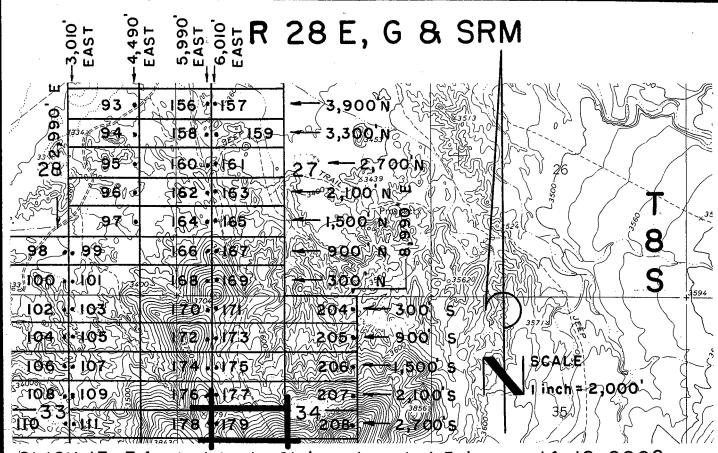
ARIZONA NOTICE OF LOCATION (Lode Claim)

2008 APR 28 A 9: 39
PHOENIX, ARIZONA

| NOTICE IS HEREBY GIVEN THAT MILLROCK ALASKA LLC, whose mailing address is 111 West |
|---|
| 16 th Avenue, Bristol Bay Building, 3 rd Floor, Anchorage, AK 99501, by its undersigned agent, makes this |
| location of the SLICK lode mining claim, in the Unknown Mining District, Graham |
| County, Arizona. |
| The general course of the claim is from East to West, and said claim is located within |
| , Nw \(\frac{1}{2}\omega\), quarter(s) of Section(s) 34, Township 8S, Range 28E |
| GSRB&M, Graham County, Arizona. |
| This claim is 1500 feet in length and 600 feet in width. |
| This Notice of Location is posted on the center line of the claim. |
| The claim runs from the location monument on which this notice is posted/ |
| direction to the East end line and feet in a W'ly direction to the West end line. The claim |
| boundaries are marked by six monuments, one at each corner and one at the center of each end line. The |
| location monument on which this notice is posted is situated within Section, Township 8S, |
| Range 28E, GSRB&M, Graham County, Arizona, and is approximately 2,700 feet South and |
| 6010 feet East from the NE corner of Section 32, Township 8S, Range 28E, GSRB&M, Graham |
| County, Arizona. |
| The undersigned claims the ground as depicted on the map which is attached to a copy of this |
| Notice of Location filed in the office of the County Recorder, Graham County, Safford, Arizona. |
| The claim has been monumented in accordance with State and Federal law. Corner and location |
| monuments are substantial posts projecting at least four feet above the ground. |
| Located, dated, and posted on the ground this day of day of, 2008. |
| |
| |

Millrock Alaska LLÇ (Owner)

By _____(Agent)

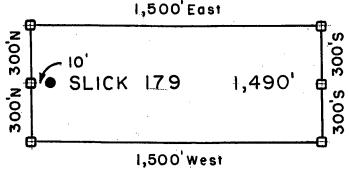


SLICK 13-34, et al Lode Claims - Located February 14-18, 2008

Graham County, AZ

All SLICK Location Monuments are tied to the NE Corner of Section 32, T 8 S - R 28 E, G & SRM, Graham County, AZ.

All SLICK Claims are 600' X 1,500' except SLICK 51,52 and 90, which are 300' X 1,500'.



Millrock Alaska LLC III West 16th Avenue Bristol Bay Building, 3rd Floor Anchorage, AK 99501

- = Location Monument
- # Claim Corner/End Center Monument

 ALL MONUMENTS ARE SUBSTANTIAL

 POSTS, 4' ABOVE GROUND

Attached To And Possion Notice Page 2 Of 2




2008-U3351 Pase 1 of 2 Requested By: XPLORE, LLC Wendy John, Graham County Recorder 04-25-2008 09:14 AM Recording Fee \$13.00



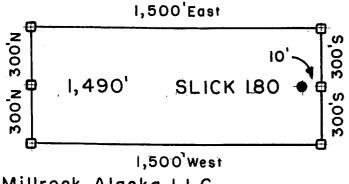
ARIZONA NOTICE OF LOCATION (Lode Claim)

2000 APR 28 A 9: 39
PHOENIX, ARIZONA

| NOTICE IS HEREBY GIVEN THAT MILLROCK ALASKA LLC, whose mailing address is 111 West |
|---|
| 16 th Avenue, Bristol Bay Building, 3 rd Floor, Anchorage, AK 99501, by its undersigned agent, makes this |
| location of the SLICK 180 lode mining claim, in the Unknown Mining District, Graham |
| County, Arizona. |
| The general course of the claim is from East to West, and said claim is located within, |
| , <u>5E</u> , <u>5</u> W, quarter(s) of Section(s) <u>33, 34</u> , Township 8S, Range 28E, |
| GSRB&M, Graham County, Arizona. |
| This claim is 1500 feet in length and 600 feet in width. |
| This Notice of Location is posted on the center line of the claim. |
| The claim runs from the location monument on which this notice is posted feet in a E'ly |
| direction to the East end line and 1490 feet in a W'ly direction to the West end line. The claim |
| boundaries are marked by six monuments, one at each corner and one at the center of each end line. The |
| location monument on which this notice is posted is situated within Section |
| Range 28E, GSRB&M, Graham County, Arizona, and is approximately 3300 feet South and |
| 5,990 feet East from the NE corner of Section 32, Township 8S, Range 28E, GSRB&M, Graham |
| County, Arizona. |
| The undersigned claims the ground as depicted on the map which is attached to a copy of this |
| Notice of Location filed in the office of the County Recorder, Graham County, Safford, Arizona. |
| The claim has been monumented in accordance with State and Federal law. Corner and location |
| monuments are substantial posts projecting at least four feet above the ground. |
| Located, dated, and posted on the ground this day ofFEBRUARY, 2008. |
| Millrock Alaska LLC (Owner) |
| By(Agent) |



All SLICK Location Monuments are tied to the NE Corner of Section 32, T 8 S - R 28 E, G & SRM, Graham County, AZ.
All SLICK Claims are 600' X 1,500' except SLICK 51,52 and 90, which are 300' X 1,500'.



Millrock Alaska LLC
III West 16th Avenue
Bristol Bay Building, 3rd Floor
Anchorage, AK 99501

• = Location Monument

= Claim Corner/End Center Monument

ALL MONUMENTS ARE SUBSTANTIAL

POSTS, 4' ABOVE GROUND



2008-\3352
Pase 1 of 2
Requested By: XPLORE, LLC
Wendy John, Graham County Recorder
04-25-2008 09:14 AM Recording Fee \$13.00

ZUON APR 28 A 9: 30
PHOENIX, ARIZONA

ARIZONA NOTICE OF LOCATION (Lode Claim)

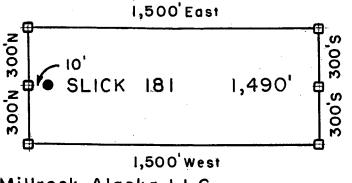
NOTICE IS HEREBY GIVEN THAT MILLROCK ALASKA LLC, whose mailing address is 111 West

| 16 th Avenue, Bristol Bay Building, 3 rd Floor, Anchorage, AK 99501, by its undersigned agent, makes this |
|---|
| location of the SLICK/8/lode mining claim, in the Unknown Mining District, Graham |
| County, Arizona. |
| The general course of the claim is from East to West, and said claim is located within |
| ,,,, quarter(s) of Section(s), Township 8S, Range 28E, |
| GSRB&M, Graham County, Arizona. |
| This claim is 1500 feet in length and 600 feet in width. |
| This Notice of Location is posted on the center line of the claim. |
| The claim runs from the location monument on which this notice is posted $1,490$ feet in a E'ly |
| direction to the East end line and feet in a W'ly direction to the West end line. The claim |
| boundaries are marked by six monuments, one at each corner and one at the center of each end line. The |
| location monument on which this notice is posted is situated within Section, Township 8S, |
| Range 28E, GSRB&M, Graham County, Arizona, and is approximately 3,300 feet South and |
| 6010 feet East from the NE corner of Section 32, Township 8S, Range 28E, GSRB&M, Graham |
| County, Arizona. |
| The undersigned claims the ground as depicted on the map which is attached to a copy of this |
| Notice of Location filed in the office of the County Recorder, Graham County, Safford, Arizona. |
| The claim has been monumented in accordance with State and Federal law. Corner and location |
| monuments are substantial posts projecting at least four feet above the ground. |
| Located, dated, and posted on the ground this day of FEBRUARY, 2008. |
| |
| Millrock Alaska LLC (Owner) |
| |
| By(Agent) |
| Minex Exploration |

| | 215 111 | 5\ \Sim \\ \\ \\ \\ \\ \\ \\ \\ \\ \\ \\ \\ \\ | | |
|--|----------|--|-------------------|-------------|
| 32, 2, 790 S | 6 | Tro 33 Tules | 78 - 79 | 34 |
| 3,300°s — | 7 62 | Trace Us (| 3843 80 - 350 | 209 |
| 8 Company of the second | 563; | \$11404015 | 1827 983 | 4200 20 00 |
| S (45 00 is - | 64 | Relation ! | S184 III 385 | |
| 5,100'S | 3345 | N8 3 5 6 6 6 6 6 6 6 6 6 6 6 6 6 6 6 6 6 6 | 786 J.S187 | P12. |
| 3305 200 S | 66 | 265 120 1 - 12 T | 1867-89 | 214 |
| 6,300 S | 67 | 122-1-125 | 190,099 | 2167 |
| 6,900's | 68 | 124-0-125 | 192 | 8218 |
| 5 7,500 s | 69 | 1264 | 193 | 320 |
| | 1 | 4 4 | ↑ ↑ | 1 |
| | ! | .11 | 11 | 1 |
| | ш | <u>и</u> ш | LLI LLI | ш - |
| SCALE | ,06 | 000 | 060 | 8,990 |
| t inch = 2,000' | , 49(| <u>ე</u> გ. დ. 0. | ည် <u>က</u> (၁ | დ თ |
| 1 p 2 | QF | G & SRM | • | |
| \ \ \ \ \ \ \ \ \ \ \ \ \ \ \ \ \ \ \ | .O L, ' | G CA SINIVI | | |

All SLICK Location Monuments are tied to the NE Corner of Section 32, T 8 S - R 28 E, G & SRM, Graham County, AZ.

All SLICK Claims are 600' X 1,500' except SLICK 51,52 and 90, which are 300' X 1,500'.



Millrock Alaska LLC
III West 16th Avenue
Bristol Bay Building, 3rd Floor
Anchorage, AK 99501

= Location Monument

= Claim Corner/End Center Monument
ALL MONUMENTS ARE SUBSTANTIAL
POSTS, 4' ABOVE GROUND.

Attached To And STATE ST

(Agent)



2008-03353 Page 1 of 2

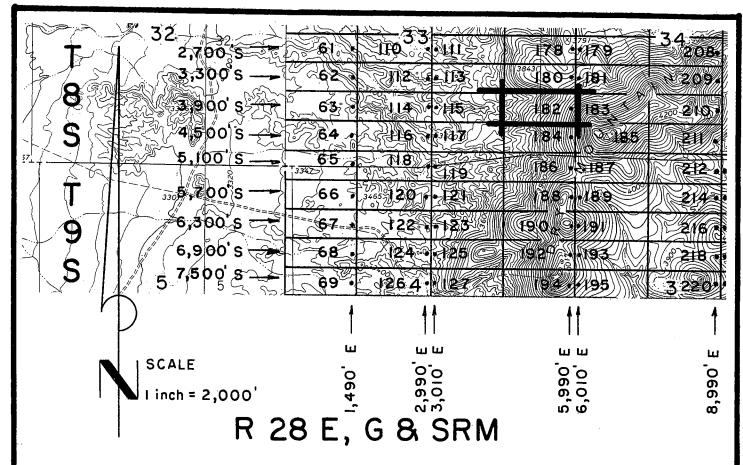
Requested Ba: XPLORE, LLC Wendy John, Graham County Recorder 04-25-2008 09:14 AM Recording Fee \$13.00



ARIZONA NOTICE OF LOCATION (Lode Claim)

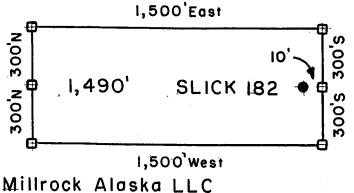
PHOENIX, ARIZONA ٠.. 30

| NOTICE IS HEREBY GIVEN THAT MILLROCK ALASKA LLC, whose mailing address is 111 West |
|---|
| 16 th Avenue, Bristol Bay Building, 3 rd Floor, Anchorage, AK 99501, by its undersigned agent, makes this |
| location of the SLICK 182 lode mining claim, in the Unknown Mining District, Graham |
| County, Arizona. |
| The general course of the claim is from East to West, and said claim is located within, |
| , \underline{SE} , $\underline{S\omega}$, quarter(s) of Section(s) $\underline{33,34}$, Township 8S, Range 28E, |
| GSRB&M, Graham County, Arizona. |
| This claim is 1500 feet in length and 600 feet in width. |
| This Notice of Location is posted on the center line of the claim. |
| The claim runs from the location monument on which this notice is posted feet in a E'ly |
| direction to the East end line and 1,490 feet in a W'ly direction to the West end line. The claim |
| boundaries are marked by six monuments, one at each corner and one at the center of each end line. The |
| location monument on which this notice is posted is situated within Section 34., Township 8S, |
| Range 28E, GSRB&M, Graham County, Arizona, and is approximately 3,900 feet South and |
| 5,990 feet East from the NE corner of Section 32, Township 8S, Range 28E, GSRB&M, Graham |
| County, Arizona. |
| The undersigned claims the ground as depicted on the map which is attached to a copy of this |
| Notice of Location filed in the office of the County Recorder, Graham County, Safford, Arizona. |
| The claim has been monumented in accordance with State and Federal law. Corner and location |
| monuments are substantial posts projecting at least four feet above the ground. |
| Located, dated, and posted on the ground this 7TH day of FEBRUARY, 2008. |
| Millrock Alaska LLC (Owner) |



All SLICK Location Monuments are tied to the NE Corner of Section 32, T 8 S - R 28 E, G & SRM, Graham County, AZ.

All SLICK Claims are 600' X 1,500' except SLICK 51,52 and 90, which are 300' X 1,500'.



Millrock Alaska LLC
III West 16th Avenue
Bristol Bay Building, 3rd Floor
Anchorage, AK 99501

= Location Monument

Claim Corner/End Center Monument

ALL MONUMENTS ARE SEBSTANTIAL

POSTS, 4'ABOVE GROUND. AZSTATE OFFICE

Attached To And 939

Made A Part Of 39

SLICK 182 Location Notice

Page 2 Of 2

(Agent)

2008-03354 Pase 1 of 2 Requested By: XPLORE, LLC Wendy John, Graham County Recorder 04-25-2008 09:14 AM Recording Fee \$13.00



ARIZONA NOTICE OF LOCATION (Lode Claim)

B.L.M. AZ STATE OFFICE

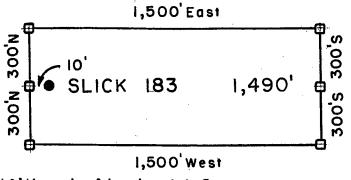
2000 APR 28 A 9: 40

PHOENIX, ARIZONA

| 32 2,790 S | 6 | 3350 | 78 4779 | 34 |
|-----------------|--------|--------------|-------------|-----------|
| 3300°s — | 62 | nz us | 3843180-19 | 209 |
| 8 | 63: | | | 4200 20 0 |
| S 3 4500 S | 64 | 26 167 | | |
| 5,100 S | 3342 | TI 8 139 5 | 786 +× 187 | |
| 3300 S | 66 | 1207-124 | ji e ju e e | 2143 |
| 6,300 S | 67 | 722-1-125 | 190,019 | 2/6/13 |
| 6,9 00's | 68. | 7124-0-125 | 1929 1193 | § 21B |
| S / 5 7,500 s | 69 | 264 | 195 | 3220 |
| | 1 | 11 | | 1 |
| | ш | <u>்</u> ப ப | <u>ш</u> ш | M |
| SCALE | ,064 | 010 | 010 | 066' |
| 1 inch = 2,000' | - | ดูเพ | ທີ່ | ထ် |
| R2 | 8 E, C | 8 8 SRM | | |

All SLICK Location Monuments are tied to the NE Corner of Section 32, T 8 S - R 28 E, G & SRM, Graham County, AZ.

All SLICK Claims are 600' X 1,500' except SLICK 51,52 and 90, which are 300' X 1,500'.



Millrock Alaska LLC III West 16th Avenue Bristol Bay Building, 3rd Floor Anchorage, AK 99501 • = Location Monument

Claim Corner/End Center Monument

ALL MONUMENTS ARE UBSTANTIAL

POSTS, 4' ABOVE GROWND

Attached To And To And

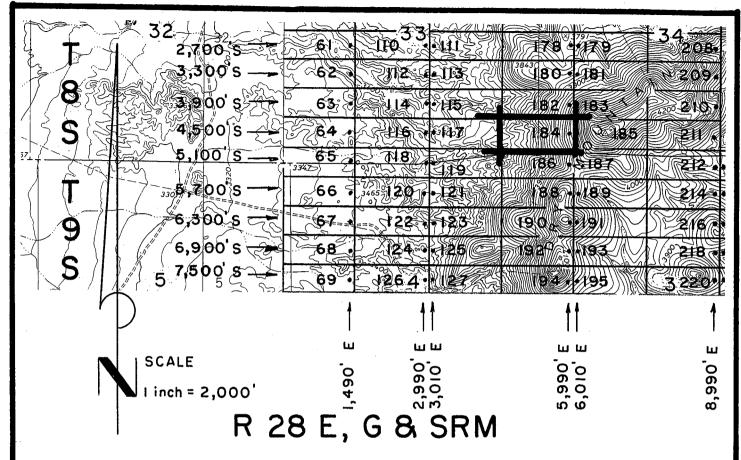
2008-U3355 Page 1 of 2 Requested By: XPLORE, LLC Wendy John, Graham County Recorder 04-25-2008 09:14 AM Recording Fee \$13.00



ARIZONA NOTICE OF LOCATION (Lode Claim)

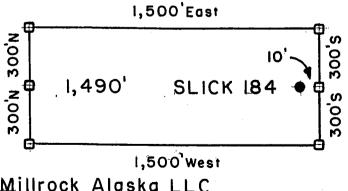
D -0 0

| NOTICE IS HEREBY GIVEN THAT MILLROCK ALASKA LLC, whose mailing address is 111 West |
|---|
| 16 th Avenue, Bristol Bay Building, 3 rd Floor, Anchorage, AK 99501, by its undersigned agent, makes this |
| location of the SLICK lode mining claim, in the Unknown Mining District, Graham |
| County, Arizona. |
| The general course of the claim is from East to West, and said claim is located within |
| , <u>5E</u> , <u>5</u> w, quarter(s) of Section(s) <u>33,34</u> ; Township 8S, Range 28E, |
| GSRB&M, Graham County, Arizona. |
| This claim is 1500 feet in length and 600 feet in width. |
| This Notice of Location is posted on the center line of the claim. |
| The claim runs from the location monument on which this notice is posted feet in a E'ly |
| direction to the East end line and 1,490 feet in a W'ly direction to the West end line. The claim |
| boundaries are marked by six monuments, one at each corner and one at the center of each end line. The |
| location monument on which this notice is posted is situated within Section, Township 8S, |
| Range 28E, GSRB&M, Graham County, Arizona, and is approximately 4,500 feet South and |
| 5,990 feet East from the NE corner of Section 32, Township 8S, Range 28E, GSRB&M, Graham |
| County, Arizona. |
| The undersigned claims the ground as depicted on the map which is attached to a copy of this |
| Notice of Location filed in the office of the County Recorder, Graham County, Safford, Arizona. |
| The claim has been monumented in accordance with State and Federal law. Corner and location |
| monuments are substantial posts projecting at least four feet above the ground. |
| Located, dated, and posted on the ground this17TH day of _FEBRUARY_, 2008. |
| |
| Millrock Alaska LLC (Owner) |
| |
| By(Agent) |
| Minex Exploration |



All SLICK Location Monuments are tied to the NE Corner of Section 32, T 8 S - R 28 E, G & SRM, Graham County, AZ.

All SLICK Claims are 600' X 1,500' except SLICK 51,52 and 90, which are 300' X 1,500'.



Millrock Alaska LLC
III West 16th Avenue
Bristol Bay Building, 3rd Floor
Anchorage, AK 99501

= Location Monument

Claim Corner/End Cemer Monument

ALL MONUMENTS ARE SUBSTANTIAL

POSTS, 4' ABOVE GROUND

Attached To And And Made A Part Of
SLICK 184 Location Notice
Page 2 Of 2

2008-03356
Page 1 of 2
Requested By: XPLORE, LLC
Wendy John, Graham County Recorder
04-25-2008 09:14 AM Recording Fee \$13.00



LM. AZ STATE OFFICE

1008 APR 28 A 9: 40

PHOENIX, ARIZONA

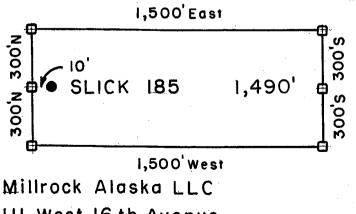
ARIZONA NOTICE OF LOCATION (Lode Claim)

| NOTICE IS HEREBY GIVEN THAT MILLROCK ALASKA LLC, whose mailing address is 111 West |
|---|
| 16 th Avenue, Bristol Bay Building, 3 rd Floor, Anchorage, AK 99501, by its undersigned agent, makes this |
| location of the SLICK |
| County, Arizona. |
| The general course of the claim is from East to West, and said claim is located within |
| ,,, quarter(s) of Section(s), Township 8S, Range 28E, |
| GSRB&M, Graham County, Arizona. |
| This claim is 1500 feet in length and 600 feet in width. |
| This Notice of Location is posted on the center line of the claim. |
| The claim runs from the location monument on which this notice is posted $1,490$ feet in a E'ly |
| direction to the East end line and feet in a W'ly direction to the West end line. The claim |
| boundaries are marked by six monuments, one at each corner and one at the center of each end line. The |
| location monument on which this notice is posted is situated within Section, Township 8S, |
| Range 28E, GSRB&M, Graham County, Arizona, and is approximately 4,500 feet South and |
| feet East from the NE corner of Section 32, Township 8S, Range 28E, GSRB&M, Graham |
| County, Arizona. |
| The undersigned claims the ground as depicted on the map which is attached to a copy of this |
| Notice of Location filed in the office of the County Recorder, Graham County, Safford, Arizona. |
| The claim has been monumented in accordance with State and Federal law. Corner and location |
| monuments are substantial posts projecting at least four feet above the ground. |
| Located, dated, and posted on the ground this 17TH day ofFEBRUARY_, 2008. |
| |
| Millrock Alaska LLC (Owner) |
| By(Agent) |

| | | • | | |
|--------------------------|---|--------------|----------------------|-----------|
| 32 | | 33 | 79/ | 34 |
| 2,790,5 | South Control | ,2000 | 38430 | |
| 3,300°s — | ~ ~62 0 0 0 0 0 0 0 0 0 0 0 0 0 0 0 0 0 0 0 | 12:30-11:35 | 180 - 19 | |
| O S O S | 5 63 : | 1 14 115 | B2 PB3 | 4200-2010 |
| S (25 00 S - 25 00 S | 64 | 16 16 16 16 | 25 184 - 36 5 | |
| 5, 100 S | 3322 2 2 | N8) | 186 44 TB 7 | |
| 3305 200 S | 66 3465 | 120 - 121 | | 214 |
| 6,300 S | 67= | 122-1-125 | 190,0399 | 216 |
| 6,9 00's | 68 | 1240 - 25 | 193 | 39 218 |
| 5 7,500 8 | 69 | 264 | 93 / 195 | 320 |
| | 1 | 11 | 11 | 1 |
| | ш | ப ப | . шш | W |
| SCALE 1 inch = 2,000' | -064 | ,066 ,010 | 5,990' 6,010' | 8,990 |
| | - | ณ์ทั | | ထ် |
| R 2 | 8 E, G | 8 SRN | Л | |

All SLICK Location Monuments are tied to the NE Corner of Section 32, T 8 S - R 28 E, G & SRM, Graham County, AZ.

All SLICK Claims are 600' X 1,500' except SLICK 51,52 and 90, which are 300' X 1,500'.



III West 16th Avenue Bristol Bay Building, 3rd Floor Anchorage, AK 99501 = Location Monument

= Claim Corner/End Center Monument

ALL MONUMENTS ARE SUBSTANTIAL

POSTS, 4' ABOVE GROUND.

Attached To And Made A Part Of SLICK 185 Location Notice Page 2 Of 2

(Agent)



2008-13357
Pase 1 of 2
Requested Bs: XPLORE, LLC
Wends John, Graham Counts Recorder
04-25-2008 09:14 AM Recordins Fee \$13.00



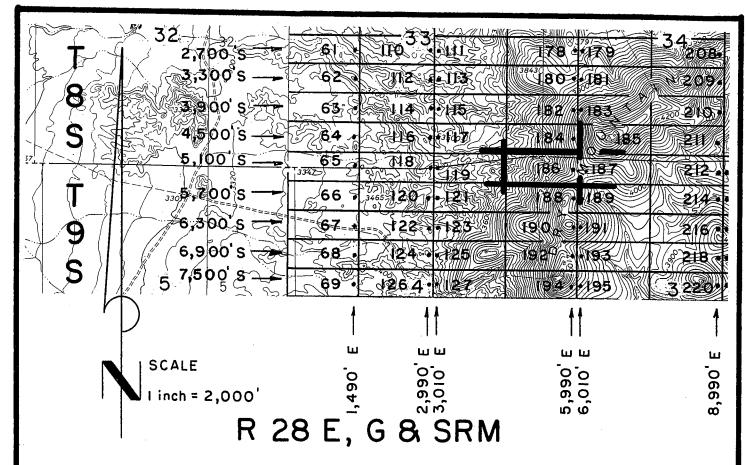
ARIZONA NOTICE OF LOCATION (Lode Claim)

B.L.M. AZ STATE OFFICE

2000 APR 28 A 9: 40

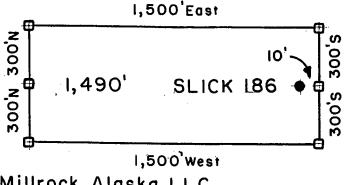
PHOENIX. ARIZONA

| NOTICE IS HEREBY GIVEN THAT MILLROCK ALASKA LLC, whose mailing address is 111 West |
|---|
| 16 th Avenue, Bristol Bay Building, 3 rd Floor, Anchorage, AK 99501, by its undersigned agent, makes this |
| location of the SLICK lode mining claim, in the Unknown Mining District, Graham |
| County, Arizona. |
| The general course of the claim is from East to West, and said claim is located within $\frac{5E}{5\omega}$, $\frac{33}{78}$, $\frac{34}{78}$, Township 9S, Range 28E, |
| GSRB&M, Graham County, Arizona. |
| This claim is 1500 feet in length and 600 feet in width. |
| This Notice of Location is posted on the center line of the claim. |
| The claim runs from the location monument on which this notice is posted feet in a E'ly |
| direction to the East end line and 1490 feet in a W'ly direction to the West end line. The claim |
| boundaries are marked by six monuments, one at each corner and one at the center of each end line. The |
| location monument on which this notice is posted is situated within Section, Township 9S, |
| Range 28E, GSRB&M, Graham County, Arizona, and is approximately 5,100 feet South and |
| 5,990 feet East from the NE corner of Section 32, Township 8S, Range 28E, GSRB&M, Graham |
| County, Arizona. |
| The undersigned claims the ground as depicted on the map which is attached to a copy of this |
| Notice of Location filed in the office of the County Recorder, Graham County, Safford, Arizona. |
| The claim has been monumented in accordance with State and Federal law. Corner and location |
| monuments are substantial posts projecting at least four feet above the ground. |
| Located, dated, and posted on the ground this 77H day of FEBRUARY, 2008. |
| Millrock Alaska LLC (Owner) |
| |



All SLICK Location Monuments are tied to the NE Corner of Section 32, T 8 S - R 28 E, G & SRM, Graham County, AZ.

All SLICK Claims are 600' X 1,500' except SLICK 51,52 and 90, which are 300' X 1,500'.



Millrock Alaska LLC III West 16th Avenue Bristol Bay Building, 3rd Floor Anchorage, AK 99501

- = Location Monument
- ## Claim Corner/End Center Monument

 ALL MONUMENTS ARE SUBSTANTIAL

 POSTS, 4' ABOVE GROUND

(Agent)



2008-03358
Page 1 of 2
Requested By: XPLORE, LLC
Wendy John, Graham County Recorder
04-25-2008 09:14 AM Recording Fee \$13.00

ARIZONA NOTICE OF LOCATION (Lode Claim)

2000 APR 28 A 9: 40
PHOENIX, ARIZONA

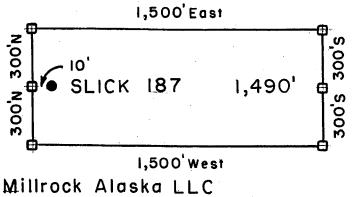
| NOTICE IS HEREBY GIVEN THAT MILLROCK ALASKA LLC, whose mailing address is 111 West |
|---|
| 16 th Avenue, Bristol Bay Building, 3 rd Floor, Anchorage, AK 99501, by its undersigned agent, makes this |
| location of the SLICK/8 7 lode mining claim, in the Unknown Mining District, Graham |
| County, Arizona. |
| The general course of the claim is from East to West, and said claim is located within,,,,, |
| GSRB&M, Graham County, Arizona. |
| This claim is 1500 feet in length and 600 feet in width. |
| This Notice of Location is posted on the center line of the claim. |
| The claim runs from the location monument on which this notice is posted 1490 feet in a E'l |
| direction to the East end line and feet in a W'ly direction to the West end line. The claim |
| boundaries are marked by six monuments, one at each corner and one at the center of each end line. The |
| location monument on which this notice is posted is situated within Section, Township 9S, |
| Range 28E, GSRB&M, Graham County, Arizona, and is approximately 5,100 feet South and |
| 6010 feet East from the NE corner of Section 32, Township 8S, Range 28E, GSRB&M, Graham |
| County, Arizona. |
| The undersigned claims the ground as depicted on the map which is attached to a copy of this |
| Notice of Location filed in the office of the County Recorder, Graham County, Safford, Arizona. |
| The claim has been monumented in accordance with State and Federal law. Corner and location |
| monuments are substantial posts projecting at least four feet above the ground. |
| Located, dated, and posted on the ground this day of _FEBRVARY, 2008. |
| Millrock Alaska LLC (Owner) |

Ву

| 32 | | _33 3.000 | 797 | 34 | | |
|--------------------|--------------|-------------------------|--|-------------|--|--|
| 2,790,5 | | 1000 TE 2011 | | 208 | | |
| 3,300°s — | ~ 62 P | NZ: FIRS | 3843180-191 | 1.60 | | |
| 8 39 00' s | 63: | 11404915 | 82 1 83 | 200 | | |
| S 2 2 2 00 s | 64 | 16 70707 | | | | |
| 5,00'S | 33425 2 97.4 | N8 | THE TOTAL PROPERTY OF THE PARTY | | | |
| 330 5 200 S | 66 | 1201-121 | | 2.4 | | |
| 6,390 S | 1823 . 1000 | | | | | |
| | 67 | 1280 | 190 9 | | | |
| 6,9 00's | 68 | 124-01-125 | | 3 218 | | |
| S / 5 7,500 s | 69 | 264 | 194 4195 | 3200 | | |
| | 1 | 4 1 | 11 | † | | |
| | | .11 | I f | 1 | | |
| ISCALE | ш | <u>и</u> и | m m | - гл | | |
| | -06 | 060 | 000 | 060 | | |
| l inch = 2,000' | 1,49(| 9,5 0,0 | တို့ ဝ ဝ | 8,990 | | |
| R 28 E, G & SRM | | | | | | |
| | | | | | | |

All SLICK Location Monuments are tied to the NE Corner of Section 32, T 8 S - R 28 E, G & SRM, Graham County, AZ.

All SLICK Claims are 600' X 1,500' except SLICK 51,52 and 90, which are 300' X 1,500'.



Millrock Alaska LLC
III West 16th Avenue
Bristol Bay Building, 3rd Floor
Anchorage, AK 99501

= Location Monument

Claim Corner/End Center Monument

ALL MONUMENTS ARE SUBSTANTIAL

POSTS, 4' ABOVE GROUND. REC. APR 2

Attached To And & SERVED Made A Part of A Description Notice Page 2 Of 2



2008 U3359

Pase 1 of 2
Requested By: XPLORE, LLC
Wendy John, Graham County Recorder
04-25-2008 09:14 AM Recording Fee \$13.00

ARIZONA NOTICE OF LOCATION (Lode Claim)

B.L.M. AZ STATE OFFICE

2008 APR 28 A 9: 4.C

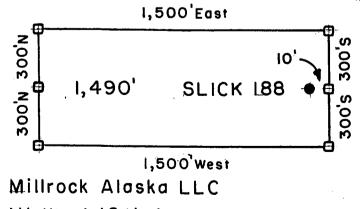
PHOENIX, ARIZONA

| NOTICE IS HEREBY GIVEN THAT MILLROCK ALASKA LLC, whose mailing address is 111 West |
|--|
| 16 th Avenue, Bristol Bay Building, 3 rd Floor, Anchorage, AK 99501, by its undersigned agent, makes this |
| location of the SLICK lode mining claim, in the Unknown Mining District, Graham |
| County, Arizona. |
| The general course of the claim is from East to West, and said claim is located within,,,, quarter(s) of Section(s),, Township 9S, Range 28E. |
| GSRB&M, Graham County, Arizona. |
| This claim is 1500 feet in length and 600 feet in width. |
| This Notice of Location is posted on the center line of the claim. |
| The claim runs from the location monument on which this notice is posted 1000 feet in a E'ly direction to the East end line and 14900 feet in a W'ly direction to the West end line. The claim |
| boundaries are marked by six monuments, one at each corner and one at the center of each end line. The |
| location monument on which this notice is posted is situated within Section, Township 9S, |
| Range 28E, GSRB&M, Graham County, Arizona, and is approximately 5,700 feet South and |
| 5,990 feet East from the NE corner of Section 32, Township 8S, Range 28E, GSRB&M, Graham |
| County, Arizona. |
| The undersigned claims the ground as depicted on the map which is attached to a copy of this |
| Notice of Location filed in the office of the County Recorder, Graham County, Safford, Arizona. |
| The claim has been monumented in accordance with State and Federal law. Corner and location |
| monuments are substantial posts projecting at least four feet above the ground. |
| Located, dated, and posted on the ground thisI 7 TH day of _FEBRUARY_, 2008. |
| Millrock Alaska LLC (Owner) By(Agent) Minex Exploration |
| By(Agent) |

| The state of the s | | | | | | |
|--|---------|----------------|-----------------|----------|--|--|
| 32 2,790 5 5 | | Po 33 TUES | | 34 | | |
| 3,300°s — | ~ 620 J | ye is | 3843 80 - 3181 | 209 | | |
| qo's | 63: | 1 4 4 15 | 82 4 83 | 4200 | | |
| 5, 100's | 64 | 16 7 7 6 7 | 184 · 185 | | | |
| 5,00 S | 3342 | N8) - 355 | TB6 +5187 | | | |
| 330% - 00°S | 66 3465 | 1297-1215 | | | | |
| 6,300 s | 67==== | 122.1.23 | 190.8 | 216 | | |
| 6,900's | 68 | 1240 - 25 | 1924 | 30218 | | |
| 5 7,500 8 | 69 | 264 | 193 195 | 3200 | | |
| | 1 | 11 | 1 | A | | |
| | ш | LI LI | பு ப | ш | | |
| SCALE inch = 2,000 | ,064 | ,086, ,010, | 5,990' | ,066, | | |
| | ٥ ٿ ر | , y y y | ທ ທ A | œ | | |
| R 28 E, G & SRM | | | | | | |

All SLICK Location Monuments are tied to the NE Corner of Section 32, T 8 S - R 28 E, G & SRM, Graham County, AZ.

All SLICK Claims are 600' X 1,500' except SLICK 51,52 and 90, which are 300' X 1,500'.



III West 16th Avenue Bristol Bay Building, 3rd Floor Anchorage, AK 99501 = Location Monument

Claim Corner/End Center Monument

ALL MONUMENTS ARE SUBSTANTIAL

POSTS, 4' ABOVE ROUND.

Attached To And > ATTACHED

Made A Part Of ATTACHED

SLICK 188 Location Notice

Page 2 Of 2

PART | PART

2008-03360
Pase 1 of 2
Requested By: XPLORE, LLC
Wendy John, Graham County Recorder
04-25-2008 09:14 AM Recording Fee \$13.00



ARIZONA NOTICE OF LOCATION (Lode Claim)

B.L.M. AZ STATE OFF

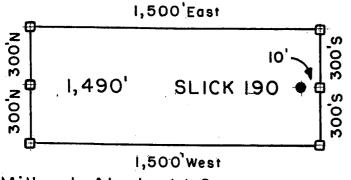
2008 APR 28 A 9:
PHOENIX, ARIZON

| NOTICE IS HEREBY GIVEN THAT MILLROCK ALASKA LLC, whose mailing address is 111 West |
|---|
| 16 th Avenue, Bristol Bay Building, 3 rd Floor, Anchorage, AK 99501, by its undersigned agent, makes this |
| location of the SLICK lode mining claim, in the Unknown Mining District, Graham |
| County, Arizona. |
| The general course of the claim is from East to West, and said claim is located within, |
| , NE , NE , quarter(s) of Section(s) 4.3 , Township 9S, Range 28E, |
| GSRB&M, Graham County, Arizona. |
| This claim is 1500 feet in length and 600 feet in width. |
| This Notice of Location is posted on the center line of the claim. |
| The claim runs from the location monument on which this notice is posted feet in a E'ly |
| direction to the East end line and 1490 feet in a W'ly direction to the West end line. The claim |
| boundaries are marked by six monuments, one at each corner and one at the center of each end line. The |
| location monument on which this notice is posted is situated within Section3, Township 9S, |
| Range 28E, GSRB&M, Graham County, Arizona, and is approximately 6,300 feet South and |
| 5,990 feet East from the NE corner of Section 32, Township 8S, Range 28E, GSRB&M, Graham |
| County, Arizona. |
| The undersigned claims the ground as depicted on the map which is attached to a copy of this |
| Notice of Location filed in the office of the County Recorder, Graham County, Safford, Arizona. |
| The claim has been monumented in accordance with State and Federal law. Corner and location |
| monuments are substantial posts projecting at least four feet above the ground. |
| Located, dated, and posted on the ground this day of _FEBRI)ARY, 2008. |
| Millrock Alaska LLC (Owner) |
| |
| By(Agent) |

| 32 | | F6 3 1 1 1 5 1 | | 34 | | |
|------------------|--------|----------------|------------------|-----------------|--|--|
| 3,300°s — | 62 | THE SELLIS | 38430 80 - 19 | 209 | | |
| 00' s | 63: | 1140115 | 82 1 83 | 210 | | |
| S (45 00 is - 2 | 64 | E STORY | 784 - 185 | | | |
| 5,00 S | 3342 2 | N8 1999 | 786 45187 | | | |
| 3300 R 00 S | 66 346 | 1207-1215 | | 234 | | |
| 9 6,300 s | 67 | 122-125 | | 2/6 | | |
| 6,900's | 68 | 124 00 - 725 | | 218 | | |
| 5 7,500 8 | 69 | 264 | 94 1195 | 3220 | | |
| | † | 11 | † † | 1 | | |
| | ш | ய ய | ய ய | ш | | |
| SCALE | -064 | .010 .010 | ,010 ,010 | ,066, | | |
| 1 inch = 2,000' | | ທູກ | ຍັດ | დ თ . | | |
| R 28 E, G & SRM | | | | | | |

All SLICK Location Monuments are tied to the NE Corner of Section 32, T 8 S - R 28 E, G & SRM, Graham County, AZ.

All SLICK Claims are 600' X 1,500' except SLICK 51,52 and 90, which are 300' X 1,500'.



Millrock Alaska LLC
III West 16th Avenue
Bristol Bay Building, 3rd Floor
Anchorage, AK 99501

= Location Monument

= Claim Corner/End Center Monument

ALL MONUMENTS ARE SUBSTANTIAL

POSTS, 4' ABOVE GROUND.

Attached To And 28 AZ STATE OF A SLICK 190 Location Notice Page 2 Of 2

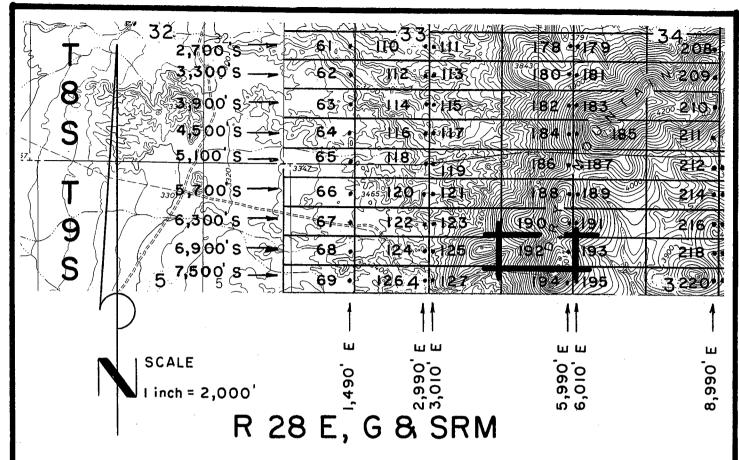


200 03361
Pase 1 of 2
Requested By: XPLORE, LLC
Wendy John, Graham County Recorder
04-25-2008 09:14 AM Recording Fee \$13.00

.0

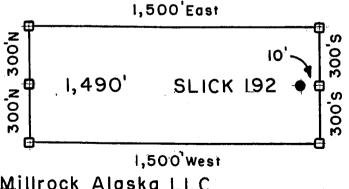
ARIZONA NOTICE OF LOCATION (Lode Claim)

| NOTICE IS HEREBY GIVEN THAT MILLROCK ALASKA LLC, whose mailing address is 111 West |
|---|
| 16 th Avenue, Bristol Bay Building, 3 rd Floor, Anchorage, AK 99501, by its undersigned agent, makes this |
| location of the SLICK/9 Zlode mining claim, in the Unknown Mining District, Graham |
| County, Arizona. |
| The general course of the claim is from East to West, and said claim is located within, |
| , NE , $N\omega$, quarter(s) of Section(s) 4 , 3 , Township 9S, Range 28E, |
| GSRB&M, Graham County, Arizona. |
| This claim is 1500 feet in length and 600 feet in width. |
| This Notice of Location is posted on the center line of the claim. |
| The claim runs from the location monument on which this notice is posted feet in a E'ly |
| direction to the East end line and 1490 feet in a W'ly direction to the West end line. The claim |
| boundaries are marked by six monuments, one at each corner and one at the center of each end line. The |
| location monument on which this notice is posted is situated within Section 3 , Township 9S, |
| Range 28E, GSRB&M, Graham County, Arizona, and is approximately <u>6,900</u> feet South and |
| 5,990 feet East from the NE corner of Section 32, Township 8S, Range 28E, GSRB&M, Graham |
| County, Arizona. |
| The undersigned claims the ground as depicted on the map which is attached to a copy of this |
| Notice of Location filed in the office of the County Recorder, Graham County, Safford, Arizona. |
| The claim has been monumented in accordance with State and Federal law. Corner and location |
| monuments are substantial posts projecting at least four feet above the ground. |
| Located, dated, and posted on the ground this 17^{TH} day of FEBRUARY, 2008. |
| |
| Millrock Alaska LLC (Owner) |
| |
| By(Agent) |
| Minex Exploration / |



All SLICK Location Monuments are tied to the NE Corner of Section 32, T 8 S - R 28 E, G & SRM, Graham County, AZ.

All SLICK Claims are 600' X 1,500' except SLICK 51,52 and 90, which are 300' X 1,500'.



Millrock Alaska LLC Ill West 16th Avenue Bristol Bay Building, 3rd Floor Anchorage, AK 99501 = Location Monument

Claim Corner/End Center Monument

ALL MONUMENTS ARE SUBSTANTIAL

POSTS, 4' ABOVE GROUND.

Attached To And 28 ZSTATE OF STATE OF SLICK 192 Location Notice Page 2 Of 2



2008-03362

Pase 1 of 2

Requested Bs: XPLORE, LLC

Wends John, Graham Counts Recorder

04-25-2008 09:14 AM Recordins Fee \$13.00



ARIZONA NOTICE OF LOCATION (Lode Claim)

BLLM. AZ STATE OFFICE

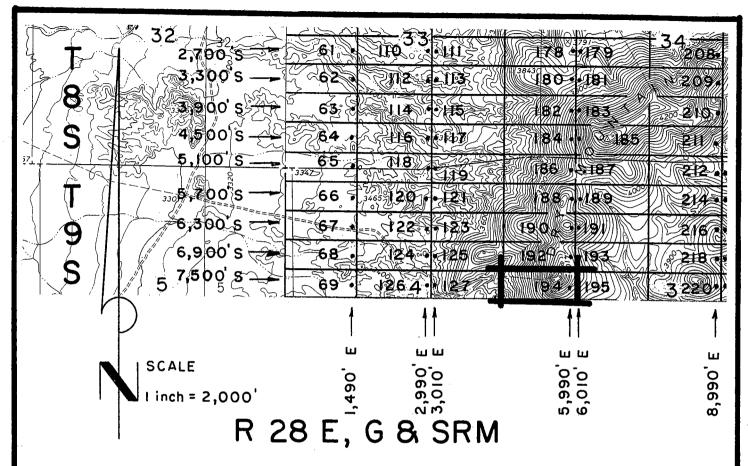
2008 APR 28 A 9: 4.1

PHOENIX, ARIZONA

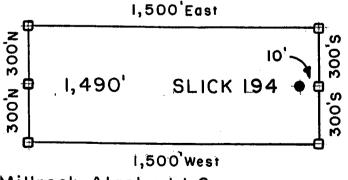
| NOTICE IS HEREBY GIVEN THAT MILLROCK ALASKA LLC, whose mailing address is 111 West |
|--|
| 16 th Avenue, Bristol Bay Building, 3 rd Floor, Anchorage, AK 99501, by its undersigned agent, makes this |
| location of the SLICK Iode mining claim, in the Unknown Mining District, Graham |
| County, Arizona. |
| The general course of the claim is from East to West, and said claim is located within, NE 45E, NW 45W, quarter(s) of Section(s) 4, 3_, Township 9S, Range 28E |
| GSRB&M, Graham County, Arizona. |
| This claim is 1500 feet in length and 600 feet in width. |
| This Notice of Location is posted on the center line of the claim. |
| The claim runs from the location monument on which this notice is posted/O feet in a E'l |
| direction to the East end line and 1.490 feet in a W'ly direction to the West end line. The claim |
| boundaries are marked by six monuments, one at each corner and one at the center of each end line. The |
| location monument on which this notice is posted is situated within Section, Township 9S, |
| Range 28E, GSRB&M, Graham County, Arizona, and is approximately 7,500 feet South and |
| 5,990 feet East from the NE corner of Section 32, Township 8S, Range 28E, GSRB&M, Graham |
| County, Arizona. |
| The undersigned claims the ground as depicted on the map which is attached to a copy of this |
| Notice of Location filed in the office of the County Recorder, Graham County, Safford, Arizona. |
| The claim has been monumented in accordance with State and Federal law. Corner and location |
| monuments are substantial posts projecting at least four feet above the ground. |
| Located, dated, and posted on the ground this 77H day of _FEBRUARY, 2008. |
| Millrock Alaska LLC (Owner) |
| |

Minex Exploration

(Agent)



All SLICK Location Monuments are tied to the NE Corner of Section 32, T 8 S - R 28 E, G & SRM, Graham County, AZ.
All SLICK Claims are 600' X 1,500' except SLICK 51,52 and 90, which are 300' X 1,500'.



Millrock Alaska LLC III West 16th Avenue Bristol Bay Building, 3rd Floor Anchorage, AK 99501 = Location Monument

Page 2 Of 2

D= Claim Corner/End Center Monument

ALL MONUMENTS ARE SUBSTANTIAL

POSTS, 4'ABOVE GROUND.

Attached To And A STATE OFFICE OFFIC



2008 3363 Page 1 of 2

Pase 1 of 2
Pase 1 of 2
Requested By: XPLORE, LLC
Wendy John, Graham County Recorder
04-25-2008 09:14 AM Recording Fee \$13.00

ARIZONA NOTICE OF LOCATION (Lode Claim)

B.L.M. AZ STATE OFFICE

2008 APR 28 A 9: 4:1

PHOENIX, ARIZONA

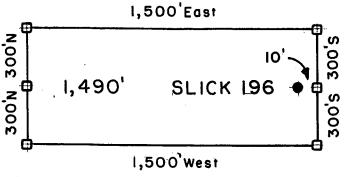
| NOTICE IS HEREBY GIVEN THAT MILLROCK ALASKA LLC, whose mailing address is 111 West |
|---|
| 16 th Avenue, Bristol Bay Building, 3 rd Floor, Anchorage, AK 99501, by its undersigned agent, makes this |
| location of the SLICK lode mining claim, in the Unknown Mining District, Graham |
| County, Arizona. |
| The general course of the claim is from East to West, and said claim is located within, |
| , $5E$, 5ω , quarter(s) of Section(s) 4 , 3 , Township 9S, Range 28E, |
| GSRB&M, Graham County, Arizona. |
| This claim is 1500 feet in length and 600 feet in width. |
| This Notice of Location is posted on the center line of the claim. |
| The claim runs from the location monument on which this notice is posted/O feet in a E'ly |
| direction to the East end line and 1490 feet in a W'ly direction to the West end line. The claim |
| boundaries are marked by six monuments, one at each corner and one at the center of each end line. The |
| location monument on which this notice is posted is situated within Section, Township 9S, |
| Range 28E, GSRB&M, Graham County, Arizona, and is approximately <u>&, /oo</u> feet South and |
| 5,990 feet East from the NE corner of Section 32, Township 8S, Range 28E, GSRB&M, Graham |
| County, Arizona. |
| The undersigned claims the ground as depicted on the map which is attached to a copy of this |
| Notice of Location filed in the office of the County Recorder, Graham County, Safford, Arizona. |
| The claim has been monumented in accordance with State and Federal law. Corner and location |
| monuments are substantial posts projecting at least four feet above the ground. |
| Located, dated, and posted on the ground this day ofFEBRUARY_, 2008. |
| Millrock Alaska/LLC (Owner) |
| $M = M_1$ |
| By(Agent) |

Minex Exploration

| 240-125 | | 8 2 8 2 2 S | 5,900 s | |
|-----------------------|--|---------------|---------------|-------------|
| 264 | 195 | 3220122 | 7,500 S -2 | |
| 128 6 429 | 197 Cond | 2221 223 | 8,100 \$ | |
| | 98 199 | 224 700 5 225 | 8,700) \$ | |
| 132 133 | 200,20 | 2261227 | 9,300 5 | 9 |
| 34 4 35 - 4 | 3579 | 228 9 229 | 9,900'8 | |
| | | 43045) | | |
| | | | | |
| 60 | 6 4 6 6 6 6 6 6 6 6 6 6 6 6 6 6 6 6 6 6 | | | |
| 9 | TO THE STATE OF TH | | 0398 | |
| 77 - 5 73465 73465 | 33557 | | \$306 | anon- |
| | | N 357 10 S | 3372 | 2,000 |
| 344 | 3463 S | 3 5,60 | SINV | |
| | 11 | 11/10 | というというというというと | STIM WALLEN |

All SLICK Location Monuments are tied to the NE Corner of Section 32, T 8 S - R 28 E, G & SRM, Graham County, AZ.

All SLICK Claims are 600' X 1,500' except SLICK 51,52 and 90, which are 300' X 1,500'.



Millrock Alaska LLC Ill West 16th Avenue Bristol Bay Building, 3rd Floor Anchorage, AK 99501 = Location Monument

= Claim Corner/End Center Monument

ALL MONUMENTS ARE SUBSTANTIAL

POSTS, 4' ABOVE GROUND.

Attached To And Notice

Made A Part Of Don Notice

Page 2 Of 2



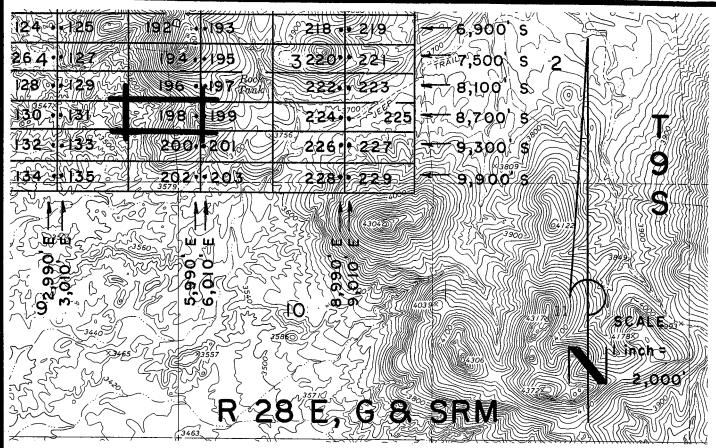
2008 3364
Pase 1 of 2
Requested By: XPLORE, LLC
Wendy John, Graham County Recorder
04-25-2008 09:14 AM Recording Fee \$13.00

ARIZONA NOTICE OF LOCATION (Lode Claim)

PHOENIX, ARIZO

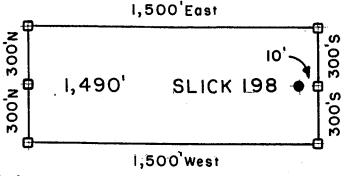
| THE |
|---|
| NOTICE IS HEREBY GIVEN THAT MILLROCK ALASKA LLC, whose mailing address is 111 West |
| 16 th Avenue, Bristol Bay Building, 3 rd Floor, Anchorage, AK 99501, by its undersigned agent, makes this |
| location of the SLICK lode mining claim, in the Unknown Mining District, Graham |
| County, Arizona. |
| The general course of the claim is from East to West, and said claim is located within, |
| , <u>5E</u> , <u>5</u> W, quarter(s) of Section(s) <u>4</u> , <u>3</u> , Township 9S, Range 28E, |
| GSRB&M, Graham County, Arizona. |
| This claim is 1500 feet in length and 600 feet in width. |
| This Notice of Location is posted on the center line of the claim. |
| The claim runs from the location monument on which this notice is posted feet in a E'ly |
| direction to the East end line and $1,490$ feet in a W'ly direction to the West end line. The claim |
| boundaries are marked by six monuments, one at each corner and one at the center of each end line. The |
| location monument on which this notice is posted is situated within Section, Township 9S, |
| Range 28E, GSRB&M, Graham County, Arizona, and is approximately 8,700 feet South and |
| 5,990 feet East from the NE corner of Section 32, Township 8S, Range 28E, GSRB&M, Graham |
| County, Arizona. |
| The undersigned claims the ground as depicted on the map which is attached to a copy of this |
| Notice of Location filed in the office of the County Recorder, Graham County, Safford, Arizona. |
| The claim has been monumented in accordance with State and Federal law. Corner and location |
| monuments are substantial posts projecting at least four feet above the ground. |
| Located, dated, and posted on the ground this day ofFEBRUARY_, 2008. |
| Millrock Alaska LLC (Owner) |

(Agent) Minex Exploration



All SLICK Location Monuments are tied to the NE Corner of Section 32, T 8 S - R 28 E, G & SRM, Graham County, AZ.

All SLICK Claims are 600' X 1,500' except SLICK 51,52 and 90, which are 300' X 1,500'.



Millrock Alaska LLC III West 16th Avenue Bristol Bay Building, 3rd Floor Anchorage, AK 99501 = Location Monument

= Claim Corner/End Center Monument

ALL MONUMENTS ARE SUBSTANTIAL

POSTS, 4' ABOVE GROUND.

Attached To And E E E Made A Part Of SLICK 198 Location Notice Page 2 Of 2

2008-03365 Page 1 of 2 Requested By: XPLORE, LLC Wendy John, Graham County Recorder 04-25-2008 09:14 AM Recording Fee \$13.00



ARIZONA NOTICE OF LOCATION (Lode Claim)

.0

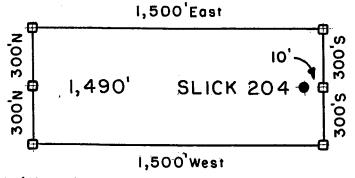
| NOTICE IS HEREBY GIVEN THAT MILLROCK ALASKA LLC, whose mailing address is 11 West |
|---|
| 16 th Avenue, Bristol Bay Building, 3 rd Floor, Anchorage, AK 99501, by its undersigned agent, makes this |
| location of the SLICK ZO4 lode mining claim, in the Unknown Mining District, Graham |
| County, Arizona. |
| The general course of the claim is from East to West, and said claim is located within |
| ,, Nw4NE, quarter(s) of Section(s) 34, Township 8S, Range 28E, |
| GSRB&M, Graham County, Arizona. |
| This claim is 1500 feet in length and 600 feet in width. |
| This Notice of Location is posted on the center line of the claim. |
| The claim runs from the location monument on which this notice is posted/Ofeet in a E'ly |
| direction to the East end line and 1490 feet in a W'ly direction to the West end line. The claim |
| boundaries are marked by six monuments, one at each corner and one at the center of each end line. The |
| location monument on which this notice is posted is situated within Section, Township 8S, |
| Range 28E, GSRB&M, Graham County, Arizona, and is approximately 300 feet South and |
| 8,990 feet East from the NE corner of Section 32, Township 8S, Range 28E, GSRB&M, Graham |
| County, Arizona. |
| The undersigned claims the ground as depicted on the map which is attached to a copy of this |
| Notice of Location filed in the office of the County Recorder, Graham County, Safford, Arizona. |
| The claim has been monumented in accordance with State and Federal law. Corner and location |
| monuments are substantial posts projecting at least four feet above the ground. |
| Located, dated, and posted on the ground this/7TH day of _FEBRUARY, 2008. |
| |
| Millrock Alaska LLC (Owner) |
| |
| By(Agent) |

Minex Exploration

| 100 100 100 100 100 100 100 100 100 100 |
|---|
| 28 95 160 161 . 27267 2,790 1 |
| 268 - 2,100° N |
| 97 - 564 - 165 269 1,500 N 1 3522 |
| 3 - 99 1766 - 270 900 W |
| 271 - 300 15529 |
| 20103 |
| 2 4 5 5 6 6 6 6 6 6 6 6 6 6 6 6 6 6 6 6 6 |
| 500 5 1072 T 15 15 15 15 15 15 15 15 15 15 15 15 15 |
| 80.109 109 109 109 109 109 109 109 |
| 33 35 35 35 35 35 35 35 35 35 35 35 35 3 |
| ST ALE |
| i inch = |
| 2,000' |
| R 28 E G & SRM |
| |

All SLICK Location Monuments are tied to the NE Corner of Section 32, T 8 S - R 28 E, G & SRM, Graham County, AZ.

All SLICK Claims are 600' X 1,500' except SLICK 51,52 and 90, which are 300' X 1,500'.



Millrock Alaska LLC
III West 16th Avenue
Bristol Bay Building, 3rd Floor
Anchorage, AK 99501

- = Location Monument
- ## Claim Corner/End Center Monument

 ALL MONUMENTS ARE SUBSTANTIAL

 POSTS, 4' ABOVE GROUND

Attached To And Of E SLICK 204 Location Notice Page 2 Of 2

2008-03366
Pase 1 of 2
Requested Bs: XPLORE, LLC
Wendy John, Graham County Recorder
04-25-2008 09:14 AM Recording Fee \$13.00



ARIZONA NOTICE OF LOCATION (Lode Claim)

B.L.M. AZ STATE OFFICE

2009 APR 28 A 9: 41

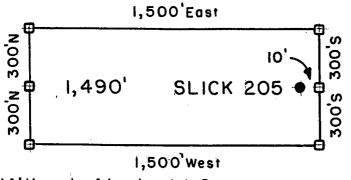
PHOENIX, ARIZONA

| NOTICE IS HEREBY GIVEN THAT MILLROCK ALASKA LLC, whose mailing address is 111 West |
|---|
| 16 th Avenue, Bristol Bay Building, 3 rd Floor, Anchorage, AK 99501, by its undersigned agent, makes this |
| location of the SLICK ZO5 lode mining claim, in the Unknown Mining District, Graham |
| County, Arizona. |
| The general course of the claim is from East to West, and said claim is located within |
| , Nwine_quarter(s) of Section(s) 34, Township 8S, Range 28E, |
| GSRB&M, Graham County, Arizona. |
| This claim is 1500 feet in length and 600 feet in width. |
| This Notice of Location is posted on the center line of the claim. |
| The claim runs from the location monument on which this notice is posted/O feet in a E'ly |
| direction to the East end line and 1,490 feet in a W'ly direction to the West end line. The claim |
| boundaries are marked by six monuments, one at each corner and one at the center of each end line. The |
| location monument on which this notice is posted is situated within Section 34_, Township 8S, |
| Range 28E, GSRB&M, Graham County, Arizona, and is approximately 900 feet South and |
| 8,990 feet East from the NE corner of Section 32, Township 8S, Range 28E, GSRB&M, Graham |
| County, Arizona. |
| The undersigned claims the ground as depicted on the map which is attached to a copy of this |
| Notice of Location filed in the office of the County Recorder, Graham County, Safford, Arizona. |
| The claim has been monumented in accordance with State and Federal law. Corner and location |
| monuments are substantial posts projecting at least four feet above the ground. |
| Located, dated, and posted on the ground this day of _FEBRUARY, 2008. |
| |
| Millrock Alaska LLC (Owner) |
| \mathcal{M} |
| By(Agent) |
| Minex/Exploration (|
| |

| 11.95 at 1 | 5000 1 O 5 1 26505 71 7 1 1 1 1 | |
|------------------|--|--|
| 27267. | 2,790 N | 26 |
| 268 | 2,100 N | |
| 269. | - 1,500 N (C3524) | 3591 |
| 270. | 900 N | |
| 271 | - 300 N | 3594 |
| 204 | 300 5 | |
| 205 | 900 5 | 8 |
| 775 2064 | 150025 2772 | |
| 207. | 3050 | 35/17/5 |
| 208- | | |
| 5 L 19 L 2 0 9 1 | 3005 | STC ALE |
|) | MINICE STATE OF THE STATE OF TH | I inch = |
| 306 | | 2,000' |
| R 28 E., | G & SRM | |
| | 268 269 270 271 204 773 205 34 9 34 9 34 | 268 - 2,100' N -165 269 - 1,500 N -271 - 300 N -271 - 300 S -73 205 - 900 S -73 205 - 900 S |

All SLICK Location Monuments are tied to the NE Corner of Section 32, T 8 S - R 28 E, G & SRM, Graham County, AZ.

All SLICK Claims are 600' X 1,500' except SLICK 51,52 and 90, which are 300' X 1,500'.



Millrock Alaska LLC
III West 16th Avenue
Bristol Bay Building, 3rd Floor
Anchorage, AK 99501

- = Location Monument
- ## = Claim Corner/End Center Monument

 ALL MONUMENTS ARE SUBSTANTIAL

 POSTS, 4' ABOVE GROUND:

Attached To And Male A Part Of SLICK 205 Location Notice Page 2 Of 2



2008-03367
Pase 1 of 2
Requested By: XPLORE, LLC
Wendy John, Graham County Recorder
04-25-2008 09:14 AM Recording Fee \$13.00

2000 APR 28 A 9: 4
PHOENIX, ARIZONA

ARIZONA NOTICE OF LOCATION (Lode Claim)

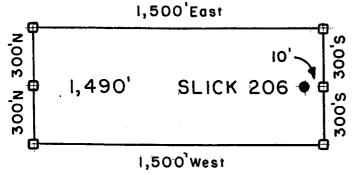
NOTICE IS HEREBY GIVEN THAT MILLROCK ALASKA LLC, whose mailing address is 111 West

| 16 th Avenue, Bristol Bay Building, 3 rd Floor, Anchorage, AK 99501, by its undersigned agent, makes this |
|---|
| location of the SLICK ZOS lode mining claim, in the Unknown Mining District, Graham |
| County, Arizona. |
| The general course of the claim is from East to West, and said claim is located within |
| ,, NW NE, quarter(s) of Section(s) 34_, Township 8S, Range 28E, |
| GSRB&M, Graham County, Arizona. |
| This claim is 1500 feet in length and 600 feet in width. |
| This Notice of Location is posted on the center line of the claim. |
| The claim runs from the location monument on which this notice is posted feet in a E'ly |
| direction to the East end line and 1490 feet in a W'ly direction to the West end line. The claim |
| boundaries are marked by six monuments, one at each corner and one at the center of each end line. The |
| location monument on which this notice is posted is situated within Section 34 , Township 8S, |
| Range 28E, GSRB&M, Graham County, Arizona, and is approximately feet South and |
| 8,990 feet East from the NE corner of Section 32, Township 8S, Range 28E, GSRB&M, Graham |
| County, Arizona. |
| The undersigned claims the ground as depicted on the map which is attached to a copy of this |
| Notice of Location filed in the office of the County Recorder, Graham County, Safford, Arizona. |
| The claim has been monumented in accordance with State and Federal law. Corner and location |
| monuments are substantial posts projecting at least four feet above the ground. |
| Located, dated, and posted on the ground this 17^{TH} day of FERRUARY, 2008. |
| |
| Millrock Alaska LLC/(Owner) |
| \mathcal{M}_{-} \mathcal{M}_{-} |
| By(Agent) |
| Minex Exploration |

| Col No. | 100 11 1950 TT | - Ware | (00,00%,76) | | |
|------------------|--|----------|-------------------|--------------|----------|
| 28 95 | 160 · 16 i | . 27267. | - 2,700 | | 76 X |
| 9600 | 162 163 | 268 | 2,100% | NET IS | |
| 97 | 5 64. 165 | 269. | -1,500 | N (63524) | 3597 |
| 3 . 99 | 1966 - 465 | 270. | 900 | | 12925 |
| 91.10 | 168 - 169 | 271. | - 300 N | | 3594 |
| 3 1.103 | 70: 17 | 204.7 | 300 5 | 35713 | |
| 4 - 405 | 50 | 77205 | 900 5 | 11/15/2011 < | 8 |
| TO THE | 175 | 206 | 1,5000 5 | | 8 |
| 8.109 | | 207 | \$ 1000 S | With I | S |
| 337 | 78 4 79 | 34 ZOR 3 | 2 00 5 | | |
| SE COL | 3843 80 - 18 | | 3,300\$ | | ST ALE |
| TIPORTACI CILLIS | 5553((((((((((((((((((((((((((((((((((| | <i>呈カロロス</i> 12版で | | I inch = |
| | | 90'E | | page . | 2,000' |
| | R | 28 E , G | 8 | SRM | |
| . | | | | | |

All SLICK Location Monuments are tied to the NE Corner of Section 32, T 8 S - R 28 E, G & SRM, Graham County, AZ.

All SLICK Claims are 600' X 1,500' except SLICK 51,52 and 90, which are 300' X 1,500'.



Millrock Alaska LLC III West 16th Avenue Bristol Bay Building, 3rd Floor Anchorage, AK 99501

- = Location Monument
- # = Claim Corner/End Center Monument

 ALL MONUMENTS ARE SUBSTANTIAL

 POSTS, 4' ABOVE GROUND:

Attached To And Representation Notice Page 2 Of 2

2008-03368 Page 1 of 2 Requested Ba: XPLORE, LLC Wends John, Graham Counts Recorder 04-25-2008 09:14 AM Recordins Fee \$13.00



.0

ARIZONA NOTICE OF LOCATION (Lode Claim)

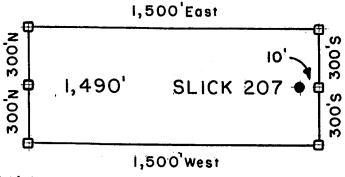
NOTICE IS HEREBY GIVEN THAT MILLROCK ALASKA LLC, whose mailing address is 111 West

| 16 th Avenue, Bristol Bay Building, 3 rd Floor, Anchorage, AK 99501, by its undersigned agent, makes this |
|---|
| location of the SLICK 207 lode mining claim, in the Unknown Mining District, Graham |
| County, Arizona. |
| The general course of the claim is from East to West, and said claim is located within |
| , Nw INE, quarter(s) of Section(s) 34, Township 8S, Range 28E |
| GSRB&M, Graham County, Arizona. |
| This claim is 1500 feet in length and 600 feet in width. |
| This Notice of Location is posted on the center line of the claim. |
| The claim runs from the location monument on which this notice is posted/O feet in a E'ly |
| direction to the East end line and 1490 feet in a W'ly direction to the West end line. The claim |
| boundaries are marked by six monuments, one at each corner and one at the center of each end line. The |
| location monument on which this notice is posted is situated within Section, Township 8S, |
| Range 28E, GSRB&M, Graham County, Arizona, and is approximately Z, IOO feet South and |
| 8,990 feet East from the NE corner of Section 32, Township 8S, Range 28E, GSRB&M, Graham |
| County, Arizona. |
| The undersigned claims the ground as depicted on the map which is attached to a copy of this |
| Notice of Location filed in the office of the County Recorder, Graham County, Safford, Arizona. |
| The claim has been monumented in accordance with State and Federal law. Corner and location |
| monuments are substantial posts projecting at least four feet above the ground. |
| Located, dated, and posted on the ground this17TH day ofFEBRUARY, 2008. |
| |
| Millrock Alaska LLC (Owner) |
| |
| By(Agent) |
| Minex Exploration |

| 700 110 marks | VI 11/1/25/047 | 49400 | C A > 1 261715 Y > 1 | | / IN&CH |
|---------------|----------------|---|----------------------|------------------|----------|
| 28 | 160 (16) | 27267. | - 2,790 N | 76 | |
| 9600 | 162 - 163 | 268• | 2,100 N | | 7 |
| 970 | 64:-165 | 269. | -1,500 N | | 3591 |
| 3 . 99 | 166 - 457 | - 2016 716000000000000000000000000000000000 | 900 | | 1-5/5 (|
| 01.101 | 168 - 169 | 271 | 300 Nessell | | 3594 |
| 201103 | 170 | 204 | 300 \$77 | 357/3 | TIC |
| 4 4 4 9 5 | WAR - 17 3 8 7 | 205 | 900 15 | 11 200 11 1500 1 | 8 |
| 6 107 | 3177 | 206 | 50025 | | |
| 33 | | 34 | \$ 100°S | 7 35/1 | 2 |
| | 430 | 208 | 2 00's | 8/1/3 | |
| | 180-18 | | \$300 S | | SC ALE |
| | | .u. | | | l inch = |
| | . D 2 | 8 E, G | 0 001 | | 2,000' |
| 1 - | R 2 | O E , G | & SRM | 1 | |

All SLICK Location Monuments are tied to the NE Corner of Section 32, T 8 S - R 28 E, G & SRM, Graham County, AZ.

All SLICK Claims are 600' X 1,500' except SLICK 51,52 and 90, which are 300' X 1,500'.



Millrock Alaska LLC
III West 16th Avenue
Bristol Bay Building, 3rd Floor
Anchorage, AK 99501

- = Location Monument
- ## = Claim Corner/End Center Monument

 ALL MONUMENTS ARE SUBSTANTIAL

 POSTS, 4' ABOVE GROUND

2008-03369
Pase 1 of 2
Requested By: XPLORE, LLC
Wendy John, Graham County Recorder
04-25-2008 09:14 AM Recording Fee \$13.00



ARIZONA NOTICE OF LOCATION (Lode Claim)

B.L.M. AZ STATE OFFI

100 APR 28 A 9: 1

PHOENIX, ARIZONA

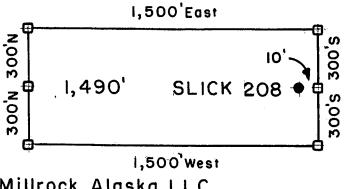
| NOTICE IS HEREBY GIVEN THAT MILLROCK ALASKA LLC, whose mailing address is 111 West |
|---|
| 16 th Avenue, Bristol Bay Building, 3 rd Floor, Anchorage, AK 99501, by its undersigned agent, makes this |
| location of the SLICK ZOS lode mining claim, in the Unknown Mining District, Graham |
| County, Arizona. |
| The general course of the claim is from East to West, and said claim is located within, |
| , , , NE, quarter(s) of Section(s) 34, Township 8S, Range 28E, |
| GSRB&M, Graham County, Arizona. |
| This claim is 1500 feet in length and 600 feet in width. |
| This Notice of Location is posted on the center line of the claim. |
| The claim runs from the location monument on which this notice is posted feet in a E'ly |
| direction to the East end line and 1490 feet in a W'ly direction to the West end line. The claim |
| boundaries are marked by six monuments, one at each corner and one at the center of each end line. The |
| location monument on which this notice is posted is situated within Section |
| Range 28E, GSRB&M, Graham County, Arizona, and is approximately 2,700 feet South and |
| 8,990 feet East from the NE corner of Section 32, Township 8S, Range 28E, GSRB&M, Graham |
| County, Arizona. |
| The undersigned claims the ground as depicted on the map which is attached to a copy of this |
| Notice of Location filed in the office of the County Recorder, Graham County, Safford, Arizona. |
| The claim has been monumented in accordance with State and Federal law. Corner and location |
| monuments are substantial posts projecting at least four feet above the ground. |
| Located, dated, and posted on the ground this17 TH day ofFEBRUAR_Y, 2008. |
| |
| Millrock Alaska LLC (Owner) |
| |
| By(Agent) |

Minex/Exploration

| 28 96 1 | 62 · 163 64 · 165 66 · 167 | 268 · 269 · 270 · 271 • 205 | 2,700 N 2,100 N 1,500 N 900 N 300 S | 76 76 75 75 75 75 75 75 75 75 75 75 75 75 75 | 3594 |
|---------|----------------------------------|-----------------------------|---|--|------|
| 33 | 180-181 R | 28 E. G | | Sic At 1 inch 2,000 | = |

All SLICK Location Monuments are tied to the NE Corner of Section 32, T 8 S - R 28 E, G & SRM, Graham County, AZ.

All SLICK Claims are 600' X 1,500' except SLICK 51,52 and 90, which are 300' X 1,500'.



Millrock Alaska LLC
III West 16th Avenue
Bristol Bay Building, 3rd Floor
Anchorage, AK 99501

- = Location Monument
- ## Claim Corner/End Center Monument

 ALL MONUMENTS ARE SUBSTANTIAL

 POSTS, 4' ABOVE ROUND.



2008-03370
Pase 1 of 2
Requested By: XPLORE, LLC
Wendy John, Graham County Recorder
04-25-2008 09:14 AM Recording Fee \$13.00

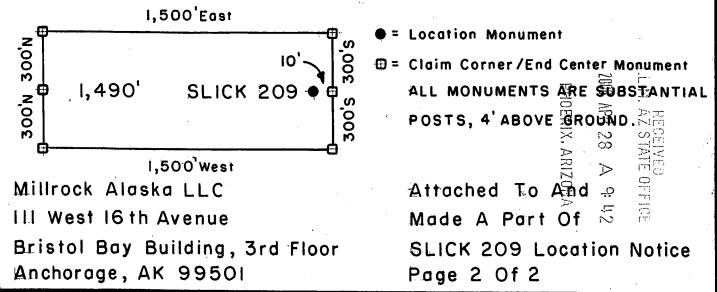
L.M. AZ STATE OFFIC 100 APR 28 A 9: 4: PHOENIX, ARIZONA

ARIZONA NOTICE OF LOCATION (Lode Claim)

NOTICE IS HEREBY GIVEN THAT MILLROCK ALASKA LLC, whose mailing address is 111 West

| | | | W/ 10 4.20 \ M = - 111 |
|-------------------|---|------------------|------------------------|
| THE STATE OF | 78 4 79 | 3408 7 2 0 | 35/1 T |
| | 3843 80 • 181 | 3,30 | |
| 114747 | 82 4 83 | 3.90 | 8 |
| | 184 - 185 | 3150 | 0s 5 |
| N 8 1 19 55 | 786 · L 187 | 722.33 | 5,100,6°S |
| 3465 1 20 1 - 121 | 111111111111111111111111111111111111111 | 214.215 | 5,700 \$ |
| 1227-123 | 190,029 | 2167 2008 | 6300 s |
| 724-0-725 | 1920 | \$ 218 · 2/9 · 2 | 6,900 S |
| 1264 | 195 | 32201 22 | 7,500 S -2 |
| | 1 | 11 | |
| <u>п</u> п | п п | <u>и</u> и | SCALE |
| | -06 -0- | ,066 | inch = |
| 2,990, | 5,99 | 8,990 9,010 | 2,000' |
| R 28 E, G & SRM | | | |
| | | • | |

All SLICK Location Monuments are tied to the NE Corner of Section 32, T 8 S - R 28 E, G & SRM, Graham County, AZ.
All SLICK Claims are 600' X 1,500' except SLICK 51,52 and 90, which are 300' X 1,500'.



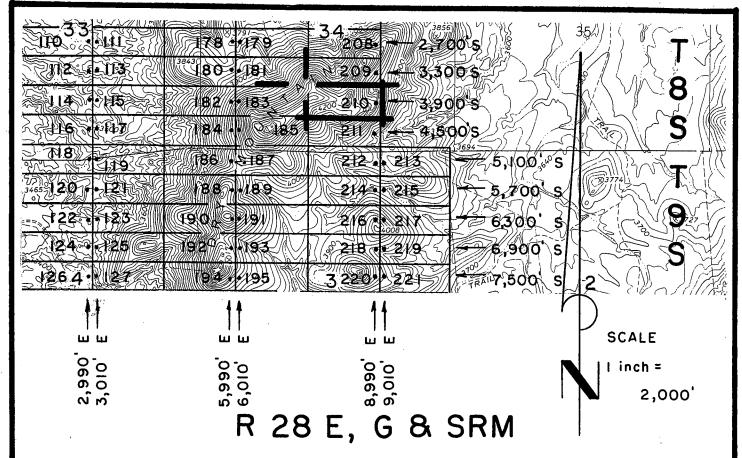


2008-3371
Pase 1 of 2
Requested By: XPLORE, LLC
Wendy John, Graham County Recorder
04-25-2008 09:14 AM Recording Fee \$13.00

ARIZONA NOTICE OF LOCATION (Lode Claim)

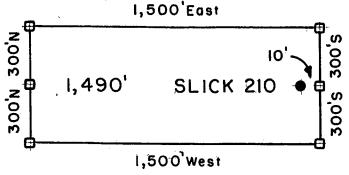
-0

| NOTICE IS HEREBY GIVEN THAT MILLROCK ALASKA LLC, whose mailing address is 111 West |
|---|
| 16 th Avenue, Bristol Bay Building, 3 rd Floor, Anchorage, AK 99501, by its undersigned agent, makes this |
| location of the SLICK lode mining claim, in the Unknown Mining District, Graham |
| County, Arizona. |
| The general course of the claim is from East to West, and said claim is located within, |
| , <u>SW\$5E</u> , quarter(s) of Section(s) <u>34</u> , Township 8S, Range 28E, |
| GSRB&M, Graham County, Arizona. |
| This claim is 1500 feet in length and 600 feet in width. |
| This Notice of Location is posted on the center line of the claim. |
| The claim runs from the location monument on which this notice is posted feet in a E'ly |
| direction to the East end line and $1,490$ feet in a W'ly direction to the West end line. The claim |
| boundaries are marked by six monuments, one at each corner and one at the center of each end line. The |
| location monument on which this notice is posted is situated within Section 34 , Township 8S, |
| Range 28E, GSRB&M, Graham County, Arizona, and is approximately 3,900 feet South and |
| 8,990 feet East from the NE corner of Section 32, Township 8S, Range 28E, GSRB&M, Graham |
| County, Arizona. |
| The undersigned claims the ground as depicted on the map which is attached to a copy of this |
| Notice of Location filed in the office of the County Recorder, Graham County, Safford, Arizona. |
| The claim has been monumented in accordance with State and Federal law. Corner and location |
| monuments are substantial posts projecting at least four feet above the ground. |
| Located, dated, and posted on the ground this17TH day of _FEBRUARY, 2008. |
| |
| Millrock Alaska LLC (Owner) |
| |
| By(Agent) |
| Minex Exploration |



All SLICK Location Monuments are tied to the NE Corner of Section 32, T 8 S - R 28 E, G & SRM, Graham County, AZ.

All SLICK Claims are 600' X 1,500' except SLICK 51,52 and 90, which are 300' X 1,500'.



Millrock Alaska LLC III West 16th Avenue Bristol Bay Building, 3rd Floor Anchorage, AK 99501

- = Location Monument
- ## Claim Corner/End Center Monument

 ALL MONUMENTS ARE SUBSTANTIAL

 POSTS, 4' ABOVE GROUND SEED TO SEE

Attached To And, Shade A Part Of Shade A Part Of Shade Notice Page 2 Of 2

2008-03372 Page 1 of 2 Requested Ba: XPLORE, LLC Wends John, Graham Counts Recorder 04-25-2008 09:14 AM Recordins Fee \$13.00



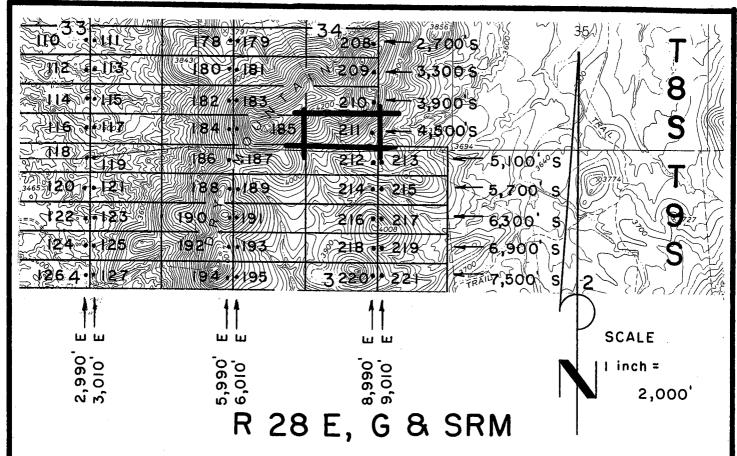
ARIZONA NOTICE OF LOCATION (Lode Claim)

PHOENIX, ARIZONA 9: 42

| NOTICE IS HEREBY GIVEN THAT MILLROCK ALASKA LLC, whose mailing address is 111 West |
|---|
| 16 th Avenue, Bristol Bay Building, 3 rd Floor, Anchorage, AK 99501, by its undersigned agent, makes this |
| location of the SLICK lode mining claim, in the Unknown Mining District, Graham |
| County, Arizona. |
| The general course of the claim is from East to West, and said claim is located within, |
| ,, <u>Sw \$ 5E</u> , quarter(s) of Section(s) <u>34</u> , Township 8S, Range 28E, |
| GSRB&M, Graham County, Arizona. |
| This claim is 1500 feet in length and 600 feet in width. |
| This Notice of Location is posted on the center line of the claim. |
| The claim runs from the location monument on which this notice is posted/O feet in a E'ly |
| direction to the East end line and 1490 feet in a W'ly direction to the West end line. The claim |
| boundaries are marked by six monuments, one at each corner and one at the center of each end line. The |
| location monument on which this notice is posted is situated within Section, Township 8S, |
| Range 28E, GSRB&M, Graham County, Arizona, and is approximately 4,500 feet South and |
| 8,990 feet East from the NE corner of Section 32, Township 8S, Range 28E, GSRB&M, Graham |
| County, Arizona. |
| The undersigned claims the ground as depicted on the map which is attached to a copy of this |
| Notice of Location filed in the office of the County Recorder, Graham County, Safford, Arizona. |
| The claim has been monumented in accordance with State and Federal law. Corner and location |
| monuments are substantial posts projecting at least four feet above the ground. |
| Located, dated, and posted on the ground this 7TH day ofFEBRUARY, 2008. |
| Millrock Alaska LLC (Owner) |

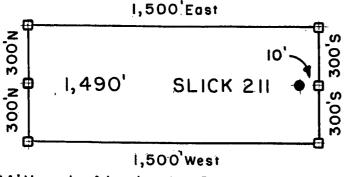
Minex Exploration

(Agent)



All SLICK Location Monuments are tied to the NE Corner of Section 32, T 8 S - R 28 E, G & SRM, Graham County, AZ.

All SLICK Claims are 600' X 1,500' except SLICK 51,52 and 90, which are 300' X 1,500'.



Millrock Alaska LLC
III West 16th Avenue
Bristol Bay Building, 3rd Floor
Anchorage, AK 99501

- = Location Monument
- ## = Claim Corner/End Center Monument

 ALL MONUMENTS ARE SUBSTANTIAL

 POSTS, 4 ABOVE GROUND.

Attached TooMAna Made A Part Of SLICK 211 Location Notice Page 2 Of 2



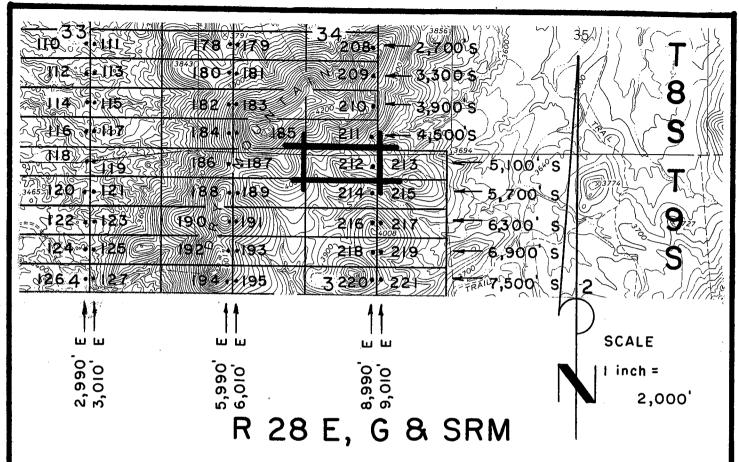
2008 J3373
Fase 1 of 2
Requested By: XPLORE, LLC
Wendy John, Graham County Recorder
04-25-2008 09:14 AM Recording Fee \$13.00

ARIZONA NOTICE OF LOCATION (Lode Claim)

B.L.M. AZ STATE OFFICE

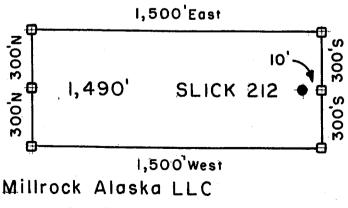
2000 APR 28 A 9: 42

PHOENIX, ARIZONA



All SLICK Location Monuments are tied to the NE Corner of Section 32, T 8 S-R 28 E, G & SRM, Graham County, AZ.

All SLICK Claims are 600' X 1,500' except SLICK 51,52 and 90, which are 300' X 1,500'.



III West 16th Avenue Bristol Bay Building, 3rd Floor Anchorage, AK 99501

- = Location Monument
- ## Claim Corner/End Center Monument

 ALL MONUMENTS ARE SUBSTANTIAL

 POSTS, 4' ABOVE GROUND.

Attached To And And Made A Part Of SLICK 212 Location Notice Page 2 Of 2

2008-03374 Pase 1 of 2 Requested Bs: XPLORE, LLC Wends John, Graham Counts Recorder 04-25-2008 09:14 AM Recordins Fee \$13.00



ZIDO APR 28 A 9: 42
PHOENIX, ARIZONA

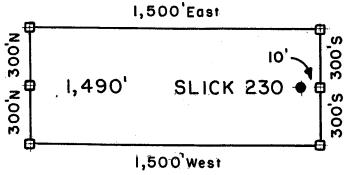
ARIZONA NOTICE OF LOCATION (Lode Claim)

| NOTICE IS HEREBY GIVEN THAT MILLROCK ALASKA LLC, whose mailing address is 111 West |
|---|
| 16 th Avenue, Bristol Bay Building, 3 rd Floor, Anchorage, AK 99501, by its undersigned agent, makes this |
| location of the SLICK Z 30 lode mining claim, in the Unknown Mining District, Graham |
| County, Arizona. |
| The general course of the claim is from East to West, and said claim is located within, |
| ,, 5w45E, quarter(s) of Section(s)/9, Township 8S, Range 28E, |
| GSRB&M, Graham County, Arizona. |
| This claim is 1500 feet in length and 600 feet in width. |
| This Notice of Location is posted on the center line of the claim. |
| The claim runs from the location monument on which this notice is posted feet in a E'ly |
| direction to the East end line and 1,490 feet in a W'ly direction to the West end line. The claim |
| boundaries are marked by six monuments, one at each corner and one at the center of each end line. The |
| location monument on which this notice is posted is situated within Section, Township 8S, |
| Range 28E, GSRB&M, Graham County, Arizona, and is approximately <u>6,300</u> feet North and |
| 7,5/6 feet West from the NE corner of Section 32, Township 8S, Range 28E, GSRB&M, Graham |
| County, Arizona. |
| The undersigned claims the ground as depicted on the map which is attached to a copy of this |
| Notice of Location filed in the office of the County Recorder, Graham County, Safford, Arizona. |
| The claim has been monumented in accordance with State and Federal law. Corner and location |
| monuments are substantial posts projecting at least four feet above the ground. |
| Located, dated, and posted on the ground this 18^{TH} day of FEBRUARY, 2008. |
| |
| Millrock Alaska LLC, (Owner) |
| |
| By(Agent) |
| Minex Exploration |

| 6,300'N 5,700'N 5,100'N 4,500'N 3,900'N 3,300'N | $\begin{array}{c ccccccccccccccccccccccccccccccccccc$ | |
|--|---|-----------------------|
| 2200 | R 28 E, G & SRM | SCALE 1 inch = 2,000' |

All SLICK Location Monuments are tied to the NE Corner of Section 32, T 8 S - R 28 E, G & SRM, Graham County, AZ.

All SLICK Claims are 600' X 1,500' except SLICK 51,52 and 90, which are 300' X 1,500'.



Millrock Alaska LLC
III West 16th Avenue
Bristol Bay Building, 3rd Floor
Anchorage, AK 99501

- = Location Monument
- # = Claim Corner/End Center Monument
 ALL MONUMENTS ARE SUBSTANTIAL
 POSTS, 4' ABOVE GROUND.

1995 | ### 1995 | ### 1995 | ### 1995 | ### 1995 | ### 1995 | ### 1995 | ### 1995 | ### 1995 | ### 1995 | ### 1995 | ### 1995 | ### 1995 | ### 1995 | ### 1995 | ### 1995 | ### 1995 | ### 1995 | ### 1995 | ### 1995 | ### 1995 | ### 1995 | ### 1995 | ### 1995 | ### 1995 | ### 1995 | ### 1995 | ### 1995 | ### 1995 | ### 1995 | ### 1995 | ### 1995 | ### 1995 | ### 1995 | ### 1995 | ### 1995 | ### 1995 | ### 1995 | ### 1995 | ### 1995 | ### 1995 | ### 1995 | ### 1995 | ### 1995 | ### 1995 | ### 1995 | ### 1995 | ### 1995 | ### 1995 | ### 1995 | ### 1995 | ### 1995 | ### 1995 | ### 1995 | ### 1995 | ### 1995 | ### 1995 | ### 1995 | ### 1995 | ### 1995 | ### 1995 | ### 1995 | ### 1995 | ### 1995 | ### 1995 | ### 1995 | ### 1995 | ### 1995 | ### 1995 | ### 1995 | ### 1995 | ### 1995 | ### 1995 | ### 1995 | ### 1995 | ### 1995 | ### 1995 | ### 1995 | ### 1995 | ### 1995 | ### 1995 | ### 1995 | ### 1995 | ### 1995 | ### 1995 | ### 1995 | ### 1995 | ### 1995 | ### 1995 | ### 1995 | ### 1995 | ### 1995 | ### 1995 | ### 1995 | ### 1995 | ### 1995 | ### 1995 | ### 1995 | ### 1995 | ### 1995 | ### 1995 | ### 1995 | ### 1995 | ### 1995 | ### 1995 | ### 1995 | ### 1995 | ### 1995 | ### 1995 | ### 1995 | ### 1995 | ### 1995 | ### 1995 | ### 1995 | ### 1995 | ### 1995 | ### 1995 | ### 1995 | ### 1995 | ### 1995 | ### 1995 | ### 1995 | ### 1995 | ### 1995 | ### 1995 | ### 1995 | ### 1995 | ### 1995 | ### 1995 | ### 1995 | ### 1995 | ### 1995 | ### 1995 | ### 1995 | ### 1995 | ### 1995 | ### 1995 | ### 1995 | ### 1995 | ### 1995 | ### 1995 | ### 1995 | ### 1995 | ### 1995 | ### 1995 | ### 1995 | ### 1995 | ### 1995 | ### 1995 | ### 1995 | ### 1995 | ### 1995 | ### 1995 | ### 1995 | ### 1995 | ### 1995 | ### 1995 | ### 1995 | ### 1995 | ### 1995 | ### 1995 | ### 1995 | ### 1995 | ### 1995 | ### 1995 | ### 1995 | ### 1995 | ### 1995 | ### 1995 | ### 1995 | ### 1995 | ### 1995 | ### 1995 | ### 1995 | ### 1995 | ### 1995 | ### 1995 | ### 1995 | ### 1995 | ### 1995 | ### 1995 | ### 1995 | ### 1995 | ### 1995 | ### 1995 | ### 1995 |

2002-03375

Pase 1 of 2
Requested By: XPLORE, LLC
Wendy John, Graham County Recorder
04-25-2008 09:14 AM Recording Fee \$13.00



ARIZONA NOTICE OF LOCATION (Lode Claim)

NOTICE IS HEREBY GIVEN THAT MILLROCK ALASKA LLC, whose mailing address is 111 West

BILM. AZ STATE OFFICE

2008 APR 28 A 9 43

PHOENIX, ARIZONA

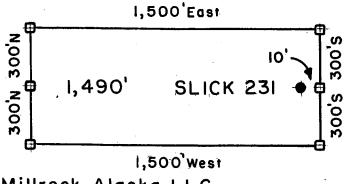
| 16 th Avenue, Bristol Bay Building, 3 rd Floor, Anchorage, AK 99501, by its undersigned agent, makes this |
|---|
| location of the SLICK Z 3 / lode mining claim, in the Unknown Mining District, Graham |
| County, Arizona. |
| The general course of the claim is from East to West, and said claim is located within, |
| ,, 5\omega\delta\function(s) of Section(s)/9, Township 8S, Range 28E, |
| GSRB&M, Graham County, Arizona. |
| This claim is 1500 feet in length and 600 feet in width. |
| This Notice of Location is posted on the center line of the claim. |
| The claim runs from the location monument on which this notice is posted feet in a E'ly |
| direction to the East end line and $1,490$ feet in a W'ly direction to the West end line. The claim |
| boundaries are marked by six monuments, one at each corner and one at the center of each end line. The |
| location monument on which this notice is posted is situated within Section, Township 8S, |
| Range 28E, GSRB&M, Graham County, Arizona, and is approximately 5,700 feet North and |
| 7,510 feet West from the NE corner of Section 32, Township 8S, Range 28E, GSRB&M, Graham |
| County, Arizona. |
| The undersigned claims the ground as depicted on the map which is attached to a copy of this |
| Notice of Location filed in the office of the County Recorder, Graham County, Safford, Arizona. |
| The claim has been monumented in accordance with State and Federal law. Corner and location |
| monuments are substantial posts projecting at least four feet above the ground. |
| Located, dated, and posted on the ground this\8 TH day of _ <u>FEBRUARY_,</u> 2008. |
| |
| Millrock Alaska LLC (Owner) |
| \mathcal{U} //- |
| By (Agent) |

Minex Exploration

| 6,300'N - 5,700'N - | 19 $7,500$ N 100 100 N 10 N 100 N 10 | |
|---|--|-----------------------|
| 5,100'N 4,500'N 3,900'N 3,300'N 2,700'N | 232 • 245 • 246 | |
| Para Arus | 7 14 3 3 3 3 9 9 9 9 9 9 9 9 9 9 9 9 9 9 9 9 | SCALE 1 inch = 2,000' |

All SLICK Location Monuments are tied to the NE Corner of Section 32, T 8 S - R 28 E, G & SRM, Graham County, AZ.

All SLICK Claims are 600' X 1,500' except SLICK 51,52 and 90, which are 300' X 1,500'.



Millrock Alaska LLC
III West 16th Avenue
Bristol Bay Building, 3rd Floor
Anchorage, AK 99501

- = Location Monument
- # = Claim Corner/End Center Monument

 ALL MONUMENTS ARE SUBSTANTIAL

 POSTS, 4' ABOVE GROUND.

Attached To And A MED Made A Part Off Control Notice Page 2 Of 2

2008-13376
Pase 1 of 2
Requested By: XPLORE, LLC
Wendy John, Graham County Recorder
04-25-2008 09:14 AM Recording Fee \$13.00



ARIZONA NOTICE OF LOCATION (Lode Claim)

.0

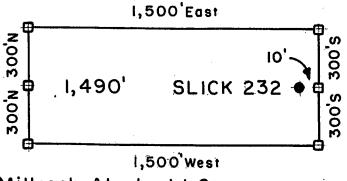
| ω m |
|---|
| NOTICE IS HEREBY GIVEN THAT MILLROCK ALASKA LLC, whose mailing address is 111 West |
| 16 th Avenue, Bristol Bay Building, 3 rd Floor, Anchorage, AK 99501, by its undersigned agent, makes this |
| location of the SLICK Z3Z lode mining claim, in the Unknown Mining District, Graham |
| County, Arizona. |
| The general course of the claim is from East to West, and said claim is located within |
| , <u>δωξ 3 Ε,</u> <u>Νωξ ΝΕ,</u> quarter(s) of Section(s) <u>19,30</u> , Township 8S, Range 28E, |
| GSRB&M, Graham County, Arizona. |
| This claim is 1500 feet in length and 600 feet in width. |
| This Notice of Location is posted on the center line of the claim. |
| The claim runs from the location monument on which this notice is posted/O feet in a E'ly |
| direction to the East end line and 1,490 feet in a W'ly direction to the West end line. The claim |
| boundaries are marked by six monuments, one at each corner and one at the center of each end line. The |
| location monument on which this notice is posted is situated within Section, Township 8S, |
| Range 28E, GSRB&M, Graham County, Arizona, and is approximately 5,100 feet North and |
| 7510 feet West from the NE corner of Section 32, Township 8S, Range 28E, GSRB&M, Graham |
| County, Arizona. |
| The undersigned claims the ground as depicted on the map which is attached to a copy of this |
| Notice of Location filed in the office of the County Recorder, Graham County, Safford, Arizona. |
| The claim has been monumented in accordance with State and Federal law. Corner and location |
| monuments are substantial posts projecting at least four feet above the ground. |
| Located, dated, and posted on the ground this day of FEBRUARY_, 2008. |
| |
| Millrock Alaska LLC, (Owner) |
| |
| By(Agent) |
| 1 90111 |

Minex Exploration

| | tick 19 Rock | 7,500'N 6,900'N | Wash 9 . 10 | <u>2(</u> |
|------------------------|--------------|--------------------|-------------|-----------------------------|
| 6,300'N - | \ | 43 • 244 | 13, ••14 | - |
| 5,100 N + | | 45 46 46 | 17 18 | |
| 4,500'N 3,900'N | | 47 • 248 | 21 • 22 | |
| 3,300'n + 2,700'n + | The second | 53 •254 | 23, 24 | S |
| | 236 30 | | 25.2926 | |
| | 7,510' W. | 6,010'w_5 | | SCALE 1 inch = 2,000' |
| | R 28 I | E, G & | SRM | |

All SLICK Location Monuments are tied to the NE Corner of Section 32, T 8 S - R 28 E, G & SRM, Graham County, AZ.

All SLICK Claims are 600' X 1,500' except SLICK 51,52 and 90, which are 300' X 1,500'.



Millrock Alaska LLC
III West 16th Avenue
Bristol Bay Building, 3rd Floor
Anchorage, AK 99501

= Location Monument

Claim Corner/End Center Monument

ALL MONUMENTS ARE SUBSTANTIAL

POSTS, 4' ABOVE GROUND.

Page 1 of 2
Requested By: XPLORE, LLC
Wendy John, Graham County Recorder
04-25-2008 09:14 AM Recording Fee \$13.00



ARIZONA NOTICE OF LOCATION (Lode Claim)

B.L.M. AZ STATE OFFI

2008 APR 28 A 9: U

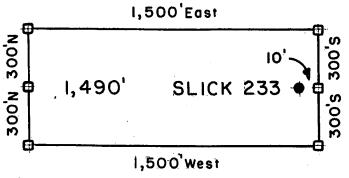
NOTICE IS HEREBY GIVEN THAT MILLROCK ALASKA LLC, whose mailing address is 111 West 16th Avenue, Bristol Bay Building, 3rd Floor, Anchorage, AK 99501, by its undersigned agent, makes this lode mining claim, in the Unknown Mining District, Graham location of the SLICK 233 County, Arizona. The general course of the claim is from East to West, and said claim is located within _____, Nw kne, quarter(s) of Section(s) 30, Township 8S, Range 28E, GSRB&M, Graham County, Arizona. This claim is 1500 feet in length and 600 feet in width. This Notice of Location is posted on the center line of the claim. The claim runs from the location monument on which this notice is posted /O feet in a E'ly direction to the East end line and 1,490 feet in a W'ly direction to the West end line. The claim boundaries are marked by six monuments, one at each corner and one at the center of each end line. The location monument on which this notice is posted is situated within Section _______, Township 8S, Range 28E, GSRB&M, Graham County, Arizona, and is approximately 4,500 feet North and 7.5/0 feet West from the NE corner of Section 32, Township 8S, Range 28E, GSRB&M, Graham County, Arizona. The undersigned claims the ground as depicted on the map which is attached to a copy of this Notice of Location filed in the office of the County Recorder, Graham County, Safford, Arizona. The claim has been monumented in accordance with State and Federal law. Corner and location monuments are substantial posts projecting at least four feet above the ground. Located, dated, and posted on the ground this _____18 TH day of FEBRUARY, 2008. Millrock Alaska LLC, (Owner) (Agent)

Minex Exploration

| 6,300'N 5,700'N 5,700'N 4,500'N 3,900'N 3,300'N | 230 · 231 · 232 · 235 · 236 30 | *** | 15 ••16 | T S SCALE |
|--|--|----------------------|---------|-----------------------|
| | , or s. r. | 6,010'w 5,990'w^_ | SRM | SCALE 1 inch = 2,000' |

All SLICK Location Monuments are tied to the NE Corner of Section 32, T 8 S - R 28 E, G & SRM, Graham County, AZ.

All SLICK Claims are 600' X 1,500' except SLICK 51,52 and 90, which are 300' X 1,500'.



Millrock Alaska LLC
III West 16th Avenue
Bristol Bay Building, 3rd Floor
Anchorage, AK 99501

• = Location Monument

= Claim Corner/End Center Monument

ALL MONUMENTS ARE SUBSTANTIAL

POSTS, 4' ABOVE-GROUND

Attached To And STATE STATE OF STATE OF

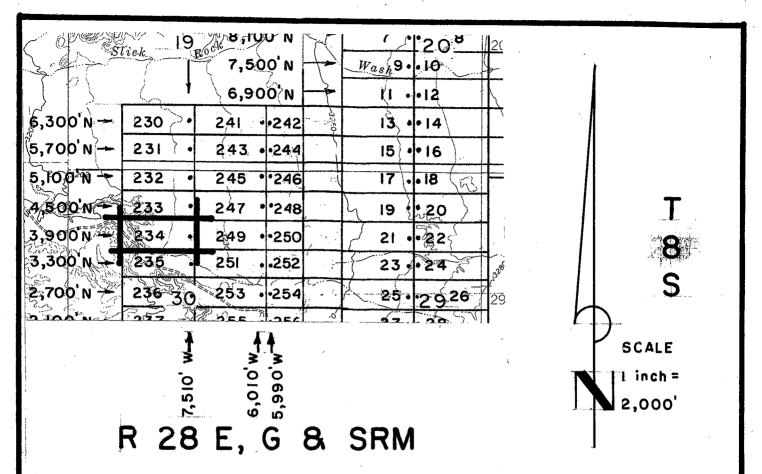


2008-U3378
Page 1 of 2
Requested By: XPLORE, LLC Wenda John, Graham Counta Recorder 04-25-2008 09:14 AM Recordina Fee \$13.00



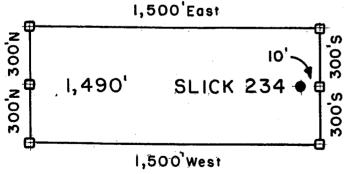
ARIZONA NOTICE OF LOCATION (Lode Claim)

| AM COUNTY |
|---|
| ARIZONA NOTICE OF LOCATION (Lode Claim) PHOENIX, ARIZONA NOTICE OF LOCATION (ARIZONA NOTICE OF LOCATION) |
| NOTICE IS HEREBY GIVEN THAT MILLROCK ALASKA LLC, whose mailing address is 111 West |
| 16 th Avenue, Bristol Bay Building, 3 rd Floor, Anchorage, AK 99501, by its undersigned agent, makes this |
| location of the SLICK 234 lode mining claim, in the Unknown Mining District, Graham |
| County, Arizona. |
| The general course of the claim is from East to West, and said claim is located within |
| ,, Nw\$NE, quarter(s) of Section(s) 30, Township 8S, Range 28E, |
| GSRB&M, Graham County, Arizona. |
| This claim is 1500 feet in length and 600 feet in width. |
| This Notice of Location is posted on the center line of the claim. |
| The claim runs from the location monument on which this notice is posted feet in a E'ly |
| direction to the East end line and 1,490 feet in a W'ly direction to the West end line. The claim |
| boundaries are marked by six monuments, one at each corner and one at the center of each end line. The |
| location monument on which this notice is posted is situated within Section, Township 8S, |
| Range 28E, GSRB&M, Graham County, Arizona, and is approximately 3,900 feet North and |
| 7,5 10 feet West from the NE corner of Section 32, Township 8S, Range 28E, GSRB&M, Graham |
| County, Arizona. |
| The undersigned claims the ground as depicted on the map which is attached to a copy of this |
| Notice of Location filed in the office of the County Recorder, Graham County, Safford, Arizona. |
| The claim has been monumented in accordance with State and Federal law. Corner and location |
| monuments are substantial posts projecting at least four feet above the ground. |
| Located, dated, and posted on the ground thisl8TH day of <u>FEBRUARY</u> , 2008. |
| |
| Millrock Alaska LLC (Owner) |
| |
| By(Agent) |
| Minex Exploration |



All SLICK Location Monuments are tied to the NE Corner of Section 32, T 8 S - R 28 E, G & SRM, Graham County, AZ.

All SLICK Claims are 600' X 1,500' except SLICK 51,52 and 90, which are 300' X 1,500'.



Millrock Alaska LLC
III West 16th Avenue
Bristol Bay Building, 3rd Floor
Anchorage, AK 99501

- = Location Monument
- ## = Claim Corner/End Center Monument

 ALL MONUMENTS ARE SUBSTANTIAL

 POSTS, 4' ABOVE GROUND

Attached To And And Make A Part Of And Notice Page 2 Of 2

DEPARTMENT OF INTERIOR BUREAU OF LAND MANAGEMENT

RUN DATE:

05/13/2008 Page 1 of 1

Input Parameters for Geographic Report with Land

System Id = CR

Admin State = AZ

Geo State =

Casetype Begins With

Case Disp Txt = AUTHORIZED, CANCELLED, EXPIRED, PENDING, REJECTED, RELINQUISHED, WITHDRAWN

Mer Twp Rng = 14 0090S 0280E

Section = 003, 004, 005

Mtrs =

Commodity =

Commodity Txt =

Pending Org =

Pend Org Decode =

Total Rows Returned:

3

RUN TIME: 04:08 PM

13

Adm State: AZ

UNITED STATES DEPARTMENT OF INTERIOR **BUREAU OF LAND MANAGEMENT GEOGRAPHIC REPORT WITH LAND** Sorted by Meridian Township Range

RUN DATE:

05/13/2008

Page 1 of 1

Serial Number:

AZA 007691

Total Case Acres:

30.510

Casetype Case Disp

0090S 14

0280E

Sur Typ Sur Num Suff

Subdivision

Act Pend

281008

AUTHORIZED

Sect 005

ALIQ LOTS

W2SW; 4,5;

Serial Number:

AZA 033141

Total Case Acres:

1.000

Casetype

Case Disp

14

0090S

0280E

Sect

Sur Typ Sur Num Suff

Subdivision

Act Pend

837000

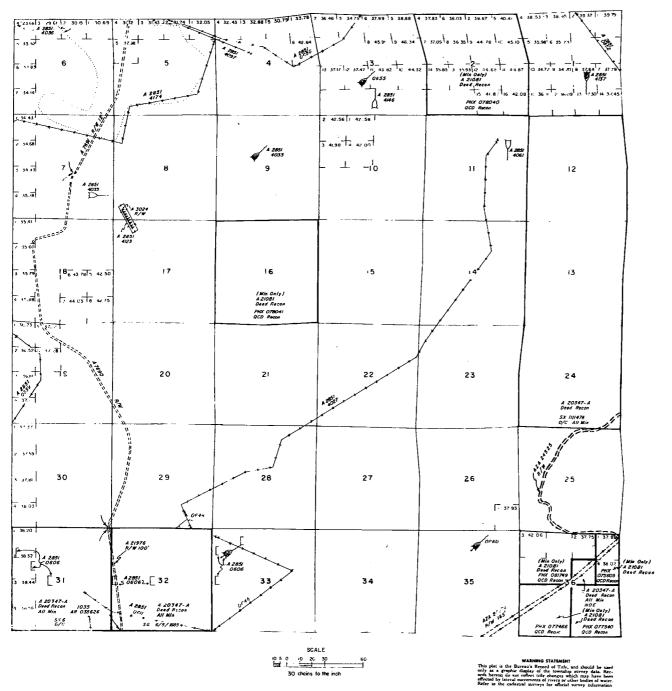
AUTHORIZED

003 ALIQ ALL;

TOWNSHIP 9 SOUTH RANGE 28 EAST OF THE GILA AND SALT RIVER MERIDIAN, ARIZONA

GRAHAM COUNTY

STATUS OF PUBLIC DOMAIN LAND AND MINERAL TITLES



| | William | | | | |
|----------|---------|----------------|--|--|--|
| 3 1 47 . | - 51. | PARTIE HAIZ-TH | | | |
| | | | | | |
| | \perp | | | | |
| | | | | | |
| | | | | | |
| | | | | | |
| | 1 | | | | |
| | | | | | |
| | 1 1 | | | | |
| | +-+- | | | | |

| UNIDENTIF | RS EFFECTING DISPOSAL OR USE OF LED LANDS WITHDRAWN FOR GLASSIFICATION, |
|-----------|--|
| MINE DATE | WATER AND/OR OTHER PUBLIC PURPOSES |
| OCCCO TO | WATER ARBYON OTHER PUBLIC PURPOSES |
| REFER TO | INDEX OF MISCELLANEOUS DOCUMENTS. |
| DIST NO. | |
| 2,07 ,101 | |
| GRAZING D | PET HO 4 |
| OHAZINO D | S7 NO. 9 |
| | |
| | |
| | |
| | |
| | |
| | |
| | |
| | |
| | |
| | |
| | |
| | |
| | |
| | |
| | |
| | · |
| | |
| | |
| | |
| | |
| | |
| | |
| | |
| | |
| | |
| | |
| | |
| | |
| | |
| | |
| | |
| | |
| | |
| | |
| | |
| | |
| | |
| | |
| | |
| | |
| | |
| _ | |
| | |
| | |
| | |

| CURRENT TO | 87 |
|------------|----|
| | |
| | |
| ı | |
| | |
| | |
| i | |
| | |
| | |
| I | |
| | |
| | |
| l l | |
| | |
| | |
| | |
| | |

H 761

DEPARTMENT OF INTERIOR BUREAU OF LAND MANAGEMENT

RUN DATE:

05/13/2008 Page 1 of 1

Input Parameters for Geographic Report with Land

System Id = CR

Admin State = AZ

Geo State =

Casetype Begins With

Case Disp Txt = AUTHORIZED, CANCELLED, EXPIRED, PENDING, REJECTED, RELINQUISHED, WITHDRAWN

Mer Twp Rng = 14 0080S 0280E

Section = 019, 020, 021, 022, 027, 028, 029, 030, 033, 034

Mtrs =

Commodity =

Commodity Txt =

Pending Org =

Pend Org Decode =

Total Rows Returned:

23

RUN TIME: 04:07 PM

Adm State:

UNITED STATES DEPARTMENT OF INTERIOR **BUREAU OF LAND MANAGEMENT** GEOGRAPHIC REPORT WITH LAND Sorted by Meridian Township Range

RUN DATE:

05/13/2008

Page 1 of 2

Act Pend

Serial Number:

AZA 003025

Total Case Acres:

1.000

Sur Typ Sur Num Suff **Subdivision** Sect **Act Pend** Casetype 14 0080S 0280E Case Disp

AUTHORIZED 287008

021 022

030

ALIQ

NENE;

NW,NWSW;

Serial Number:

AZA 007691

Total Case Acres:

30.510

Sur Typ Sur Num Suff Subdivision Casetype **Case Disp** 0080S 0280E Sect 14

AUTHORIZED 281008

029 **ALIQ** NWSW.S2SW:

NESE;

Serial Number:

221006

AZA 020347AP

AUTHORIZED

Total Case Acres:

24,186.310

Sur Typ Sur Num Suff **Subdivision** Sect 14 0080S 0280E **Act Pend** Casetype Case Disp

019 **ALIQ** LOTS **ALIQ**

E2SW,SE:

3,4; S2;

020 021 022

027

SW: NW; N2;

028 029

E2NW.NE: 030

LOTS 1,2;

Serial Number:

AZA 021976

Total Case Acres:

58.160

Casetype Case Disp 14 0080S

0280E

Sect

Sur Typ Sur Num Suff

Subdivision

Act Pend

RUN TIME: 04:07 PM

281011

AUTHORIZED

Adm State: AZ

UNITED STATES DEPARTMENT OF INTERIOR **BUREAU OF LAND MANAGEMENT GEOGRAPHIC REPORT WITH LAND**

Sorted by Meridian Township Range

RUN DATE: 05/13/2008

Page 2 of 2

019

ALIQ LOTS

LOTS

E2SW,SWSE;

3,4;

2;

ALIQ 030

NWNE;

Serial Number:

Casetype

362112

AZA 031289

Total Case Acres:

2.000

Case Disp

AUTHORIZED

14

0080S 0280E

Sect

019

Sur Typ Sur Num Suff

Subdivision

Act Pend

Serial Number:

AZA 033827

Total Case Acres:

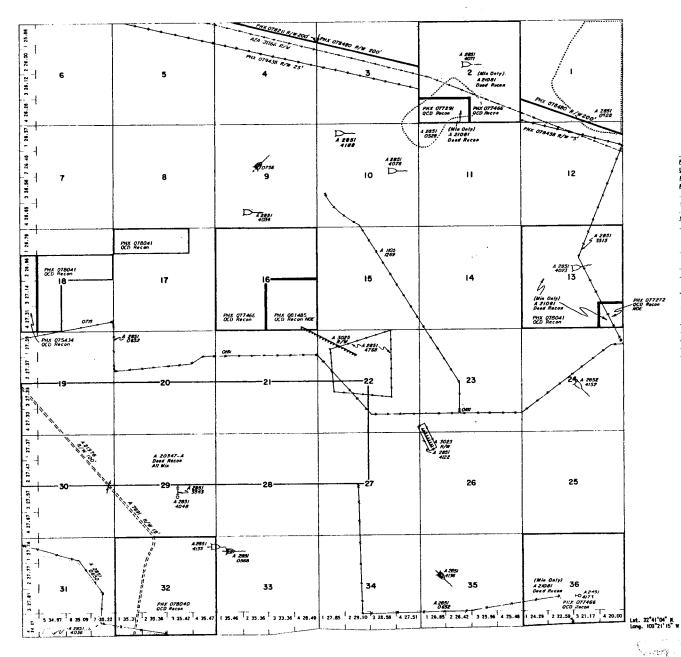
0.900

| Casetype | Case Disp | 14 | 00808 | 0280E | <u>Sect</u> | Sur Typ Sur Num Suff | <u>Subdivision</u> | Act Pend |
|----------|-----------|----|-------|-------|-------------|----------------------|--------------------|----------|
| 380910 | PENDING | | | | 020 | ALIQ | N2; | Υ |
| | | | | | 021 | | | Υ |
| | | | | | 027 | | NE; | Υ |
| | | | | | 028 | | S2; | Y |
| | | | | | 029 | | | Υ |

TOWNSHIP 8 SOUTH RANGE 28 EAST OF THE GILA AND SALT RIVER MERIDIAN, ARIZONA

STATUS OF PUBLIC DOMAIN LAND AND MINERAL TITLES

GRAHAM COUNTY



INDEX TO SEGREGATED TRACTS

FOR ORDERS EFFECTING DISPOSAL OR USE OF UNIDENTIFIED LANDS WITHDRAWN FOR CLASSIFICATION. MPERALS, WATER AND/OR OTHER PUBLIC PURPOSES, REFER TO INDEX OF MISCELLANEOUS DOCUMENTS.

DIST NO 4 GRAZING DIST NO 4

T. 85 R 28 E

10 6 0 10 20 30

RUN DATE:

05/13/2008 Page 1 of 1

Input Parameters for Geographic Report with Land

System Id = CR

Admin State = AZ

Geo State =

Casetype Begins With

Case Disp Txt = AUTHORIZED, CANCELLED, EXPIRED, PENDING, REJECTED, RELINQUISHED, WITHDRAWN

Mer Twp Rng = 14 0080S 0190E

Section = 004, 005, 006, 007, 008

Mtrs =

Commodity =

Commodity Txt =

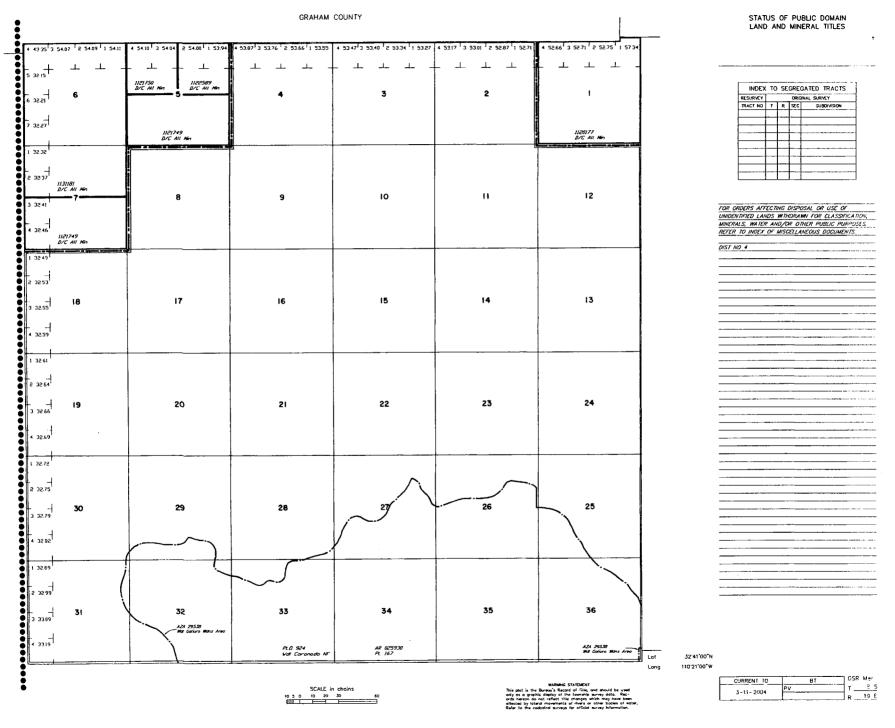
Pending Org =

Pend Org Decode =

Total Rows Returned:

0

TOWNSHIP 8 SOUTH RANGE 19 EAST OF THE GILA AND SALT RIVER MERIDIAN, ARIZONA



DEPARTMENT OF INTERIOR BUREAU OF LAND MANAGEMENT

RUN DATE:

05/13/2008 Page 1 of 1

Input Parameters for Geographic Report with Land

System Id = CR

Admin State = AZ

Geo State =

Casetype Begins With

Case Disp Txt = AUTHORIZED, CANCELLED, EXPIRED, PENDING, REJECTED, RELINQUISHED, WITHDRAWN

Mer Twp Rng = 14 0070S 0190E

Section = 031, 032, 033

Mtrs =

Commodity =

Commodity Txt =

Pending Org =

Pend Org Decode =

Total Rows Returned:

)

TOWNSHIP 7 SOUTH RANGE 19 EAST OF THE GILA AND SALT RIVER MERIDIAN, ARIZONA

STATUS OF PUBLIC DOMAIN

